

Preliminary Environmental Information Report: Annex 7.2 – Transport Figures (Part 1)

Date: July 2017







Environmental Impact Assessment

Preliminary Environmental Information Report

Volume 6

Annex 7.2 – Transport Figures

Report Number: P6.6.7.2

Version: Final

Date: July 2017

This report is also downloadable from the Hornsea Project Three offshore wind farm website at: www.dongenergy.co.uk/hornseaproject3

DONG Energy Power (UK) Ltd.

5 Howick Place,

London, SW1P 1WG

© DONG Energy Power (UK) Ltd. All rights reserved

Front cover picture: Kite surfer near one of DONG Energy's UK offshore wind farms © DONG Energy Hornsea Project Three (UK) Ltd., 2016.

Liability

This report has been prepared by RPS, with all reasonable skill, care and diligence within the terms of their contracts with DONG Energy Power (UK) Ltd.

Prepared by: RPS

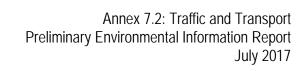
Checked by: Jennifer Brack

Accepted by: Sophie Banham

Approved by: Stuart Livesey









List of Figures

| Figure 7.1: | Strategic road network overview and potential access locations | 1 |
|-------------|--|---|
| | Potential trenchless technology locations and access points (see Part 2 of the document) | |
| 0 | Sensitive Receptors (see Part 2 of the document). | |







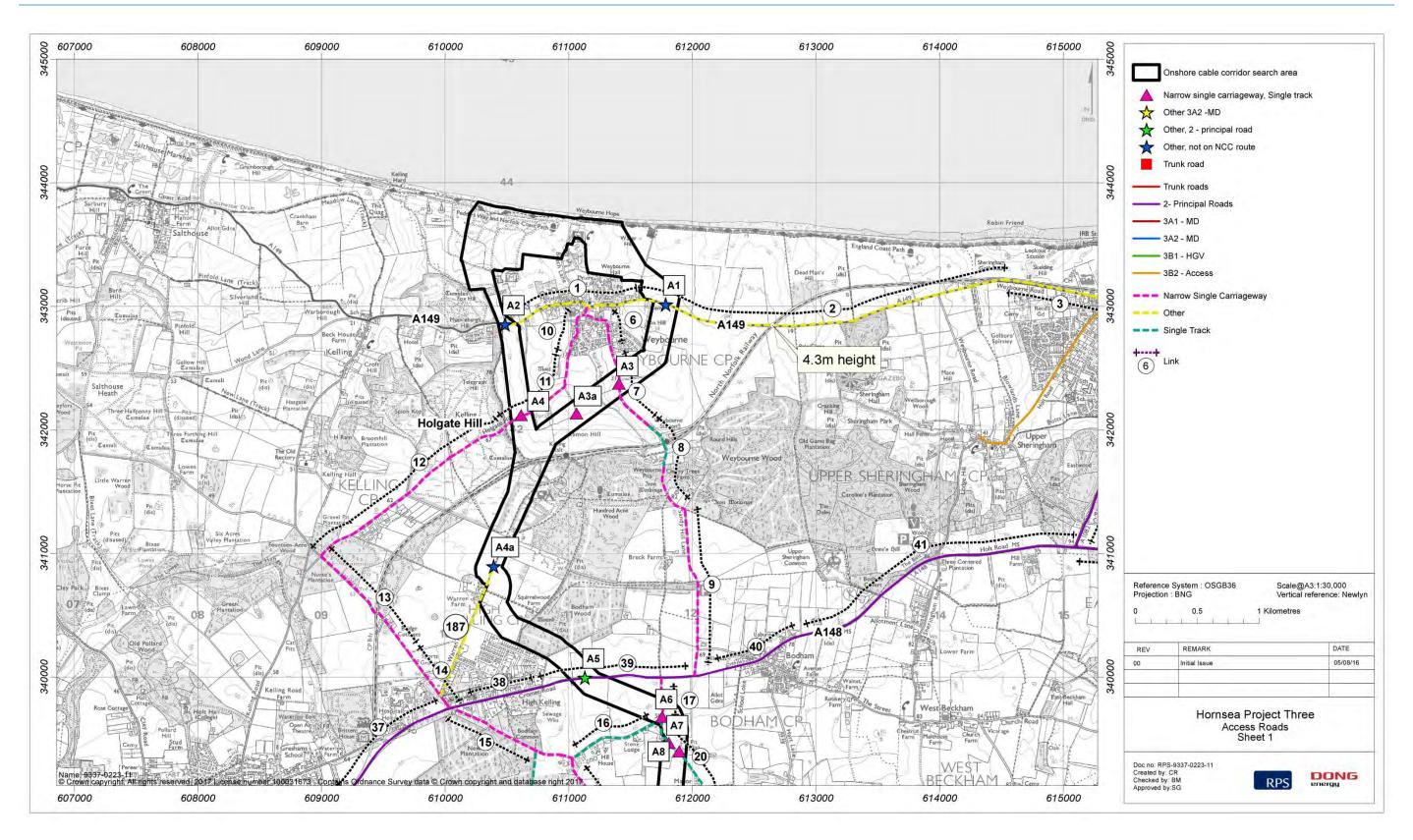


Figure 7.1: Strategic road network overview and potential access locations.







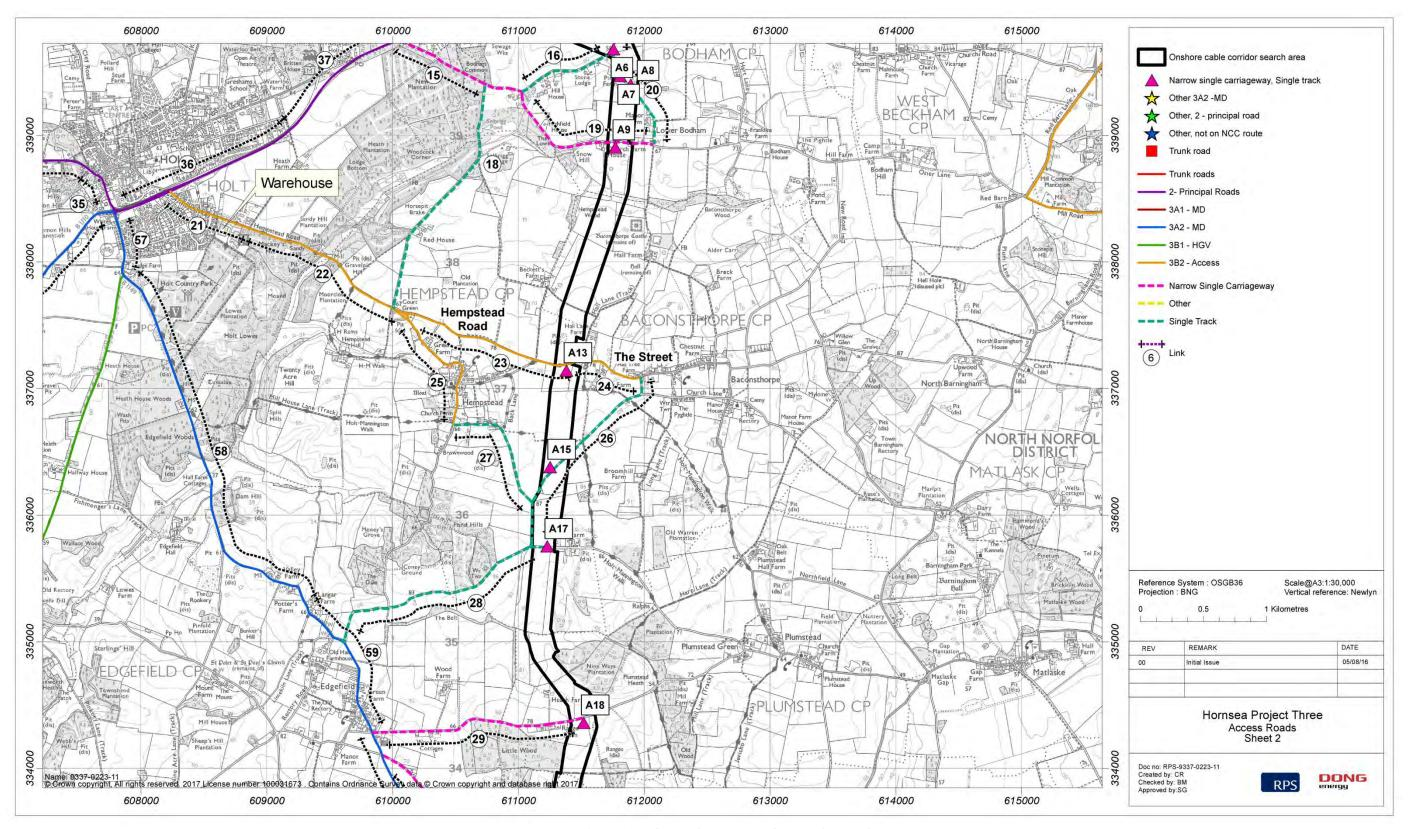


Figure 7.1: Strategic road network overview and potential access locations.







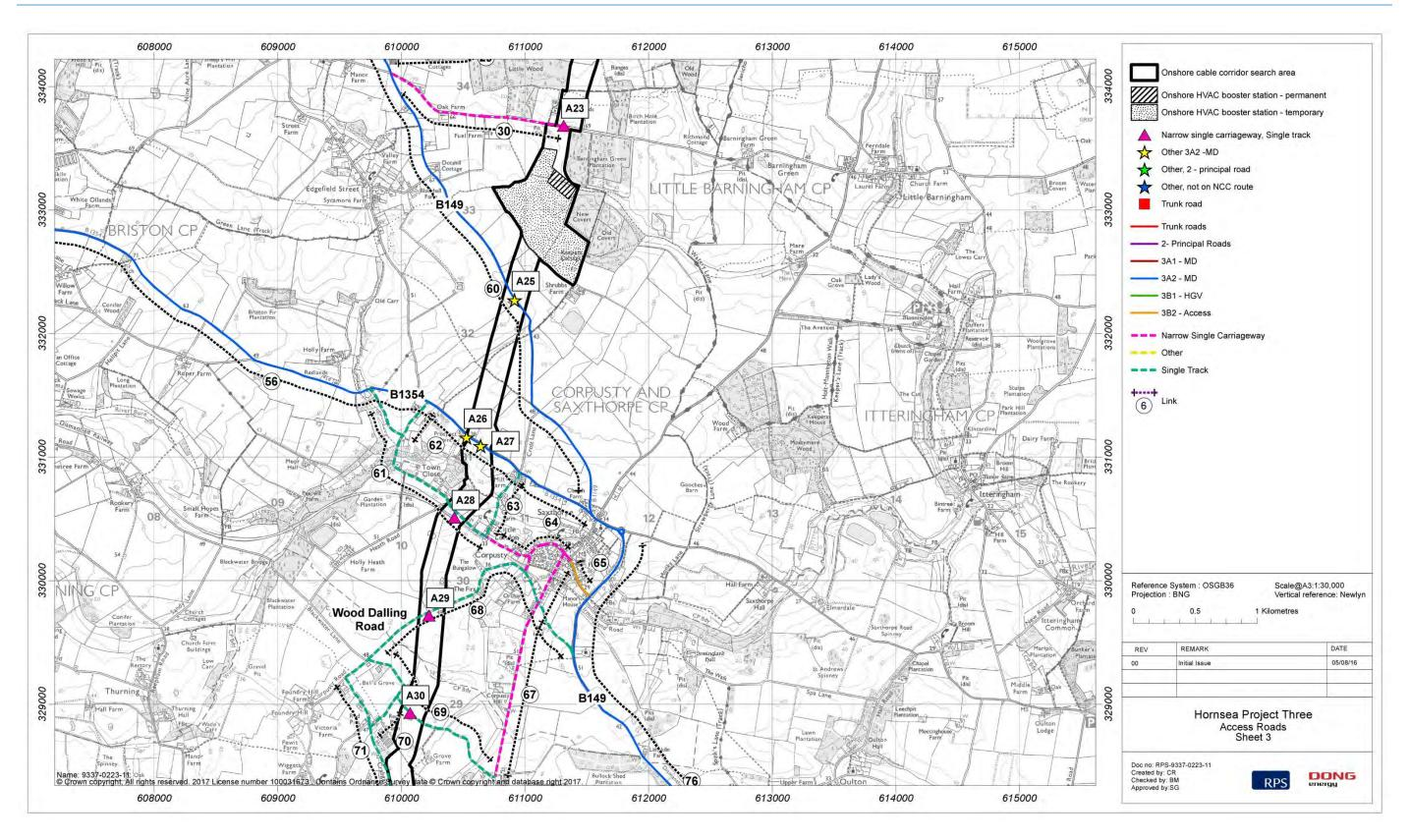


Figure 7.1: Strategic road network overview and potential access locations.







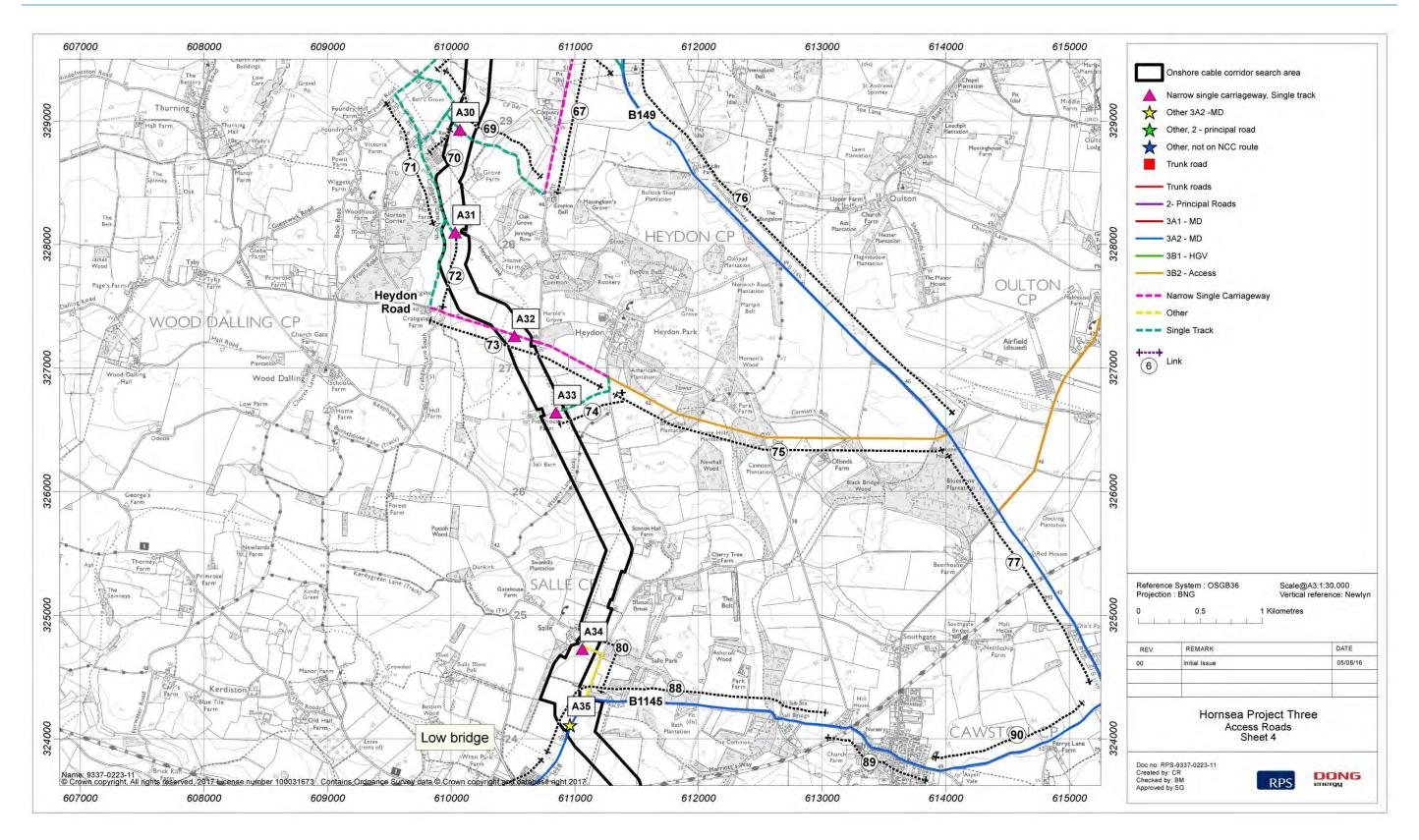


Figure 7.1: Strategic road network overview and potential access locations.







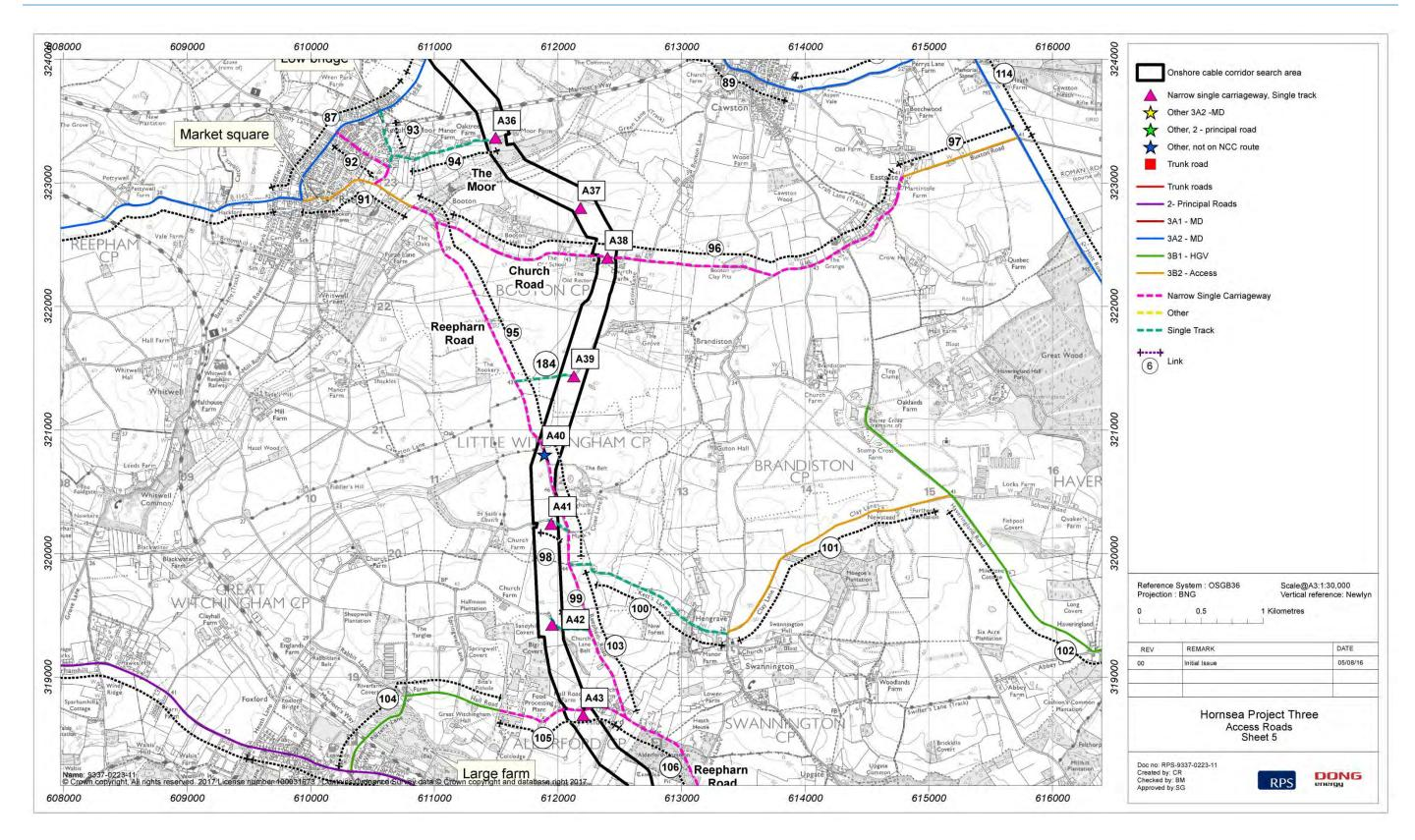


Figure 7.1: Strategic road network overview and potential access locations.







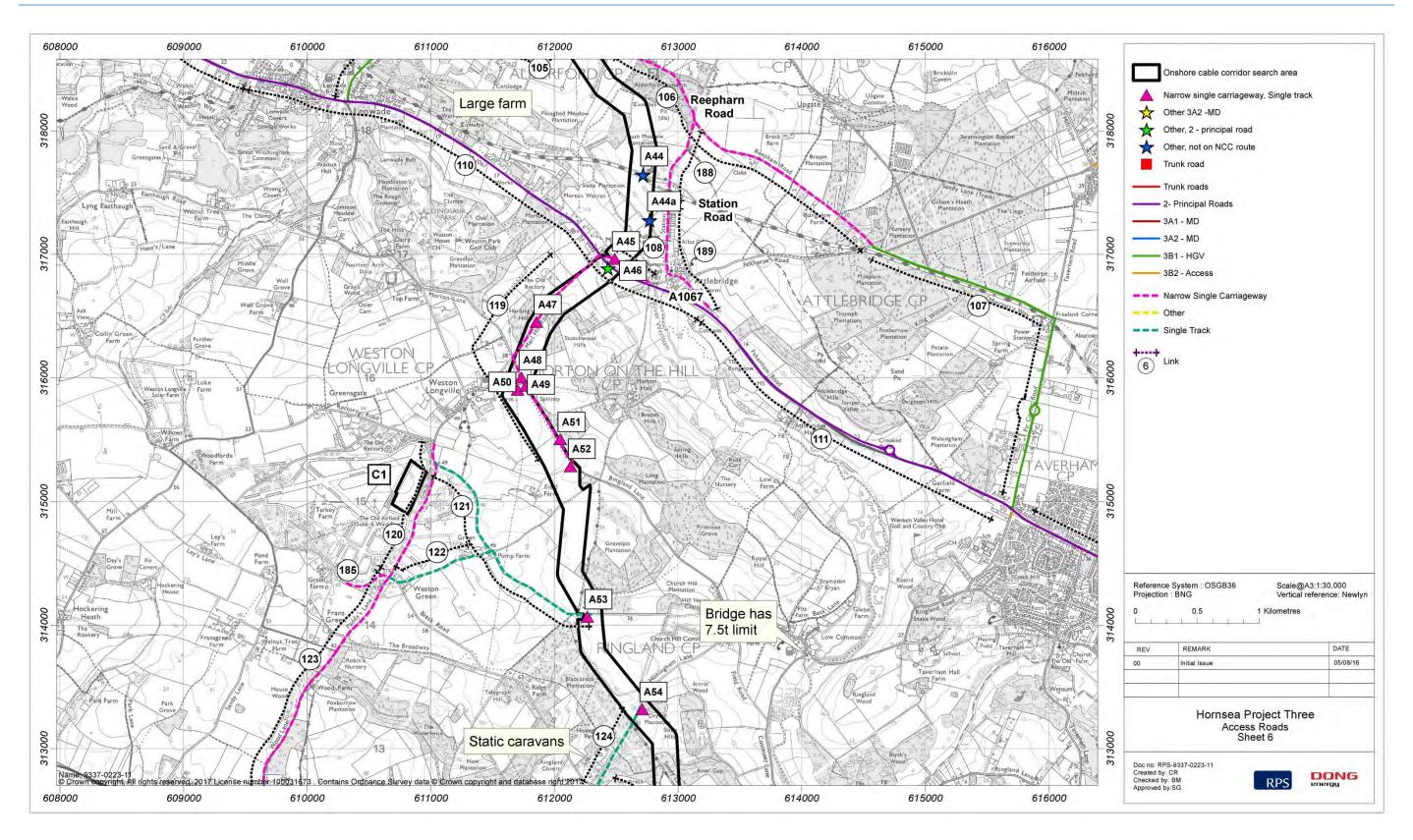


Figure 7.1: Strategic road network overview and potential access locations.







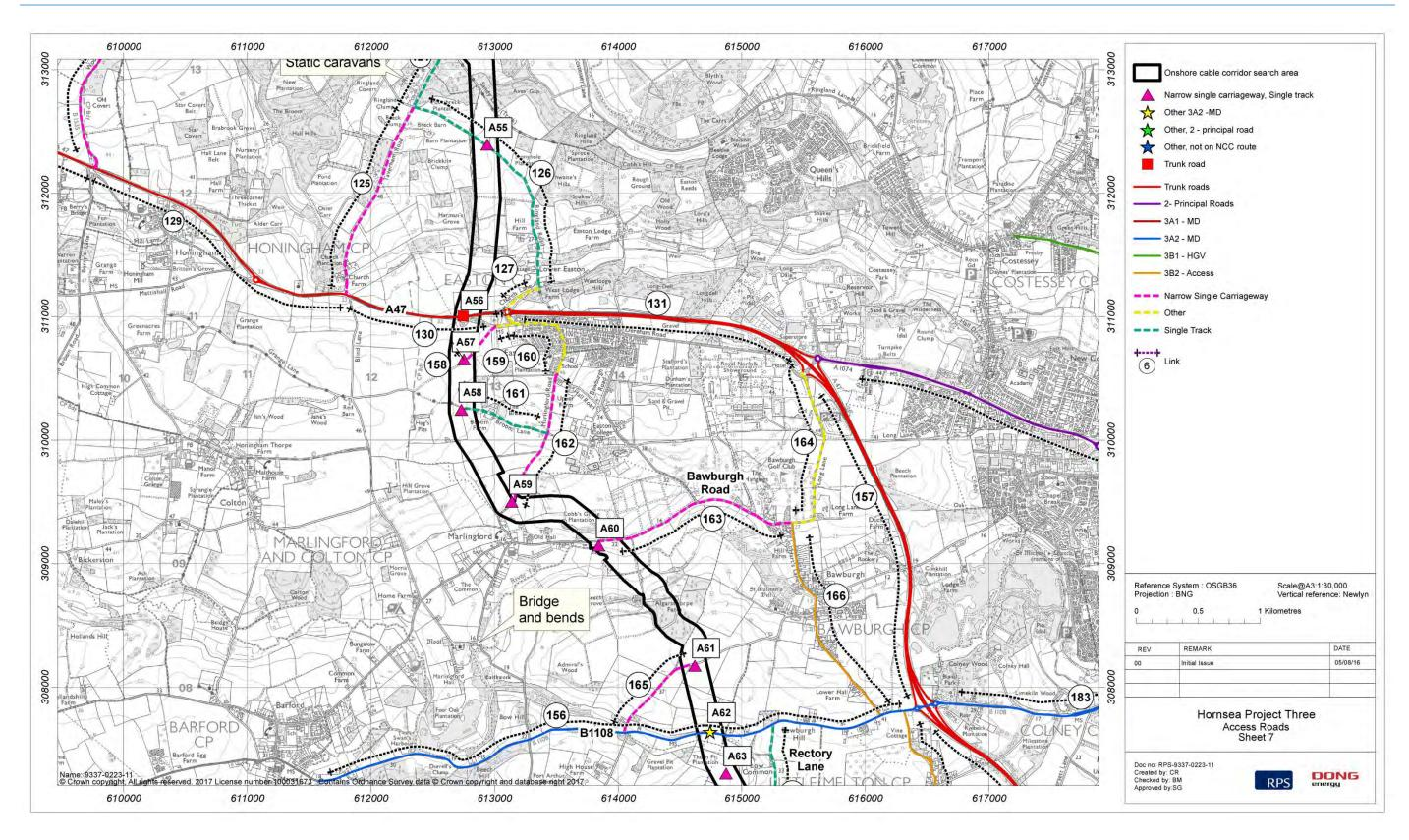


Figure 7.1: Strategic road network overview and potential access locations.







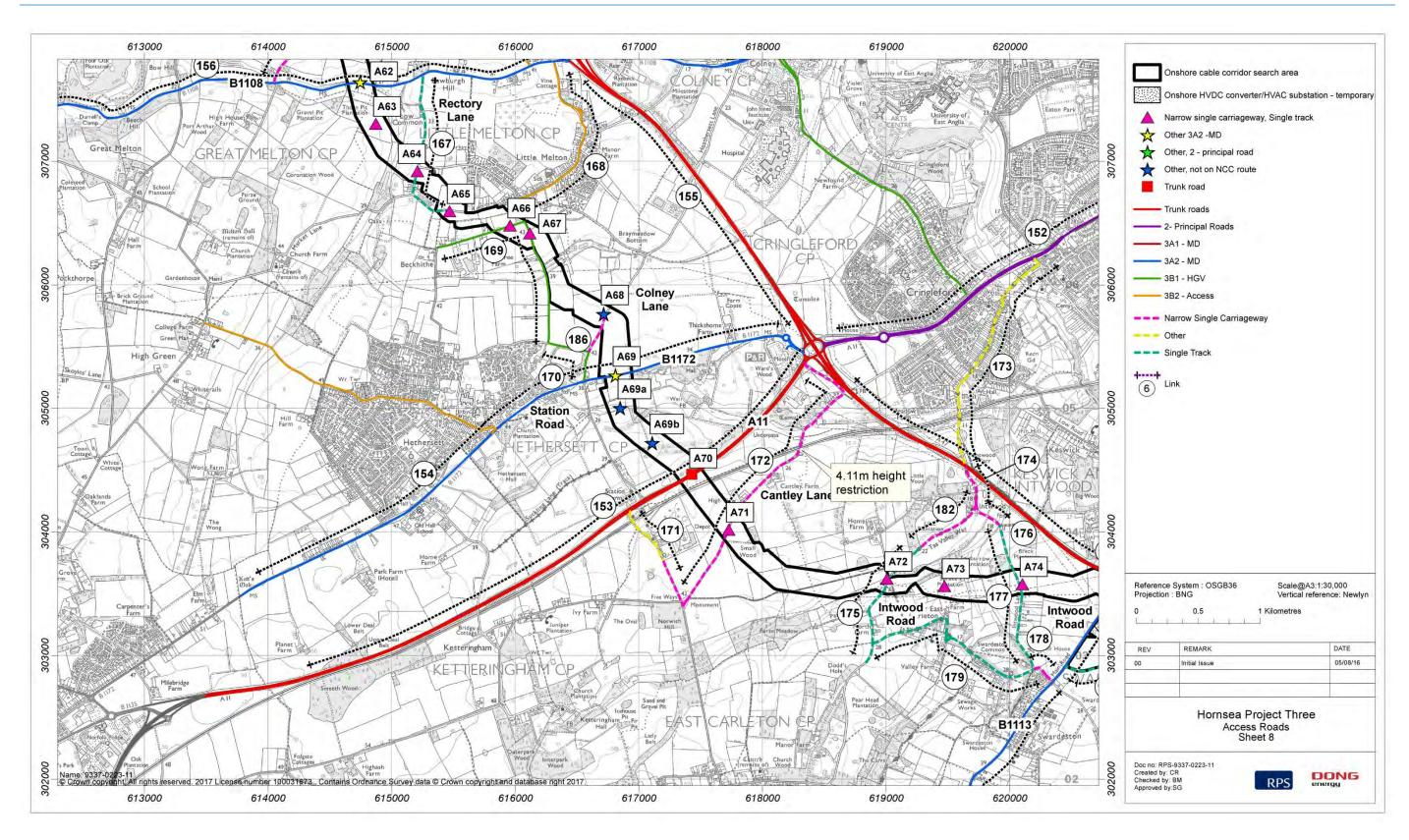


Figure 7.1: Strategic road network overview and potential access locations.







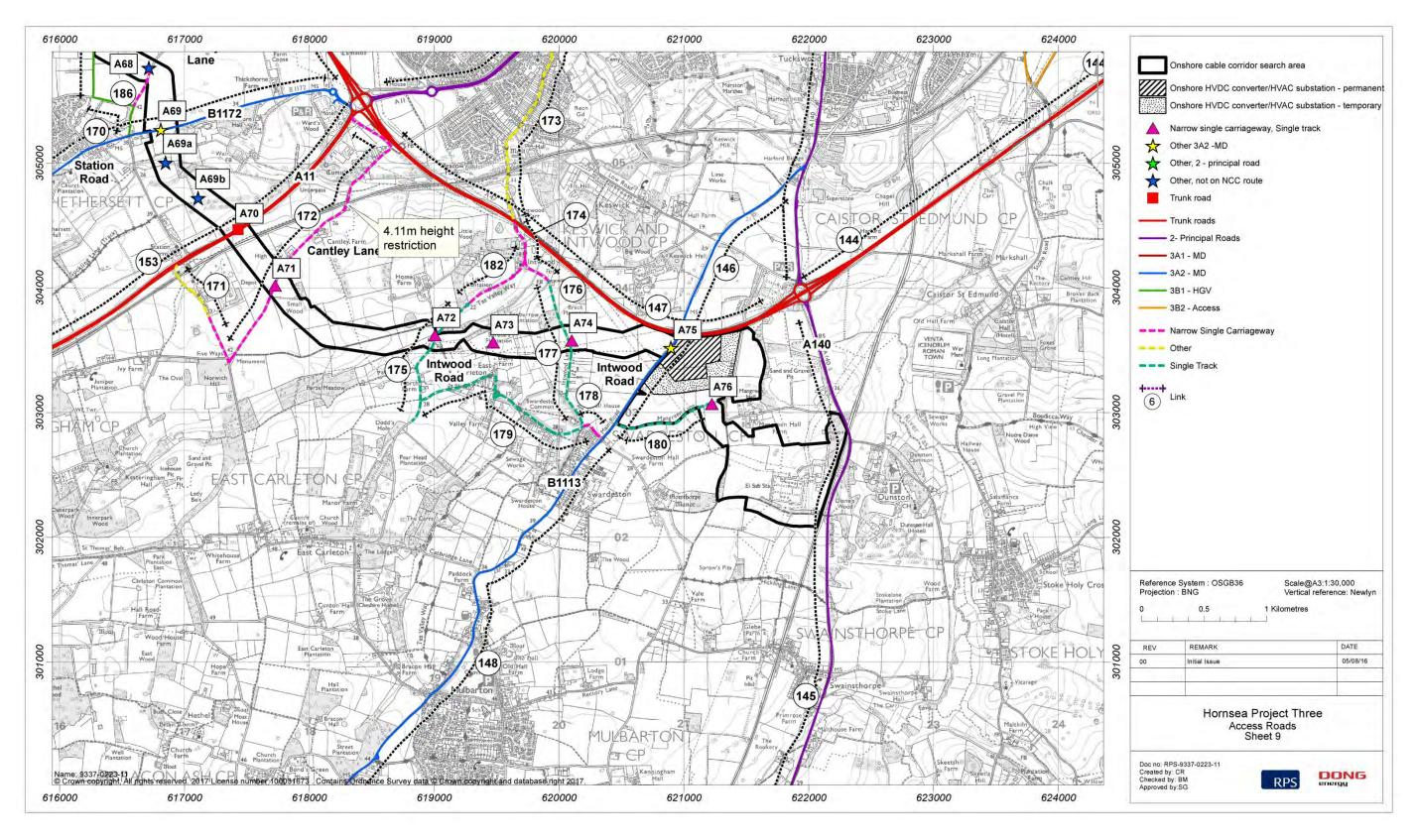


Figure 7.1: Strategic road network overview and potential access locations.



