

Preliminary Environmental Information Report: Annex 10.2 – Seascape and Visual Resources Wirelines

Date: July 2017



Offshore Wind Farm





Environmental Impact Assessment

Preliminary Environmental Information Report

Volume 5

Annex 10.2 – Seascape and Visual Resources Wirelines

Liability

This report has been prepared by RPS, with all reasonable skill, care and diligence within the terms of their contracts with DONG Energy Power (UK) Ltd.

Report Number: P6.5.10.2

Version: Final

Date: July 2017

This report is also downloadable from the Hornsea Project Three offshore wind farm website at: www.dongenergy.co.uk/hornseaproject3

DONG Energy Power (UK) Ltd.

5 Howick Place,

London, SW1P 1WG

© DONG Energy Power (UK) Ltd, 2017. All rights reserved

Front cover picture: Kite surfer near one of DONG Energy's UK offshore wind farms © DONG Energy Hornsea Project Three (UK) Ltd., 2016.

Prepared by: RPS Checked by: Julian Carolan Accepted by: Sophie Banham Approved by: Sophie Banham







List of Figures

| Figure 1: | RYA and Ferry Routes and Oil Platforms with Layout B Upper Blade Tip ZTV. | 1 |
|------------|---|----|
| Figure 2: | Viewpoint 1: Newcastle to Amsterdam Ferry Route – 75° and 180° FOV (Layout A) | 2 |
| Figure 3: | Viewpoint 2: Newcastle to Amsterdam Ferry Route – 75° and 180° FOV (Layout A) | 3 |
| Figure 4: | Viewpoint 3: Newcastle to Amsterdam Ferry Route – 75° and 180° FOV (Layout A) | 4 |
| Figure 5: | Viewpoint 4: RYA Cruising Route – 75° and 180° FOV (Layout A) | 5 |
| Figure 6: | Viewpoint 5: J6A Platform – 75° and 180° FOV (Layout A). | |
| Figure 7: | Viewpoint 6: Murdoch Platform – 75° and 180° FOV (Layout A) | 7 |
| Figure 8: | Viewpoint 1: Newcastle to Amsterdam Ferry Route – 75° and 180° FOV (Layout B) | 8 |
| Figure 9: | Viewpoint 2: Newcastle to Amsterdam Ferry Route – 75° and 180° FOV (Layout B) | 9 |
| Figure 10: | Viewpoint 3: Newcastle to Amsterdam Ferry Route – 75° and 180° FOV (Layout B) | 10 |
| Figure 11: | Viewpoint 4: RYA Cruising Route – 75° and 180° FOV (Layout B) | 11 |
| Figure 12: | Viewpoint 5: J6A Platform – 75° and 180° FOV (Layout B). | 12 |
| Figure 13: | Viewpoint 6: Murdoch Platform – 75° and 180° FOV (Layout B) | |
| - | | |





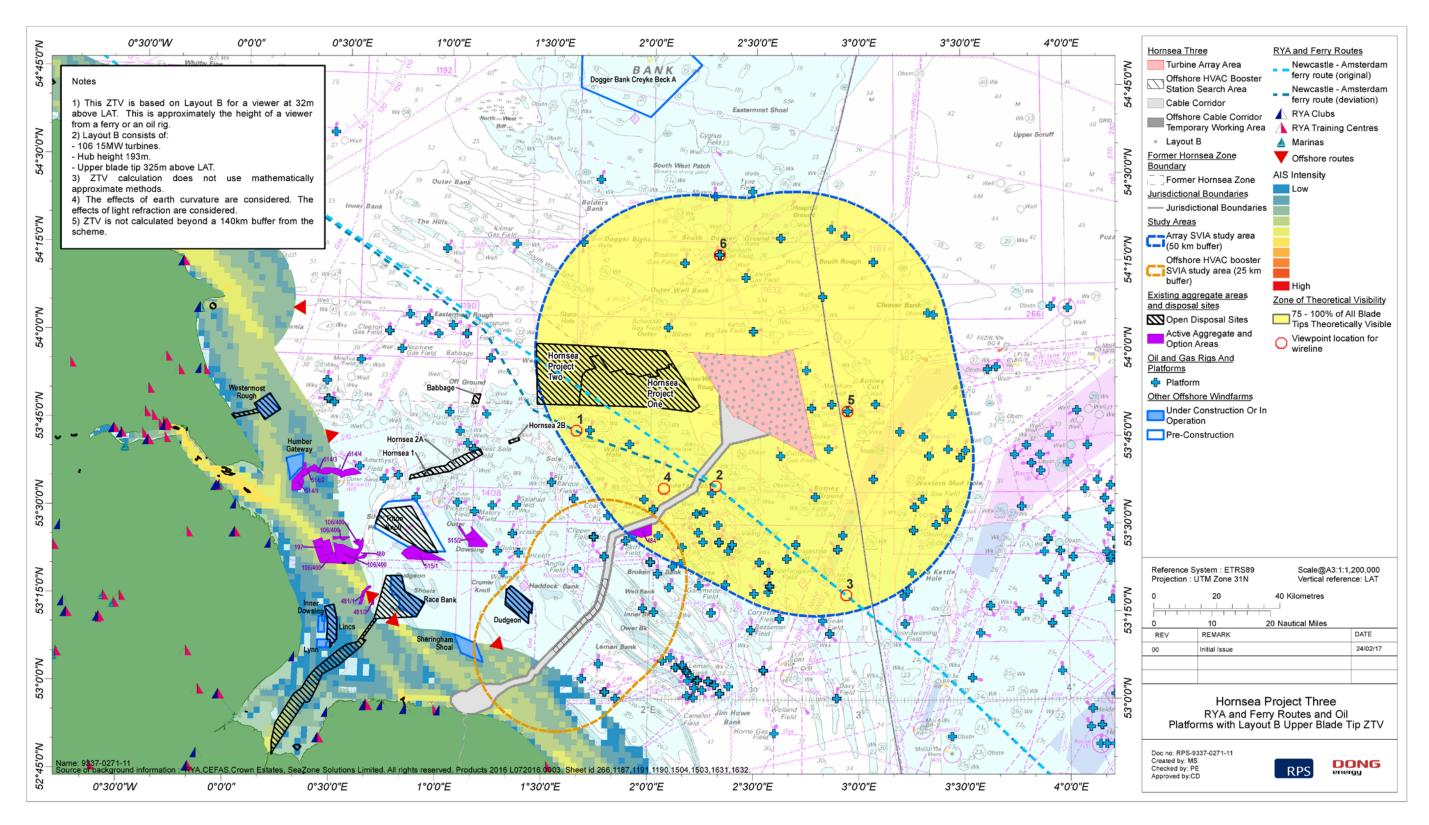


Figure 1: RYA and Ferry Routes and Oil Platforms with Layout B Upper Blade Tip ZTV.








| roject One Hornsea Three - Layout A | |
|--|---|
| | |
| | |
| | |
| | |
| | |
| 1 to the | |
| ላል እንዲ እንዲ ለየትሮ የእንዲቀር እንዲቀር እንዲ የሆኑ የሆኑ እንዲ የሚጠላሉ እንዲቀር እንዲቀር የሆኑ የሆኑ ላይ የሆኑ የሆኑ የሆኑ የሆኑ የሆኑ የሆኑ የሆኑ የሆኑ የሆኑ የ የሆኑ እንዲ እንዲ ለየትሮ የእንዲቀር እንዲቀር እንዲቀር እንዲ የሚጠላሉ የሆኑ እንዲቀር እንዲቀር የሆኑ | an la dal di su deservit d'an internet de la servici de la companya de la companya de la companya de la company |
| | |
| | |
| | |
| | |
| | |
| | |
| WGS 84 Datum: 53° 45.680' N 1° 38.506' E | |
| Viewpoint height: 26.5m LAT | |
| Distance to site: 45 km | |
| Distance to site. 45 km | |
| Horizontal field of view: 75° | |
| Viewing distance: 300mm @ A3 | Viewpoint 1: Newcastle to Amster |
| | Viewpoint 1. Newcastle to Anister |
| | |
| | |
| | |
| | |
| Hornsea Project One Hornsea Three - Layout | A |
| | |
| | |
| | |
| | |
| | |
| 11 1 th 1 1 1 th 1 th 1 th 1 th 1 th 1 | |
| | |
| | |
| | |
| | |
| | |
| | |
| | |
| | |
| | |
| WGS 84 Datum; 53° 45.680' N 1° 38.506' E | |
| WGS 84 Datum: 53° 45.680' N 1° 38.506' E Viewpoint height: 26.5m LAT | |
| WGS 84 Datum: 53° 45.680' N 1° 38.506' E Viewpoint height: 26.5m LAT Distance to site: 45 km | |
| WGS 84 Datum: 53° 45.680' N 1° 38.506' E Viewpoint height: 26.5m LAT Distance to site: 45 km Direction of view: east | |
| WGS 84 Datum: 53° 45.680' N 1° 38.506' E Viewpoint height: 26.5m LAT Distance to site: 45 km | Viewpoint 1: Newcastle to Amsterd |

Figure 2: Viewpoint 1: Newcastle to Amsterdam Ferry Route – 75° and 180° FOV (Layout A).










| | Hornsea Three - Layout A |
|--|--------------------------------|
| | nonisea ninee - Layout A |
| | |
| | |
| | |
| | |
| | |
| | |
| | |
| | |
| | |
| | |
| | |
| | |
| | |
| | |
| | |
| VGS 84 Datum: 53° 36.494' N 2° 18.857' E | |
| /iewpoint height: 26.5m LAT | |
| Distance to site: 23 km | |
| Direction of view: northeast | |
| Horizontal field of view: 75° | |
| Viewing distance: 300mm @ A3 | Viewpoint 2: Newcastle to Ams |
| | |
| Hornsea Project One | Hornsea Three - Layout A |
| | |
| | |
| | |
| | |
| | |
| VGS 84 Datum: 53° 36.494' N 2° 18.857' E | |
| /iewpoint height: 26.5m LAT | |
| Distance to site: 23 km | |
| Direction of view: northeast | |
| Horizontal field of view: 180° | |
| torizonial noise of flotti too | |
| Viewing distance: 126mm @ A3 | Viewpoint 2: Newcastle to Amst |

Figure 3: Viewpoint 2: Newcastle to Amsterdam Ferry Route – 75° and 180° FOV (Layout A).










| | Herrore Three Levent A | |
|--|---------------------------------------|-----------------------|
| | Hornsea Three - Layout A | |
| | | |
| | | |
| | | |
| | | |
| | | |
| | | |
| | · · · · · · · · · · · · · · · · · · · | |
| | | |
| | | |
| | | |
| | | |
| | | |
| | | |
| | | |
| | | |
| WGS 84 Datum: 53° 17.962' N 2° 56.452' E | | |
| Viewpoint height: 26.5m LAT | | |
| Distance to site: 45 km | | |
| | | |
| Direction of view: north | | |
| Horizontal field of view: 75° | | |
| Viewing distance: 300mm @ A3 | Viewpoint 3 | 3: Newcastle to Amste |
| | Hornsea Three - Layout A | |
| | | |
| | | |
| WGS 84 Datum: 53° 17.962' N 2° 56.452' E | | |
| WGS 84 Datum: 53° 17.962' N 2° 56.452' E Viewpoint height: 26.5m LAT | | |
| Viewpoint height: 26.5m LAT | | |
| Viewpoint height: 26.5m LAT Distance to site: 45 km | | |
| Viewpoint height: 26.5m LAT Distance to site: 45 km Direction of view: north | | |
| Viewpoint height: 26.5m LAT Distance to site: 45 km Direction of view: north Horizontal field of view: 180° | | |
| Viewpoint height: 26.5m LAT Distance to site: 45 km Direction of view: north | Viewpoint 3: | Newcastle to Amste |

Figure 4: Viewpoint 3: Newcastle to Amsterdam Ferry Route – 75° and 180° FOV (Layout A).





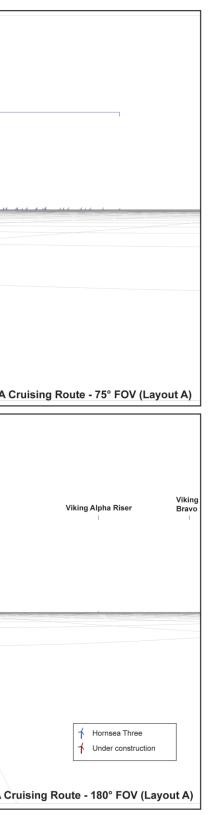




| | Hornsea Three - Layout A | |
|-------------|---|------------------------------|
| | | |
| | | |
| | | |
| | | |
| | | |
| | | |
| | | the a start to a date a date |
| | | |
| | | |
| | | |
| | | |
| | | |
| | | |
| | | |
| | WGS 84 Datum: 53° 36.000' N_2° 3.892' E | |
| | Viewpoint height: 4.0m LAT | |
| | Distance to site: 32 km | |
| | Direction of view: northeast | |
| | Horizontal field of view: 75° | |
| | Viewing distance: 300mm @ A3 | Viewpoint 4: RYA |
| | | |
| | | |
| | | |
| | | |
| ppu | | |
| 1-6.ii | | |
| VPs | | |
| utA \ | Hornsea Project One Hornsea Three - Layout A | |
| Layo | | |
| nes | | |
| Wireli | | |
| 05 - V | | |
| 002_0 | | |
| <u>65_0</u> | | |
| /102 | | |
| /ings | | |
| Draw | | |
| ech/ | | |
| ort/] | | |
| Supp | | |
| hics | | |
| Grapt | WOR 84 Deturn 52° 26 000' N 2° 2 900' F | |
| VIAC | WGS 84 Datum: 53° 36.000' N 2° 3.892' E Viewpoint height: 4.0m LAT | |
| 3 S | Distance to site: 32 km | |
| nsea | Distance to site: 32 km Direction of view: northeast | |
| Hor | Horizontal field of view: 180° | |
| 0265 | Viewing distance: 126mm @ A3 | Viewpoint 4: RYA |
| S:\1(| | viewpoint 4. RTA |
| | | |

Figure 5: Viewpoint 4: RYA Cruising Route – 75° and 180° FOV (Layout A).










| | Hornsea Three - Layout A Hornsea Project One |
|---|---|
| | |
| | |
| | |
| | |
| *************************************** | これ、南日、小市市、北小市、小市市市市市、南市、市大市、市大市、市大市、市大市、市大市、市大市、市大市、市大市 |
| | |
| | |
| | |
| | |
| | |
| | |
| WGS 84 Datum: 53° 49.448' N 2° 56.717' E Viewpoint height: 26.5m LAT | |
| Distance to site: 13 km | |
| Direction of view: west | |
| Horizontal field of view: 75° Viewing distance: 300mm @ A3 | Viewpoin |
| Viewing distance. Soonini @ AS | Viewpoint |
| | |
| | |
| n | |
| | |
| | |
| | Hornsea Three - Layout A Hornsea Project One |
| | |
| | |
| | |
| | |
| g | 1914 47 44 34 34 4 48 4 48 4 48 4 48 4 48 4 |
| | |
| | |
| | |
| r o dd | |
| | |
| WGS 84 Datum: 53° 49.448' N 2° 56.717' E | |
| WGS 84 Datum: 53° 49.448 N 2° 56.717 E Viewpoint height: 26.5m LAT | |
| Distance to site: 13 km | |
| Direction of view: west | |
| Horizontal field of view: 180° Viewing distance: 126mm @ A3 | Viewpoint |
| | viewpoint |

Figure 6: Viewpoint 5: J6A Platform – 75° and 180° FOV (Layout A).










| | | Hornsea Three | ee - Layout A | | |
|--|---|--|---|-------------------------------|-----------------|
| | | | | | 1 |
| | | | | | |
| | | | | | |
| | | | | | |
| | | | | | |
| | | | | | |
| | | | | | |
| | 本 · · · · · · · · · · · · · · · · · · · | and a state of the state of the south of the state of the | at the state of the | * ******** *** **** **** **** | 1 + 111 |
| | | | | | |
| | | | | | |
| | | | | | |
| | | | | | |
| | | | | | |
| | | | | | |
| | | | | | |
| | | | | | |
| WGS 84 Datum: 54° 16.094' N 2° 19.378' E | | | | | |
| Viewpoint height: 31.5m LAT | | | | | |
| Distance to site: 32 km | | | | | |
| Direction of view: south | | | | | |
| Horizontal field of view: 75° | | | | | |
| Viewing distance: 300mm @ A3 | | | | | Viewpoint 6: N |
| Viewing distance. Southin & As | | | T. | | viewpoint o. ii |
| | , | Hornsea Three - L | _ayout A | Hornsea Project One | |
| WGS 84 Datum: 54° 16.094' N 2° 19.378' E Viewpoint height: 31.5m LAT Distance to site: 32 km Direction of view: south Horizontal field of view: 180° | | | | | |
| Viewing distance: 126mm @ A3 | | | | | Viewpoint 6: M |
| viewing distance. 120mm (@ AS | | | | | |

Figure 7: Viewpoint 6: Murdoch Platform – 75° and 180° FOV (Layout A).










| Meet Of | | |
|---|---|--|
| Neget One | | |
| Normal Project Com | Horneea Three - Lavout B | |
| WGS M Datum: SY 45.880 N 1 * 28.50° E Verwyoot Hait to Son L4T Diedoo d wur wat Noticoulai Haid of wire: 73° Verwyo distance: 300 mm @ A3 Verwpoint 1: Newcastle to Amste Noticoulai Haid of wire: 73° Newcastle to A d to the | roject One | |
| VGS & Datum 53' 46.60 N 1' 28 507 E Veryon free: 1: 50 - 50 - 41 Difference 10: 60 - 50 - 50 - 50 - 50 - 50 - 50 - 50 - | | |
| WGS M Datum: SY 45.880 N 1 * 28.50° E Verwyoot Hait to Son L4T Diedoo d wur wat Noticoulai Haid of wire: 73° Verwyo distance: 300 mm @ A3 Verwpoint 1: Newcastle to Amste Noticoulai Haid of wire: 73° Newcastle to A d to the | | |
| VKS M Chaum: 51 45.00 V N I 10.50 F E Veryopit Above Sign LAT Direction of view wat Hornsed Project One Normsed These: Layout B Normsed These | | |
| VKS M Chaum: 51 45.00 V N I 10.50 F E Veryopit Above Sign LAT Direction of view wat Hornsed Project One Normsed These: Layout B Normsed These | | |
| VKS M Chaum: 51 45.00 V N I 10.50 F E Veryopit Above Sign LAT Direction of view wat Hornsed Project One Normsed These: Layout B Normsed These | A Li Al I A I A I A I A I A I A I A I A I A | |
| Vewpoint 1: Newcastle to Amste Direction of view east Horizontal field of view, 75° Viewpoint 1: Newcastle to Amste Memess Project One Homess Time - Layout B Homess Time - Layout B | | hahan a na han an a |
| Vewpoint 1: Newcastle to Amste Direction of view east Horizontal field of view, 75° Viewpoint 1: Newcastle to Amste Memess Project One Homess Time - Layout B Homess Time - Layout B | | |
| Vewpoint 1: Newcastle to Amste Direction of view east Horizontal field of view, 75° Viewpoint 1: Newcastle to Amste Memess Project One Homess Time - Layout B Homess Time - Layout B | | |
| Vewpoint 1: Newcastle to Amste Direction of view east Horizontal field of view, 75° Viewpoint 1: Newcastle to Amste Memess Project One Homess Time - Layout B Homess Time - Layout B | | |
| Vewpoint 1: Newcastle to Amste Direction of view east Horizontal field of view, 75° Viewpoint 1: Newcastle to Amste Memess Project One Homess Time - Layout B Homess Time - Layout B | | |
| Vewpoint 1: Newcastle to Amste Direction of view east Horizontal field of view, 75° Viewpoint 1: Newcastle to Amste Memess Project One Homess Time - Layout B Homess Time - Layout B | | |
| Vewpoint 1: Newcastle to Amste Direction of view east Horizontal field of view, 75° Viewpoint 1: Newcastle to Amste Memess Project One Homess Time - Layout B Homess Time - Layout B | | |
| Vewpoint 1: Newcastle to Amste Direction of view east Horizontal field of view, 75° Viewpoint 1: Newcastle to Amste Memess Project One Homess Time - Layout B Homess Time - Layout B | WGS 84 Datum: 53° 45.680' N 1° 38.506' E | |
| Direction of view: east Horizontal field of view: 75° Vewing distance: 300 mm @ A3 Horizontal field of view: 26° Horizontal field of view: 26° Vewpoint 1: Newcastle to Amster Horizontal field of view: 26° Vewpoint 1: Newcastle to Amster Horizontal field of view: 16° | | |
| Herizantal feld of view. 75" Viewing distance: 300mm @ A3 Nomese Project One Nomese One Nomese Project One Nomese One Nomese Project One Nom | Distance to site: 45 km | |
| Vewing distance: 300mm @A3 | | |
| Homese Project One Homese Project One WCS 84 Datum: 53* 45 680' N 1* 38.506' E Verypoint height 28.506' E Verypoint height 28.506' E Verypoint height 28.506' E Verypoint height 28.506' E | | |
| Homese Project One N i fi fi fi i fi di i fi di di i fi di di i fi di | Viewing distance: 300mm @ A3 | Viewpoint 1: Newcastle to Amster |
| WGS 84 Datum: 53° 45.680' N 1° 38.506' E Viewpoint height: 26.5m LAT Distance to site: 45 km Direction of view: east Horizontal field of view: 180° | Hornsea Three - Layout | t B |
| Viewpoint height: 26.5m LAT Distance to site: 45 km Direction of view: east Horizontal field of view: 180° | 1.1 ปีง 15 ง ส14ป ง 1 ง1 | |
| Viewpoint height: 26.5m LAT Distance to site: 45 km Direction of view: east Horizontal field of view: 180° | | |
| Viewpoint height: 26.5m LAT Distance to site: 45 km Direction of view: east Horizontal field of view: 180° | | |
| Viewpoint height: 26.5m LAT Distance to site: 45 km Direction of view: east Horizontal field of view: 180° | | |
| Distance to site: 45 km Direction of view: east Horizontal field of view: 180° | | |
| Direction of view: east Horizontal field of view: 180° | | |
| Horizontal field of view: 180° | | |
| Viewpoint 1: Newcastle to Amster | | |
| | Viewing distance: 126mm @ A3 | Viewpoint 1: Newcastle to Amsterd |

Figure 8: Viewpoint 1: Newcastle to Amsterdam Ferry Route – 75° and 180° FOV (Layout B).





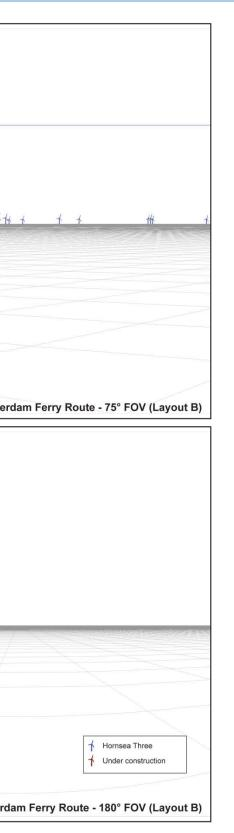




| | Hornsea Three - Layout B | |
|---|---------------------------------------|-----------------------------|
| | | |
| | | |
| | | |
| | | |
| · + + + + + + + + + + + + + + + + + + + | * * * * * * * * * * * * * * * * * * * | K+++ + + + + +- |
| | | |
| | | |
| | | |
| | | |
| | | |
| | | |
| WGS 84 Datum: 53° 36.494' N 2° 18.857' E | | |
| Viewpoint height: 26.5m LAT | | |
| Distance to site: 23 km Direction of view: northeast | | |
| Direction of view: northeast Horizontal field of view: 75° | | |
| Viewing distance: 300mm @ A3 | Viewp | oint 2: Newcastle to Amste |
| | | |
| Hornsea Project One | Hornsea Three - Layout B | |
| | | |
| | | |
| | | |
| | | |
| and a second and a second contract to the second contract to the second contract to the second second second se | | |
| The second s | | |
| | | |
| | | |
| | | |
| | | |
| | | |
| WGS 84 Datum: 53° 36.494' N 2° 18.857' E | | |
| Viewpoint height: 26.5m LAT | | |
| Distance to site: 23 km Direction of view: northeast | | |
| Horizontal field of view: 180° | | |
| Viewing distance: 126mm @ A3 | Viewpo | oint 2: Newcastle to Amster |
| | | |

Figure 9: Viewpoint 2: Newcastle to Amsterdam Ferry Route – 75° and 180° FOV (Layout B).










| | Hornsea Three - Layout B | |
|--|--|----------------------------------|
| | | |
| | and an and the second states and the second sector the second sector the second sector and | , 14 4. |
| | | |
| | | |
| | | |
| | | |
| | | |
| WGS 84 Datum: 53° 17.962' N 2° 56.452' E | | |
| Viewpoint height: 26.5m LAT | | |
| Distance to site: 45 km | | |
| Direction of view: north | | |
| Horizontal field of view: 75° | | |
| | | |
| Viewing distance: 300mm @ A3 | | Viewpoint 3: Newcastle to Amste |
| Viewing distance: 300mm @ A3 | Homsea Three - Layout B | Viewpoint 3: Newcastle to Amste |
| | Hornsea Three - Layout B | Viewpoint 3: Newcastle to Amste |
| | Hornsea Three - Layout B | Viewpoint 3: Newcastle to Amste |
| | Hornsea Three - Layout B | Viewpoint 3: Newcastle to Amste |
| | Hornsea Three - Layout B | Viewpoint 3: Newcastle to Amste |
| | Hornsea Three - Layout B | Viewpoint 3: Newcastle to Amste |
| | Hornsea Three - Layout B | Viewpoint 3: Newcastle to Amste |
| WGS 84 Datum: 53° 17.962' N 2° 56.452' E | Hornsea Three - Layout B | Viewpoint 3: Newcastle to Amste |
| WGS 84 Datum: 53° 17.962' N 2° 56.452' E Viewpoint height: 26.5m LAT | Hornsea Three - Layout B | Viewpoint 3: Newcastle to Amste |
| WGS 84 Datum: 53° 17.962' N 2° 56.452' E Viewpoint height: 26.5m LAT Distance to site: 45 km Direction of view: north | Homsea Three - Layout B | Viewpoint 3: Newcastle to Amste |
| WGS 84 Datum: 53° 17.962' N 2° 56.452' E Viewpoint height: 26.5m LAT Distance to site: 45 km | Hornsea Three - Layout B | Viewpoint 3: Newcastle to Amster |

Figure 10: Viewpoint 3: Newcastle to Amsterdam Ferry Route – 75° and 180° FOV (Layout B).



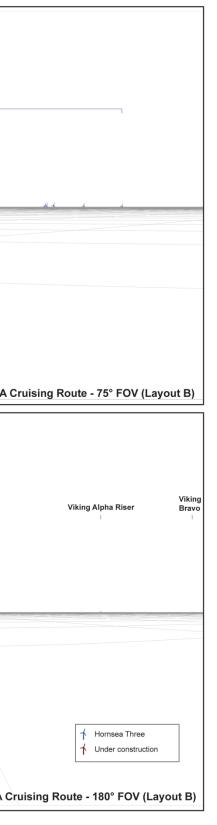




| | | | Hornsea Three - Layout B | |
|--|------------------------------------|--|--|---|
| | | | | |
| | | | | |
| | | | | |
| | | | | |
| | | | | |
| the set had be abled to be set a set of | the share and the share a state of | and a the same the same the state | which the set is the the the the the the | the test of the test of the test of the |
| | | | | |
| | | | | |
| | | | | |
| | | | | |
| | | | | |
| | | | | |
| | | | | |
| WGS 84 Datum: 53° 36.000' N 2° 3.892' E | | | | |
| Viewpoint height: 4.0m LAT | | | | |
| Distance to site: 32 km | | | | |
| Direction of view: northeast | | | | |
| Horizontal field of view: 75° | | | | |
| Viewing distance: 300mm @ A3 | | | | Viewpoint 4: RY |
| | | | | |
| | | | | |
| | | | | |
| | | | | |
| | | | | |
| | | | | |
| | | | | |
| | | | Hornsea Three - Lavout B | |
| Hornsea Project (| Dne r | | Hornsea Three - Layout B | |
| | One r | | Hornsea Three - Layout B | |
| Hornsea Project (| One r | | Hornsea Three - Layout B | |
| Hornsea Project (| Оne Г | | Hornsea Three - Layout B | |
| Hornsea Project (| Dne Г | | Hornsea Three - Layout B | — |
| Hornsea Project (| Dne r | | Hornsea Three - Layout B | |
| Hornsea Project (| One | | Hornsea Three - Layout B | |
| Hornsea Project (| | 111- 11-11 -1-11-1-1-1-1-1-1-1-1-1-1-1-1 | Hornsea Three - Layout B | |
| Hornsea Project (| Dne | ne te te me te mentat e se a sectific a sur stars state. | Hornsea Three - Layout B | |
| Hornsea Project (| Dne | an to the state of the state of the state of the | Hornsea Three - Layout B | |
| Hornsea Project (| Dne | | Hornsea Three - Layout B | |
| Hornsea Project (| Dne | | Hornsea Three - Layout B | |
| Hornsea Project (| Dne | 111-11-11 (11-11) (1 - 1 - 1 - 11-11) (1 - 1 - 1 - 11-11) | Hornsea Three - Layout B | |
| | Dne 「 | | Hornsea Three - Layout B | |
| Hornsea Project (WGS 84 Datum: 53° 36.000' N 2° 3.892' E | Dne | | Hornsea Three - Layout B | |
| WGS 84 Datum: 53° 36.000' N 2° 3.892' E Viewpoint height: 4.0m LAT | | | Hornsea Three - Layout B | |
| WGS 84 Datum: 53° 36.000' N 2° 3.892' E Viewpoint height: 4.0m LAT Distance to site: 32 km | | | Hornsea Three - Layout B | |
| WGS 84 Datum: 53° 36.000' N 2° 3.892' E Viewpoint height: 4.0m LAT Distance to site: 32 km Direction of view: northeast | One | | Hornsea Three - Layout B | |
| WGS 84 Datum: 53° 36.000' N 2° 3.892' E Viewpoint height: 4.0m LAT Distance to site: 32 km | | | Hornsea Three - Layout B | Viewpoint 4: RYA |

Figure 11: Viewpoint 4: RYA Cruising Route – 75° and 180° FOV (Layout B).









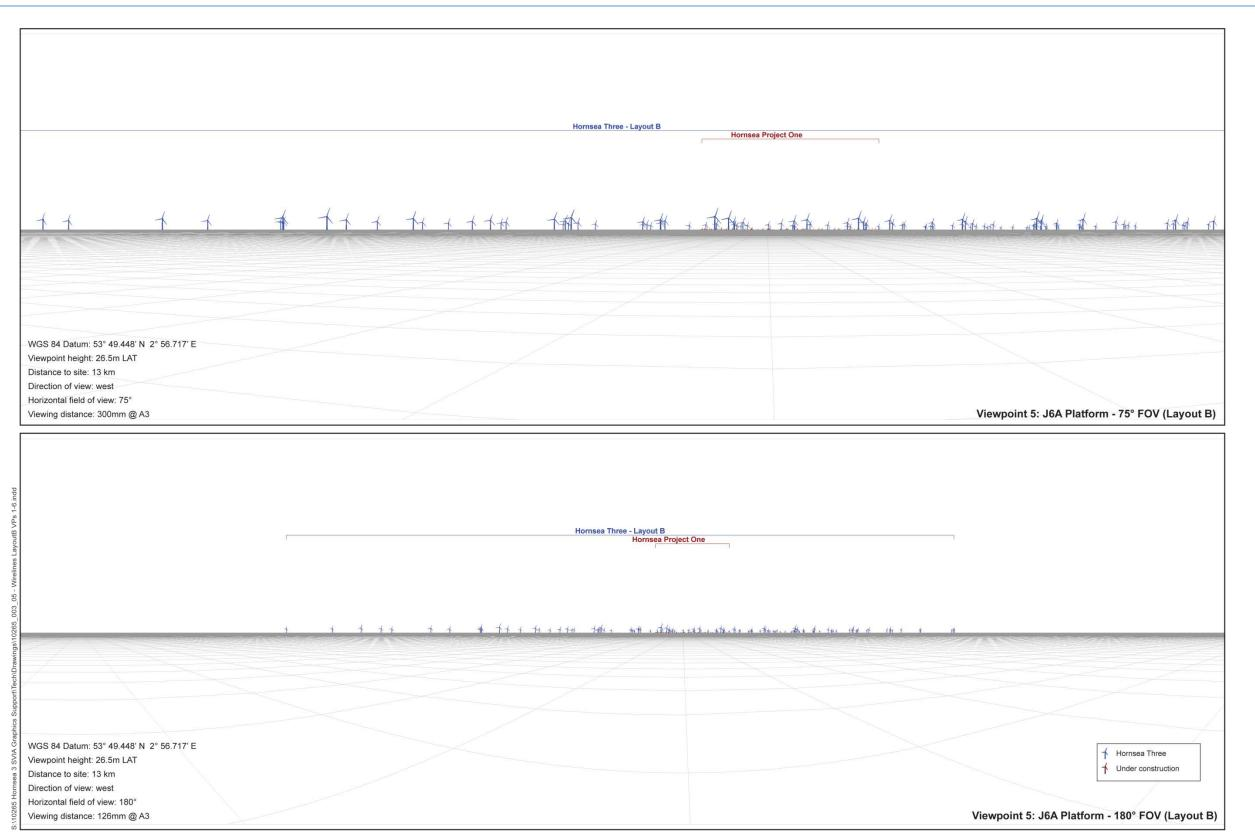


Figure 12: Viewpoint 5: J6A Platform – 75° and 180° FOV (Layout B).







| r | | |
|---|---|---|
| | | |
| | | |
| | | |
| | | |
| | Hornsea Three - Layout B | |
| | | |
| | | |
| | | |
| | | |
| | | |
| | + + + + + + + + + + + + + + + + + + + | te un atitu |
| | | |
| | | |
| | | |
| | | |
| | | |
| WGS 84 Datum: 54° 16.094' N 2° 19.378' E | | |
| Viewpoint height: 31.5m LAT | | |
| Distance to site: 32 km | | |
| Direction of view: south Horizontal field of view: 75° | | |
| Viewing distance: 300mm @ A3 | | Viewpoint 6: |
| | | - |
| | | |
| | | |
| | | |
| | | |
| | | |
| | Hornsea Three - Layout B Hornsea Project One | |
| | | |
| | | |
| | | |
| | | |
| | 1 # 41 Hard Andre Sound Hard Social Stratistic Strate at Hard Anna Hard at 41 # 141 # an Abd commence of an anna marked and a source of a | a marca a la casa a successo a successo a |
| | | |
| | | |
| | | |
| | | |
| | | |
| | | |
| WGS 84 Datum: 54° 16.094' N 2° 19.378' E Viewpoint height: 31.5m LAT | | |
| Distance to site: 32 km | | |
| Direction of view: south | | |
| Horizontal field of view: 180° | | Viewseist C. B |
| Viewing distance: 126mm @ A3 | | Viewpoint 6: M |

Figure 13: Viewpoint 6: Murdoch Platform – 75° and 180° FOV (Layout B).



