

Consultation Report: Annex 10 – Statement of Community Consultation

PINS Document Reference: A5.1.10
Planning Act 2008, s37(7)







| Consu | ltation  | Report |  |
|-------|----------|--------|--|
| COHSU | ilalivii | Keboit |  |

# Annex 10 – Statement of Community Consultation

Report Number: A5.1.10

Version: Final

Date: May 2018

This report is also downloadable from the Hornsea Project Three offshore wind farm website at:

www.hornseaproject3.co.uk

Ørsted

5 Howick Place,

London, SW1P 1WG

© Orsted Power (UK) Ltd, 2018. All rights reserved

Front cover picture: Kite surfer near a UK offshore wind farm © Orsted Hornsea Project Three (UK) Ltd., 2018.

Prepared by: Ørsted

Checked by: Katie Hales, Celestia Godbehere and Thomas Neall

Accepted by: Emily Woolfenden

Approved by: Sophie Banham





# **Table of Contents**

| Section Number | Content  |
|----------------|--|
| 1              | Notification to Local Authorities regarding consultation on draft SoCC |
| 2              | <u>Draft SoCC - Consultation Responses</u>                             |
| 3              | SoCC - Final   |
| 4              | SoCC - Advertisements  |
| 5              | List of SoCC deposit points  |





**Consultation Report: Annex 10** 

Section 1 – Notification to Local Authorities regarding consultation on draft SoCC

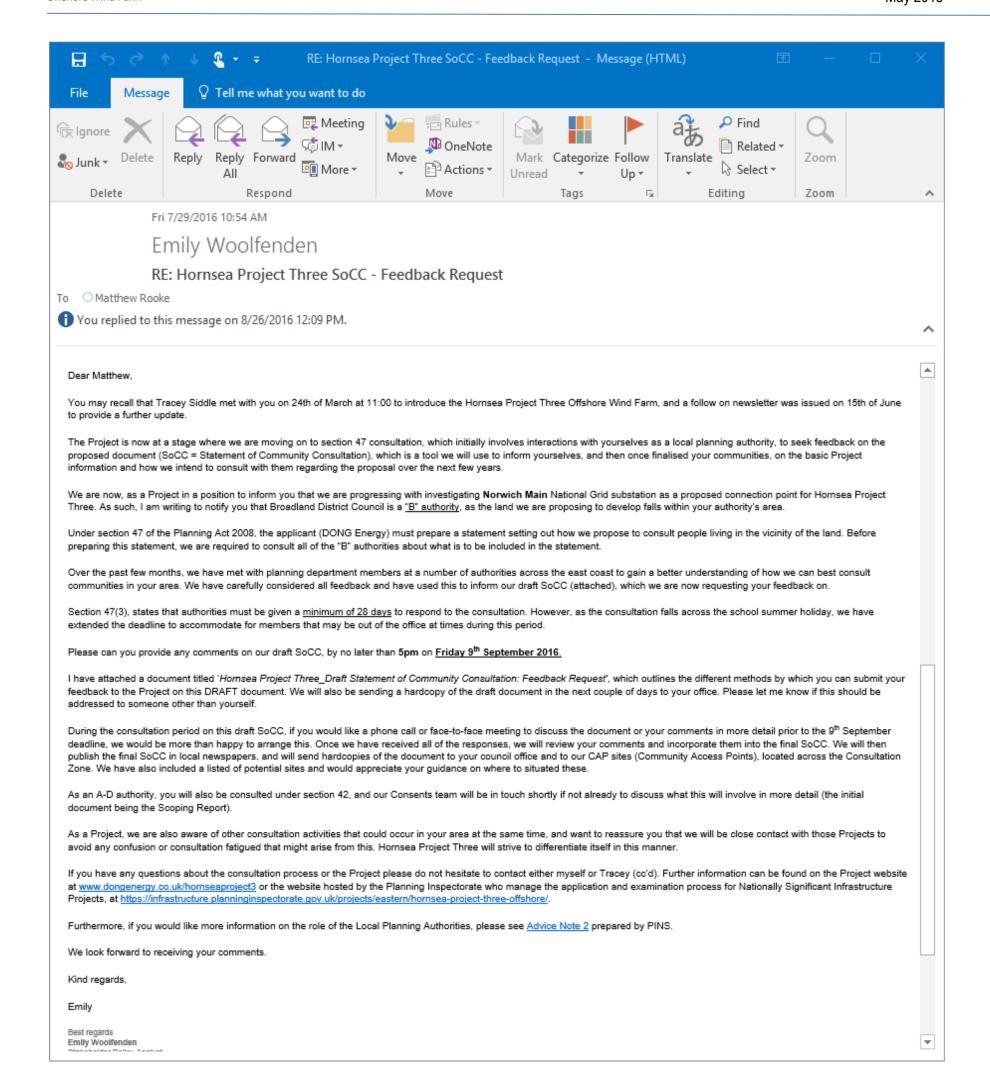
Date: May 2018

Hornsea 3

Offshore Wind Farm



















Wednesday 20th July 2016

# Draft Statement of Community Consultation (SoCC): Feedback Request

Dear Sir/Madam,

Under section 47¹ of the Planning Act 2008, the applicant (Hornsea Project Three offshore wind farm, on behalf of DONG Energy) must prepare a statement setting out how we propose to consult, about the proposed application, people living within the vicinity of the land. This statement is in the form of the Statement of Community Consultation (SoCC), which consists of a high-level summary of the proposed Project and outlines how the Project seeks to consult with local communities and other stakeholders and seek feedback regarding concerns or queries in relation to this.

The Project is not yet at a stage where an application will be submitted (this is envisaged in 2018), however before then a great deal of consultation and assessments need to occur to feed into the final application. Before preparing the final SoCC, which will be published within local newspapers and available at Community Access Points, we must consult each local authority in which the proposed development is situated, about what is to be included in that statement (final SoCC). This consultation gives you the opportunity to review and comment on our proposed methods for community consultation, and consider whether this is the most effective approach for your local communities.

Your knowledge of local culture, socio-economics, history and geography is key to understanding how we can best approach consultation, and whether the extent of our consultation is sufficient. We therefore asked you to consider <u>all aspects</u> of our draft SoCC. This will include items such as:

- Have we provided enough information on the Project and background information?
- . Is it clear on what and how the local community will be consulted?
- · Are the proposed methods appropriate for your local demographic?
- Can you think of any dates during our first round of consultation events that may not be suitable?
- Is it clear where members of the community can find out more information?

The final SoCC which needs to be issued should provide your communities with the assurance that they have full access to Project information and are aware of how they can do this and how to seek further information or issue concerns.

Duty to consult local community <a href="http://www.legislation.gov.uk/ukpga/2008/29/section/47">http://www.legislation.gov.uk/ukpga/2008/29/section/47</a>

In addition to the SoCC, we have also completed an initial stakeholder mapping exercise for your area (attached in the email), identifying:

- Key stakeholders
- Local media
- · Potential CAP sites (Community Access Points)

We would be grateful if you could review this and add any names/replacements in <u>red</u>. Additionally, it would be great if you could flag any potential CAP sites that you think might not be appropriate and/or suggest any sites that would be preferable.

Please provide any comments on the SoCC and Stakeholder Map by no later than 5pm on Friday 9th September 2016.

#### Structuring your feedback

You will receive both a hardcopy and electronic version (pdf) of the draft SoCC. Please send us your comments via one of the following formats:

- 1. Commenting directly on the pdf
- 2. Comments directly on the hardcopy
- Bullets/paragraphs in an email or letter\*

\*If you adopt approach three, please provide the relevant subheading and paragraph next to each comment.

# Sending us your feedback

- By email Please send your response including any attachments to emwoo@dongenergy.co.uk
- By mail Please send your response to the following address for:

c/o Emily Woolfenden
Hornsea Project Three Offshore Wind Farm
DONG Energy Power (UK) Ltd
5 Howick Place
Victoria
London
SW1P 1WG

#### What next?

After the deadline, we will review all of the comments and incorporate these into our final SoCC. This will then be circulate to all the local authorities in both pdf and hardcopy format, and published in local and regional newspapers.

If you have any questions please call Emily Woolfenden on 0207 811 5745.



2/2

1/2



Consultation Report: Annex 10 Section 2– Draft SoCC - Consultation Reponses

Date: May 2018
Hornsea 3

Offshore Wind Farm









# **Hornsea Project Three Offshore Wind Farm**

Summary of responses from consultees and responses, including any proposed amendments to the SoCC.

|                          |   |  | nmunity Consultation (SoCC) of responses  |
|--------------------------|---|--|---|
|                          | Consultee   | Comments from Relevant Planning Authorities  | Response by DONG Energy   |
| consult local community1 | Norfolk<br>County<br>Council<br>(NCC)             | <ul> <li>1.1 The proposed dates for the community consultation events do not raise any concerns, although NCC flagged that the local schools in Norfolk will be on half-term break between 24/10/2016 and 28/10/2016 (inclusive), which may affect some people's ability to attend the event on this week.</li> <li>1.2 NNC would like to know what being a point of deposit for various consultation documents entails, as they have limited space to store such materials.</li> <li>1.3 At a meeting with NCC members on 08/09/2016, members raised concerns about the potential confusion that might arise from multiple offshore wind farm projects consulting in the same area. It was advised that early clarity on the landfall area and route of the onshore cable systems would be welcomed and avoid confusion.</li> </ul>   | <ul> <li>1.1 Hornsea project three ("the Project") will avoid holding events during the half term window outlined by NCC.</li> <li>1.2 In the first instance, DONG Energy would like to make hardcopies of the SoCC and quarterly newsletters available at the relevant authority offices, including NCC. Such documents will only take up a very limited amount of space. Once the DCO application has been submitted, there is a statutory requirement to make the full suite of application documents available at local deposit points, which will be agreed with the relevant host authorities ("B" authorities) prior to the DCO application being submitted.</li> <li>1.3 NCC's concerns have been considered carefully by DONG Energy. Having reviewed all responses to the SoCC consultation with relevant authorities, and all technical and environmental information compiled to date, DONG Energy has been able to proceed with only one landfall and onshore cable route corridor in relation to the Project. This landfall zone lies to the North of Norwich (the more Western of the two initial landfall options shown in the draft SoCC that was issued to local planning authorities and The Planning Inspectorate) and the onshore cable route corridor proceeds in a southerly direction from there to the point of connection at Norwich Main substation. This responds directly to the concerns raised by NCC (both County members and Planning Officers), and will ensure greater clarity during the consultation process. Members of the public and other consultees should be able to identify the landfall zone and cable corridor associated with the Project and distinguish this from other projects in the area. The map displaying the onshore area has been updated accordingly in the final SoCC. There is no change to the wider Consultation Zone in order to ensure consistency in the SoCC process going forward.</li> </ul>  |
| onsult loca              | South<br>Norfolk<br>District<br>Council<br>(SNDC) | 2.1 The draft SoCC provides a useful breakdown of<br>events, and as such, South Norfolk District Council<br>(SNDC) do not wish to add anything further at this<br>stage.   | 2.1 DONG Energy welcomes such comments. No further response or action is required at this stage.  |
| Section 47(2) Duty to c  | North<br>Norfolk<br>District<br>Council<br>(NNDC) | <ul> <li>3.1 North Norfolk District Council (NNDC) is concerned that as drafted the SoCC is not very clear as to the nature of the proposed onshore developments, to allow meaningful engagement. NNDC recommend including more information on the potential impact of the onshore cable route and station facility and programme of construction in the near and long-term. For example, the factors that influence the choice of onshore cable route, what width/depth of corridor is required, how long will the programme of works take. NNDC ask that DONG Energy make reference such issues more explicitly within the SoCC.</li> <li>3.2 NNDC is supportive of consultation proposals i.e. dedicated website, stakeholder briefings and newsletters.</li> <li>3.3 NNDC pointed out error in their office opening times.</li> <li>3.4 Revisions to stakeholder map have been marked in in red.</li> <li>3.5 Consultation events</li> <li>3.5.1 NNDC suggested holding two events in NNDC one for each corridor - and inviting the town and parish councils within each corridor. NNDC suggested holding the event in Holt for the western corridor and somewhere in Stalham and/or Hoveton for the eastern corridor.</li> <li>3.5.2 NNDC is happy to provide suggestions for venues, if the project provides more details about the format of the events.</li> </ul> | <ul> <li>3.1 As detailed in section 47 of the Planning Act, the purpose of the SoCC is to set out "how the applicant proposes to consult, about the proposed application, people living in the vicinity of the land", and as such, the purpose of the SoCC is to explain how the consultation process will take place, not to provide a full explanation of the Project as a whole. The SoCC therefore only includes a short summary of the proposed onshore developments, which is not intended to be exhaustive. The Project will provide more information on the onshore elements, including the onshore cable route and width/depth of cable corridor at the community consultation events. More information will also be available in the Scoping Report, which DONG Energy intends to issue to the Planning Inspectorate in late October 2016 and publish on the Project website. Importantly, the outcomes of this community consultation will directly influence decisions on the final parameters of the Project and Development Consents Order (DCO) application. The decision to proceed with one landfall and cable route provides clarity and responds to NNDC's concern.</li> <li>3.2 DONG Energy welcomes such comments. No further response or action is required at this stage, however will plan for such briefings and coordinate available dates.</li> <li>3.3 The NNDC office times have been amended in the final SoCC.</li> <li>3.4 The revisions to the stakeholder list have been incorporated.</li> <li>3.5 Consultation events</li> <li>3.5.1 The onshore cable route corridors have been refined to now include only one Western landfall and onshore corridor (a Project Update letter dated 26th September has been issued to Local Planning Authorities explaining this, and the final SoCC updated to reflect this). As such, the applicant proposes to hold one set of community consultation events in the vicinity of Holt, as per NNDC's suggestion. Local town and parish councils near Holt will be invited to attend the event.</li> <li>3.5.2 DONG Energy suggested a potential ven</li></ul> |
|                          | Broadland<br>District<br>Council<br>(BDC)         | 4.1 Broadland District Council (BDC) are not clear in which order the sections of the SoCC should be read, which is partly due to the fold out design.  4.2 Environmental Information  4.2.1 Under the PEIR section, the final sentence refers to "seeking feedback from local communities and other stakeholders on this". The SoCC needs to explain when this is likely to take place.   | 4.1 The final SoCC will be displayed (in portrait format) in local newspapers and at our community consultation events. The A3 fold out design format will be available at the council offices and Community Access Points (CAPs) across the Consultation Zone. Fold out copies will also be available at the community consultation events for the local community to take away with them. To aid navigation through the SoCC, we have numbered each of the subheadings in the fold out version accordingly.  4.2 Environmental Information  |

<sup>&</sup>lt;sup>1</sup> Section 47 (2) before preparing the statement, the applicant must consult each local authority that is within section 43(1) about what is to be in the statement.









| onshore                         |  |  |
|---------------------------------|--|--|
|                                 | <ul> <li>4.3 Public Consultation</li> <li>4.3.1 BDC suggested amended the wording under Public Consultation to say "various locations in local planning authorities areas across the Consultation Zone."</li> <li>4.3.2 The SoCC should explain when the Consultation Summary Report will be available and how people will be notified.</li> <li>4.3.3 It is recommended that the applicant avoid the 09/11/16 for consultation events in Broadland District Council, as there is a scheduled Planning Committee.</li> <li>4.3.4 BDC recommended writing out "preliminary environmental information report" in full under the "Phase 2" title, rather than using acronym.</li> <li>4.3.5 How will respondents be notified that the results of each phase of consultation have been made public?</li> <li>4.4 Consultation Timeline</li> <li>4.4.1 This is not very clear at present. It is suggested to remove reference to section 42 and section 47 and introduce more text, with less symbols.</li> <li>4.5 Next Steps</li> <li>4.5.1 Will consultees be notified once the DCO has been submitted, and if so, how?</li> <li>4.6 How we will consult</li> <li>4.6.1 How do the briefings and stakeholder meetings fit into the rest of the consultation?</li> <li>4.7 The postcode listed for BDC is incorrect. Should be NR7 0DU.</li> <li>4.8 Revisions made to the stakeholder list and CAP sites.</li> <li>4.9 Noted that The National Trust is a large landowner within parts of the zone shown to the west of the district and will need to be consulted and kept informed.</li> </ul> | <ul> <li>4.2.1 The timings for consultation on the Preliminary Environment Information report (PEIR) are detailed within the Consultation Timeline diagram, however to make sure that this is clear within the Environmental Information section we have added the following wording" (see Consultation Timeline)".</li> <li>4.3 Public Consultation</li> <li>4.3.1 The suggested amend has been incorporated into the SoCC.</li> <li>4.3.2 A sentence has been added into the SoCC to explain how the Consultation Summary Report will be made available to members of the public.</li> <li>4.3.3 DONG Energy will aim to avoid these dates for community consultation events.</li> <li>4.3.4 The term "preliminary environmental information report" has been written out in full in the final SoCC.</li> <li>4.3.5 After each phase of community consultation, a summary report (Consultation Summary Report), capturing all of the views expressed during the community consultation events will be available on the Project website and notification of this will be sent to attendees who provided contact details at those events and the relevant authorities consulted as part of the SoCC. A note to explain this has been added to the revised SoCC.</li> <li>4.4 Consultation Timeline</li> <li>4.4.1 The Consultation Timeline has been updated and includes more text to make it clearer to members of the public.</li> <li>4.5 Next Steps</li> <li>4.5.1 Consultation event attendees (who have provided us with contact details) will be sent an email notifying them that the DCO application has been submitted. A sentence explaining that this will happen has been added to this section of the SoCC. There is also a statutory requirement to notify the public (via the posting of notices and articles in the local newspaper) and statutory consultees that the DCO application has been submitted</li> <li>4.6 How we will consult</li> <li>4.6.1 Informal briefings and stakeholder meetings will run throughout the consultation period and in tandem with any community consultation.</li> <li>4.</li></ul> |
| Norwich<br>City Counc<br>(NCiC) | <ul> <li>5.1 Norwich City Council (NCiC) noted that the document is quite "wordy", which makes it a little complicated to follow in places; however, it was understood that there is a lot of important information that we need to get across and that it may be difficult to reduce the words/simplify the language.</li> <li>5.2 There are suggested amends to opening hours for the customer centre; the centre is not open on Wednesday morning.</li> <li>5.3 It is suggested to avoid dates between 24/10/2016 – 28/10/2016 (school half term).</li> <li>5.4 The council would be happy to review list of groups to consult.</li> </ul>  | The National Trust (TNT) falls into this area will keep TNT informed.  5.1 The Applicant has noted NCiC's concern and where possible amended the text to seek to make it clearer to members of the public. As NCiC however state, there is a lot of information that needs to be explained and that should be included within the SoCC.  5.2 The opening hours have been amended.  5.3 As above (1.1) the Project will aim to avoid holding consultation events during the school half term dates provided by NCiC.  5.4 DONG Energy will send over a list of community groups that it is intended will be consulted as part of the DCO pre-application process for NCiC to review.  |

| Di                              | raft Factual C   | check of the                   | Statement of Community  | Consultation (SoCC) against   | Legislation and Guidance        |
|---------------------------------|--|--------------------------------|---|---|---------------------------------|
| The<br>Planning<br>Inspectorate | Legislation<br>/<br>Guidance   | Section                        | Requirement   | Comment   | Response by DONG Energy         |
| (PINS)*                         | PA 2008<br>and DCLG<br>Guidance<br>on pre—<br>application<br>process<br>2015 | s.42(2) and<br>paragraph<br>35 | The applicant must consult each Local Authority (LA) defined in s.43(1) about what is to be in the SoCC.  | 6.1 Outside the SoCC  | 6.1 N/A                         |
|                                 | PA 2008  | s.47(3)                        | LA deadline for<br>commenting on the draft<br>SoCC (at least 28 days)   | 6.2 Outside the SoCC but confirmed at meeting on 31st August 2016 as running from 27th July 2016 to 9th September 2016. | 6.2 N/A                         |
|                                 | PA 2008  | s.47(5)                        | Developer must have<br>regard to any response<br>from a relevant  | 6.3 N/A   | 6.3 Detailed within this table. |
|                                 | PA 2008  | s.47(za)                       | Make the statement available for inspection by the public in a way that is reasonably convenient for the public living in the vicinity of the land. | 6.4 Yes. Local media, various community information points and the project webpage.                                     | 6.4 N/A                         |
|                                 | PA 2008  | s.47(6)(a)                     | Publish SoCC in a newspaper circulating in the vicinity of the land.  | 6.5 Yes   | 6.5 N/A                         |









| PA 2008   | s.47(6)(b)          | Publish SoCC in such other<br>manner as may be<br>prescribed.   | 6.6 Yes   | 6.6 N/A  |
|---|---------------------|---|---|--|
| EIA<br>Regulations<br>2009                                    | Regulation<br>10(a) | The SoCC must state whether the development is EIA development.   | 6.7 Yes, the SoCC states the<br>project is EIA development  | 6.7 N/A  |
| EIA<br>Regulations<br>2009                                    | Regulation<br>10(b) | The SoCC must state how the developer intends to publicise and consult on preliminary environmental information.  | 6.8 Yes, covered in 'Public<br>Consultation section<br>'Phase 2' subsection,<br>along with definition of<br>PEIR in the Environmental<br>Information section.   | 6.8 N/A  |
| DCLG<br>Guidance<br>on pre-<br>application<br>process<br>2015 | Paragraph<br>20     | Is the SoCC clear on what is being consulted upon   | 6.9 Is the SoCC clear on what is being consulted upon? This is covered under The Planning Process, but PINS recommended seeking advice from Local Planning Authorities (LPAs).  | 6.9 The Applicant has sought feedback from the LPAs and has made amendments to the SoCC following receipt of such feedback. Whilst DONG Energy considers the SoCC is clear as to the nature of the Project, the SoCC has also explained more information relating to the full details of the development will be provided at the community consultation events and in the Scoping Report, which will be available for members of the public to view online.  |
| DCLG<br>Guidance<br>on pre-<br>application<br>process<br>2015 | Paragraph<br>23     | Make the Statement of Community Consultation available for inspection by the public in a way that is reasonably convenient for people living in the vicinity of the land where the development is proposed. | 6.10 It is required to make the SoCC available for inspection by the public in a way that is reasonably convenient for people living within the vicinity of the land where the development is proposed. It is suggested the applicant seek advice from the LPAs on this.    | 6.10 The applicant noted a number of local newspapers available in meetings with the LPAs. The applicant also proposes to make copies of the SoCC available in selected CAP sites across the Consultation Zone and at the LPAs. A list of proposed CAP sites was sent to the LPAs to comment on and several responses have been provided in return. These have been considered.  |
| DCLG<br>Guidance<br>on pre-<br>application<br>process<br>2015 | Paragraph<br>23     | Set a deadline for<br>consultation responses of<br>not less than 28 days from<br>the day after receipt/last<br>publication  | 6.11 The SoCC does not specify how long the consultation periods are. It only gives the final day for commenting on phase one consultation. Phase two will be second half of 2017. (The Consultation timeline however gives s47 as a minimum of 28 days.)                   | 6.11 The revised Consultation Timeline makes it clear that the section 42 consultation responses will include a minimum 28 day consultation period. The consultation responses for the community consultation periods will also be a minimum of 28 days and the deadline for feedback will be stated on the feedback forms.  |
| DCLG<br>Guidance<br>on pre-<br>application<br>process<br>2015 | Paragraph<br>24     | Is the SoCC describing a consultation process which is appropriate to the scale and nature  | 6.12 Applicant may wish to seek advice from local authorities on this aspect. You should also have regard to any comments received during the consultation process on the nature and scale of your consultation and capture how you've done so in your consultation report. | 6.12 The LPAs have been consulted regarding the proposed scale of the community consultation. No concerns have been raised in this regard. Responses appeared to find that this was an appropriate scale.  |
| DCLG<br>Guidance<br>on pre-<br>application<br>process<br>2015 | Paragraph<br>26     | Does the SoCC seek the views of other people who are not statutory consultees, but who may be significantly affected by the project?  | 6.13 Covered in 'Who will we consult?' section - the SoCC could make it clearer that anyone can comment on the application regardless of consultee statue.  | 6.13 The section "Who will we consult?" was amended to make it clearer that those being consulted as part of the SoCC includes those being significantly affected by the Project and that all are welcome to engage in the consultation process.   |
| DCLG<br>Guidance<br>on pre-<br>application<br>process<br>2015 | Paragraph<br>36     | Does the SoCC outline consultation of people living in the wider area who might be affected by the project, for example the neighbouring authority?   | 6.14 Covered in the consultation zone map   | 6.14 N/A   |
| DCLG<br>Guidance<br>on pre-<br>application<br>process<br>2015 | Paragraph<br>42     | Has the applicant made<br>reasonable efforts to<br>ensure all communities are<br>consulted  | 6.15 The SoCC could be revised to explain how consultation material can be provided for hard to reach groups  | 6.15 The LPAs have been consulted on this. The applicant has added information to the SoCC for hard to reach groups, explaining how they can access the consultation information. This includes groups who may not have access to the internet, groups will mobility issues (note: all of the community consultation events have wheelchair access), groups with disabilities who may require documents in different formats and groups who may live in an area convenient to access documentation directly. |









| DCLG<br>Guidance<br>on pre-<br>application<br>process<br>2015 | Paragraph<br>54 | Does the consultation techniques and methods ensure all local communities can access the consultation material  | 6.16 The SoCC could specify how the applicant hard to reach groups, people with mobility issues or other disabilities or people traveling into the area for work or leisure. This should be covered in the Consultation Report on submission of the application. | 6.16 Covered in response 6.15   |
|---|-----------------|---|--|---|
| DCLG<br>Guidance<br>on pre-<br>application<br>process<br>2015 | Paragraph<br>55 | Does the SoCC describe the project in a clear and non-technical language?   | 6.17 From the Planning Inspectorate's point of view it does. The applicant may also wish to confirm this with the relevant local authorities.  | 6.17 The applicant has considered all feedback from the relevant local authorities and incorporated comments into the document.   |
| DCLG<br>Guidance<br>on pre-<br>application<br>process<br>2015 | Paragraph<br>55 | Is the SoCC available in formats suitable for people with disabilities  | 6.18 The SoCC does not appear to mention any other formats and could be revised to reflect this.   | 6.18 Covered in response 6.15   |
| DCLG<br>Guidance<br>on pre-<br>application<br>process<br>2015 | Paragraph<br>55 | Is the SoCC also available in Welsh (Projects affecting Wales only)   | 6.19 <b>N</b> /A   | 6.19 N/A  |
| DCLG<br>Guidance<br>on pre-<br>application<br>process<br>2015 | Paragraph<br>56 | Has the applicant set out in the SoCC how they propose to consult those living in the vicinity of the land? They are encouraged to consider consulting beyond where they think doing so may provide more information on the impacts of their proposal e.g. traffic flows, visual impacts. | 6.20 Covered in 'How will we consult with you and the consultation zone map. See comments relating to DCLG guidance, paragraph 20.   | 6.20 Refer to response 6.9  |
| DCLG<br>Guidance<br>on pre-<br>application<br>process<br>2015 | Paragraph<br>57 | The Statement of Community Consultation should act as a framework for the community consultation generally, for example, setting out where details and dates of any events will be published  | 6.21 Covered in 'How will we consult with you?   | 6.21 N/A  |
| DCLG<br>Guidance<br>on pre-<br>application<br>process<br>2015 | Paragraph<br>57 | The Statement of Community Consultation should be made available online, at any exhibitions or other events held by applicants. It should be placed at appropriate local deposit points (e.g. libraries, council offices) and sent to local community groups as appropriate.              | 6.22 It would be helpful if the applicant could confirm this in your consultation report.  | 6.22 The SoCC will be made available online on the project website and copies will be available at all public exhibitions. Hardcopies will also be available at council offices and Community Access Points (CAPs). Full details will be included in the Consultation Report. |





Consultation Report: Annex 10 Section 3 – SoCC - Final







# HORNSEA PROJECT THREE



# PROPOSED OFFSHORE WIND FARM Statement of Community Consultation SEPTEMBER 2016

Published in accordance with Section 47(6) of the Planning Act 2008

# 1. The Purpose of Community Consultation

We at DONG Energy want to hear your views. This Statement of Community Consultation (SoCC) explains how we intend to consult with you on our proposed offshore wind farm Project as required under the Planning Act 2008.

It explains the opportunities for you to come and meet us, to ask questions and to comment on these plans. We adopt best practice for all of our projects, and would like to understand from you what will help us to do this in your area, so that we can deliver our Project responsibly and with community interests incorporated.

# 2. Background

DONG Energy is one of the leading energy groups in Northern Europe, headquartered in Denmark, with offices in London and elsewhere in the UK. We are the world leader in developing, constructing and operating offshore wind farms, with over 3,000 MW of operational capacity globally.

In August 2015, DONG Energy acquired the rights to develop the Hornsea Zone from SMart Wind Ltd, who was originally awarded the zone in The Crown Estate Round 3 bid process. To date, DONG Energy has obtained Development Consent Orders (DCOs) to develop Hornsea

This SoCC has been produced solely for the Homsea Project Three Offshore Wind Farm. which is in the early pre-application stage for a DCO. We will provide full details about what this means from a community consultation perspective in the following sections.

# 3. Hornsea Project Three Offshore Wind Farm

Homsea Project Three will be located over 120km offshore to the east of Projects One and Two, and is exploring an area of up to 696km<sup>2</sup>. The offshore wind farm will be capable of generating up to 2,400 MW of electricity, which is enough to meet the average daily needs

Electricity generated by the offshore wind farm will be brought onshore via subsea cables buried onshore before connecting into an onshore substation and the national grid.

We are currently assessing potential cable route options from various locations in the proposed landfall area, in the vicinity of the North Norfolk coastline (see Consultation Zone map highlighting the Onshore Scoping Area), and connecting into Norwich Main National Grid substation. This will be presented in the Scoping Report (see Environmental Information) and is something we will be seeking your opinion on as part of the consultation and planning process (see The Planning Process).

7. Existing National Grid power lines

## Components of a typical offshore wind farm

- 1. Offshore wind turbi Inter array cables
- 2. Offshore substation
- 3. Offshore export cable and landfall
- 4. Onshore export cable
- 5. DONG Energy onshore substatto

# Map showing the Hornsea Project Three offshore array area.

# 4.The Planning Process

ONGSTON UPO HULL

As a Nationally Significant Infrastructure Project (NSIP)2, the Project must apply for a DCO. Consents for the wind farm, offshore and onshore cable route, including substations, will be included in the DCO.

The DCO application will be examined by the Planning Inspectorate (PINS), who will consider a number of issues, including the impacts on the local area, and must be satisfied that we have undertaken sufficient pre-application consultation with statutory consultees and local communities under consultation requirements contained in section 42 and section 47 of the Planning Act 2008.

If the application is accepted for examination, PINS will then coordinate the examination of our application with an independent Examining Authority panel, who will in turn make a recommendation to the Secretary of State (SoS) for Business, Energy and Industrial Strategy. The SoS will then review and comment on this before making a decision on whether to grant a DCO.

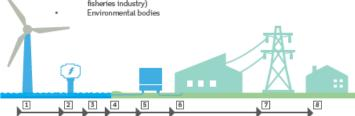
## 5. Who Will We Consult?

This consultation is open to anyone who may feel directly or indirectly impacted by our proposal to build a new offshore wind farm, and the associated onshore cable route and substation. We will consult with individuals and communities living within the vicinity of the land affected by the DCO application, who we have identified through our consultation screening exercise could be affected by, or take an active interest in our Project3.

This consultation will include relevant parish and town councils, area committees, community groups, organisations representing the local business communities and tourist boards, and we will be seeking input from your Local Planning Authority (LPA), among others, to identify

As well as this community consultation, we will be discussing the Project with a range of statutory consultees (under section 42) including:

- Local Authorities
- Owners, tenants and occupiers of the land affected by the
- DCO application
- Commercial stakeholders (including asset owners and the
  - fisheries industry)



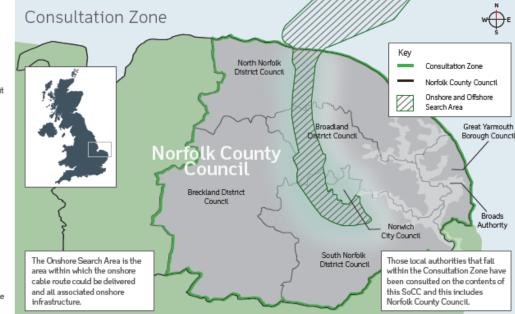
#### Advertisement

# 6. What Will We Consult On?

We will be seeking comments and suggestions on all aspects of our Project. We will encourage local communities to give us their views about the specific proposal and how it may affect them or their area, for example:

- Environmentally (e.g. landscape and visual amenity, local / marine ecology and wildlife)
- Economically (e.g. commercial activities such as shipping and fisheries, employment opportunities)
- Socially (e.g. public rights of way, noise and vibration during construction)

The Project Envelope, which are the parameters and description of the development being built, including the size, scale and construction methodologies, will be discussed at the community consultation events, with more information being available as the Project matures.



# 7. Environmental Information

In accordance with Regulation 10 of the Planning (Environmental Impact Assessment) Regulations 2009, we confirm that the offshore wind farm falls within the scope of the Environmental Impact Assessment (EIA) Directive and, as such, in parallel to this community consultation, we are undertaking an EIA of the offshore wind farm (for both offshore and onshore elements). The scope and methodology of the EIA will be issued to, and agreement sought with, regulatory bodies and relevant LPAs.

The following documentation forms part of the EIA process<sup>4</sup> and will be available to you as the application is prepared.

Scoping Report – Desk-based information on the existing offshore and onshore environments in the location of the proposed Project. The Scoping Report will present a summary of the Project Envelope parameters and describe the methodologies that will be applied to further characterise the existing environments and how any potential impacts will be assessed.<sup>5</sup>

ntal.Information Report (PEIR) – This document will build upon and utilise the Scoping Report and Scoping Opinion, and comments received from the consultation process. It will incorporate the findings of surveys and initial assessments and will enable consultees to devetop an informed view of the potential environmental effects. We will be seeking feedback from local communities and other stakeholders on this (see Consultation Timeline).

nt (ES) – The final ES will form part of the final DCO application for submission, and advance the content of the PEIR to explain the environmental effects predicted as a result of the Project. It will also further refine (where possible) the elements sought under the DCO application. It will incorporate the responses from the PEIR consultation and any further surveys undertaken (if required). It will also describe any changes to the Project Envelope and any mitigation measures that would be implemented.

Hard copies of this document and quarterly newsletters will be available at the below council offices.

North Norfolk District Council, Council Offices, Hott Road, Cromer, Norfolk, NR27 9EN Monday, Tuesday and Thursday: 8:30am-5pm, Wednesday: 10am-5pm, Friday: 8:30am-4:30pm Broadland District Council, 1 Yarmouth Road, Thorpe St Andrew, Norwich, NR7 0DU Monday-Friday: 8:30am-5pm

South Norfolk District Council, South Norfolk House, Cygnet Court, Long Stratton, Norwich, NR15 2XE Monday-Friday; 8:15am-5pm

Broads Authority, Vare House, 62-64 Thome Road, Norwich, NRI 1RY Monday-Friday, 9am-5pr

Breckland District Council, Etizabeth House, Walpole Loke, Dereham, NR19 1EE Monday-Thursday; 8am-6pn

Great Yarmouth Borough Council, Town Hall, Hall Plain, Great Yarmouth, NR30 20F Monday-Friday: 9am-5pm

Norwich City Council, City Hall, St Peters Street, Norwich, NR2 1NH Monday-Friday: 8am-5pm, Customer Centre: Monday, Tuesday, Thursday and Friday: 8:45am-5pm, Wednesday: 1pm-5p

Norfolk County Council, County Hall, Martineau Lane, Norwich, Norfolk, NR1 2DH Monday-Friday: 9am-5pn

Note: There will also be copies of the full DCO application available at some of the council offices listed above.





Advertisement

# 8. Public Consultation

The Project will hold a minimum of two rounds of community consultation events at various locations in local authorities across the Consultation Zone.

#### Phase One (non-statutory)

The publication of this document marks the start of Phase One consultation and includes the first round of community consultation events, scheduled to occur in late autumn 2016 (see table below for details). At these events, members of the public and other interested parties will be able to view information on the proposed offshore wind farm and comment on these plans 6

During and after the events, attendees will have the opportunity to complete a feedback form and comment on the proposed plans. The consultation period will last a minimum of 28 days and all feedback forms for Phase One consultation must be submitted by the end of November 2016. A period of time will then be given to enable us to review and consider your responses, and a short interim Consultation Summary Report will be produced. The Consultation Summary Report will be made available on the website and attendees will be

#### **Phase One Community Consultation Events**



Phase Two (statutory)
The second round of consultation events will take place during the second half of 2017. At this stage, we will specifically consult on the contents of the Preliminary Environmental Information Report (PEIR - see section 7) and update you on the Project. The dates and timings of these events and the deadline for feedback will be publicised nearer the time on our website (details provided below) and in local media.

Please note that all of our event venues have disabled access. Furthermore, if you require documents in different formats (e.g. braille, audio or large text) please contact us and we can make these available. If you are unable to attend a consultation event in person, you will be able to access all of the information on our website, where you can also request a

This consultation process gives you time to consider our Project and make your views known. It also enables us to consider your feedback and address any potential impacts, so that everyone's views can inform the Project as it evolves. This document has been published in local media, at various community information points and on our website to ensure maximum visibility. We will make the results of this consultation public after each phase on our website and at the locations listed at the end of this document.

In addition to the pre-application consultation detailed above, you, your community and all interested organisations will also have further opportunity to comment on the application once is has been submitted to PINS. Guidance on the process can be found on the PINS

http://infrastructure.planninginspectorate.gov.uk/legislation-and-advice/

### 9. How Will We Consult With You?

During the consultation period, we will be using a number of different methods to consult with you and our other stakeholders. These include:

etings: A mix of stand-alone events with local stakeholder groups to discuss issues of interest will be held throughout the consultation period.

on events: Meeting people and seeking feedback at a series of local community

Advertising and editorial: Publications and updates in local and social media.

Literature: Briefing notes and non-technical documents available at LPAs, libraries and on our website.

You can register your interest in the Project and sign up to receive regular newsletters on our website, or alternatively by contacting us directly (details provided below).

## 10. Next Steps

We will carefully consider and respond to the issues raised, and incorporate these into our final DCO application. Consultees will be notified via email that the application has been submitted. As part of the application, we will also publish a Consultation Report, which will:

- Describe the consultation process that we used
- List and explain how we abided by all the legal requirements for delivering the consultation, and the advice we followed
- Detail how the LPAs helped to ensure the process was right for vour area
- Provide a summary of all the consultation responses (from
- both local communities and statutory consultees) Describe the changes we have made to our application as a result of what you told us
- Explain if and why changes were not made to any areas of the application you told us needed changing
- This floure assumes a load factor of 42% and a household consumption of 4.1MWh
- This right essentials a data factor or who are an all industrials of extension properties. Source: DECC ((ally 2015).

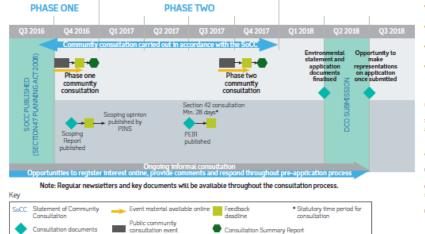
  Any energy project over 100 MM.

  You will be able to fird information on how we defined the consultation zone in our Consultation Process report, which will be available on our website, along with our other consultation documents in due course.

  A separate Habitats Regulations Assessment in relation to nature conservation
- A separate Habrias Hegulation's Assessment in relation to frature conservation areas (with European conservation status) will also be produced.
  A statutory process in the form of a Scoping Opinion coordinated by PINS will result in feedback on this form local communities and other staleholders.
  You will be able to access the event material on our website ahead of the events.
- If you do not have computer access you can request a copy of the Consultation

Send us a letter:

- If you or not have computed access you can request a copy or the constitution Summary Report by conflacting us directly.
• Online requests for feedback forms will be subject to individuals biving or working within the defined Consultation Zone, and require a degree of pressnal information (which will not be shared publicly) to be given to confirm this.











ergy.co.uk/hornseaproject3



Hornsea Project Three Offshore Wind Farm, C/o Emity Wootfenden,
DONG Energy Power (UK) Ltd,
5 Howick Place, Victoria, London, SW1P 1WG





# 1. The Purpose of Community Consultation

We at DONG Energy want to hear your views. This Statement of Community Consultation (SoCC) explains how we intend to consult with you on our proposed offshore wind farm Project as required under the Planning Act 2008.

It explains the opportunities for you to come and meet us, to ask questions and to comment on these plans. We adopt best practice for all of our projects, and would tike to understand from you what will help us to do this in your area, so that we can detiver our Project responsibly and with community interests incorporated.

# 2. Background

DONG Energy is one of the leading energy groups in Northern Europe, headquartered in Denmark, with offices in London and elsewhere in the UK. We are the world leader in developing, constructing and operating offshore wind farms, with over 3,000 MW of operational capacity

In August 2015, DONG Energy acquired the rights to develop the Homsea Zone from SMart Wind Ltd, who was originally awarded the zone in The Crown Estate Round 3 bid process. To date, DONG Energy has obtained Development Consent Orders (DCOs) to develop Homsea Project One and Homsea Project Two.

This SoCC has been produced solely for the Hornsea Project Three Offshore Wind Farm, which is in the early pre-application stage for a DCO. We will provide full details about what this means from a community consultation perspective in the following sections.

# 3. Hornsea Project Three Offshore Wind Farm

Hornsea Project Three will be located over 120km offshore to the east of Projects One and Two, and is exploring an area of up to 696km2. The offshore wind farm will be capable of generating up to 2,400 MW of electricity, which is enough to meet the average daily needs of well over

Electricity generated by the offshore wind farm will be brought onshore via subsea cables buried onshore before connecting into an onshore substation and the national grid.

We are currently assessing potential cable route options from various locations in the proposed landfall area, in the vicinity of the North Norfolk coastline (see Consultation Zone map highlighting the Onshore Scoping Area), and connecting into Norwich Main National Grid substation. This will be presented in the Scoping Report (see Environmental Information) and is something we will be seeking your opinion on as part of the consultation and planning process (see The Planning Process).



Map showing the Hornsea Project Three offshore array area.

#### Components of a typical offshore wind farm

- 1. Offshore wind turbines and Inter array cables
- 2. Offshore substattor
- 3. Offshore export cable and

6

- 4. Onshore export cable
- 5. DONG Energy onshore substation 6. Existing National Grid substation
- 7. Existing National Grid power lines

Pretiminary Environmental Information Report (PEIR) - This document will build upon and utitise the Scoping Report and Scoping Opinion, and comments received from the consultation process. It will incorporate the findings of surveys and initial assessments and will enable consultees to develop an informed view of the potential environmental effects. We will be seeking feedback from local communities and other stakeholders on this (see Consultation Timeline).

7. Environmental Information

In accordance with Regulation 10 of the Planning (Environmental Impact Assessment) Regulations 2009, we confirm that the offshore wind farm falls within the scope of the Environmental Impact Assessment (EIA)

Directive and, as such, in parallel to this community consultation, we are

onshore elements). The scope and methodology of the EIA will be issued

The following documentation forms part of the EIA process<sup>4</sup> and will be

undertaking an EIA of the offshore wind farm (for both offshore and

to, and agreement sought with, regulatory bodies and relevant LPAs.

Scoping Report - Desk-based information on the existing offshore

and onshore environments in the location of the proposed Project.

The Scoping Report will present a summary of the Project Envelope

parameters and describe the methodologies that will be applied to

further characterise the existing environments and how any potential.

available to you as the application is prepared.

impacts will be assessed.5

Final Environmental Statement (ES) - The final ES will form part of the final DCO application for submission, and advance the content of the PEIR to explain the environmental effects predicted as a result of the Project. It will also further refine (where possible) the elements sought under the DCO application. It will incorporate the responses from the PEIR consultation and any further surveys undertaken (if required). It will also describe any changes to the Project Envelope and any mitigation measures that would be implemented.

# 4. The Planning Process

As a Nationally Significant Infrastructure Project (NSIP)2, the Project must apply for a DCO. Consents for the wind farm, offshore and onshore cable route, including substations, will be included in the DCO.

The DCO application will be examined by the Planning Inspectorate (PINS), who will consider a number of issues, including the impacts on the local area, and must be satisfied that we have undertaken sufficient preapplication consultation with statutory consultees and local communities under consultation requirements contained in section 42 and section 47 of the Planning Act 2008.

If the application is accepted for examination, PINS will then coordinate the examination of our application with an independent Examining Authority panel, who will in turn make a recommendation to the Secretary of State (SoS) for Business, Energy and Industrial Strategy. The SoS will then review and comment on this before making a decision on whether to grant a DCO.

# 5. Who Will We Consult?

This consultation is open to anyone who may feel directly or indirectly impacted by our proposal to build a new offshore wind farm, and the associated on hore cable route and substation. We will consult with individuals and communities tiving within the vicinity of the land affected by the DCO application, who we have identified through our consultation screening exercise could be affected by, or take an active interest in our

This consultation will include relevant parish and town councils, area committees, community groups, organisations representing the local business communities and tourist boards, and we will be seeking input

\*This figure assumes a load factor of 42% and a household consumption of 4.1MWh per year Source: DECC (July 2015). <sup>2</sup>Any energy project over 100 MW.

from your Local Planning Authority (LPA), among others, to identify these. As well as this community consultation, we will be discussing the Project with a range of statutory consultees (under section 42) including:

2 3 4

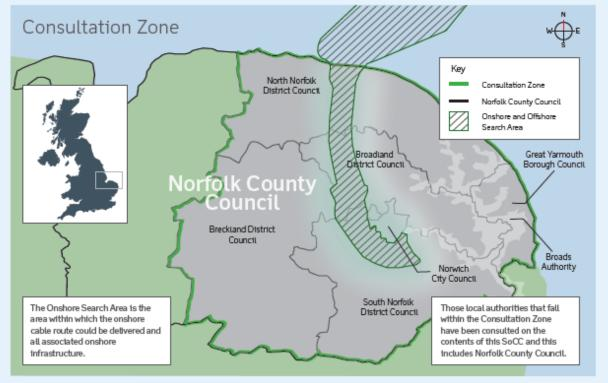
- Local Authorities
- Owners, tenants and occupiers of the land affected by the DCO application
- Commercial stakeholders (including asset owners and the fisheries industry)
- Environmental bodies

# 6. What Will We Consult On?

We will be seeking comments and suggestions on all aspects of our Project. We will encourage local communities to give us their views about the specific proposal and how it may affect them or their area, for

- Environmentally (e.g. landscape and visual amenity, local / marine ecology and wildtife)
- Economically (e.g. commercial activities such as shipping and fisheries, employment opportunities)
- Socially (e.g. public rights of way, noise and vibration during construction)

The Project Envelope, which are the parameters and description of the development being built, including the size, scale and construction methodologies, will be discussed at the community consultation events, with more information being available as the Project matures.



- 2 You will be able to find information on how we defined the consultation zone in our Consultation Process report, which will be available on our website, along with our other consultation documents in due course.
- "A separate Habitats Regulations Assessment in relation to nature conservation areas (with European conservation status) will also be produced.
- A statutory process in the form of a Scoping Opinion coordinated by PDNS will result in feedback on this from local communities and other stakeholders







contact@hornsea-project-three.co.uk Call our Freephone Information line:

www.dongenergy.co.uk/hornseaproject3

Hornsea Project Three Offshore Wind Farm,

5 Howtck Place, Victoria, London, SWIP 1WG

DONG Energy Power (UK) Ltd,

0800 0288 466

Visit our website:

@DONGEnergyUK

Send us a letter:

# 8. Public Consultation

The Project will hold a minimum of two rounds of community consultation events at various locations in local authorities across the Consultation Zone.

#### Phase One (non-statutory)

The publication of this document marks the start of Phase One consultation and includes the first round of community consultation events, scheduled to occur in late autumn 2016 (see table below for details). At these events, members of the public and other interested parties will be able to view information on the proposed offshore wind farm and comment on these plans.6

During and after the events, attendees will have the opportunity to complete a feedback form and comment on the proposed plans. The consultation period will last a minimum of 28 days and all feedback forms for Phase One consultation must be submitted by the end of November 2016. A period of time will then be given to enable us to review and consider your responses, and a short interim Consultation Summary Report will be produced. The Consultation Summary Report will be made available on the website and attendees will be notified.

Phase One Community Consultation Events

| am, Norfolk, NR11 6EL |
|-----------------------|
|                       |
| 7.7HT                 |
| NR30 2QF              |
| d, Norwich, NR4 6LQ   |
|                       |

# Phase Two (statutory)

The second round of consultation events will take place during the second half of 2017. At this stage, we will specifically consult on the contents of the Preliminary Environmental Information Report (PEIR see section 7) and update you on the Project. The dates and timings of these events and the deadline for feedback will be publicised nearer the time on our website (see back cover) and in local media.

Please note that all of our event venues have disabled access. Furthermore, if you require documents in different formats (e.g. braille, audio or large text) please contact us and we can make these available. If you are unable to attend a consultation event in person, you will be able to access all of the information on our website, where you can also request a feedback form<sup>a</sup>.

This consultation process gives you time to consider our Project and make your views known. It also enables us to consider your feedback and address any potential impacts, so that everyone's views can inform the Project as it evolves. This document has been published in local media, at various community information points and on our website to ensure maximum visibility. We will make the results of this consultation public after each phase on our website and at the locations listed at the end of this document.

In addition to the pre-application consultation detailed above, you, your community and all interested organisations will also have further opportunity to comment on the application once is has been submitted to PINS. Guidance on the process can be found on the PINS website at:

http://infrastructure.planninginspectorate.gov.uk/legislation-and-advice/

# 10. Next Steps

We will carefully consider and respond to the issues raised, and incorporate these into our final DCO application. Consultees will be notified via email that the application has been submitted. As part of the application, we will also publish a Consultation Report, which will:

- Describe the consultation process that we used
- List and explain how we abided by all the legal requirements for delivering the consultation, and the advice we followed
- Detail how the LPAs helped to ensure the process was right for your area
- Provide a summary of all the consultation responses (from both local communities and statutory consultees)
- Describe the changes we have made to our application as a result of what you told us
- Explain if and why changes were not made to any areas of the application you told us needed changing

# 11. How Will We Consult With You?

During the consultation period, we will be using a number of different methods to consult with you and our other stakeholders. These include:

ins and stakeholder meetings: A mix of stand-alone events with local stakeholder groups to discuss issues of interest will be held throughout the consultation period.

Consultation events: Meeting people and seeking feedback at a series of local community events.

Advertising and editorial: Publications and updates in local and social media.

Literature: Briefing notes and non-technical documents available at council offices, tibraries and on our website.

You can register your interest in the Project and sign up to receive regular newsletters on our website, or alternatively by contacting us directly (see Contact Us).

# 9. Consultation Timeline





You will be able to access the event material on our website ahead of the events.

1st you do not have computer access you can request a copy of the Consultation Summary Report by contacting us directly.

\*Online requests for feedback forms will be subject to individuals living or working within the defined Consultation Zone, an require a degree of personal information (which will not be shared publicly) to be given to confirm this.

Hardcopies of this document and quarterly newsletters will be available at the below council offices.

- North Norfalk District Council Council Offices, Hott Road, Cromer, Norfolk, NR27 9EN Friday: 8:30am-4:30pm
- **Broadland District Council** 1 Yarmouth Road, Thorpe St Andrew, Norwich, NR7 00U
- South Norfolk District Council South Norfolk House, Cygnet Court, Long Stratton, Norwich, NR15 2XE londay-Friday: 8:15am-5pm
- Yare House, 62-64 Thorpe Road, Norwich, NRI 1RY
- Breckland District Council Etzabeth House, Walpole Loke, Dereham, NR19 1EE
- Great Yarmouth Borough Council Town Hall, Hall Plain, Great Yarmouth, NR30 2QF
- City Hall, St Peters Street, Norwich, NR2 1NH Customer Centre: Monday, Tuesday, Thursday and Friday: 8:45am-5pm Wednesday: 1pm-5pm
- Norfolk County Council. County Hall, Martineau Lane, Norwich, Norfolk, NR1 2DH

Note: There will also be copies of the full DCO application available at some of the council offices tisted above.





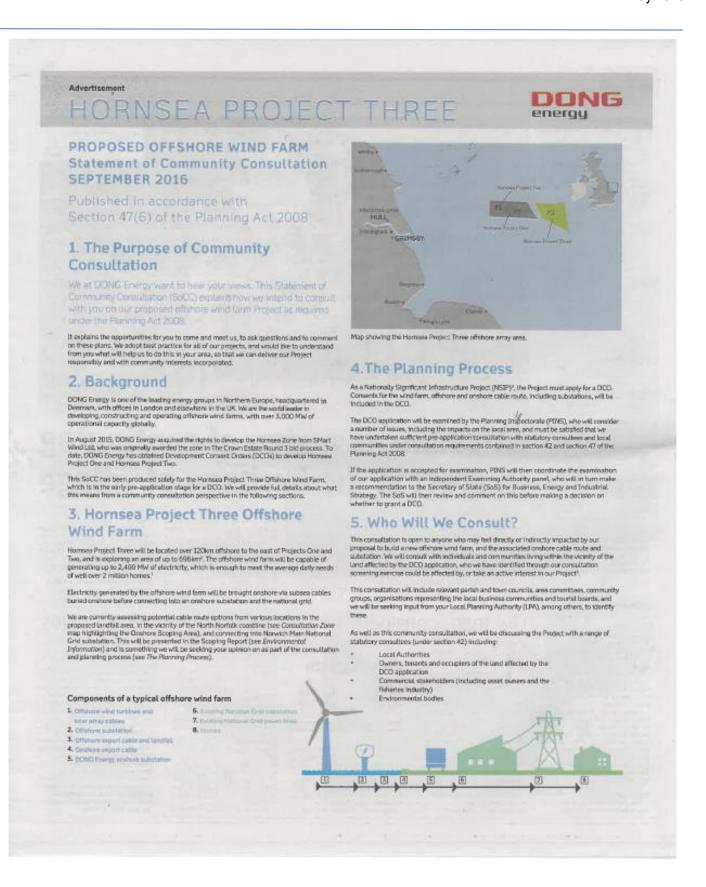
Consultation Report: Annex 10 Section 4 – SoCC - Advertisements





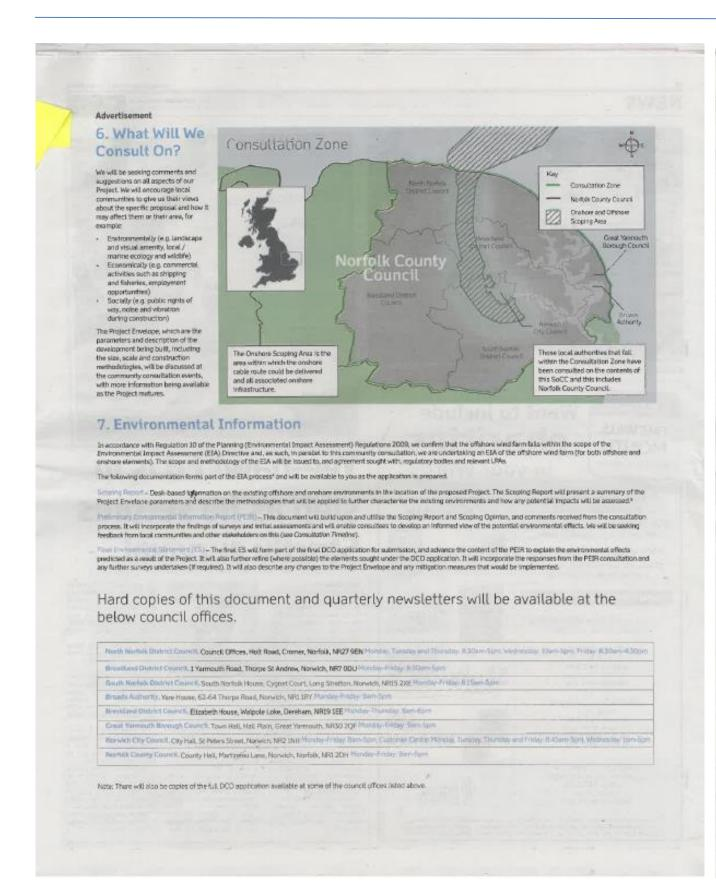


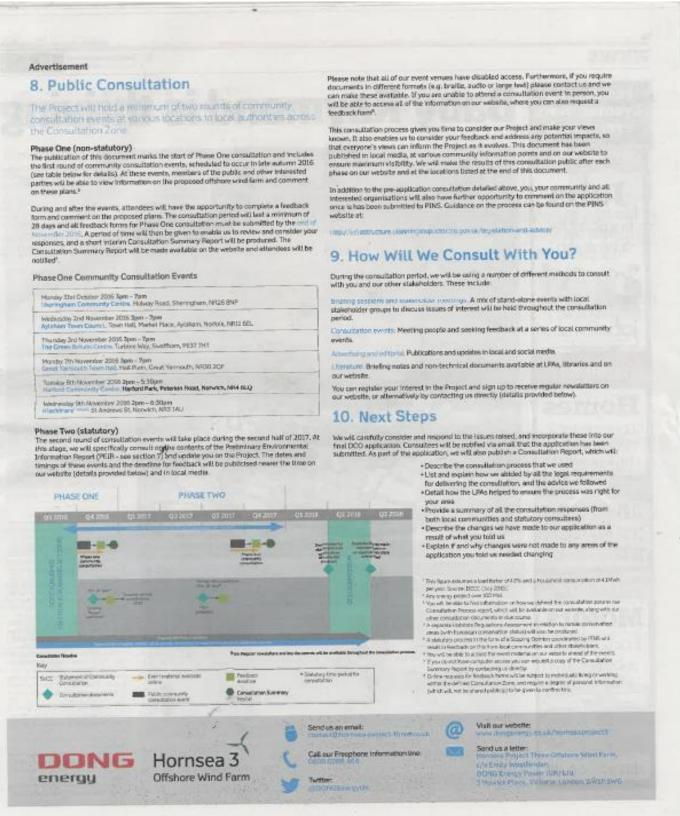








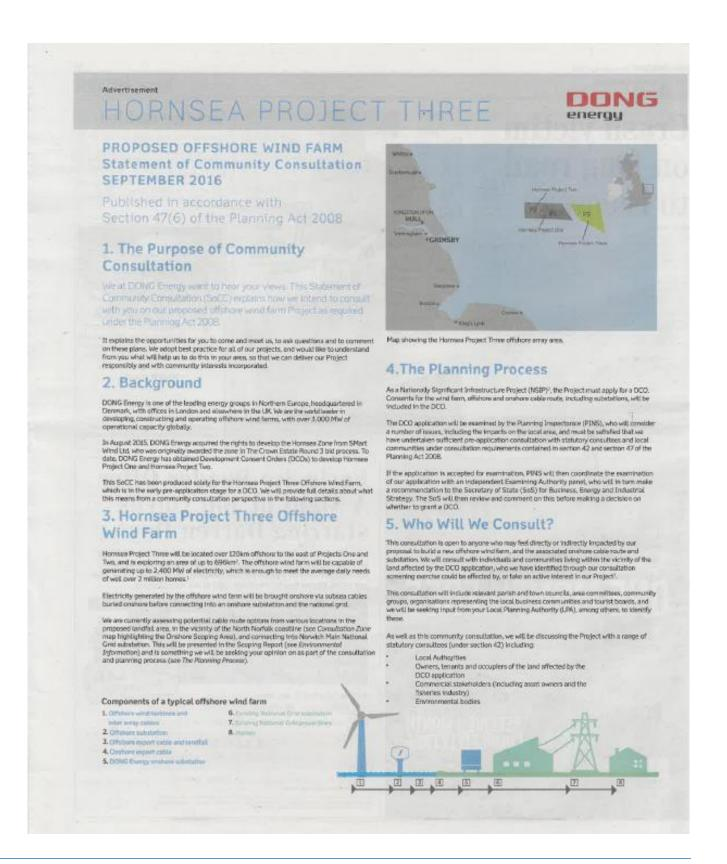






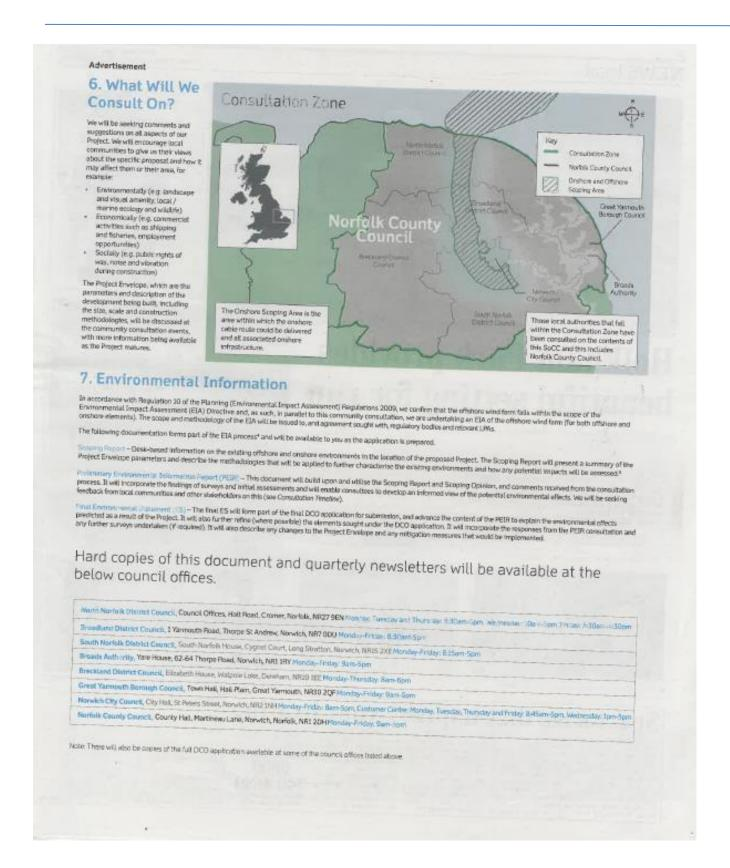


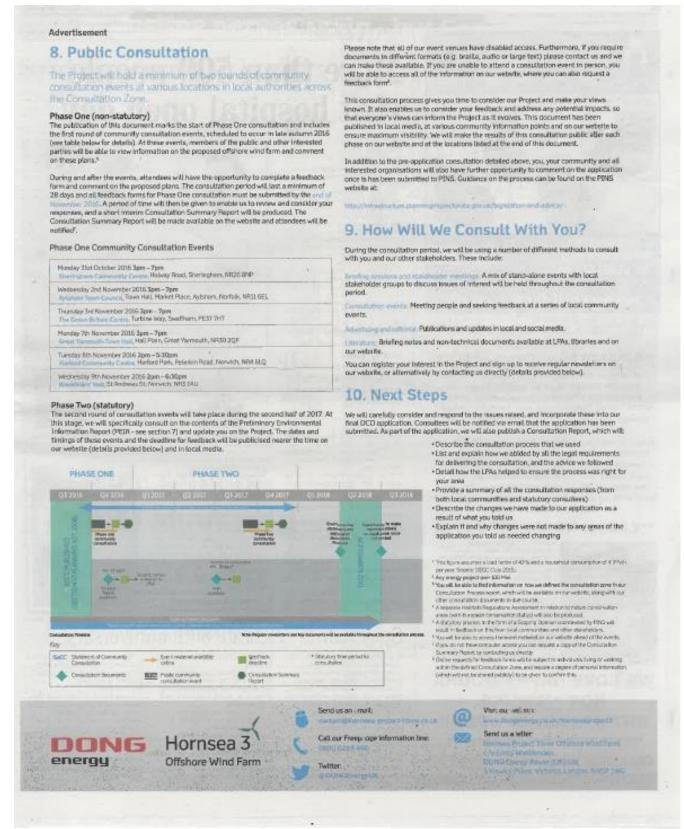








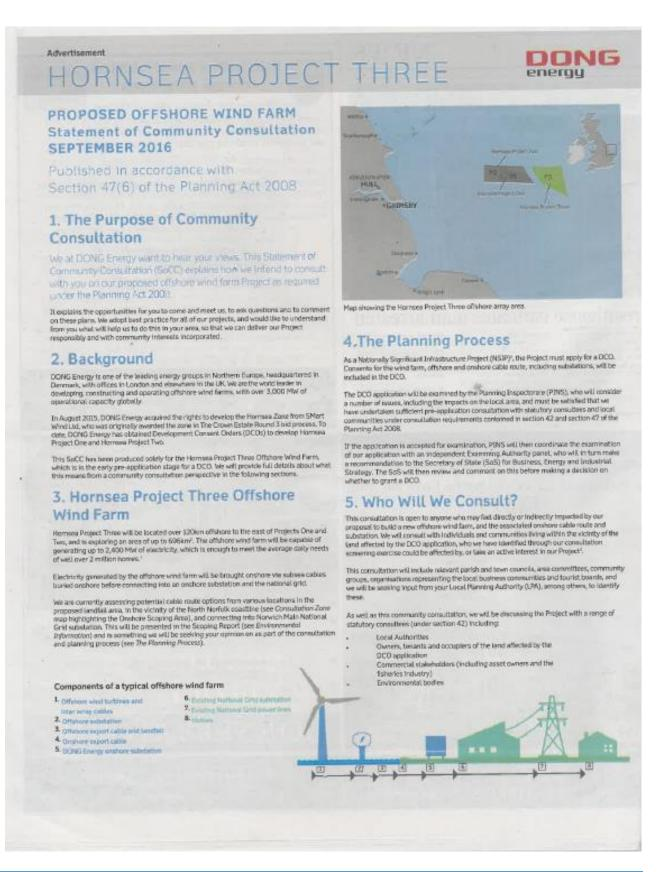






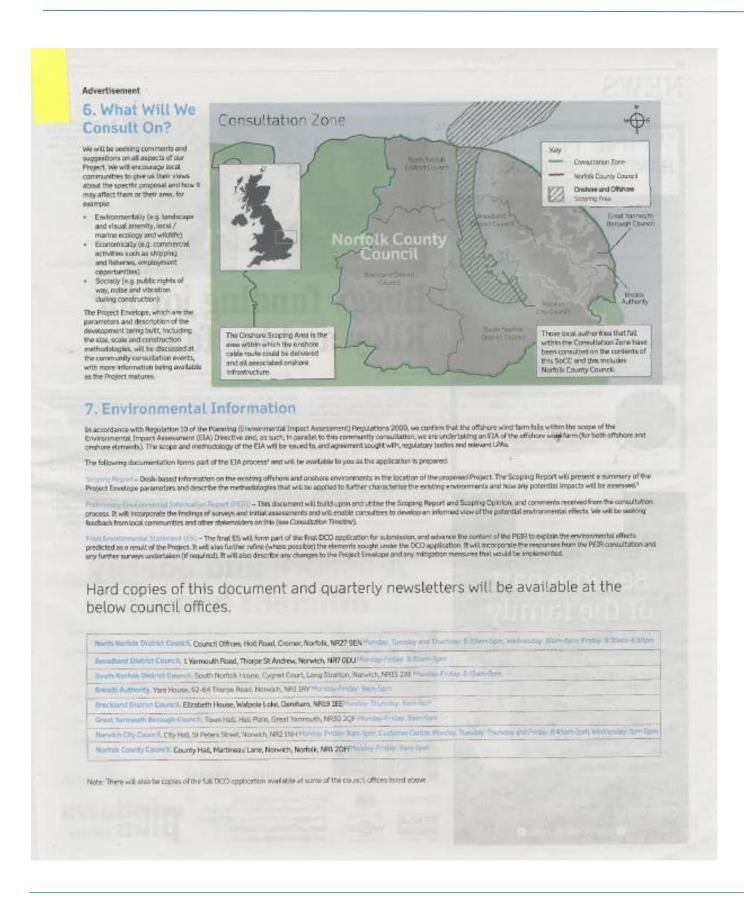











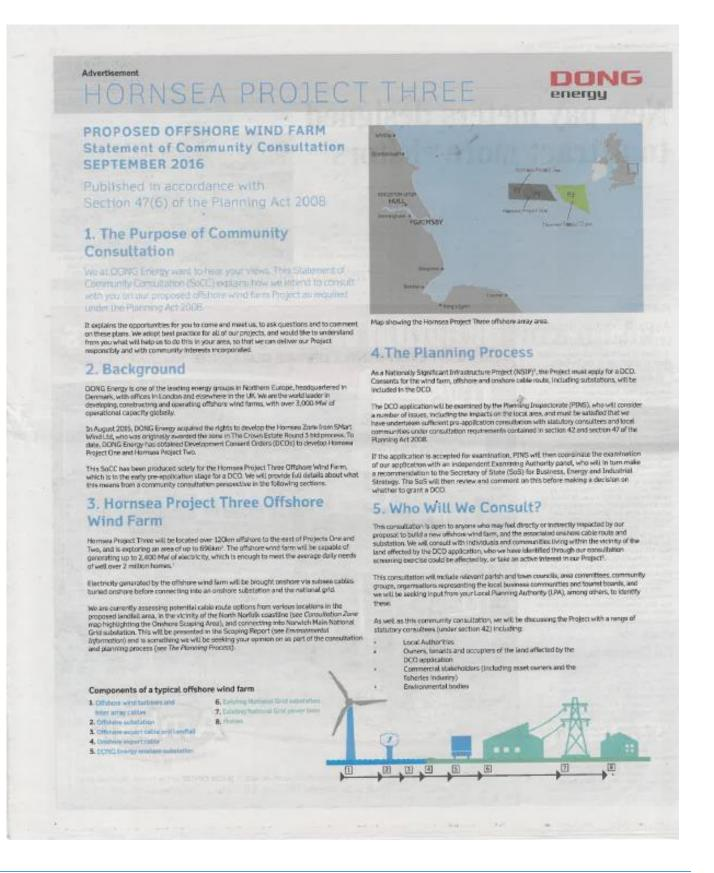






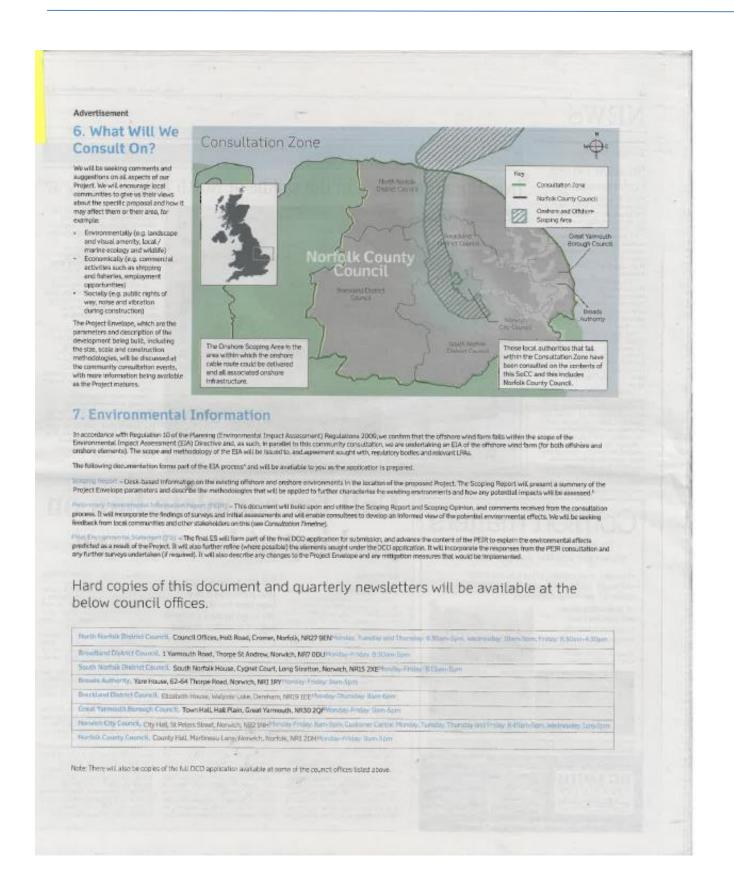


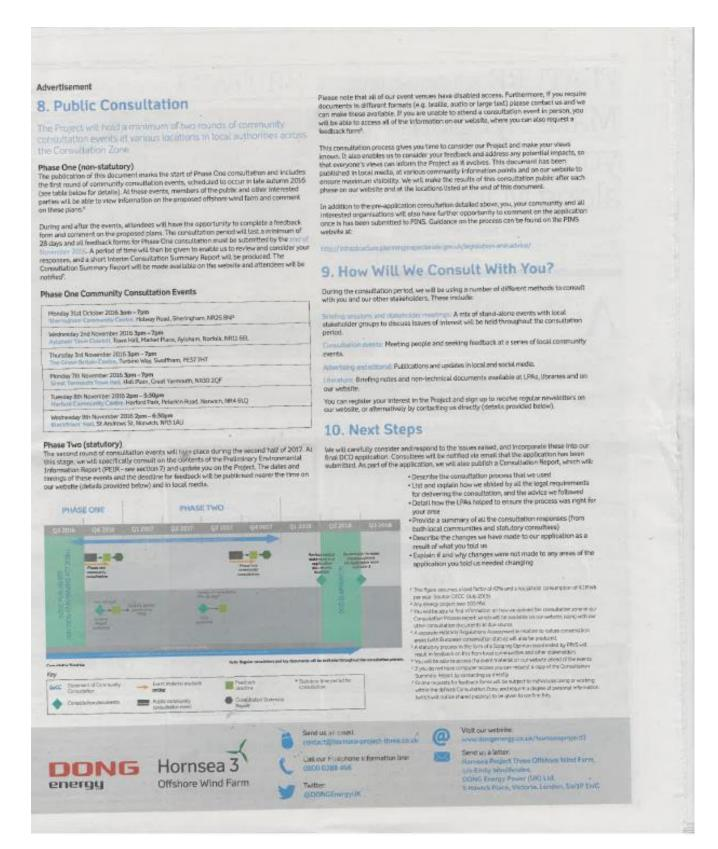

















Consultation Report: Annex 10 Section 5 – List of SoCC deposit points







| Location/Organisation                   | Title  | First Name  | Surname  | Address 1                      | Address 2        | Address 3        | Address 4      | Address 5 | Postcode |
|---|--------|-------------|----------|--------------------------------|------------------|------------------|----------------|-----------|----------|
| Community Access Points (CAP            | Sites) |             | •        |                                |                  | •                |                |           |          |
| Holt Library                            |        |             |          | 9 Church Street                | Holt             |                  |                |           | NR25 6BB |
| Cromer Library                          |        |             |          | Prince of Wales Road           | Cromer           | Norfolk          |                |           | NR27 9HS |
| North Walsham Library                   | Mr     | Paul        | Cosham   | New Rd                         | North Walsham    |                  |                |           | NR28 9DE |
| The Village Store                       |        |             |          | 2 Beach Lane                   | Holt             | Weybourne        |                |           | NR25 7AH |
| Edgefield Village Hall                  |        |             |          | The Green                      | Edgefield        | Melton Constable |                |           | NR24 2AL |
| The Kingfisher Café                     | Mr     | Brian       | French   | Coast Road                     | Walcott          |                  |                |           | NR12 0AP |
| Aylsham Library                         |        |             |          | 7 Huntgate St                  | Aylsham          | Norwich          |                |           | NR11 6AA |
| Acle Library                            |        |             |          | Bridewell Lane                 | Acle             | Norwich          |                |           | NR13 3RA |
| Norfolk Broads Information<br>Centre    | Mr     | Simon       | Drewery  | 10 Norwich Rd                  | Wroxham          | Norwich          |                |           | NR12 8RX |
| Thorpe End Post Office                  |        |             |          | 65 Plumstead Rd                | Thorpe End       | Norwich          |                |           | NR13 5AJ |
| A Piece of Cake Tea Room                |        | Emily       | Thacker  | The River Rooms                | Church Close     | Coltishall       |                |           | NR12 7DL |
| Johnson's Newsagents                    | Mr     | Douglas     | Johnson  | Carlton House                  | Market Place     | Reepham          | Norwich        |           | NR10 4AD |
| Brundall Post Office                    |        |             |          | The Street                     | Brundall         | Norwich          |                |           | NR13 5AA |
| Hellesdon Library                       |        |             |          | Woodview Road                  | Hellesdon        | Norwich          |                |           | NR6 5QB  |
| Sprowston Library                       |        |             |          | Recreation Ground Road         |                  | Sprowston        | Norwich        |           | NR7 8EW  |
| Loddon Post Office                      | Mr     | Glenn       | Orford   | High Street                    | Loddon           |                  |                |           | NR14 6A  |
| Dickleburgh Village Shop                |        | Ann         | Baker    | Ganders                        | Langmere         | Rushall          | Norfolk        |           | IP21 4QB |
| Mill Stores                             |        |             |          | Mill Road                      | Stoke Holy Cross | Norwich          |                |           | NR14 8PA |
| Surlingham Post Office                  |        |             |          | School Lane                    | Surlingham       | Norwich          |                |           | NR14 7DQ |
| Dereham Library                         |        | Margaret    | Cranham  | 59 High Street                 | Dereham          |                  |                |           | NR19 1DZ |
| Banham Post Office                      |        | Marise      | Chisnall | Crown St                       | Banham           |                  |                |           | NR16     |
| Litcham Post Office                     |        |             |          | Church Street                  | Litcham          |                  |                |           | PE32 2NS |
| New Frost Hall Foulsham Village<br>Hall |        | Jackie      | Logan    | Pink Cottage                   | 39 high street   | Foulsham         | Dereham        |           | NR20 5RP |
| Great Yarmouth Central Library          |        | Kim         | Lucas    | Great Yarmouth Library         | Tolhouse St      | Great Yarmouth   |                |           | NR30 2SH |
| Martham Post Office                     | Mr     | Alan        | Roberts  | 2 The Green                    | Martham          | Great Yarmouth   | Norfolk        |           | NR29 4PA |
| Winterton on Sea Post Office            |        |             |          | PO Stores                      | Beach Rd         | Winterton on Sea |                |           | NR29 4AJ |
| Caister Library                         |        | Mrs         | Gay      | Beach Rd                       | Caister-on-Sea   | Great Yarmouth   |                |           | NR30 5EX |
| Costessey Post Office                   |        |             |          | 10 West End                    | Norwich          | Costessey        | Norfolk County |           | NR8 5AG  |
| Local authority offices                 | •      | •           | •        |                                | ·                |                  | ·              | -         |          |
| Norfolk County Council                  | Mr     | Stephen     | Faulkner | County Hall                    | Martineau Lane   | Norwich          | Norfolk        |           | NR1 2DH  |
| North Norfolk District Council          | Mr     | Steve       | Blatch   | Council Offices                | Holt Road        | Cromer           | Norfolk        |           | NR27 9EN |
| Broadland District Council              | Mr     | Matthew     | Rooke    | 1 Yarmouth Road                | Thorpe St Andrew | Norwich          |                |           | NR7 0DU  |
| South Norfolk District Council          | Mr     | Christopher | Raine    | South Norfolk House            | Cygnet Court     | Long Stratton    | Norwich        |           | NR15 2XE |
| Great Yarmouth Borough Council          | Mr     | Dean        | Minns    | Planning Department, Town Hall | Hall Plain       | Great Yarmouth   |                |           | NR30 2QF |





| Location/Organisation                          | Title | First Name | Surname       | Address 1                                | Address 2         | Address 3        | Address 4        | Address 5        | Postcode |
|--|-------|------------|---------------|--|-------------------|------------------|------------------|------------------|----------|
| Breckland District Council                     | Mr    | Nick       | Moys          | Elizabeth House                          | Walpole Loke      | Dereham          |                  |                  | NR19 1EE |
| Norwich City Council                           | Ms.   | Becky      | Collins       | City Hall                                | St Peters Street  | Norwich          |                  |                  | NR2 1NH  |
| Broads Authority                               | Mr    | Asa        | Coulstock     | Yare House                               | 62-64 Thorpe Road | Norwich          |                  |                  | NR1 1RY  |
| Parish Councils                                | •     | •          |               |  |                   |                  |                  |                  | •        |
| Wood Norton Parish Council                     |       | Linda      | Jennings      | Fabbro                                   | Blacksmiths Close | Wood Norton      | Norfolk          |                  | NR20 5AU |
| Briston Parish Council                         | Mrs   | Jenny      | English       | The Parish Office                        | Recreation Ground | Stone Beck Lane  | Briston          | Melton Constable | NR24 2PS |
| Edgefield Parish Council                       |       |            |               | B1149                                    | Edgefield         | The Green        | Melton Constable |                  | NR24 2AL |
| Corpusty and Saxthorpe Parish<br>Council       | Mrs   | Jo         | Boxall        | White House                              | Pettywell         | Reepham          |                  |                  | NR10 4RN |
| Itteringham Parish Council                     |       | Sharon     | Bedford-Payne | Wood Farm                                | Saxthorpe Road    | Itteringham      | Norfolk          |                  | NR11 7BG |
| Erpingham Parish Council                       | Mr    | Martin     | Campbell      | Erpingham with Calthorpe Village Hall    | The Street        | Erpingham        |                  |                  | NR11 7QB |
| Aldborough & Thurgarton Parish Council         | Mr    | Lloyd      | Mills         | 14 The Paddocks                          | Aylsham           |                  |                  |                  | NR11 6LH |
| Sustead Parish Council                         | Mr    | Anthony    | Austin-Fell   | The Old Shoes                            | Church Road       | Bessingham       |                  |                  | NR11 7JW |
| Field Dalling Parish Council                   | Mrs   | G          | Williamson    | 23 Swann Grove                           | Holt              | Ţ.               |                  |                  | NR25 6DP |
| Holt Parish Council                            |       | Elaine     | Oliver        | Holt Town Council                        | Council Office    | Community Centre | Kerridge Way     | Holt             | NR25 6DN |
| Blakeney Parish Council                        |       | Tracey     | Bayfield      | The Parish Office                        | Langham Road      | Blakeney         | Holt             | Norfolk          | NR25 7PG |
| Hindolveston Parish Council                    | Mrs   | Joanna     | Otte          | Little Manor                             | Thursford Rd      | Little Snoring   | Fakenham         |                  | NR21 0JN |
| Thurning Parish Council                        |       | Sarah      | Garnier       | Craymere Beck House                      | Thurning          | Melton Constable | Norfolk          |                  | NR24 2LN |
| Swanton Novers Parish Council                  | Cllr  | V          | Hart          | Swanton Village Hall                     | 45 St Giles Road  | Melton Constable |                  |                  | NR24 2RB |
| Melton Constable Parish Council                |       | Jacqui     | Carr          | The Old Dairy                            | Holt Road         | Melton Constable | Norfolk          |                  | NR24 2PU |
| Briningham Parish Council                      | Cllr  | Pierre     | Butikofer     | Cllr for Astley Ward (Briningham Parish) | The Gatehouse     | Felbrigg Lodge   | Aylmerton        |                  | NR11 8RA |
| Brinton Parish Council                         |       | Anthony    | Hayward       | Well House                               | Slade Road        | Bale             | Fakenham         |                  | NR21 0QJ |
| Thornage Parish Council                        |       | Glynis     | Williamson    | 23 Swann Grove                           | Holt              | Norfolk          |                  |                  | NR25 6DP |
| Stody Parish Council                           |       | Glynis     | Williamson    | 23 Swann Grove                           | Holt              | Norfolk          |                  |                  | NR25 6DP |
| Hempstead Parish Council                       |       | Glynis     | Williamson    | 23 Swann Grove                           | Holt              | Norfolk          |                  |                  | NR25 6DP |
| Little Barningham Parish Council               |       | Glynis     | Williamson    | 23 Swann Grove                           | Holt              | Norfolk          |                  |                  | NR25 6DP |
| Wickmere Parish Council                        |       | Laney      | Burton        | The Forge                                | Church Road       | Wickmere         |                  |                  | NR11 7NA |
| Plumstead Parish Council                       |       | Carolyn    | Price         | Acorn Cottage                            | Cherry Tree Road  | Plumstead        |                  |                  | NR11 7LQ |
| Matlask Parish Council                         |       | Pat        | Chapman       | 39 Forster Way                           | Aylsham           | Norfolk          |                  |                  | NR11 6BG |
| Baconsthorpe Parish Council                    |       | Pat        | Chapman       | 39 Forster Way                           | Aylsham           | Norfolk          |                  |                  | NR11 6BG |
| Gresham Parish Council                         |       | Sarah      | Hayden        | 53 Cromer Road                           | Lower Gresham     | Norfolk          |                  |                  | NR11 8RB |
| Langham Parish Council                         | Mr    | Kevin      | Webb          | 1 Townshend Green West                   | Fakenham          | Norfolk          |                  |                  | NR21 8NQ |
| Morston Parish Council                         | Mr    | Peter      | Bullimore     | 24 Beech Avenue                          | Sheringham        | Norfolk          |                  |                  | NR26 8NS |
| Wiveton Parish Council                         | Mr    | Godfrey    | Sayers        | Rosemeade                                | The Street        | Wiverton         |                  |                  | NR25 7TH |
| Letheringsett with Glandford<br>Parish Council |       | Louise     | Stevens       | The Red House                            | 1 Holt Road       | Letheringsett    |                  |                  | NR25 7AR |
| Cley Next the Sea Parish Council               |       | Louise     | Stevens       | The Red House                            | 1 Holt Road       | Letheringsett    |                  |                  | NR25 7AR |





| Location/Organisation                          | Title | First Name | Surname   | Address 1                         | Address 2              | Address 3       | Address 4 | Address 5 | Postcode |
|--|-------|------------|-----------|-----------------------------------|------------------------|-----------------|-----------|-----------|----------|
| Salthouse Parish Council                       | Mr    | John       | Stibbons  | Langdale                          | Cromer Road            | Lower Gresham   |           |           | NR11 8RB |
| Kelling Parish Council                         | Mr    | Jason      | Bell      | 20 Greenways                      | Kelling Road           | Holt            | Norfolk   |           | NR25 6RX |
| Weybourne Parish Council                       | Mr    | Peter      | Bullimore | 24 Beech Avenue                   | Sheringham             | Norfolk         |           |           | NR26 8NS |
| Bodham Parish Council                          | Mr    | John       | Stibbons  | Langdale                          | Cromer Road            | Lower Gresham   |           |           | NR11 8RB |
| West Beckham Parish Council                    | Mr    | John       | Stibbons  | Langdale                          | Cromer Road            | Lower Gresham   |           |           | NR11 8RB |
| Aylmerton Parish Council                       |       | Sarah      | Hayden    | 53 Cromer Road                    | Lower Gresham          | Norfolk         |           |           | NR11 8RB |
| East Beckham Parish Council                    | Mr    | John       | Stibbons  | Langdale                          | Cromer Road            | Lower Gresham   |           |           | NR11 8RB |
| Jpper Sheringham Parish<br>Council             |       | Sally      | Gill      | 23 Central Road                   | Cromer                 | Norfolk         |           |           | NR27 9BW |
| Sheringham Parish Council                      |       | Denise     | Medler    | Sheringham Parish Council Offices | The Town Hall          | Church Street   |           |           | NR26 8QS |
| Beeston Regis Parish Council                   | Mr    | Peter      | Bullimore | 24 Beech Avenue                   | Sheringham             | Norfolk         |           |           | NR26 8NS |
| elbrigg Parish Council                         |       | Patsy      | Adams     | Church View Farm                  | Church Road            | Aylmerton       |           |           | NR11 8PZ |
| Runton Parish Council                          |       | Barbara    | Emery     | Runton Parish Council Office      | The Reading Room       | Felbrigg Road   |           |           | NR27 9PE |
| Cromer Parish Council                          |       | Julie      | Chance    | Cromer Town Council               | North Lodge            | Overstrand Road |           |           | NR27 0AH |
| Overstrand Parish Council                      |       | June       | White     | 15 Paul's Lane                    | Overstrand             | Norfolk         |           |           | NR27 0PF |
| ligh Kelling Parish Council                    |       | Lynn       | Janes     | 5 Sir Williams Close              | Aylsham                | Norfolk         |           |           | NR11 6AP |
| orncett Parish Council                         |       | Α          | Rayner    | 10 Old Rectory Close              | Mulbarton              | Norwich         |           |           | NR14 8LX |
| Ashwellthorpe and Fundenhall<br>Parish Council |       | Т          | Higlett   | Crofton House                     | Norwich Road           | Long Stratton   |           |           | NR15 2PG |
| harston and Hapton Parish<br>Council           |       | А          | Arber     | 5 Goshawk Mews                    | Wroxham Road           | Norwich         |           |           |          |
| lempnall Parish Council                        |       | 1          | Nelson    | Karinya                           | Bungay Road            | Hempnall        |           |           | NR15 2NG |
| imberley Parish Council                        |       | С          | Moore     | Jubilee Farm                      | Fleggburgh Road        | Rollesby        |           |           | NR29 5HH |
| Runhall Parish Council                         |       | ВА         | Long      | 2 East Green                      | Runhall                |                 |           |           | NR9 4DW  |
| arnham Broom Parish Council                    |       | Н          | Frary     | Tomoli House                      | Norwich Road           | Barnham Broom   |           |           | NR9 4BU  |
| Vymondham Parish Council                       |       | Т          | Gurney    | 14 Middleton Street               | Wymondham              | Norfolk         |           |           | NR18 0AD |
| Marlingford and Colton Parish<br>Council       |       | М          | Bergin    | 13 The Hedgerows                  | Clover Hill            | Norwich         |           |           | NR5 9BP  |
| Voodton Parish Council                         |       | Υ          | Wonnacott | 8Fitzgerald Road                  | Framingham Earl        |                 |           |           | NR14 7TJ |
| hotesham Parish Council                        |       | JK         | Gough     | Becmead                           | Priory Lane            | Shotesham       | St Mary   | _         | NR15 1UJ |
| Brooke Parish Council                          |       | J          | Andrews   | Thistlewood Cottage               | Loddon Corner          | Kirstead Green  |           |           | NR15 1EE |
| Seething Parish Council                        |       | J          | Andrews   | Thistlewood Cottage               | Loddon Corner          | Kirstead        |           |           | Nr15 1EE |
| Mundham Parish Council                         |       | S          | Chisolm   | Beechfield Cottage                | Mundham Common<br>Road | Mundham         |           |           | NR14 6EH |
| Bergh Apton Parish Council                     | Mr    | Peter      | Fuller    | The Old Hall                      | Coach House            | The Street      | Brooke    |           | NR15 1LB |
| Rockland St. Mary Parish Council               |       | М          | Armstrong | 135 The Street                    | Rockland St Mary       |                 |           |           | NR14 7HL |
| Surlingham Parish Council                      |       | D          | Corbin    | 12 Church Meadow                  | Alpington              |                 |           |           | NR14 7NY |
| aston Parish Council                           |       | Linda      | Ford      | 39 Kennedy Close                  | Easton                 |                 |           |           | NR9 5EZ  |
| acolneston Parish Council                      |       | С          | Crane     | Sixmill Green                     | Colegate End Road      | Pulham Market   |           |           | IP21 4XG |
| ong Stratton Parish Council                    |       | R          | Bennett   | Long Stratton Parish Council      | The Street             | Long Stratton   |           |           | NR15 2AH |





| Location/Organisation                       | Title | First Name       | Surname      | Address 1                   | Address 2            | Address 3             | Address 4  | Address 5 | Postcode |
|---|-------|------------------|--------------|-----------------------------|----------------------|-----------------------|------------|-----------|----------|
| Morningthorpe and Fritton Parish<br>Council |       | E Havers         | Riches       | 47 Manor Road               | Long Stratton        | Norwich               |            |           | NR15 2XS |
| Flordon Parish Council                      |       | G                | Roderick-Jon | Dove House Cottage          | Diss Road            | Tibenham              |            |           | NR16 1PW |
| Tasburgh Parish Council                     |       | С                | Moore        | Jubilee Farm                | Fleggburgh Road      | Rollesby              |            |           | NR29 5HH |
| Saxlingham Nethergate Parish<br>Council     |       | J                | King         | 22 Henry Preston Road       | Tasburgh             | Norwich               |            |           | NR15 1NU |
| Vicklewood Parish Council                   |       | А                | Panella      | 2 Five Acres                | Stoke Holy Cross     | Norwich               |            |           | NR14 8UF |
| Barford Parish Council                      |       | Н                | Frary        | Tomoli House                | Norwich Road         | Barnham Broom         |            |           | NR9 4BU  |
| Wreningham Parish Council                   |       | Α                | Rayner       | 10 Old Rectory Close        | Mulbarton            |                       |            |           | NR14 8LX |
| Bracon Ash Parish Council                   |       | С                | Jowett       | 29 Churchfields             | Hethersett           | Norwich               |            |           | NR9 3AF  |
| ast Carleton Parish Council                 |       | С                | Jowett       | 29 Churchfields             | Hethersett           | Norwich               |            |           | NR9 3AF  |
| Ketteringham Parish Council                 |       | С                | Jowett       | 29 Churchfields             | Hethersett           | Norwich               |            |           | NR9 3AF  |
| lewton Flotman Parish Council               |       | J                | King         | 22 Henry Preston Road       | Tasburgh             |                       |            |           | NR15 1NU |
| wardeston Parish Council                    |       | С                | Jowett       | 29 Churchfields             | Hethersett           |                       |            |           | NR9 3AF  |
| eswick and Intwood Parish                   |       | Р                | Brooks       | 7 Lindford Drive            | Eaton                | Norwich               |            |           | NR4 6LT  |
| toke Holy Cross Parish Council              |       | В                | Cattermole   | Appletrees                  | The Street           | Tharston              | Norwich    |           | NR15 2YP |
| Caistor St. Edmund Parish<br>Council        |       | Υ                | Wonnacott    | 8 Fitzgerald Road           | Framingham Earl      |                       |            |           | NR14 7TJ |
| Great Melton Parish Council                 |       | С                | Lacey        | Springhill                  | Norwich Road         | Saxlingham Nethergate |            |           | NR15 1TP |
| lethersett Parish Council                   |       | The Parish Clerk |              | 18 Haconsfield              | Hethersett           |                       |            |           | NR9 3AW  |
| ittle Melton Parish Council                 |       | R                | Sinclair     | Habitat 16                  | Braymeadow Lane      | Little Melton         |            |           | NR9 3NQ  |
| awburgh Parish Council                      |       | С                | Lacey        | Springhill                  | Norwich Road         | Saxlingham            | Nethergate |           | NR15 1TP |
| Colney Parish Council                       |       | Н                | Martin       | 4 Church Farm               | Watton Road          | Colney                |            |           | NR4 7TX  |
| Cringleford Parish Council                  |       | The Clerk        |              | The Willow Centre           | 1-13 Willowcroft Way | Cringleford           |            |           | NR4 7JJ  |
| lixley Parish Council                       |       | Tina             | Eagle        | 17 Alder Close              | Poringland           |                       |            |           | NR14 7LY |
| rowse with Newton Parish                    |       | G                | Lopes        | The Manor Rooms             | The Street           | Trowse                |            |           | NR14 8ST |
| irstead Parish Council                      |       | L                | Rowe         | Lyng Barn                   | Kirstead Ling        | Norwich               |            |           | NR15     |
| oringland Parish Council                    |       | С                | Moore        | Poringland Community Centre | Overtons Way         | Poringland            |            |           | NR14 7WB |
| ramingham Earl Parish Council               |       | Υ                | Wonnacott    | 8Fitzgerald Road            | Framingham Earl      |                       |            |           | NR14 7TJ |
| ramingham Pigot Parish Council              |       | В                | Du Brow      | Framingham Cottage          | Framingham Pigot     | Norwich               |            |           | NR14 7PZ |
| Ipington Parish Council                     |       | E                | Havers       | 115 Angela Road             | Horsford             | Norwich               |            |           | NR10 3HF |
| elverton Parish Council                     |       | Е                | Havers       | 115 Angela Road             | Horsford             | Norwich               |            |           | NR10 3HF |
| laxton Parish Council                       |       | М                | Balmer       | 6 Claxton Mill              | Claxton              | Norwich               |            |           | NR14 7UG |
| irby Bedon Parish Council                   |       | НА               | Bosworth     | The Cottage                 | Sallow Lane Kirby    | Bedon                 |            |           | NR14 7DT |
| ramerton Parish Council                     |       | В                | Ansell       | 44 The Street               | Rockland             | St Mary               | Norwich    |           | NR14 7AH |
| ostessey Parish Council                     |       | Н                | Elias        | The Costessey Centre        | Longwater Lane       | Costessey             |            |           | NR8 5AH  |
| Vramplingham Parish Council                 |       | Н                | Frary        | Tomoli House                | Norwich Road         | Barnham Broom         |            |           | NR9 4BU  |
| Mulbarton Parish Council                    |       | A                | Phillips     | Parish Council Office       | The Common           | Mulbarton             |            |           | NR14 8AE |





| Location/Organisation                        | Title                                 | First Name | Surname   | Address 1   | Address 2                  | Address 3        | Address 4        | Address 5 | Postcode |
|--|---------------------------------------|------------|-----------|---|----------------------------|------------------|------------------|-----------|----------|
| Swainsthorpe Parish Council                  |                                       | A          | Rayner    | 10 Old Rectory Close                              | Mulbarton                  |                  |                  | 1.000     | NR14 8LX |
| Howe Parish Council                          |                                       | S          | Roskilly  | Oak Barn  | Howe Green                 | Howe             |                  |           | NR15 1HD |
| Holverston Parish Council                    |                                       | G          | Holmes    | The Great Barn                                    | Holverston                 | Norwich          |                  |           | NR14 7PH |
| Hellington Parish Council                    |                                       | M          | Armstrong | 135 The Street                                    | Rockland St Mary           |                  |                  |           | NR14 7HL |
| Sisland Parish Council                       |                                       | L          | Fish      | The Tithe Barn                                    | Sisland                    | Loddon           |                  |           | NR14 6EE |
| Thurton Parish Council                       |                                       | R          | Taylor    | 16 The Meadows                                    | Vale Road                  | Thurton          |                  |           | NR14 6BB |
| Ashby St. Mary Parish Council                |                                       | L          | Gray      | 5 Cedar Drive                                     | Loddon                     | Norwich          |                  |           | NR14 6LE |
| Mattishall Parish Council                    | Miss                                  | L          | Cantera   | Matsall House, Church Lane                        | Mattishall                 | Dereham, Norfolk |                  |           | NR20 3QZ |
| East Tuddenham Parish Council                | Ms.                                   | Chantal    | Childs    | c/o East Tuddenham Parish Council<br>Chairman     | Brackenwood House          | Common Road      | East Tuddenham   |           | NR20 3NF |
| North Tuddenham Parish Council               | Mrs                                   | Р          | Baldwin   | Clerk to North Tuddenham Parish<br>Council        | Linden Lea, Mill Road      | North Tuddenham  | Dereham          | Norfolk   | NR20 3DD |
| Swanton Morley Parish Council                | Mrs                                   | F          | LeBon     | Swanton Morley Village Hall                       | Manns Lane                 | Swanton Morley   | Dereham          | Norfolk   | NR20 4NP |
| Hockering Parish Council                     | Mrs                                   | P.J.       | Hawker    | Clerk to Hockering Parish Council                 | 1 Leys Lane, Heath<br>Road | Hockering        | Dereham          | Norfolk   | NR20 3JE |
| Elsing Parish Council                        | Mr                                    | Р          | Dilloway  | Clerk to Elsing, Lyng and Sparham Parish Councils | Woodstock, Etling Green    | Dereham          | Norfolk          |           | NR20 3EY |
| Lyng Parish Council                          | Ms.                                   | Emily      | Mustoe    | 1 Reepham Road                                    | Bawdeswell                 | Norfolk          |                  |           | NR20 4RU |
| Bylaugh Parish Council                       | Mrs                                   | Jackie     | Peters    | 3 Little Lodge Lane                               | Bylaugh                    | Dereham          | Norfolk          |           | NR20 4SB |
| Bawdeswell Parish Council                    | Mrs                                   | Jo         | Boxhall   | Clerk to Bawdeswell Parish Council                | White House, Pettywell     | Reepham          | Norfolk          |           | NR10 4RN |
| Foxley Parish Council                        |                                       | Linda      | Rose      | The Street  | Foxley                     | Dereham          | Norfolk          |           | NR20 4QP |
| Sparham Parish Council                       | Ms.                                   | Emily      | Mustoe    | 1 Reepham Road                                    | Bawdeswell                 | Norfolk          |                  |           | NR20 4RU |
| Reepham Parish Council                       |                                       | Jo         | Boxall    | Town Hall   | Church Street              | Reepham          | Norfolk          |           | NR10 4JW |
| Taverham Parish Council                      |                                       | Samantha   | Salmons   | Taverham Village Hall                             | Sandy Lane                 | Taverham         | Norwich          |           | NR8 6JR  |
| Drayton Parish Council                       | Mr                                    | Jonathan   | Hall      | King George Fifth Playing Field                   | Drayton High Road          | Drayton          | Norwich          |           | NR8 6AW  |
| Felthorpe Parish Council                     |                                       | Sonya      | Blythe    | 36 Acres Way                                      | Drayton                    | Norwich          |                  |           | NR8 6UT  |
| Marsham Parish Council                       |                                       | Nicola     | LeDain    | 69 Links Avenue                                   | Hellesdon                  | Norwich          |                  |           | NR6 5PG  |
| Stratton Strawless Parish Council            |                                       | Vicky      | Powell    | 9 Clabon Second Close                             | Norwich                    |                  |                  |           | NR3 4HQ  |
| Foulsham Parish Council                      |                                       | Emma       | Bridgland | 8 Highfield Close                                 | Foulsham                   | Dereham          |                  |           | NR20 5SW |
| Cawston Parish Council                       | Mr                                    | Lloyd      | Mills     | 14 The Paddocks                                   | Forster Way                | Aylsham          | Norfolk          |           | NR11 6LH |
| Heydon Parish Council                        |                                       | T          | Rogers    | 11 The Street                                     | Heydon                     | Norfolk          |                  |           | NR11 6RQ |
| Aylsham Parish Council                       |                                       | Sue        | Lake      | Council Office                                    | Town Hall                  | Market Place     | Aylsham          | Norwich   | NR11 6EL |
| Great and Little Plumstead Parish<br>Council |                                       | Tess       | Scott     | 31 Salhouse Road                                  | Little Plumstead           | Norwich          |                  |           | NR13 5JJ |
| Thorpe St. Andrew Parish<br>Council          | Town<br>Clerk,<br>Thorpe St<br>Andrew | Т          | Foreman   | Town Council                                      | Roxley Hall                | Yarmouth Road    | Thorpe St Andrew | Norwich   | NR7 0QF  |
| Postwick with Witton Parish<br>Council       |                                       | S          | Allport   | 8 Cullings Hill                                   | Postwick                   | Norwich          |                  |           | NR13 5HE |
| Honingham Parish Council                     |                                       | GC         | Middleton | 24 Mill Lane                                      | Honingham                  | Norwich          |                  |           | NR9 5AF  |





| Location/Organisation                                    | Title | First Name                         | Surname    | Address 1                           | Address 2                    | Address 3                   | Address 4        | Address 5 | Postcode |
|--|-------|------------------------------------|------------|-------------------------------------|------------------------------|-----------------------------|------------------|-----------|----------|
| Weston Longville Parish Council                          |       | Sonya                              | Blythe     | 36 Acres Way                        | Drayton                      | Norwich                     |                  |           | NR8 6UT  |
| Alderford Parish Council                                 |       | c/o Clerk                          |            | Applecross                          | Upgate                       | Swannington                 | Norwich          |           | NR9 5AH  |
| Great Witchingham Parish<br>Council                      |       | Sonya                              | Blythe     | 36 Acres Way                        | Drayton                      | Norwich                     |                  |           | NR8 6UT  |
| Little Witchingham Parish Council                        |       | c/o Clerk                          |            | Applecross                          | Upgate                       | Swannington                 | Norwich          |           | NR9 5AH  |
| Ringland Parish Council                                  | Mrs   | Lisa                               | Coleman    | 39 The Street                       | Ringland                     |                             |                  |           | NR8 6AB  |
| Morton on the Hill Parish Council                        | Mr    | Steve                              | Evans      | Morton-on-the-Hill Parish Meeting   | 8A The Street                | Morton on the Hill          | Norwich          |           | NR9 5SS  |
| Attlebridge Parish Council                               | Mr    | Т                                  | Smith      | Attlebridge Parish Meeting          | 8A Station Road              | Attlebridge                 | Norwich          |           | NR9 5AA  |
| Hellesdon Parish Council                                 | Mrs   | Р                                  | Kirby      | Hellesdon Parish Council            | The Parish Council<br>Office | Diamond Jubilee Lodge       | Wood View Road   | Hellesdon | NR6 5QB  |
| Horsford Parish Council                                  | Mr    | J                                  | Graves     | Horsham & Newton St                 | 3 Lawn Close                 | Horsford                    | Norwich          |           | NR10 3DJ |
| Horsham St. Faith and Newton<br>St. Faith Parish Council | Mr    | J                                  | Graves     | 3 Lawn Close                        | Horsford                     | Norwich                     |                  |           | NR10 3DJ |
| Swannington Parish Council                               |       | c/o Clerk to the<br>Parish Council |            | Applecross                          | Upgate                       | Swannington                 |                  |           | NR9 5AH  |
| Haveringland Parish Council                              | Mrs   | Lorna                              | Wilson     | Haveringland Parish Council         | Newstead Farm                | Clay Lane                   | Haveringland     | Norwich   | NR10 4PP |
| Booton Parish Council                                    | Ms.   | Sarah                              | Fisher     | Booton Parish Meeting               | The Old Rectory              | Church Rd                   | Booton           | Norwich   | NR10 4NZ |
| Hainford Parish Council                                  | Mr    | J                                  | Graves     | Hainford Parish Council             | 3 Lawn Close                 | Horsford                    | Norwich          |           | NR10 3DJ |
| levingham Parish Council                                 | Mr    | KN                                 | Medler     | Hevingham Parish Council            | Oak House                    | 8 The Turn                  | Hevingham        | Norwich   | NR10 5QP |
| Guestwick Parish Council                                 |       | Robin                              | Back       | Guestwick Parish Meeting            | The Old Manse                | Church Lane                 | Guestwick        | Norfolk   | NR20 5QJ |
| alle Parish Council                                      | Mr    | Jason                              | Greves     | Salle Parish Meeting                | 26 The Street                | Salle                       | Norwich          |           | NR10 4SD |
| Vood Dalling Parish Council                              |       | Kirsty                             | Cotgrove   | Wood Dalling Parish Council         | Bodgers Field                | Norwich Road                | Briston          | Norfolk   | NR24 2BB |
| Oulton Parish Council                                    | Mrs   | J                                  | Rogers     | Oulton Parish Council               | Elmerdale Farmhouse          | Oulton                      | Norwich          |           | NR11 7DF |
| lickling Parish Council                                  | Mrs   | J                                  | Rogers     | Blickling Parish Council            | Elmerdale Farmhouse          | Oulton                      | Norwich          |           | NR11 7DF |
| prowston Parish Council                                  | Mrs   | J                                  | Hunt       | Sprowston Town Council              | Council Office               | Sprowston Diamond<br>Centre | School Lane      | Sprowston | NR7 8TR  |
| hemelthorpe Parish Council                               | Mrs   |                                    | Raynes     | Themelthorpe Parish Council Meeting | Church Farmhouse             | Themelthorpe                | Dereham          |           | NR20 5PS |
| ld Catton Parish Council                                 | Mrs   | Melanie                            | Eversfield | Old Catton Parish Council           | The Pavillion                | Church Street               | Old Catton       | Norwich   | NR6 7DS  |
| randiston Parish Council                                 | Mr    | Keith                              | Richardson | Brandiston Parish Meeting           | The White House              | The Common                  | Brandiston       | Norwich   | NR10 4PF |
| horpe St. Andrew Parish<br>Council (DET)                 | Mr    | Т                                  | Foreman    | Thorpe St Andrew Town Council       | Roxley Hall                  | Yarmouth Road               | Thorpe St Andrew | Norwich   | NR7 0QF  |

