



Environmental Statement: Volume 5, Annex 9.1 - Marine Archaeology Technical Report

Date: May 2018





Hornsea Project Three

Offshore Wind Farm

PINS Document Reference: A6.5.9.1 APFP Regulation 5(2)(a)





Environmental Impact Assessment

Environmental Statement

Volume 5

Annex 9.1 – Marine Archaeology Technical Report

Liability

This report has been prepared by RPS, with all reasonable skill, care and diligence within the terms of their contracts with Orsted Power (UK) Ltd.

Report Number: A6.5.9.1

Version: Final

Date: May 2018

This report is also downloadable from the Hornsea Project Three offshore wind farm website at: www.hornseaproject3.co.uk

Ørsted	
5 Howick Place,	Prepared by: RPS
London, SW1P 1WG	Checked by: Jenifer Brack
© Orsted Power (UK) Ltd., 2018. All rights reserved	Accepted by: Sophie Banham
Front cover picture: Kite surfer near a UK offshore wind farms © Orsted Hornsea Project Three (UK) Ltd., 2018.	Approved by: Sophie Banham

RPS



Hornsea 3

Table of Contents

1.	Intro	ductio	on	1
	1.1	Proje	ect background	1
	1.2	Aims	and objectives	1
2.	Meth	nodol	ogy	2
	2.1	Mari	ne archaeology study area	2
	2.2	Rele	vant legislation and guidance	2
	2.3	Meth	nodology for defining the baseline environment	4
3.	Resu	ults		8
	3.1	Seaf	loor topography	8
	3.2	Subr	nerged prehistoric archaeology	17
	3.3	Mari	time archaeology	24
	3.4	Avia	tion archaeology	28
	3.5	Desi	gnated, known and recorded wrecks	29
	3.6	Horn	sea Three geophysical survey	32
	3.7	Horn	sea Three intertidal area	36
4.	Con	clusic	ns	40
	4.1	Preh	istoric archaeological potential	40
	4.2	Mari	time and aviation archaeological characterisation and site preservation potential	40
5.	Refe	erence	es	41
Ap	opendix	А	UKHO data, derived from SeaZone, within the Hornsea Three Marine Archaeology Study Area	46
Ap	opendix	В	Gazetteer of Potential Archaeological Anomalies	47
Ap	opendix	С	Wreck Sheets: High Potential Archaeological Anomalies	62
Ap	opendix	D	Information Sheets: Medium Potential Archaeological Anomalies	65
Ap	opendix	Е	Gazetteer of Magnetic Anomalies	79

List of Tables

Table 2.1:	Criteria for archaeological potential.	6
Table 3.2:	Selected German aircraft losses of Norfolk during the Second World War	
Table 3.3:	Distribution of anomalies by archaeological potential.	

List of Figures

Figure 2.1:	Location of Hornsea Three (the marine archaeology study area), the former Hornsea Zone and regional marine archaeology study area	
Figure 3.1:	Hornsea Three geotechnical survey locations and landscape features identified by NSPP and.	
Figure 3.2:	UHRS cross section across Markham's Hole.	
Figure 3.3:	UHRS cross section and CPT log at Markham's Hole	12
Figure 3.4:	UHRS Section across the southern edge of Outer Silver Pit.	13
Figure 3.5:	Overview of part of the offshore cable corridor showing 'Broad Brush' geophysical survey resu	lts on
-	BGS data	14
Figure 3.6:	Sample section through channel on Hornsea Three offshore cable corridor.	15
Figure 3.7:	Sample section through channel on Hornsea Three offshore cable corridor.	16
Figure 3.8:	Landscape features identified in geophysical survey data from North Seas Palaeolandscapes	Project
	(NSPP)	21
Figure 3.9:	Landscape features identified in NSPP geophysical survey and geotechnical data	22
Figure 3.10:	The positions of SeaZone and NRHE records within and adjacent to Hornsea Three	31
Figure 3.11:	The positions of archaeological contacts and magnetic anomalies within Hornsea Three	33
Figure 3.12:	Weybourne Hope shingle ridge beach, with low cliffs in the background.	37
Figure 3.13:	Eroding cliffs and steep shingle beach at the landfall.	37
Figure 3.14:	Location of the Hornsea Three landfall area walkover and borehole surveys	39







Glossary

Term	Definition
Acheulian	Palaeolithic period stone tools characterised by distinctive oval and pear-shaped hand axes.
Before Present (BP)	An archaeological dating convention- the present assumed in this report to be 1950 (i.e. based on uncalibrated radiocarbon dates).
Decca System	Formerly a positioning system which allowed ships and aircraft to determine their position by receiving radio signals from fixed navigational beacons.
Ensonify	Used in sidescan sonar meaning 'fill with sound' – the seabed is flooded with an acoustic source and the intensity of the returning sound waves measured
Heritage	Historic or cultural associations.
Heritage asset	Those elements of the historic environment that hold value to this and future generations because of their historic, archaeological, architectural or artistic interest are called "heritage assets". A heritage asset may be any building, monument, site, place, area or landscape, or any combination of these (DECC, 2011).
Historic England	The Historic Buildings and Monuments Commission for England.
Levallois	Palaeollithic stone axe manufacturing technique/type named after 19th century finds of tools in the Parisian suburbs
Maritime archaeology	The physical remains of boats and ships that have been wrecked, sunk or have foundered, and may also be those artefacts which rest upon the seabed as the result of being jettisoned or lost overboard (for example, anchors, cannon or fishing gear).
Mousterian	Style of flints tools associated mostly with Neaderthals.
Prehistoric archaeology	In the British Isles the period from the earliest hominin occupation more than 780,000 years Before Present (BP) to the time of the Roman invasion of Britain in 43 AD.
Vibrocore	A technique used in offshore geotechnical surveys to recover cores generally up to 6 m deep when sampling soft seafloor sediments.

Acronyms

Acronym	ſ
AOD	Above Ordnance Datum
BP	Before Present
C14	Carbon 14
CEA	Cumulative Effect Assessment
DCO	Development Consent Order
EIA	Environmental Impact Assessment
GPS	Global Positioning System
KP	Kilometre Post
LAT	Lowest Astronomical Tide
MBES	Multibeam Echo Sounder
MOD	Ministry of Defence
NL	Named Location
MIS	Marine Isotope Stage
NPS	National Policy Statement
NSPP	North Sea Palaeolandscapes Project
PEIR	Preliminary Environmental Information Report
REC	Humber Regional Environmental Characterisatio
RNAS	Royal Naval Air Service
RCZAS	Norfolk Rapid Coastal Zone Assessment Survey
ROV	Remotely Operated Vehicle
SAM	Scheduled Ancient Monument
SBP	Sub Bottom Profiler
SSS	Sidescan Sonar
UHRS	Ultra- High Resolution Seismic
UK	United Kingdom
USBL	Ultra-Short Base Line
UXO	Unexploded Ordnance



Description
tion
еу





Units

Unit	Description
m	Metre
nm	Nautical Mile
nT	Nanotesla
km	Kilometre







Introduction 1.

Project background 1.1

- 1.1.1.1 Orsted Hornsea Project Three (UK) Ltd., on behalf of Orsted Power (UK) Ltd., is promoting the development of the Hornsea Project Three Offshore Wind Farm (hereafter referred to as Hornsea Three). Hornsea Three is a proposed offshore wind farm project within the former Hornsea Zone, and includes the associated offshore cable corridor and onshore infrastructure. The proposal is for an offshore wind farm which will be situated within the Hornsea Three array area in the east of the former Hornsea Zone. Hornsea Three is located in the central region of the southern North Sea, approximately 121 km from the UK coast (at Tringham, Norfolk) and approximately 10.1 km west of the median line between UK and Netherlands waters (Figure 2.1). All references to Hornsea Three in this technical report shall, for the purposes of the report, refer to the offshore infrastructure and activities only.
- 1.1.1.2 RPS was commissioned to undertake a marine archaeology baseline study of the regional marine archaeology study area to inform the marine archaeology Environmental Impact Assessment (EIA) for Hornsea Three. Accordingly, this technical report considers the known and potential archaeological records in Hornsea Three (within the Hornsea Three array area, the offshore cable corridor and landfall area) within its wider historical context. The three main areas considered in the Marine Archaeological Technical Report are:
 - Submerged prehistoric archaeology;
 - Maritime archaeology; and
 - Aviation archaeology.
- 1.1.1.3 Available evidence for submerged prehistoric, maritime and aviation archaeology within the Hornsea Three array area, the offshore cable corridor and intertidal area is presented and the potential for the presence of currently undiscovered archaeological sites and materials from all periods is discussed. The importance of the archaeological record and the likely impacts of the development of Hornsea Three on this record are assessed in volume 2, chapter 9: Marine Archaeology.

Aims and objectives 1.2

- 1.2.1.1 The aim of this Marine Archaeological Technical Report is to inform the Environmental Statement for Hornsea Three by providing an overview of the archaeological baseline against which the potential impacts of Hornsea Three on the archaeological record of the area can be assessed.
- 1.2.1.2 The objectives of this study are to:
 - Summarise the potential for submerged prehistoric archaeology to be encountered within the contribute to the understanding of the palaeoenvironment of the wider UK continental shelf;
 - materials within Hornsea Three;
 - anomalies and integrate the results with those of the desk-based work described above; and
 - ٠ described above.



Hornsea Three array area, the offshore cable corridor, including the intertidal area, and to

Highlight known maritime and aviation sites and, based on the maritime history of the regional marine archaeology study area, assess the potential for the existence of unknown sites and

Present site specific geophysical data from surveys across the Hornsea Three array area and the offshore cable corridor identifying anomalies of archaeological interest, characterise these Review available relevant geotechnical data for sediments of archaeological and palaeoenvironmental interest and integrate the results with those of the desk-based work





2. **Methodology**

Marine archaeology study area 2.1

- 2.1.1.1 For the purposes of the Hornsea Three marine archaeology characterisation, two study areas are defined as follows:
 - The Hornsea Three marine archaeology study area defined as the area which will encompass the offshore components of Hornsea Three (specifically the array area, offshore cable corridor (including the temporary working areas extending some 600 m on either side), and intertidal area seaward of MHWS) as this area was considered to be directly affected by the proposed development; and
 - The regional marine archaeology study area defined as a 20 km buffer from the Hornsea Three • array area and offshore cable corridor (including the temporary working areas), extended to include the Hornsea Project One and Hornsea Project Two array areas (see Figure 2.1). This regional marine archaeology study area is the area covered by the desktop review and therefore provides a wider context for the site-specific data, as well as the extent of the marine archaeology cumulative effect assessment (CEA).

Relevant legislation and guidance 2.2

2.2.1.1 This section outlines legislation and guidance relevant to offshore archaeological remains in the context of offshore renewable energy development. It is not an exhaustive list.

2.2.2 Legislation

Protection of Wrecks Act 1973

- The Protection of Wrecks Act 1973 makes provision, within UK waters, for the protection of wrecks and 2.2.2.1 any vessel or associated objects on account of its wreckage of historical, archaeological or artistic importance, by way of site designation. Each designated wreck is surrounded by an exclusion zone within which it is an offence to tamper with, damage or remove any objects or part of the vessel or to carry out any diving or salvage operation, except under the terms of a licence granted by the Secretary of State for Culture, Media and Sport.
- 2.2.2.2 Protected wrecks in both the regional marine archaeology study area and the Hornsea Three marine archaeology study area are outlined in section 3.5.1 below.

Protection of Military Remains Act 1986

- 2.2.2.3 The Protection of Military Remains Act 1986 makes it an offence to interfere with the wreckage of any crashed, sunken or stranded military aircraft or designated vessel without a licence. This is irrespective of whether there was loss of life associated with the wreck, or whether the loss of the aircraft or vessel occurred during peacetime or wartime.
- 2.2.2.4 All crashed military aircraft receive automatic protection under this Act, but vessels must be individually designated. There are two levels of protection offered by this Act: designation as a Protected Place or as a Controlled Site.
- 2.2.2.5 Protected Places include the remains of any aircraft which crashed while in military service or any vessel designated (by name, not location) which sank or stranded in military service after 4 August 1914. Although crashed military aircraft receive automatic status as a Protected Place, vessels need to be specifically designated by name. The location of the vessel does not need to be known for it to be designated as a Protected Place.
- 2.2.2.6 Controlled Sites are specifically designated areas which encompass the remains of a military aircraft or a vessel sunk or stranded in military service within the last two hundred years. Diving operations are effectively prohibited on these sites without a specific licence.
- 2.2.2.7 Sites designated under the Protection of Military Remains Act 1986 in both the regional marine archaeology study area and the Hornsea Three marine archaeology study area are outlined in section 3.5.1 below.

Ancient Monuments and Archaeological Areas Act 1979

- 2.2.2.8 This primarily land based Act may also be used to provide protection for underwater sites within the UK's territorial waters. Buildings, structures or works, caves or excavations, vehicles, vessels, aircraft or other movable structures of national importance may be scheduled as 'monuments'. It is an offence to demolish, destroy, remove, alter or, repair or make any alterations to a monument or carry out any flooding or tipping operations without scheduled monument consent. The Act is administered in England by Historic England, on behalf of the Secretary of State for Culture, Media and Sport.
- 2.2.2.9 There are no scheduled ancient monuments in the regional marine archaeology study area or the Hornsea Three marine archaeology study area.







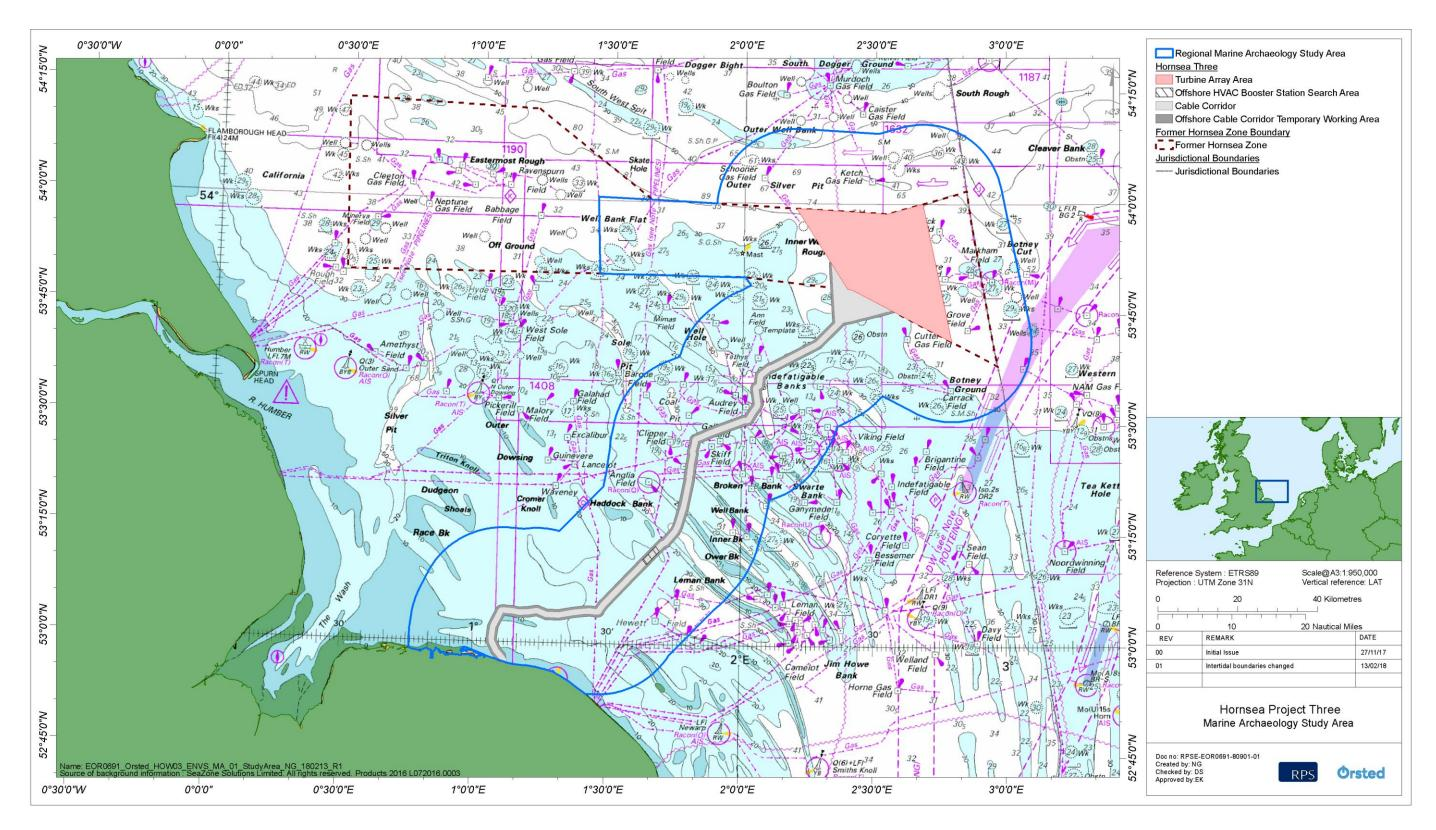


Figure 2.1: Location of Hornsea Three (the marine archaeology study area), the former Hornsea Zone and the regional marine archaeology study area.







Merchant Shipping Act 1995

- All wrecks within the UK's territorial sea and any wreck which is landed in the UK from outside the UK 2.2.2.10 territorial sea must, as stated in Section 236 of the Merchant Shipping Act 1995, be declared to the Receiver of Wreck, who acts on behalf of the Maritime and Coastguard Agency in administering this section of the Act. The Act defines 'wreck' as anything which is found in or on the sea or washed ashore from tidal water.
- 2.2.2.11 All items which are raised from the seabed, regardless of age or importance, must be reported to the Receiver who will act to settle questions of ownership and salvage. Finders who report their finds to the Receiver have salvage rights.

Maritime Archaeology on the Continental Shelf

2.2.2.12 It should be noted that outside of the UK territorial sea (i.e. beyond 12 nm), the regulation and reporting of maritime archaeology is governed by international legislation and guidance. Activities, however, may be subject to EIA under the European Union EIA Directives 85/337/EEC and 97/11/EC and assessed by virtue of the Strategic Environmental Directive 2001/42/EC.

International law

2.2.2.13 Guidance is also provided by international law such as The United Nations Convention on the Law of the Sea 1982 (UNCLOS, 1982), the European Convention on the Protection of the Archaeological Heritage (Revised) 1992 (the Valletta Convention) and the UNESCO Convention on the Protection of the Underwater Cultural Heritage 2001 (UNESCO, 2001).

2.2.3 Guidance

- 2.2.3.1 Guidance which has been considered in the production of this Marine Archaeology Technical Report includes:
 - Code of Conduct Chartered Institute for Archaeologists (2014);
 - Standard and Guidance for Historic Environment Desk Based Assessment Chartered Institute for Archaeologists (2014);
 - The Code of Practice for Seabed Developers (The Joint Nautical Archaeology Policy Committee • 2008):
 - Crown Estate Guidance (Crown Estate and Wessex Archaeology, 2010, Wessex Archaeology, 2010). The Crown Estate guidance includes:
 - 0 Model Clauses for Archaeological Schemes of Investigation (Wessex Archaeology, 2010b); and
 - Protocol for Archaeological Discoveries (Crown Estate and Wessex Archaeology, 2010). 0

- COWRIE Guidance (2007, 2008 and 2010). The COWRIE guidance includes:
- and
- 0 Renewable Energy Sector (Gribble and Leather, 2010).
- and Developers (Historic England, 1998).

2.3 Methodology for defining the baseline environment

2.3.1 **Desktop review**

- 2.3.1.1 A detailed literature search was carried out to establish the baseline of information available in the regional marine archaeology study area. Information was sought on marine archaeology from the following principal primary sources:
 - Records of United Kingdom Hydrographic Office (UKHO) wrecks and obstructions provided by SeaZone Ltd ("SeaZone");
 - on wrecks, obstructions and known losses/ casualties ("NRHE");
 - Indefatigable Banks);
 - archaeology study area and the regional marine archaeology study area; and
 - Aircraft Crash Sites at Sea: A Scoping Study (Wessex Archaeology, 2008b).
- Information from following secondary sources related to the maritime history, submerged prehistory and 2.3.1.2 the archaeology of the southern North Sea and the Norfolk Coast were also sought:
 - The Humber REC (Tappin et al., 2011);
 - The North Sea Palaeolandscapes Project (Gaffney et al., 2007); and
 - The Norfolk Rapid Coastal Zone Assessment (Robertson et al., 2005).



Historic Environment Guidance for the Offshore Renewable Energy Sector (COWRIE, 2007);

Offshore Geotechnical Investigations and Historic Environment Analysis: Guidance for the

Identifying and protecting palaeolithic remains; Archaeological Guidance for Planning Authorities

Records held by the National Record of the Historic Environment, held by Historic England, which include reports of finds recovered as a result of aggregate extraction and reported under the British Marine Aggregates Producers Association's (BMAPA) Protocol for Reporting Finds of Archaeological Interest (BMAPA and EH, 2003 and 2005). This dataset also includes information

Admiralty Charts 1187 (Outer Silver Pit) and 1503 (Outer Dowsing to Smiths Knoll including

Geoarchaeological analysis of relevant interventions within both the Hornsea Three marine





- The SeaZone, NRHE and the geophysical data collected during field surveys (see section 2.3.2 below) 2.3.1.3 were superimposed on a base map of the survey area in a project GIS workspace to plot the general distribution of known and recorded shipping casualties and geophysical anomalies with archaeological potential in the regional marine archaeology study area. Information drawn from secondary sources was used qualitatively, particularly to develop an understanding of the likelihood of unknown and unrecorded maritime archaeological sites and remains in the regional marine archaeology study area, which also includes the Hornsea Three marine archaeology study area.
- 2.3.1.4 Records of Second World War Air/Sea Rescue Operations cited by Wessex Archaeology in Aircraft Crash Sites at Sea (Wessex Archaeology, 2008b) were used with a documentary review of historic aviation activity in the region to understand the density and general distribution of wartime aircraft activity in the regional marine archaeology study area, and thus highlight the potential for the presence of aircraft crash sites within Hornsea Three marine archaeology study area.
- 2.3.1.5 The review of the potential for unknown and uncharted maritime and aviation archaeological sites in the regional marine archaeology study area was supplemented by an assessment of the conditions which can be expected to affect archaeological site survival and visibility within Hornsea Three marine archaeology study area. This was assessed specifically in relation to the nature of the archaeological material itself and the nature of the seabed environment. The above data, combined with the results of field surveys described below, allows the archaeological character of Hornsea Three to be established.

2.3.2 Field surveys

Hornsea Three array area and offshore cable corridor

Geophysical surveys

- 2.3.2.1 A number of geophysical surveys have been completed. These are summarised in the bullet points below. The following data was collected for the entire Hornsea Three array area and offshore cable corridor; excluding those areas where the proposed route has been altered between the Preliminary Environmental Information Report (PEIR) and the Environmental Statement (see paragraph 2.3.1.1 et seq). The Hornsea Three array area was surveyed by EGS Ltd (EGS), and the Hornsea Three offshore cable corridor by Bibby Hydromap Ltd (BHM), Fugro Ltd (Fugro) and Clinton Marine Survey (CMS), the latter of whom surveyed the funnel area at the junction of the Hornsea Three offshore cable corridor and the Hornsea Three array area. The primary purpose of these surveys was to provide baseline information to inform the EIA. Water depths were taken into account and compensated for during the surveys. The data collected in the different surveys varied in specification depending on the surveyor and the sensors used, however the data from each lot is considered comparable and appropriate to characterise the marine archaeological potential of the Hornsea Three development area. Survey coverage and mobilised sensors for each survey are detailed below:
 - Multibeam bathymetry and backscatter data: •

- 0 spacing of 100 by 500 m;
- 0 spacing of 100 by 500 m; and
- 0 coverage.
- Sidescan sonar data:
 - 0 1,000 m and the south-east of 1,000 by 1,000 m; and
 - 0 100% coverage.
- Magnetometer data:
 - 0 1,000 m and in the south-east of 1,000 by 1,000 m; and
 - 40 to 50 m on lines in the inshore area.
- Sub bottom profiler (SBP) data:
 - Hornsea Three array area: SBP with line spacing of 100 by 500 m; Ο
 - 500 m: and
 - Hornsea Three offshore cable corridor: SBP with line spacing at 55 to 67 m on lines offshore 0 and at 40 to 50 m on lines in the inshore area.
- 2.3.2.2 The data was collected to a specification appropriate to achieve the following interpretation requirements:
 - **Magnetometer**: identification of contacts >5 nT; 0
 - **Sidescan sonar**: esonification of contacts >1.0 m; \cap
 - Sub-bottom profiler: penetration >10 m; and
 - Multibeam bathymetry: BIN size of <1.0 m with nine soundings per cell. 0



Annex 9.1 – Marine Archaeology Technical Report **Environmental Statement** May 2018

Hornsea Three array area: Multibeam echo sounder (MBES) and backscatter with line

Funnel between the Hornsea Three array area and offshore cable corridor (considered in this report as part of the Hornsea Three offshore cable corridor): MBES and backscatter with line

Hornsea Three offshore cable corridor: MBES with line spacing of 55 to 67 m at 100%

Hornsea Three array area: Sidescan sonar with line spacing in the north-west of 500 by

Hornsea Three offshore cable corridor: Sidescan sonar with line spacing of 55 to 67 m at

Hornsea Three array area: Magnetometer with line spacing in the north-west of 500 by

Hornsea Three offshore cable corridor: Magnetometer at 55 to 67 m on lines offshore and at

Funnel between the Hornsea Three array area and offshore cable corridor (considered in this report as part of the Hornsea Three offshore cable corridor): SBP with line spacing of 100 by





- 2.3.2.3 Following data delivery, an initial review of the dataset was undertaken to gain an understanding of the geological and topographic makeup of the survey area. Within the extents of the survey area, the potential for variations in the seabed are high and can affect the interpretation of contacts. It is noted, however, that tow altitudes were controlled and guality assured through grids and using Oasis Montai. The magnetometer was located between 1 and 4.5 m above seabed except in very isolated circumstances. Sidescan sonar lay within between 10% and 15% of range except in very isolated circumstances.
- 2.3.2.4 Whilst some of the data extends beyond the survey area, the purpose of this Marine Archaeology Technical Report is to characterise the historic environment, therefore all available data has been considered. A data quality review was undertaken, as is common practice; with magnetometer data disregarded if it did not meet the following criteria designed to ensure that the data are reliable in terms of location and background noise:
 - A grid cell size of 1.0 m;
 - A blanking distance of 20.0 m;
 - Magnetometer altitude of between 2 and 4.5 m; and •
 - Ultra-Short Base Line (USBL) positioning error less than 2.5 m. •

Archaeological review of geophysical data

- 2.3.2.5 The datasets described below have been considered together to provide an overall characterisation of Hornsea Three. Sidescan sonar is considered the best tool for the identification of anthropogenic contacts on the seabed through its ability to ensonify small features and so forms the basis of the archaeological assessment of data.
- 2.3.2.6 Magnetometer data indicates the presence of ferrous and thus usually anthropogenic material both on, and under the seabed and where line spacing allows, typically to a specification allowing for the detection of UXO, providing accurate positions of buried ferrous anomalies. Data collection across the Hornsea Three survey area was intended to provide an overall understanding of the site. Line spacing varied from approximately 60 m in the Hornsea Three offshore cable corridor to 500 to 1,000 m in the Hornsea Three array area. Where possible, significant magnetic anomalies were however correlated with contacts visible on the seabed.
- 2.3.2.7 Whilst SBP and MBES are useful tools for archaeological assessment, their primary use, outside of seabed and paleo-landscape characterisation, is in the corroboration of contacts identified in the sidescan sonar and magnetometer data.

- 2.3.2.8 It should be noted that there may be instances where a contact may exist on or below the seabed but not be visible in the geophysical data. This may be due to it being covered by sediment or, being obscured from the line of sight of the sonar or poor quality data. Risks to heritage assets can be reduced thorough a series of measures such as further geophysical survey, for example for UXO, and under some circumstances, targeted ROV searches.
- 2.3.2.9 The archaeological potential was assigned to each contact based on the criteria outlined in Table 2.1 below. In addition, magnetic anomalies of greater than 500 nT have been provisionally identified as areas of archaeological potential. Where uncertainty existed as to the identification or archaeological potential of a contact the provided dataset was reviewed. Specifically, sidescan sonar and SBP data were imported into CODA Survey Engine or Chesapeake SonarWiz and reviewed on a line by line basis and MBES data was viewed in QINSy Cloud, Fledermaus or other point cloud visualisation software dependant on the requirement. Given the specification of the survey, and the quality of processing, the magnetometer data was not re-processed. After a review of the magnetometer data collated for Hornsea Three, no areas were identified that warranted additional pre-consent survey work.

Table 2.1: Criteria for archaeological potential.

Archaeological Potential	
Low	A contact potentially of anthropogenic origin bu
Medium	A contact believed to be of anthropogenic origin archaeological potential.
High	A contact almost certainly of anthropogenic origing significance.

- 2.3.2.10 Contacts assessed as having low, medium and high archaeological potential were then compiled into a gazetteer and a shapefile created for further assessment alongside known features such as wrecks, mooring buoys, third party assets such as cables and pipelines and other seabed structures. The data was subsequently assessed to ensure no unnecessary identification of archaeological potential when the origination can be identified, to remove contacts of no archaeological importance.
- 2.3.2.11 Measurements where possible were taken in sidescan sonar, SBP and MBES processing software, and whilst largely accurate, discrepancies can be noted. Where there is uncertainty as to the potential or origin of a contact, a precautionary approach was always taken and the contact was taken forwards to the next stage of the assessment.



Criteria
t that is unlikely to be of archaeological interest.
n but that would require further investigation to establish its
in and with a high potential of being of archaeological





Geotechnical surveys

- 2.3.2.12 A geotechnical survey was undertaken in 2017. One hundred and twenty five geotechnical locations were investigated in the Hornsea Three array area (consisting of 103 CPT, 12 borehole, and ten vibrocore locations) and fifty-one geotechnical locations (consisting of 25 CPT and 26 vibrocore locations) were investigated in, or in close proximity to, the Hornsea Three offshore cable corridor. The location of geotechnical locations is shown on Figure 3.1 below.
- 2.3.2.13 The borehole samples within the Hornsea Three array area were collected down to approximately 50 m below the seabed. Here the ampler was advanced by lowering the sampling tool with a drill bit into a drill string on a wireline system. The drill string was fixed through the seabed frame and lowered to the seafloor. Push and piston samples were recovered. A core catcher was used in non-cohesive soils to maximise sample recovery.
- 2.3.2.14 Vibrocore sampling was undertaken to a depth of up to 6 m below the seabed and the sampler was advanced by vibration amplitude/frequency.

Ground model

- 2.3.2.15 In addition to the identification of anthropogenic contacts on the seabed, detailed analysis of geophysical survey data has been undertaken by Hornsea Three in order to formulate a multi-purpose ground model to inform the Environmental Statement.
- 2.3.2.16 The ground model has involved identifying those units overlying bedrock and determining their approximate depths and extents within the geophysical survey areas. In addition, a brief initial review of the geotechnical samples collected for Hornsea Three has been undertaken to inform the ground model.
- 2.3.2.17 The initial ground model has yielded results which broadly confirm the results of previous surveys in this part of the North Sea (e.g. by Gaffney et al., 2007)

Hornsea Three intertidal area

Walk-over survey

- 2.3.2.18 A site visit and walkover survey was undertaken across the Hornsea Three intertidal area in February 2017. The aim of the walkover survey was to establish the presence of above ground archaeology, whether or not previously recorded and to verify the settings of heritage assets in the vicinity of the Hornsea Three intertidal area.
- 2.3.2.19 The walkover was undertaken from a base at Weybourne gap, first along the public right of way on the landward side of the intertidal zone and then on the beach to the east and west of the car park (see Figure 3.14). The walkover covered the exposed part of the Hornsea Three intertidal area.

Borehole survey

2.3.2.20 A borehole survey immediately south of the Hornsea Three intertidal area has been undertaken in connection with Hornsea Three. Two groups of boreholes were undertaken, one group of four to the east of Weybourne Gap, with a group of three to its west.







3. **Results**

Seafloor topography 3.1

3.1.1.1 The depth of water and character of the regional marine archaeology study area varies considerably, from shallow intertidal and subtidal waters close to the proposed landfall area, to the ocean 'deeps', such as the Outer Silver Pit where depths are up to -73 m LAT (see Figure 2.1). The varying topography of the seafloor and its relationship with the adjacent coast has a direct relationship with the nature, density and character of the archaeological remains found on and under it.

3.1.2 Hornsea Three array area

- 3.1.2.1 Within the Hornsea Three array area, the water extends in depth from some -26 to some -73 m LAT in the northernmost part. The Hornsea Three array area is characterised by relatively shallow banks separated by two deeper channels and a consistently deeper area to the north, Outer Silver Pit.
- 3.1.2.2 Glacial till deposits of the Bolders Bank Formation are present on the majority of the Hornsea Three array area. The Bolders Bank Formation is also characterised by a number of Botney Cut Channels that have eroded through the unit in the array area and more widely.
- 3.1.2.3 Markhams Hole, located in the centre and east of the Hornsea Three array area, is a valley, partly infilled. BGS cross-sections for the area and 2D seismic data from sub bottom profiling made available to the NSPP, suggests the existence of archaeologically significant deposits within this structure. A channel system attached to the end of this tunnel valley, which is incised into the Late Pleistocene Boulders Bank formation, can be observed to terminate at the Early Holocene coastline (Gaffney et al., 2007). A more recent Ultra High Resolution Seismic (UHRS) cross section across Markham's Hole undertaken as part of Hornsea Three (Figure 3.2) has indicated that it is infilled with up to around 60 m of Holocene sediments. The deepest interpreted horizon is the Yarmouth Roads Formation. On the southwest side of Markham's Hole, a subglacial tunnel valley of the Swarte Bank Formation is present. This feature and unit was penetrated by a recent geotechnical intervention carried out as part of Hornsea Three (CPT057, see paragraph 2.3.2.12, above and Figure 3.3). Above the Swarte Bank Formation, the Eem is present and is also represented in the CPT057 location.
- 3.1.2.4 A second distinct channel is situated to the north of Markham's Hole, in the northern half of the Hornsea Three array area. This feature is narrower than Markham's Hole. The feature connects to Outer Silver Pit, is some 30 m deeper than the surrounding seabed and deepens from approximately -41 m LAT to a maximum depth of approximately -73 m LAT at its northern extent. The gradient is steeper over this area than at Markham's Hole. The feature is interpreted as being a marine inlet into the Outer Silver Pit (Gaffney et al., 2007).

- The northern part of the Hornsea Three array area lies at the southern edge of the Outer Silver Pit. This 3.1.2.5 feature was a lake during the Early Holocene. This large body of fresh water is likely to have been very attractive to hunter gathers. Although no clear dating evidence is available, isostatic models suggest that the coastline of the Outer Silver Pit was active at around 9,500BP (Gaffney et al., 2007). Within the Hornsea Three array area, the water extends in depth to some -73 m LAT in the northernmost part, at the edge of the Outer Silver Pit.
- 3.1.2.6 A Ultra High Resolution Seismic (UHRS) cross section across the shoulder of the Outer Silver Pit undertaken as part of Hornsea Three surveys (Figure 3.4) provides an indication of the rapidly increasing water depth and Holocene sediment thickness which appears towards the Outer Silver Pit. The Swarte Bank, Eem, Bolders Bank and Botney Cut Formations can be seen. Archaeological remains of the Mesolithic and perhaps Upper Palaeolithic periods are likely to survive.

3.1.3 Hornsea Three offshore cable corridor (including temporary working area)

- 3.1.3.1 The water depth along the Hornsea Three offshore cable corridor broadly shallows from the offshore terminus to the intertidal area.
- 3.1.3.2 The site specific SBP data indicates that the shallow soils sequence of the Hornsea Three offshore cable corridor from the offshore terminus to the intertidal area is comprised of the following (see Figure 3.9 for Kilometre Post (KP) locations):
 - Holocene sediments overlying Bolders Bank Formation from the northeastern end of the Hornsea Three offshore cable corridor, with a short section of Holocene sediments overlying Botney Cut Formation to KP110, in areas which were surveyed (see paragraph 2.3.2.1);
 - Holocene sediments overlying Bolders Bank Formation from KP110 to KP82.5;
 - Holocene sediments overlying Swarte Bank Formation from KP 82.5 to KP61.75;
 - Holocene sediments overlying Egmond Ground Formation from KP61.75 to KP57;
 - Holocene sediments overlying Bolders Bank Formation from KP57 to KP45;
 - Holocene sediments overlying Swarte Bank Formation from KP 45 to KP39; and
 - Shallow Chalk with isolated patches of Quaternary Sediments from KP39 to the intertidal area, in areas which were surveyed (see paragraph 2.3.2.1).

3.1.3.3 A number of features have been identified within the Hornsea Three offshore cable corridor. These include:

- A deep channel crossing route between KP114 and KP115.5;
- A sandbank between KP83 and KP85:
- A shallow channel between KP75.75 and KP77.75;
- A large irregular depression in the seabed between KP50.75 and KP51.75; and
- and -28 m LAT.



A large seabed mound between KP43.75 and KP46.25, where seabed levels rise to some -25 m





- 3.1.3.4 Ground modelling using the geophysical survey data collected as part of Hornsea Three has broadly confirmed the evidence from previous surveys, including BGS data. It has, however, added detail and identified several further areas of interest.
- 3.1.3.5 In particular, in addition to the large fluvial feature located at KP 60 (shown on both Figure 3.5 and Figure 3.9), smaller channels have been revealed to its southwest (see Figure 3.6). Similarly, further channels, revealed by the NSPP have been confirmed at KP 80 (see Figure 3.9 and Figure 3.7). In each case Holocene deposits survive below the seabed.

3.1.4 Hornsea Three intertidal area

- 3.1.4.1 The general topography of the Hornsea Three intertidal area is low-lying cliffs to the east of Weybourne Gap, rising rapidly to some 30 m Above Ordnance Datum (AOD), with lower lying ground to the west.
- 3.1.4.2 Weybourne Gap, located at the centre of the Hornsea Three intertidal area comprises a shallow former river valley that meets the sea. At the mouth of the valley there is a small valley mire, located close to the car park. On the foreshore are periodically exposed outcrops of organic sands, peats and muds (Norfolk HER No. 6256). These deposits are associated with prehistoric worked and burnt flint, animal bone and wood. These deposits therefore can be related to relict deposits associated with the former river valley that passes through Weybourne Gap.
- 3.1.4.3 The geology at the landfall area and the intertidal zone comprises chalk overlain by marine sands and gravels (BGS). Weybourne gap marks a change in the solid geology of the area, with steep chalk cliffs, apparently harder in nature than that to the west, which are being actively eroded by the sea to the east.
- 3.1.4.4 The cliffs are an eroding glacial till comprising a basal chalk overlain by the Sherringham Cliffs Formation. This consists of the 'Bacton Green Till Member', formed as the ice sheet from the west deposited a sandy till sometimes visible in cliffs, this is overlain in places by the subglacial 'Weybourne Town Till' and outcrops of the ice-marginal fan complex Briton's Lane Formation, the 'Briton's Land Sand and Gravel Member' (Holt-Wilson 2011).
- 3.1.4.5 Weybourne Gap is the location where the shingle spit of Blakeney Point meets the Glacial Till cliff. To the west of Weybourne Gap the shingle spit fronts the coastline, concealing old salt marsh deposits beneath it, which are likely to be more extensive west of Kelling Hard.







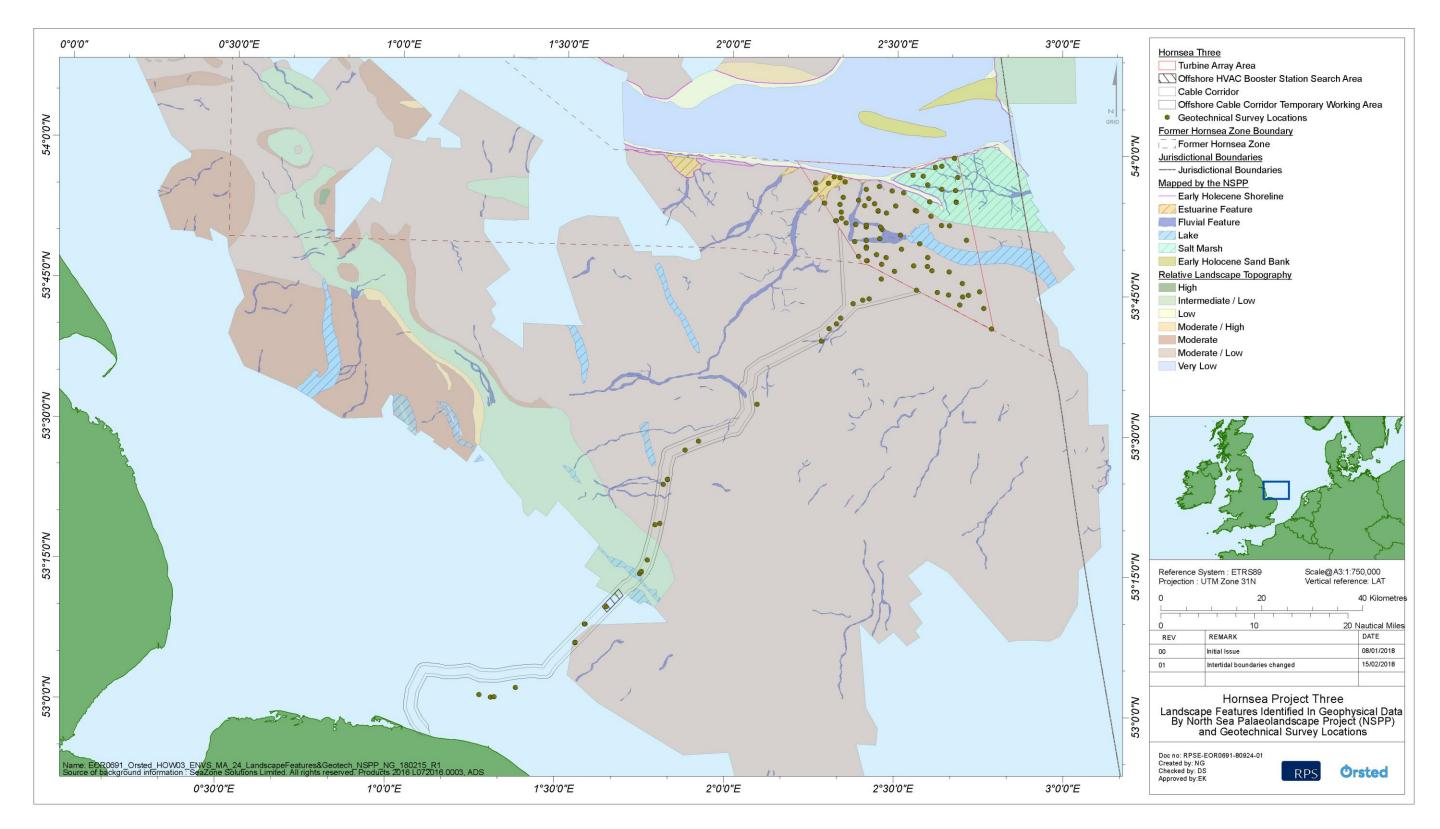


Figure 3.1: Hornsea Three geotechnical survey locations and landscape features identified by NSPP and.







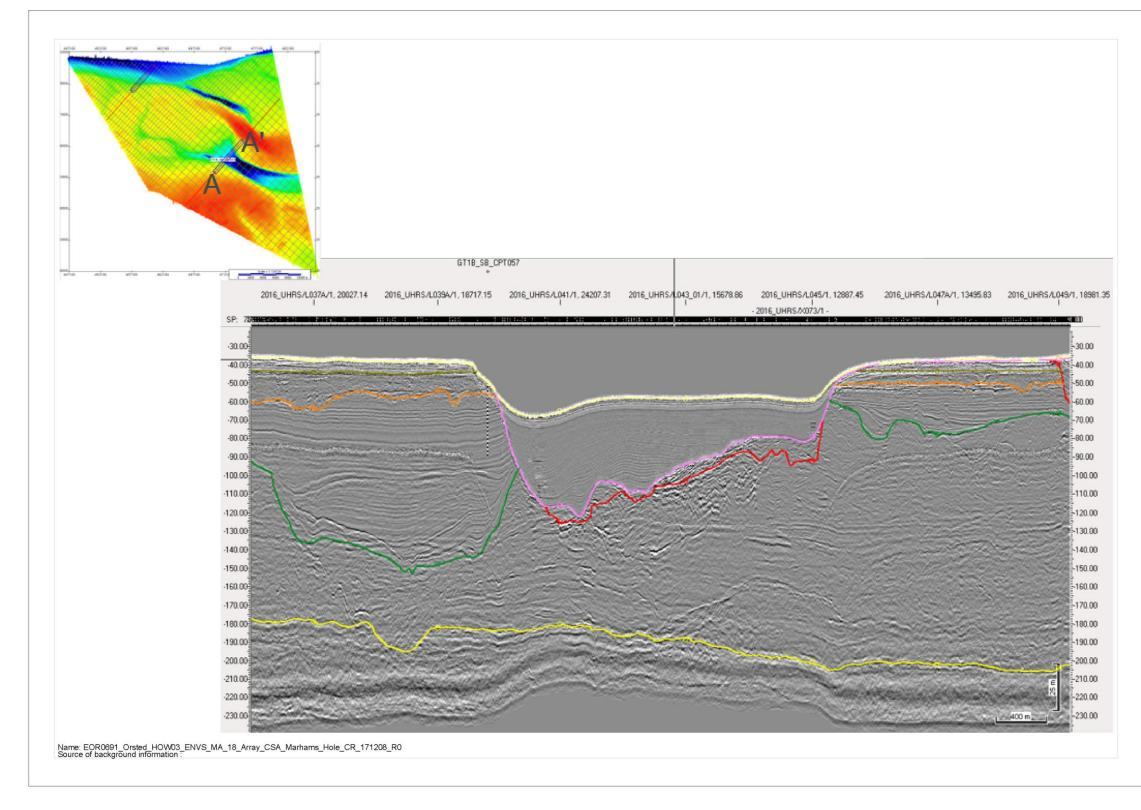


Figure 3.2: UHRS cross section across Markham's Hole.



	UHRS Cross Section	
	- Seabed	
	 Base Holocene 	
	 Base Botney Cut 	
	 Base Bolders Bank 	
	 Base Eem 	
_	 Base Swarte Bank 	
	 Base Yarmouth Road 	c .
		5
	1210 CL Sectoroso virsion	
REV	Scale@A3: NO	T TO SCALE
REV 00	The second s	








Figure 3.3: UHRS cross section and CPT log at Markham's Hole.



	- Seabed
	- Base Holocene
	 Base Bolders Bank
	- Base Eem
	 Base Swarte Bank
	 CPT Tip Resistance
	Scale@A3: NOT TO SCALE
REV	REMARK DATE
REV DO	REMARK DATE





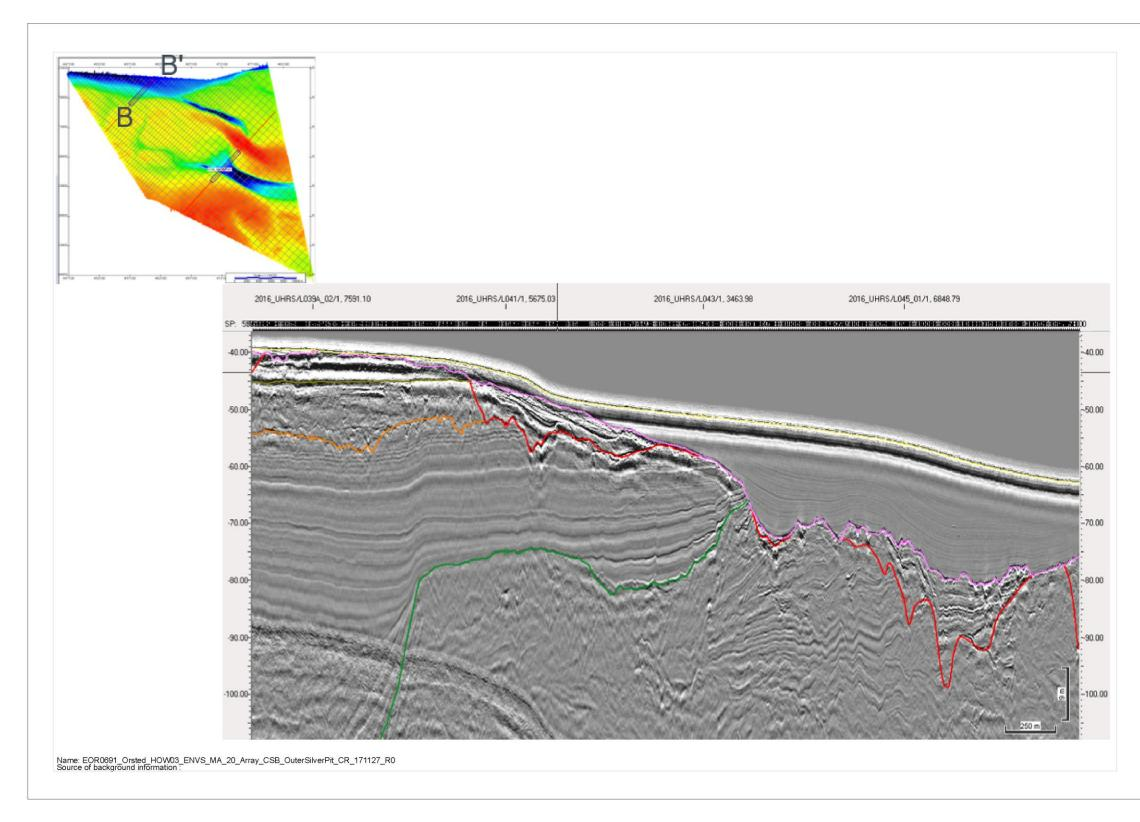


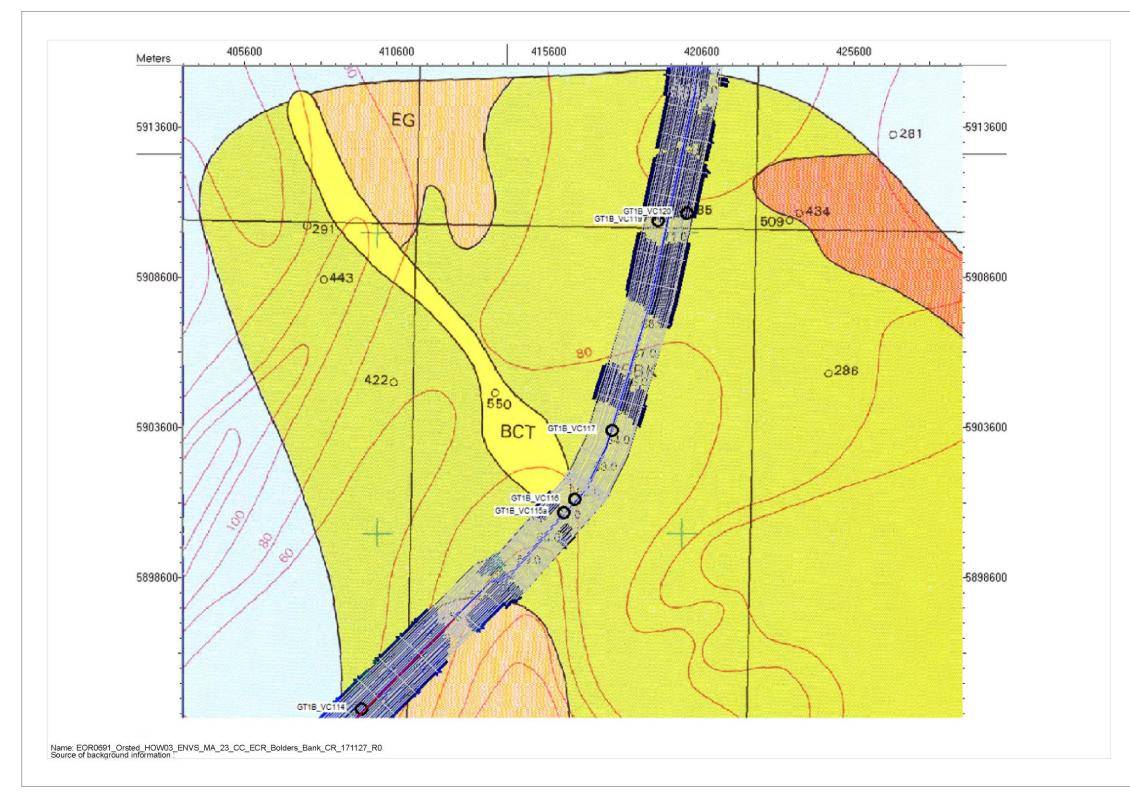
Figure 3.4: UHRS Section across the southern edge of Outer Silver Pit.



Legend	UHRS Cross Section	
	 Seabed Base Holocene Base Botney Cut Base Bolders Bank Base Eem Base Swarte Bank 	
	Scale@A3: NOT TO SCALE	
REV	REMARK DATE	
00	Initial Issue 27/11/17	
Hornsea Project Three UHRS Cross Section B Across the Outer Silver Pit		











	0 0.00157 0.00314 0.006281 0.007851 0.007851 0.0126 0.0141 0.0157 0.0182 0.0204 0.0220 0.0226 0.0285 0.0286 0.0286 0.0330 0.0345 0.0352 0.0523 0.0		
REV	REMARK	Scale@A	A3: NOT TO SCALE
00	Initial Issue		27/11/17
	Hornsea F	Project Thre Iders Bank	





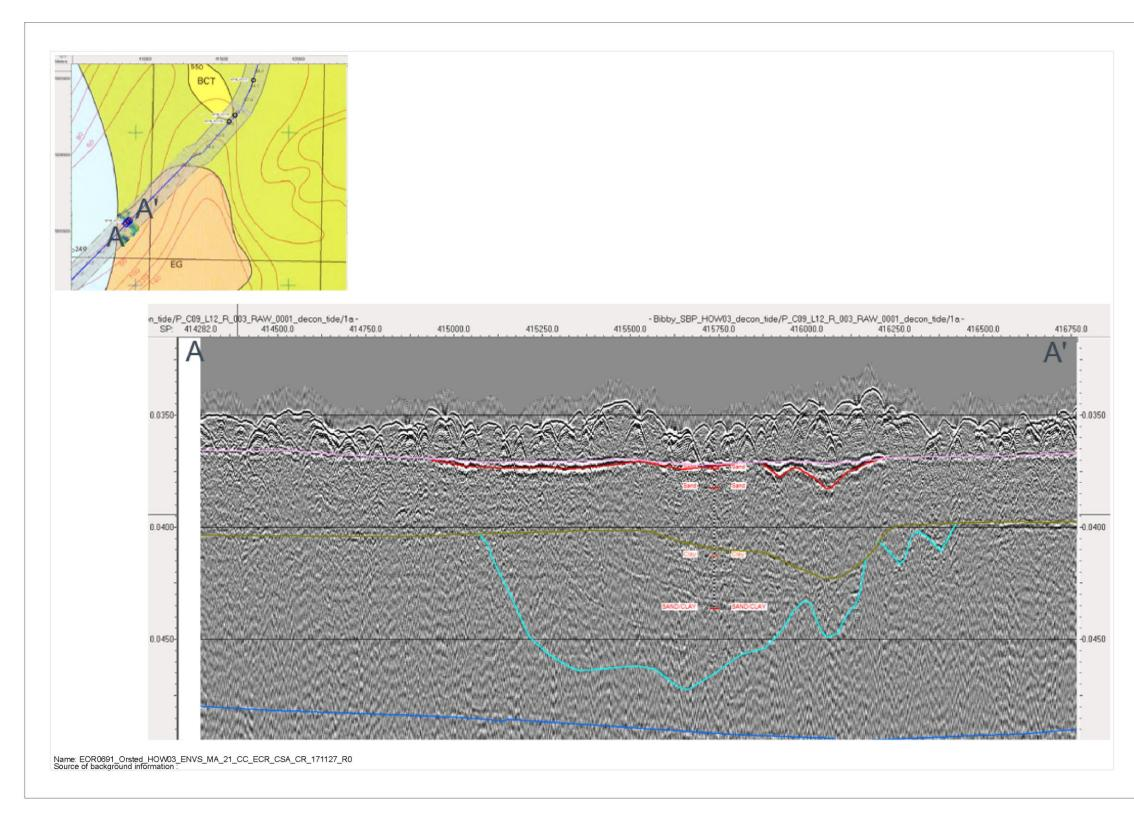


Figure 3.6: Sample section through channel on Hornsea Three offshore cable corridor.



Legenc	d - UHRS Cross Section	
E	Base Holocene	
E	Base Channel	
B	Base Bolders Bank	
	Base Channel below Bolde	rs Bank
	Base Egmond Ground?	io Duint
	Buoo Eginona Oroana.	
REV	Scale@A3: NC	
REV 00	Scale@A3: N0	DT TO SCALE DATE 27/11/17
	REMARK	DATE
	REMARK	DATE
	REMARK Initial Issue	DATE
	REMARK	DATE
	REMARK Initial Issue Hornsea Project Three	DATE
00	REMARK Initial Issue Hornsea Project Three ECR Cross Section A	DATE



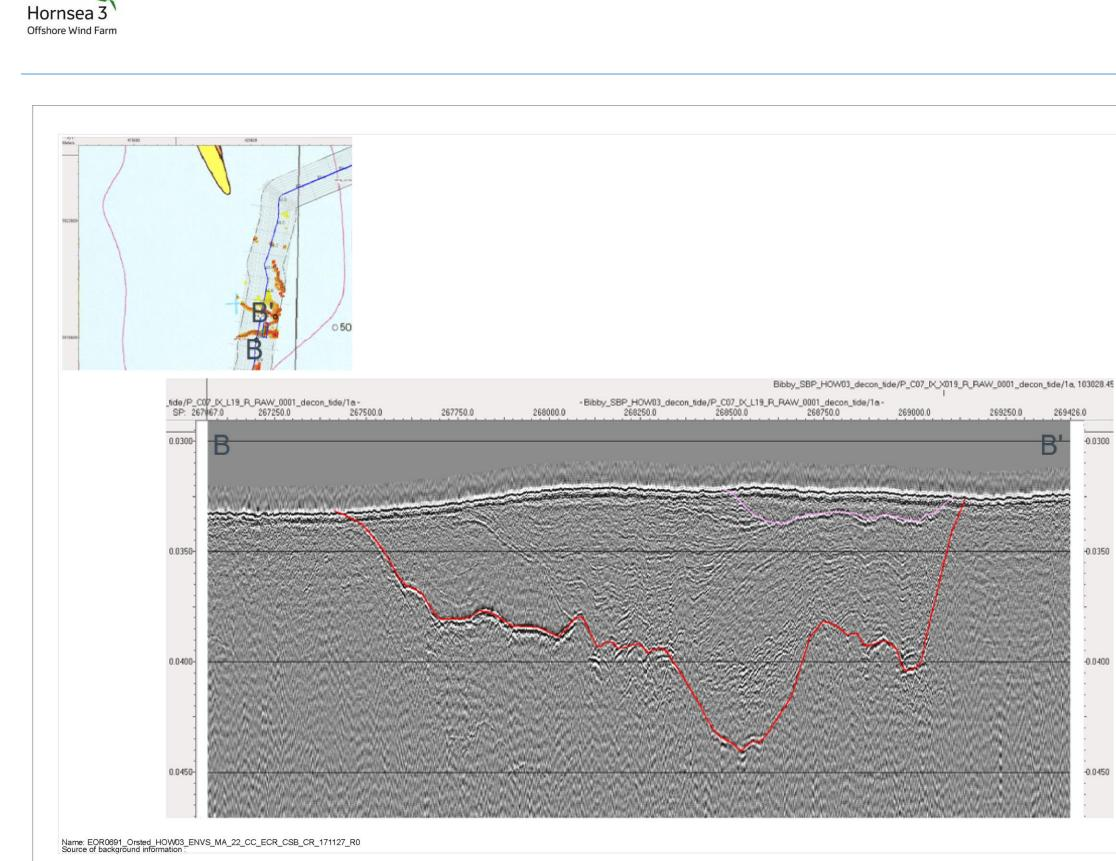


Figure 3.7: Sample section through channel on Hornsea Three offshore cable corridor.



Legend -	UHRS Cross	Section	
— B	ase Holocene	<u>ə</u>	
	ase Channel	5	
—— B	ase Bolders I	Bank	
		Scale@A	3: NOT TO SCALE
REV	REMARK		DATE 27/11/17
00	Initial Issue		-4010010
	Hornsea I ECR Cro	Project Threes Section B	ee
Doc no: RPS Created by: C Checked by: Approved by:	DS	RPS	Orsted

269426.0

-0.0300

-0.0350

-0.0400

-0.0450





3.2 Submerged prehistoric archaeology

3.2.1.1 The prehistoric archaeological record of the British Isles covers the period from the earliest hominin occupation more than 780,000 BP to the Roman invasion of Britain in 43 AD. During this long span of time, sea level fluctuations caused by major glaciations (including the Anglian, Wolstonian and the Devensian) have shaped the submerged prehistoric landscape within the regional marine archaeology study area. The changes in sea level have at times exposed the floor of the southern North Sea, including within the regional marine archaeology study area, creating an inhabitable environment suitable for hominin occupation and exploitation. Table 3.1 below summarises the prehistoric archaeological record and the potential for remains of these periods to survive within the regional marine archaeology study area.

3.2.2 Pre-Devensian (>780,000 to approximately 73,000 BP)

The Pre-Anglian Glaciation (>780,000 to approximately 478,000 BP)

- 3.2.2.1 The earliest current evidence for a hominin presence in the UK is associated with Cromer Forest-bed Formation, a series of interglacial deposits associated with the Bytham and Ancaster palaeo-rivers, which flowed from the Midlands across East Anglia and Norfolk and into the southern North Sea during the Cromerian Complex, a Middle Pleistocene stage consisting of multiple glacial and interglacial periods, equivalent to Marine Isotope Stages (MIS) 13 to 21.
- 3.2.2.2 The Cromer Forest-bed Formation is associated with predominantly fluvial sedimentation, with deposition in a complex of floodplains, tidal channels and rivers draining the land to the west. These deposits have been found east of Sheringham along the coastline and are known for containing sediments contain a rich faunal assemblage and other palaeoenvironmental information which suggest that the interglacial stage(s) was characterised by a warm, almost Mediterranean climate and an environment rich in resources attractive to hominins (Parfitt et al., 2005; 2010; Wymer, 1999).
- 3.2.2.3 This attractiveness to hominins is demonstrated by a site at Happisburgh on the north Norfolk coast, some 30 km southeast of the proposed Hornsea Three intertidal area and associated with the palaeo-Ancaster, where Lower Palaeolithic flint artefacts have suggested a hominin presence in Britain more than 780,000 BP, MIS 21 or earlier (Parfitt et al., 2010). This suggests that a hominin presence in the regional marine archaeology study area is possible during the Cromerian.

Period	Dates	Subdivision	Dates	Notes
Pre-Devensian	>780,000 to approximately 73,000 BP	Cromerian (Pre-Anglian Glaciation) Period	(>780,000 to approximately 478,000 BP)	Some potential for hominin exploitation and use.
		Anglian Glaciation	(approximately 478,000 to 424,000 BP)	Hominin presence in the regional marine archaeology study area for most of the Anglian glaciation is unlikely.
		Hoxnian Interglacial	approximately 424,000 to 380,000 BP)	Lower Palaeolithic material found in the UK.
		Post-Anglian/pre- Devensian (Wolstonian) Glaciation)	380,000 and 130,000 BP (widely referred to as the Wolstonian	Evidence for hominin activity in the UK during the warmer, interglacial periods within the Wolstonian.
		Ipswichian Interglacial	approximately 135,000 to 73,000 BP)	Middle Palaeolithic hominins known to have occupied northwestern Europe, but apparently no hominin presence in the UK.
Devensian to Late Glacial Maximum	73,000 to 18,000 BP	-	-	Arrival in the UK of late Middle Palaeolithic Neanderthals, who were followed approximately 31,000 BP by Early Upper Palaeolithic, anatomically modern humans (Homo sapiens).
Post-Late Glacial Maximum and early Holocene	18,000 to 6,000 BP	-	-	Coincides with the Late Upper Palaeolithic and the Mesolithic. Likely that much of the regional marine archaeology study area was occupied by Late Upper Palaeolithic and then Mesolithic people until the area was finally inundated.

Table 3.1: Prehistoric timeline summary.







3.2.2.4 The Hornsea Three array area and offshore cable corridor geophysical surveys have all identified chalk as the basal unit. The Yarmouth Roads Formation is not exposed near the seabed within the Hornsea Three array area or offshore cable corridor. There are Middle Pleistocene deposits beyond KP 85.5, themselves overlying a series of delta-front/pre-delta Early Pleistocene deposits. The offshore formation contemporary with the onshore Cromerian Complex deposits is the Yarmouth Roads Formation (EGS, 2016; Walters, 2016). Largely contemporaneous with the Cromer Forest-bed Formation within which the Happisburgh archaeological material has been found, the Yarmouth Roads Formation is an accumulation of sediments deposited by a large delta fed by a number of river systems, including the proto-Rhine, -Maas, -Scheldt and -Bytham-Ancaster (Gibbard, 1995). The Formation consists of sands, with interbedded silty clays and evidence of reworked peat (Cameron et al., 1992), and represents a mixed lower estuarine, intertidal to marine environment with some potential for hominin exploitation and use.

The Anglian Glaciation (approximately 478,000 to 424,000 BP, Marine Isotope Stage 12)

- 3.2.2.5 The Cromerian was followed by the first and most extensive of the middle Pleistocene glaciations, the Anglian. During the Anglian Glaciation, the regional marine archaeology study area would have been covered by ice, which is known to have extended as far south as the north Cornwall coast and the Thames Valley (Wymer, 1999). The ice sheet extensively modified the pre-Anglian landscape and preexisting landscape features are assumed to have been either largely eroded, or buried under glacial till (Rose, 2008). The sedimentary signature of the Anglian glaciation is the Swarte Bank Formation which occurs in the regional marine archaeology study area and the wider area as infill in sub-glacial valleys incised into the Yarmouth Roads Formation and other underlying Quaternary sediments (EGS, 2016; Walters, 2016).
- 3.2.2.6 A hominin presence in the regional marine archaeology study area for most of the Anglian glaciation is unlikely, but should there be any archaeological remains from this period (perhaps following the glacial maximum as the climate ameliorated), they are likely to be have been heavily reworked by subsequent glaciations and will thus generally be encountered only in secondary contexts.

The Hoxnian and Ipswichian Interglacial's and the post-Anglian/pre-Devensian (Wolstonian) Glaciation

- 3.2.2.7 The temperate Hoxnian interglacial (approximately 424,000 to 380,000 BP, MIS 11) followed the Anglian Glaciation. The UK appears to have remained a peninsula of northwestern Europe during the Hoxnian and there is archaeological evidence that hominins, probably early Homo neanderthalensis, returned to the UK as the climate ameliorated. Lower Palaeolithic archaeological material has been found at Hoxne in Suffolk (Wymer, 1999), with a number of other isolated finds known from that region, as well as a hominin skull from Thames gravel terraces at Swanscombe (Stringer, 2006). Within the marine environment the Egmond Ground Formation is associated with MIS 11 and, where present, overlies the Yarmouth Roads and Swarte Bank formations. It comprises marine sands with thin bands of silt and clay attributed to an open marine environment. There is thus the potential that Hoxnian period hominins used or occupied the regional marine archaeology study area.
- 3.2.2.8 Between approximately 380,000 and 130,000 BP (Marine Isotope Stage 9 to 6), commonly referred to as the Wolstonian Stage, saw a period containing three glaciations and two interglacials.
- 3.2.2.9 During the cold cycles of the Wolstonian Stage glaciations, the extent to which glacial ice covered the regional marine archaeology study area and a hominin presence is uncertain, although it is suggested that during MIS 8 ice reached the Peterborough area (White et al. 2017). Offshore, the only deposits currently attributed to the Wolstonian Stage within the study area are the proglacial and fluvioglacial Cleaver Bank Formation deposits, located to the east and north of Markham Pit. However, there is archaeological evidence for hominin activity in the UK during the warmer, interglacial periods within the Wolstonian, the so-called Purfleet (MIS 9) and Aveley (MIS 7) interglacials, from sites like Purfleet (approximately 350,000 BP, Schreve et al., 2002) and Stanton Harcourt (approximately 170,000 to 180,000 BP, Buckingham et al., 1996). These finds comprise mainly late Acheulian and Levallois, or Mousterian flint tools, which reflect the transition from the Lower to the Middle Palaeolithic (approximately 300,000 BP). The Hoxonian period Egmond Ground formation, interpreted within the Hornsea Three offshore cable corridor, may have archaeological potential.
- 3.2.2.10 The Aveley interglacial was followed by final Wolstonian glaciations, from approximately 180,000 to 135,000 BP, during which the UK appears to have been uninhabited by hominins.
- 3.2.2.11 The onset of the Ipswichian interglacial (approximately 135,000 to 73,000 BP, MIS 5e) is marked by an abrupt climatic change. Sea level rose to 5 to 6 m above its current point, cutting the UK off from continental Europe and inundating the regional marine archaeology study area and much of the east coast of England. Ipswichian age Eemian Formation marine sands, evidence of this marine transgression, have been tentatively identified in the Hornsea Three array area geophysical data (EGS, 2016) and over the outer part of the Hornsea Three offshore cable corridor.





3.2.2.12 While the Ipswichian appears to have been similar to, or even slightly warmer than today (Barton, 2005; Stringer, 2006) and Middle Palaeolithic hominins are known to have occupied northwestern Europe, there appears to have been no hominin presence in the UK during this period (Wymer, 1999; Ashton and Lewis, 2002). The regional marine archaeology study area and the wider area appears to have been inundated for much of the period and the potential for recovering lpswichian archaeological material in the regional marine archaeology study area is thus regarded as very low.

3.2.3 Devensian to Last Glacial Maximum (73,000 BP to 18,000 BP)

- 3.2.3.1 The Devensian glaciation (approximately 73,000 to 18,000 BP, MIS 5d to 2) was the last glacial stage to occur before the present, Holocene climatic amelioration. A gap in the archaeological record from the end of the Wolstonian Stage to the middle of the Devensian (approximately 40,000 BP) suggests that the UK was uninhabited by hominins for nearly 200,000 years, with low populations of Homo neanderthal reflected in the archaeological record from c. 59,000 BP (MIS 3).
- 3.2.3.2 As sea level fell during the initial stages of the Devensian, the regional marine archaeology study area is likely to have been exposed subaerially once more. Prevailing cool, dry conditions encouraged the development of rich arid grasslands (mammoth steppe), which supported large mammals. The migration of these animals probably coincided with the arrival in the UK of late Middle Palaeolithic Neanderthals, who were followed in approximately 31,000 BP by Early Upper Palaeolithic, anatomically modern humans (Homo sapiens) (Barton, 2005). A hominin presence in the regional marine archaeology study area prior to the glacial maximum is thus entirely likely.
- 3.2.3.3 As the Devensian glacial maximum approached (approximately 31,000 to 16,000 BP), sea level fell to approximately 120 m below its current level and the southern edge of the glacial ice sheet extended as far south as the Severn and the Wash (Flemming, 2002), although the Irish Sea Ice Sheet is known to have extended down to the Isle of Scilly c. 25,000 BP (Smedley et al., 2017). The entire regional marine archaeology study area would thus have been behind the ice front and effectively uninhabitable by hominins. At this time the UK seems to have been deserted by humans and is not thought to have been re-colonised until the Middle Upper Palaeolithic, from approximately 15,000 BP, during the Windermere Interstadia (Jacobi and Higham 2012).
- 3.2.3.4 The Hornsea Three array area geophysical survey (EGS, 2016) indicated that the Devensian Bolders Bank Formation, glacial till comprises the dominant shallow geological formation being identified across most of the Hornsea Three array area. It is noted that Dove et al. (2017) recently mapped four Devensian still-stand ice margins within the regional marine archaeology study area and within the mapped 'singularity' that is the Bolders Bank Formation. This has resulted in a sub-division of the shallow seismic stratigraphy into at least five units by the BGS.
- 3.2.3.5 It is likely that early Devensian archaeological material will have been heavily impacted by the glacial ice, and, if present, should generally (though not exclusively) be expected to be found in secondary contexts within the Bolders Bank Formation.

3.2.4 Post-Last Glacial Maximum and Early Holocene (18,000 to 6,000 BP)

- 3.2.4.1 Environmental changes between the Devensian glacial maximum (approximately 18,000 BP) and the mid-Holocene marine transgression of the regional marine archaeology study area (approximately 6,000 BP) are much better understood than those during the preceding periods described above.
- 3.2.4.2 The regional marine archaeology study area is unlikely to have been free of glacial ice until approximately 16,000 BP and thus human occupation is unlikely until at least this date. Early indications of a human presence in the UK during the Late-glacial have been found at Creswell Crags in Nottinghamshire, dated to approximately 12,300 BP (Smith, 1992; Mithen, 2003).
- 3.2.4.3 At the start of the Holocene, sea level was approximately 65 m below its current stand across the southern North Sea and sea level curves generated by Shennan (2000; 2002) indicate that most of the area was an emergent terrestrial landscape from the beginning of the glacial retreat at approximately 16,000 BP (during the Late Upper Palaeolithic). From its post-glacial maximum the terrestrial extent of the regional marine archaeology study area would have begun to shrink due to rising sea level from around 8,000 BP, continuing until approximately 6,000 BP when the marine transgression of the North Sea basin was completed.
- 3.2.4.4 The early Holocene are now covered by the North Sea between the UK and Europe, often referred to as 'Doggerland' (Coles, 1998), is highly significant since human re-colonisation of the UK would have been via this emergent landscape, of which the regional marine archaeology study area is part. Archaeologically the period between the post-Last Glacial Maximum and the middle of the Holocene coincided with the Late Upper Palaeolithic and the Mesolithic, and it is likely that much of the regional marine archaeology study area was occupied by Late Upper Palaeolithic and then Mesolithic people until the area was finally inundated (Gaffney et al., 2007: 1,).
- 3.2.4.5 The morphology of this palaeolandscape is comparatively well understood through the work of the North Sea Palaeolandscapes Project (NSPP) and Humber Regional Environmental Characterisation (REC) projects (Gaffney et al., 2007; Tappin et al., 2011), which both partially overlap with the regional marine archaeology study area, covering the Hornsea Three array area and part of the offshore cable corridor.
- 3.2.4.6 The Holocene (beginning in c. 11700 BP) landscape of the southern North Sea can be characterised as a low-lying plain, underlain across much of the regional marine archaeology study area by Bolders Bank till, and sloping gently upwards from the east to the modern coast of the UK. During the Late Upper Palaeolithic and Early Mesolithic most of the regional marine archaeology study area would have begun with an open steppe environment that became inhabited by boreal and then later temperate woodland species as the climate warmed into the Early Holocene. The area also contained wetlands associated with lakes and rivers, along with other small wetlands colonising natural features upon the previously glaciated surface (such as pingo's). Such features would have supported grazing animals and also have been attractive to humans.







- 3.2.4.7 The accelerating rate of sea level rise during the early Holocence would have seen the gradual inundation of the lower lying parts of the regional marine archaeology study area and its severance from the UK mainland (Tappin et al., 2011) leading to the development of saltmarsh in the north-eastern part of the Hornsea Three array area (Gaffney et al., 2007: 82, Figure 7.2), with the fragmentation of the area into a series of low-lying, shrinking islands. By the end of the Mesolithic (approximately 6,500 BP) almost all of the regional marine archaeology study area would have been inundated.
- 3.2.4.8 The northern edge of the Hornsea Three array area is characterised by a gradual deepening towards the southern edge of the Outer Silver Pit, a major geological depression which formed a huge lake during this period (Gaffney et al., 2007). By around 8,000 BP, the lake became a marine estuary as it connected to the sea at its north-western end. Throughout this period, it could have represented major focus for the human populations of the area, with its rich food resources. As sea level rose during the Holocene, the shore of Outer Silver Pit would have migrated south into, or further into, the regional marine archaeology study area and introduced tidal flat, saltmarsh and estuary environments which would have provided a rich resource package for Mesolithic human populations. Where the sediments associated with these environments are preserved upon the sea bed (rather than eroded by subsequent marine processes) there is the potential that they preserve archaeological material and stratified sedimentary sequences from which palaeoenvironmental data may derive.
- 3.2.4.9 The likely regional importance of the Outer Silver Pit in the human occupation of the Early Mesolithic resides not only in the economic significance of the lake/estuary itself but also of the extensive drainage systems for which it acted as the focus. The estuarine and fluvial features crossing the Hornsea Three array area and draining into the Outer Silver Pit and identified below the modern seabed sediments by both the NSPP (Gaffney et al., 2007; see Figure 3.8 of this report) and the Hornsea Three array area geophysical survey (EGS, 2016) have been identified as belonging to the Botney Cut formation.
- 3.2.4.10 The upper fills of these channel systems appear to date from the late Upper Palaeolithic and Early Mesolithic periods. They may have been important foci for human activity during the Early Mesolithic. Living in proximity to fluvial features has distinct advantages for human groups, not least of which is their potential to be used as routeways across the landscape (Tappin et al., 2011), although it is unlikely that evidence of human settlement would itself reside within the channels themselves but instead be located on the channel margins. These palaeochannels are thus significant in the archaeological landscape. In addition, the incised nature of such features means that such channels might also preferentially preserve archaeological material and palaeoenvironmental data.

- The palaeochannels in the regional marine archaeology study area appear to originate in the south and 3.2.4.11 west and empty into the Outer Silver Pit through large estuaries at the north of the regional marine archaeology study area (Fitch et al., 2005, Gaffney et al., 2007). Known as the Botney Cut Formation, these channels are examples of an extensive system of partially or completely infilled glacial/glaciofluvial channels, ranging in width from 50 m to 2 km, and up to 50 m deep, formed during the late Devensian and early Holocene deglaciation of the southern North Sea basin. Their lower fills, the Lower Botney Cut, tend to comprise reworked glacial sediments of Devensian date that probably pre-date human resettlement of the region.
- 3.2.4.12 During the Holocene these sub-glacial channels are likely to have become deep meandering river systems within the vast terrestrial plain that was the southern North Sea, with sediment accumulation initially comprised of coarse gravel glacial outwash deposits, followed by glaciolacustrine and glaciomarine parallel bedded laminated clays and sands, indicative of rising sea level and the marine inundation of the area.
- 3.2.4.13 A number of vibrocores, including one located within the Hornsea Three array area (number 53/02/395, see Figure 3.9) taken from the west of the western end of Markham's hole, held by the British Geological Survey were examined as part of the NSPP (Gaffney et al., 2007). Six samples were taken from vibrocore number 53/02/395. These were mainly medium grained, light yellow-brown sands with a relative abundance of dis-articulated shell fragments. The samples were not considered suitable for radiocarbon dating.
- 3.2.4.14 Low counts of pollen were recovered which preclude detailed interpretation. Trees and shrubs are well represented, initially dominated by pine and oak and to a lesser extent by alder and birch. Hazel increases in abundance with height through the sequence, while there were traces of elm and willow. Herbs were recorded with wild grasses, sedges and fat hen. Bracken and sphagnum moss spores were also present, the former increasing after 9.13 m (Gaffney et al., 2007).
- 3.2.4.15 Two further cores taken from as far apart as 100 km to the north and south (numbers 54/02/80 and 81/50) were also examined in detail as part of the NSPP. While the generally low concentrations of pollen in all the sequences discussed preclude detailed interpretation the overall vegetation reflected is generally similar for the sequences from the three cores, although some differences are observed, such as slightly higher values for grasses and sedges in vibrocore 53/02/395. The dominance of tree and shrub taxa including pine, birch, oak and alder above may suggest a Holocene timeframe, probably early to middle Holocene, rather than later.
- 3.2.4.16 Sandy, nutrient poor contexts may be implied by the presence of bracken, low values for Ericaceae and also possibly by the presence of bogmoss spores recorded consistently across vibrocore 53/02/395. The presence of grasses and sedges also suggest more open habitats, although these could derive from wetter soils near to the sampling site rather than in the wider landscape.

RPS





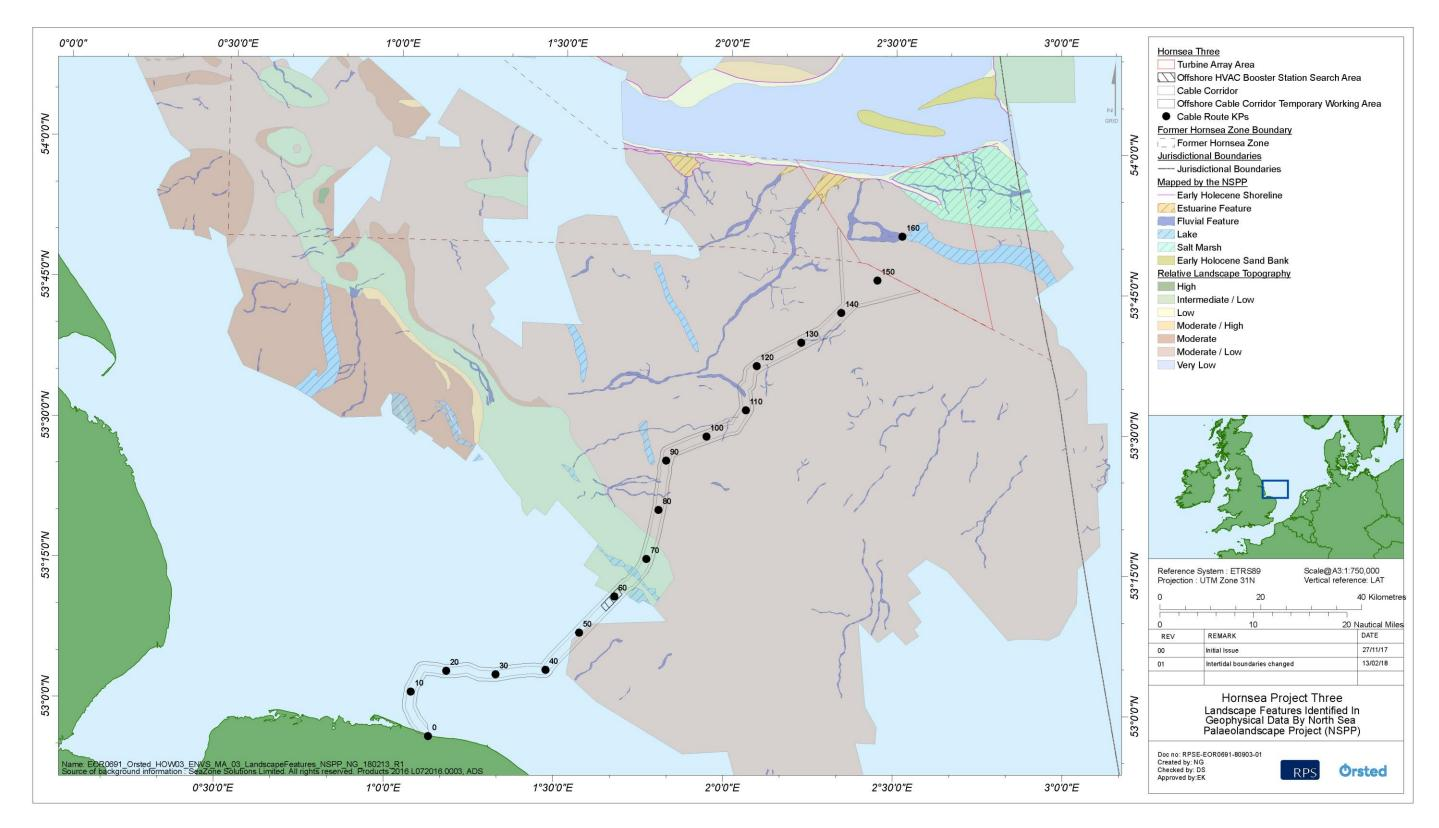


Figure 3.8: Landscape features identified in geophysical survey data from North Seas Palaeolandscapes Project (NSPP).







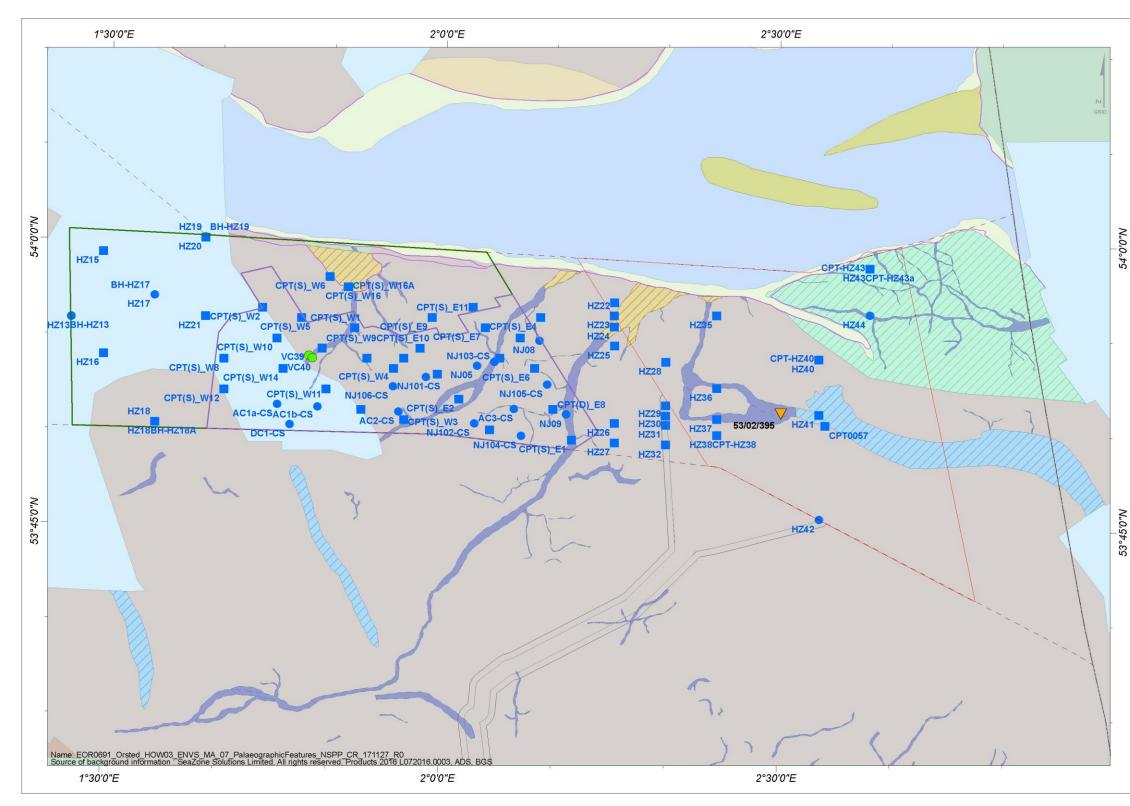


Figure 3.9: Landscape features identified in NSPP geophysical survey and geotechnical data.









- Two further boreholes have been undertaken by the British Geological Survey (BGS) within the Hornsea 3.2.4.17 Three array area. These are numbers HZ42 and HZ44. The logs which are available for these boreholes indicate that the sequence comprises clay and sand. This sand and clay sequence is further illustrated by the logs of the CPT interventions undertaken within the Hornsea Three array area. There is little evidence of organic matter in any of the logs. This may be a function of the locations of the boreholes and an indication that deeply stratified organic deposits are limited in extent outside the palaeochannels.
- 3.2.4.18 A further CPT sample (CPT057) was undertaken in connection with Hornsea Three (see Figure 3.3 and Figure 3.9) which broadly supports the results of the geophysical survey in this area.
- 3.2.4.19 A number of features have been identified in the Hornsea Three offshore cable corridor geophysical data. These include a deep channel crossing the Hornsea Three offshore cable corridor between KP106 and KP108 and a shallow channel between KP71 and KP73. A large irregular depression in the seabed between KP46 and KP47 and a channel running roughly northeast to southwest from approximately KP28 to KP21. This feature merges with a further channel feature located at approximately KP20 to KP21.
- 3.2.4.20 Two phases of geotechnical survey were undertaken in the Hornsea Project One array area (see Figure 2.1 and Figure 3.9), some 46 boreholes were drilled in the western half of the area in 2011 followed by a further 11 in 2012. The mapping of the upper, Late Pleistocene and Early Holocene Botney Cut deposits by the NSPP had already demonstrated the presence of extensive relict river valley systems of this period in the area draining northwards into the lake/marine estuary of the Outer Silver Pit. Their high potential for the preservation of Early Mesolithic archaeology has been clearly defined (Gaffney et al., 2007). This was further reinforced by purposive archaeological cores drilled as part of the Humber REC that recovered organic fills from these channels with Early Mesolithic radiocarbon dates (Tappin et al., 2011).
- 3.2.4.21 Detailed logging of cores collected during the 2012 survey undertaken in the Hornsea Project One array area, which is located within the regional marine archaeology study area, informed a deposit model of Quaternary sediments within the Hornsea Project One array area, located some 7 km west of the Hornsea Three array area at its nearest point (see Figure 2.1). The deposits encountered in the area were as follows:
 - Yarmouth Roads formation of fluvial, marine and shallow marine origin at depths of 21.4 m to 80 m+ below the seabed;
 - Swarte Bank formation, containing glacial, estuarine and marine sediments at depths of 15.8 m to • 54.3 m below the seabed:
 - Bolders Bank and Lower Botney Cut formation: glacial sediments, predominantly Late Devensian • till, from immediately below the seabed sediment to depths of up to 19.75 m below the seabed; and
 - Seabed Sediment. •

- 3.2.4.22 Upper Botney Cut and Holocene alluvium were not observed in the 2012 core samples undertaken in Hornsea Project One, although a number of these boreholes were drilled close to known Botney Cut channels. It was concluded that this may be because the glacial till material within them may have derived from the lower fills of the channels, dating to the late glacial period.
- 3.2.4.23 Holocene material was identified in the more extensive 2011 sampling, where a number of the boreholes (for example HW5, HW27 and HW38) coincided with the main western channel mapped by the NSPP and the 2011 geophysical survey. It seems possible, based on seismic profiles of these channels that the Early Holocene channels, which seem generally to have been 6 to 15 m deep and up to 180 m wide, are cut into much wider and deeper channels cut by glacial meltwater in the preceding late glacial period. Some of these earlier channels reach depths of 40 m or more, cutting right through the Bolders Bank glacial till to the underlying Swarte Bank and Yarmouth Roads formations.
- 3.2.4.24 The fill of these Early Holocene channels, as documented by the Hornsea Project One geotechnical surveys, is largely grey-brown or olive-brown silty sands, sometimes with traces of organic material towards their base. Sometimes boreholes drilled through the lesser tributaries and fringes of these drainage systems (such as HW29A, HW61, HW73 and HW77), while the Holocene deposits are much shallower, tend to reveal a greater component of organic material and therefore, offer potentially the greatest amount of palaeoenvironmental data. They are likely also to be the areas where former landsurfaces and therefore Early Mesolithic archaeological remains are likely to be better preserved.
- 3.2.4.25 Cores drilled for archaeological research purposes by the Humber REC in the main western Holocene palaeochannel in the Hornsea Project One array area (which is located within the regional marine archaeology study area), very close to borehole HW27, (see Figure 3.9) produced radiocarbon dates and OSL dates from the mid-eighth millennium BC from its upper fills (Tappin et al., 2011). This strongly indicates that this was the date of the marine inundation of this area. They also demonstrate that deposits of considerable archaeological significance lie at or very close to the surface of the seafloor within and around these Early Holocene palaeochannels.
- 3.2.4.26 In addition to the assessments above, the Humber REC also demonstrated that in situ organic deposits dating to the early Holocene survive in sediments, particularly in palaeochannels in the region (Tappin et al., 2011). Ongoing geoarchaeological investigations into one of the main palaeochannel networks draining northwards into the Outer Silver Pit (shown in Figure 3.2), which passes through the eastern edge of the Hornsea Two array area and is aligned west of the proposed Hornsea Three export cable route, is currently being undertaken as part of the Lost Frontiers project (Gaffney et al. 2017). These cores have revealed a series of peats and fine-grained alluvial deposits which are currently being radiocarbon dated and having palaeoenvironment analysis undertaken upon them, including sedaDNA analysis. Such deposits are highly significant as they preserve palaeoenvironmental information relating to the processes of environmental change during this period. In addition, the possibility exists that Mesolithic archaeological material will be preserved within the regional marine archaeology study area, in sediments associated with palaeolandscape features like these channels.







Maritime archaeology 3.3

- By the end of the Mesolithic (approximately 6,000 BP) the regional marine archaeology study area had 3.3.1.1 been inundated and was a fully marine environment. Any human activity in the regional marine archaeology study area post-dating the end of the Mesolithic can thus be expected to be of a maritime nature.
- 3.3.1.2 The maritime history of the UK is the product of a complex interplay of constantly evolving local coastal and marine activities, international links and patterns of shipping, and sea use since at least the Mesolithic.
- 3.3.1.3 Records of known wreck sites and losses in UK waters are biased towards the post-medieval and Modern periods. Although the existence and survival of Palaeolithic watercraft are highly speculative in the UK, Bronze and Iron Age, sea-going vessels are likely to have been lost during this time in the regional marine archaeology study area.
- 3.3.1.4 The precise location of most wrecks in UK waters is not known. The majority of known and recorded wreck sites lie relatively close to the coast, in the area that is crossed by the Hornsea Three offshore cable corridor. The proximity of many historical sailing routes to the coast and the natural hazards of the southern North Sea can be expected to have been a determining factor in many maritime casualties in the past (Wessex Archaeology, 2004). Specific knowledge of maritime sites in terms of their location etc. is low, particularly deeper in the past.
- 3.3.1.5 The maritime archaeological record of the regional marine archaeology study area has been considered in terms of the following broad temporal phases, which are further sub-divided in the discussion below and which are based on the likely relative importance and special interest of archaeological sites and materials (Wessex Archaeology, 2008a).

3.3.2 Early Prehistoric (Palaeolithic to Mesolithic)

- 3.3.2.1 There is currently no evidence in the UK for maritime archaeological remains pre-dating the start of the Holocene. Examples from elsewhere in the world, however, suggest that early modern humans did undertake maritime activities (Johnstone, 1980), perhaps the best known being the suggestion that the colonization of Australia approximately 40,000 BP involved island-hopping in or on primitive watercraft (Lourandos, 1997).
- 3.3.2.2 Activities related to the exploitation of the marine environment may have taken place since at least the Middle Palaeolithic. There is evidence in archaeological deposits from around the Mediterranean Basin (Italy, Gibraltar, Morocco and Libya) for the exploitation of marine resources by Neanderthals from at least as early as 50,000 to 30,000 BP (Stringer et al., 2008) In South Africa evidence suggests human coastal adaptation and marine resource exploitation from 160,000 BP (Marean et al., 2007).

- The Late Upper Palaeolithic re-population of the British Isles by modern humans (approximately 3.3.2.3 12,500 BP) perhaps saw simple watercraft, log boats or rafts, used for coastal journeys and fishing (McGrail, 1987; 2004, Dunkley 2016).
- 3.3.2.4 The relatively low population and the effects of repeated glaciations, marine transgressions and associated fluvial activity across much of the Palaeolithic mean that the potential for the survival of any archaeology associated with the maritime environment from this period is unlikely.
- 3.3.2.5 The first archaeological for the use of watercraft in the UK dates to the Mesolithic (approximately 10,500 to 6,000 BP). Much of the evidence is circumstantial. Log boats from the period have been found in Denmark, with paddles known from Star Carr in Yorkshire and from Denmark (Van de Noort, 2011). The Star Carr evidence implies that these boats may have been confined to sheltered waterways. A late Mesolithic/early Neolithic burial in a partially burnt dugout canoe was found in St. Albans, Hertfordshire in 1988 (Dunkley 2016). Finds in Germany and Denmark suggest that logboats were used for coastal journeys.
- 3.3.2.6 The location of the regional marine archaeology study area in relation to Holocene marine transgression suggests that Mesolithic maritime activity was likely here. The earliest likely maritime remains will date to the late Mesolithic, prior to the last marine transgression. Watercraft may have been used in the rivers and estuaries of the regional marine archaeology study area, for coastal journeys, fishing expeditions and possibly longer journeys in favourable weather. They are likely to have become increasingly important to the Mesolithic inhabitants of the regional marine archaeology study area, with rising sea levels and the area fragmenting into a series of shrinking islands. Archaeological finds suggest that there is potential for the survival of such craft in sealed contexts (McGrail, 1987).

3.3.3 Neolithic and Bronze Age (approximately 4,000 to 700 BC)

- 3.3.3.1 The transition from the Mesolithic to the Neolithic in the UK is marked by a shift from a hunter-gatherer mode of life to an increased reliance on plant and animal husbandry, characterised by more permanent human settlements.
- 3.3.3.2 By the Neolithic the UK was again a series of islands separate from Europe. Direct archaeological evidence for the human exploitation of marine resources and maritime activity in the UK during the Neolithic is limited to a number of logboat finds (Johnstone, 1980; Wilkinson and Murphy, 1995; Bradley et al., 1997). Evidence from shell middens at Neolithic sites containing the bones of deep water fish indicates the capability of journeying onto the open sea (Ellmers, 1996).
- 3.3.3.3 Indirect archaeological evidence also indicates the advent of Neolithic maritime trade. The discovery in the UK of stone axes made in Ireland implies sea transport (Breen and Forsythe, 2004). McGrail (2004) suggests Neolithic technology may have supported complex logboats: for use at sea and, possibly, simple plank boats for use in inland waters. No archaeological evidence for such craft has yet been found.







- 3.3.3.4 The Bronze Age (approximately 2,400 to 700 BC) was a period of technological innovation and of expansion of trade and exchange networks, facilitated by the introduction of new forms of boats both for ocean and coastal/riverine trade. Clear advances occurred in maritime technology during this period and an increasingly substantial maritime archaeological record allows a less speculative understanding of maritime culture than for earlier periods.
- 3.3.3.5 There is evidence that during the Bronze Age complex composite boats were in use and being developed. Hide boats are argued to have been a common vessel, and sewn plank boats were a new development (Van de Noort, 2011). The latter have been described as the most advanced form of early water transport and would have been readily adaptable for use in riverine, estuarine and possibly even sea-going environments (Lillie, 2005; McGrail, 1990). There have been several examples of these flatbottomed sewn plank boats found, ranging from the Brigg 'raft' (dated to 825 to 760 BC) (Chapman and Chapman, 2005; McGrail, 1981) and North Ferriby boats (built between approximately 2,000 to 1,700 BC) from the Humber (Cunliffe, 2001; Van de Noort, 2003), to boat fragments found at Caldicot and Goldcliff in Gwent (McGrail and Parry, 1991) and Kilnsea (Van de Noort et al., 1999) and the substantial remains of a boat from Dover in Kent (Clark, 2002).
- 3.3.3.6 It is clear from the examples above that the east coast of England has produced some of the earliest examples of Bronze Age ships and shipping in northwest Europe. There is a good deal of debate as to whether these boats were constructed for local voyages, for example within and across the Humber, (McGrail, 1987) or whether they were used for longer cross-channel voyages and therefore for international trade (Van de Noort, 2003).
- 3.3.3.7 Archaeological evidence from the Bronze Age suggests an established maritime trade and the transport of cargoes of prestige goods. For example, Scandinavian amber was being transported across the North Sea to the UK, and Whitby jet was being carried by boats to the south coast and the Continent (Needham, 2009). Other maritime finds from around the UK, such as the collection of continental Middle Bronze Age objects, found in Langdon Bay, Dover (Fenwick and Gale, 1998), and material found at Hengistbury Head in Dorset (Cunliffe, 1990) also suggest that sea-borne transport, trade and exchange were well-established by the Bronze Age.
- 3.3.3.8 The proximity of the regional marine archaeology study area to possible shipping routes across the North Sea and up and down the east coast suggests that, that during the Bronze Age vessels were passing through the regional marine archaeology study area. There is thus the potential for remains of such vessels to be present in the regional marine archaeology study area.

3.3.4 Iron Age and Roman (700 BC to 500 AD)

- 3.3.4.1 Extensive maritime activities in the North Sea during the Iron Age (approximately 700 BP to 43 AD) and during the Roman occupation of Britain (43 to 410 AD) are well documented, and there is good evidence of regular trade from the Continent, including Roman trade between Britain and the Rhine provinces (Milne, 1990).
- 3.3.4.2 Iron Age trading ports investigated at Mount Batten in Plymouth and at Hengistbury Head in Dorset (Cunliffe, 1990) have produced numerous artefacts of European origin, providing evidence of extensive pre-Roman cross-Channel contact. Later, Roman accounts of the Veneti people based in Brittany also indicate that the Iron Age people of the UK were using sea-going sailing ships.
- 3.3.4.3 Despite the (presumed) vast ship-borne movement of people and merchandise to and from the British Isles during the Roman period, the only Roman vessels discovered in England are three abandoned hulks from London (Dunkley 2016: 5).
- 3.3.4.4 A distinct tradition of substantial, sea-going vessel (known as the 'Romano-Celtic' type) was developed in north-western Europe during the later Iron Age (Marsden, 1994). Examples include the Blackfriars boat from London (Marsden, 1994; Dunkley 2016) and the Barlands Farm boat, from the Severn estuary in southeast Wales (Nayling and McGrail, 2004). Further vessels of this period have been found at New Guy's House, London (Marsden, 1994), St. Peter Port, Guernsey (Rule and Monaghan, 1993) and on the Continent.
- 3.3.4.5 Boats and ships originating in the Mediterranean and other parts of the empire were used in the Roman period in UK waters. 'Roman' vessels may also have been built in England, such as the County Hall Ship (Marsden, 1994), thought to have been built in southeast England by a shipwright experienced in Mediterranean techniques.
- 3.3.4.6 In the vicinity of the regional marine archaeology study area, evidence of trade across the southern North Sea during the Roman period is supported by finds of Roman pottery (mortaria) in aggregate licence Area 107 to the east of Lincs Offshore Wind Farm, off the coast of Lincolnshire and Roman Samian ware pottery recovered from the Kwinte Bank in Belgium waters (Wessex Archaeology, 2009; 2010a) as well as a 1st and 2nd century AD Spanish 'Dressel 20' amphora from the Dogger Bank (Wessex Archaeology, 2004). It is noted that, as well as the material evidence of the ships and their cargos, organic residues from pottery vessels contained within them have the potential to provide information on the commodities that were being moved and potentially their origins (Historic England 2017).
- 3.3.4.7 There is strong documentary and archaeological evidence that Roman ports were developed along the eastern England to facilitate trade and protect the exposed eastern side of Roman-occupied Britain. The military establishment made extensive use of the region's coastal waters for transporting people and goods to and from garrisons as far north as the Firth of Forth (Larn and Larn, 1998; Rippon, 2008).





- 3.3.4.8 The scale of shipping during this period is poorly represented by the shipping remains in the archaeological record but discoveries of artefact concentrations on the seabed, such as the pottery from Pan Sand in the Thames and a number of other locations around the UK, point to the survival of lost cargoes and shipwrecks from the Roman period (Breen and Forsythe, 2004; Delgado, 1997).
- 3.3.4.9 Together with the evidence for substantial commercial trade this suggests that Iron Age and Roman maritime traffic passed through the regional marine archaeology study area. It is also likely that many more vessels of this period were lost than the available archaeological evidence suggests, increasing the potential that remains from this period are present in the regional marine archaeology study area.

3.3.5 Medieval (500 to 1508 AD)

- 3.3.5.1 Post-Roman Britain was characterised by a political, economic and cultural decline, with urban centres abandoned as populations moved to rural locations. The decline of the Roman navy (Classis Britannica) in the 5th century left the sea around Britain open for others to use. Maritime activity in the southern North Sea and in the vicinity of the regional marine archaeology study area increased during the early medieval period. This was due, in part, to Saxon and Viking raiding, the intensification of regional trade and migration that followed, and the growth of a number of major ports on the east coast of the UK (Hutchinson, 1997; Friel, 2003).
- 3.3.5.2 Viking maritime skills allowed significant cross-sea movement and their large clinker-built boats were a vital element in Scandinavian expansion and colonisation, with the establishment of new trade routes across much of Europe and as far afield as Greenland and America (Greenhill, 1976). The Viking presence and influence along the eastern seaboard of England would have demanded the control of rivers and estuaries, such as the Humber, which secured access to trade routes and passage across the North Sea as well as to the north and east coasts of Norfolk, where place-name evidence indicates Viking influence (Williamson 1993). Remains of seagoing vessels of this period are a possibility, as are remains of inshore vessels.
- 3.3.5.3 The level of shipping passing through the regional marine archaeology study area during this period is high enough to suggest that there is significant potential for archaeological remains to exist within the regional marine archaeology study area.
- 3.3.5.4 The medieval period in the UK saw the increase in overseas trade and the expansion of towns and villages into larger trading centres. With this came the development of new shipbuilding techniques and technologies; the emphasis changing from the multi-tasking vessels of the past towards more specialised cargo vessels designed around the requirements of the owner and cargo type.

- 3.3.5.5 The Norman conquest in 1066 established new international trade links, with an increasing trade in European wine, for example (Woodman, 1997). This trade continued throughout the medieval period, with Hull, located on the north bank of the River Humber, some 170 km west of the Hornsea Three array area, ranked second or third in England as an entrepot for this commodity, which was generally the return cargo in a two-way trade for cloth and food (Kermode, 1998). Cloth exports from Hull also grew rapidly during the mid to late 14th century as textile manufacturers in Yorkshire expanded their production to meet increasing demand (Kermode, 1998).
- 3.3.5.6 The Hanseatic League, established in Lubeck in 1169 protected traders against pirates and extortionate tariffs often levied on trade. This multinational economic alliance encouraged trade between northwestern European nations, utilising seaborne links between the North Sea and the Baltic. At its height the League represented some 84 cities, including east coast ports, such as Newcastle, Hull, King's Lynn, Norwich and Great Yarmouth, all developing rapidly to facilitate the growing trade in coal, timber and wine (Hutchinson, 1997; Woodman, 1997).
- 3.3.5.7 There were a number of smaller ports located on the Norfolk Coast during the medieval period and later, including Wells-next-the-Sea, Weybourne, Brancaster Staithe, Burnham Overy Staithe, Ringstead, Heacham, Eccles and Caister-on-Sea. The Glaven ports (Blakeney, Cley-next-the-Sea and Wiverton) were perhaps the most important of these. In 1301 Blakeney sent ships to help Edward I's war efforts. Blakeney also had customs officials between the 14th and 16th centuries, the only Norfolk harbour beyond King's Lynn and Great Yarmouth to do so (Robertson et al., 2005: 11).
- 3.3.5.8 The level of medieval maritime activity along the east coast of England suggests that the potential presence of medieval period shipwrecks in the regional marine archaeology study area is high, particularly where anaerobic sediments which aid shipwreck preservation, characterise the seabed.

3.3.6 Post-medieval (1509 to 1815 AD)

- 3.3.6.1 The growth of commercial maritime trade beginning during the late medieval period continued and expanded in the post-medieval period, with particularly strong links with the Netherlands and a strong trade in corn, fish and cloth. From an early date, coal was one of the most important cargoes to pass through the regional marine archaeology study area, mostly en-route from Newcastle to London and the southeast, and the coal trade was perhaps the single largest contributor to the massive post-medieval expansion in British shipping (Tappin et al., 2011). Alongside overseas ventures which were expanding rapidly, inland and local coasting trade continued to be important in the region in the post-medieval period.
- 3.3.6.2 Fishing was also an important component of post-medieval maritime activity in the regional marine archaeology study area. The discovery of fish stocks in the Great Silver Pit, just north of the Hornsea Three array area, helped develop this local industry into one of national importance. (Jackson, 1983; http://www.hulltrawler.net/).



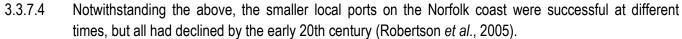




- The expansion in maritime trade also resulted in the redevelopment of other small harbours and ports 3.3.6.3 and the construction of new ones, many of which became increasingly prosperous: a state of affairs driven by a thriving coastal and foreign trade which ranged from the Baltic Sea to the Iberian Peninsula (Williams, 1988).
- 3.3.6.4 Of the ports in the vicinity of the regional marine archaeology study area, Hull was one of the oldest, and by the end of the post-medieval period was becoming 'a place of the first mercantile importance', rising to become the third port in the UK for foreign trade (North Sea Pilot, 1858; guoted in Tappin et al., 2011). There was a roughly 18-fold increase in shipping tonnage entering the port between 1716 and 1793 and, by the end of the post-medieval period; the port had a volume of traffic around 40 times greater than the preceding century (Kirby and Hinkkanen, 2000).
- 3.3.6.5 The North Sea witnessed an increasing level of naval activity, particularly after the Tudor period and the establishment of forces such as the Royal Navy in the 16th century. The Anglo-Dutch Wars span a period between 1652 and 1784, during which a number of naval engagements took place in the vicinity of the regional marine archaeology study area, including the Battle of Dogger Bank in 1781 (Rodger, 2006).
- 3.3.6.6 During the post-medieval period, the number of vessels crossing the North Sea increased hugely, particularly after the Tudor period, and the regional marine archaeology study area was thus an area of concentrated commercial and military maritime activity. Concomitant with such an increase in shipping numbers is an increase in maritime casualties, and hence a greatly increased potential for post-medieval maritime archaeological sites and material in the regional marine archaeology study area.
- 3.3.6.7 A significant proportion of the recorded maritime casualties of this period date to the late 18th and early 19th centuries. Material from the earlier Tudor and Stuart periods is rare and discoveries of such sites are of potentially great significance.

3.3.7 Modern (post 1815)

- During the 19th century, the UK reached the height of its global power, with the largest empire in the 3.3.7.1 world. To service the needs of the empire a vast merchant and military shipping fleet was required.
- 3.3.7.2 At the start of the modern period, coastal and international maritime trade were dominated by wooden sailing vessels, while the zenith of sailing naval vessels was reached in the 'wooden walls' of the Nelsonian and other navies (Lavery, 1991).
- 3.3.7.3 Rapid industrialisation in the 18th and 19th centuries revolutionised shipbuilding, introducing technological innovation that precipitated fundamental changes in maritime technology. By the end of the 19th century the advent of the steam engine, the introduction of iron hulls and the development of the screw propeller had wrought major transformations on ships and shipping (Lambert, 2001). Together these technological changes encouraged the construction of larger vessels which were self-propelled and thus unconstrained in their movement.



- 3.3.7.5 Although steam and steel came to dominate shipping during the 19th century, there remained a strong local core of maritime activity around much of the coast of the UK which retained the more traditional, often wooden vessel types. For example, at the turn of the 20th century, much of the fishing in the North Sea was still conducted by fleets of sailing smacks.
- 3.3.7.6 A number of fishing vessel casualties are listed in the SeaZone and NRHE records, within the regional marine archaeology study area. These vessels highlight the importance of the regional marine archaeology study area as a fishing ground and are representative of the craft that fished the southern North Sea during the period from the late 19th century to the 1950s (Parham, 2010; Van de Noort, 2011).
- 3.3.7.7 The two World Wars also left traces in the regional marine archaeology study area. The Hornsea Three offshore cable corridor was crossed by designated civilian shipping routes close to the coast. Relatively early during the First World War it became clear that minesweeping operations could not cover the whole of the southern North Sea and so civilian shipping could not be adequately protected. On this basis, minesweeping was focussed on specific routes along the East Coast. These routes were called the War Channels and were again used from the start of the Second World War. The channels were marked with buoys and protected by defensive minefields. The concentration of shipping in the channels made them a target for enemy action (Firth, 2014). The east coast was protected by extensive minefields, including a number of inshore minefields from the Thames to the Humber. Further offshore large areas of the southern North Sea were mined. The Hornsea Three offshore cable corridor passes through these minefields.
- 3.3.7.8 It is noteworthy that two of the three named and dated SeaZone wrecks in the Hornsea Three offshore cable corridor are dated to the Second World War and located at the shoreward end. close to or within the War Channels (Firth, 2014). It is important to be aware that military wrecks, even if not currently legally protected, are eligible for designation under the terms of the Protection of Military Remains Act 1986 and, once designated, the Protection of Military Remains Act 1986 would apply.
- 3.3.7.9 During the modern period, there was thus a wider range than ever before of vessel types using the sea in Hornsea Three, from capital ships to coastal barges, trawlers, steamships and pleasure boats.
- 3.3.7.10 Shipping traffic across the southern North Sea increased exponentially during the modern period making the region one of the busiest shipping areas in the world (Parham, 2010). Much of the traffic was associated with local and international trade, but a good deal was linked to the commercial fishing industry and more recently, the result of oil and gas exploration.







- The increase in maritime traffic around the UK resulted in a concomitant increase in shipping accidents 3.3.7.11 and casualties. Our knowledge of the historical shipping casualties within the regional marine archaeology study area during this period is enhanced by the development of centralised recording of ship losses during the late post-medieval period. The Lloyds List, in particular, is a comprehensive record of maritime casualties guite unlike anything from earlier periods, and is a valuable indication of the number of wrecks from the modern period that are likely for any area of the UK's seabed.
- 3.3.7.12 The increasing incorporation of metal structural elements into vessel designs during this period means that wrecks for the 19th and early 20th centuries are also often more visible on the seabed than their wooden predecessors. They are visible to bathymetric and geophysical survey, and also generate strong magnetic anomalies, and this greater visibility is reflected in the increased number of known wrecks (i.e. those that have been located on the seabed) for the period under discussion, in contrast to the periods discussed previously.
- 3.3.7.13 On the basis of the information presented above, there is a high potential for modern maritime archaeological sites and material on the seabed of the regional marine archaeology study area, some of which are casualties of the two World Wars.

Aviation archaeology 3.4

- 3.4.1.1 Thousands of military and civilian aircraft casualties have occurred in UK waters since the advent of powered flight in the early 20th Century. The bulk of these are casualties of the Second World War, mostly concentrated off the south and southeast coasts of England. There is also evidence for substantial numbers of aircraft casualties for most of the east coast (Wessex Archaeology, 2008).
- 3.4.1.2 The aviation archaeology record is potentially very large, but the ephemeral nature of aircraft wrecks ensures that many sites remain unrecorded. Records of aircraft losses at sea are seldom tied to an accurate position, further complicating an assessment of the likelihood of aircraft wreckage on the seabed.
- 3.4.1.3 Crashed aircraft are notoriously difficult to identify in seabed surveys, but a number of archaeological reports (see Wessex Archaeology, 1997; 2003; 2006; 2008b) indicate that the identification of aircraft wrecks has become increasingly common in recent years, with a number located in the course of surveys in support of seabed development. Second World War airframes survive on the seabed and these sites are widespread, and can be identified in geophysical data.
- 3.4.1.4 National policy guidance, such as English Heritage's Military Aircraft Crash Sites (English Heritage, 2002) recognises the importance of 20th century wartime heritage and makes the case for recognising the importance of aircraft remains, with particular regard to the impact of planned development on any such remains (English Heritage, 2002).

3.4.2 First World War

- 3.4.2.1 Norfolk has a long association with military aviation, as does Lincolnshire, located to its north and west. By 1918 there were some 30 military airfields in Norfolk (http://www.heritage.norfolk.gov.uk/recorddetails?TNF405-Military-Airfields-in-Norfolk-(Article)) and some 37 military airfields in Lincolnshire (http://raf-lincolnshire.info/history.htm).
- 3.4.2.2 During the First World War these airfields served both Royal Naval Air Service (RNAS) and Royal Flying Corps (RFC) squadrons. These squadrons carried out fleet reconnaissance, patrolled the coast and provided defence against air-raids. In Norfolk RNAS stations were located on the east coast at Great Yarmouth, Hickling Broad and Lowestoft, with an airship station inland at Pulham and would have been used for operations over the sea (Firth 2014). From Lincolnshire at least, they also attacked enemy coastal territory (http://raf-lincolnshire.info/history.htm), indicating that aircraft were crossing the southern North Seal. However, only a small number of British and German aircraft and airships are recorded as being lost around the UK during the First World War (Wessex Archaeology, 2008b). Although it is possible that some of these losses occurred in the southern North Sea, no evidence for First World War aircraft casualties in the regional marine archaeology study area has been identified. The lightweight construction of these early airframes also means they are unlikely to survive unless buried in seabed sediments.

3.4.3 Second World War

- 3.4.3.1 According to Bédoyère (2001), during the Second World War an average of five aircraft were lost over the UK every day, many of these losses occurring over the sea. The location of Hornsea Three and the known patterns of Second World War aircraft activity suggest that there were numerous aircraft losses in the area. The significant levels of aircraft traffic over the southern North Sea from 1940 onwards fall into two broad categories. The first, offensive German operations is associated with bombing raids targeting Hull, the English Midlands and the north of England, and the associated, defensive British fighter response. The second, RAF, Allied and later American bombing operations against Germany took place from bases in the east of England, routed over the southern North Sea to the Dutch coast (Lyall, 1971).
- 3.4.3.2 Following the collapse of the League of Nations' Disarmament Conference in 1934, the Royal Air Force (RAF) underwent a period of rapid expansion and re-armament to ensure, in the words of the Prime Minister Stanley Baldwin, that "in air strength and air power this country shall no longer be in a position within inferior to any country (http://www.raf.mod.uk/bombercommand/bc_devel2.html).



striking distance of our shores"





- The first expansion phase saw the construction of Feltwell and the development of the First World War 3.4.3.3 satellite base at Marham. Successive phases saw the development of Bircham Newton and the building of permanent stations at Coltishall, Horsham St Faith, Swanton Morley, Watton and West Raynham. At the end of the Second World War. Norfolk had some 37 major military airfields and numerous (http://www.heritage.norfolk.gov.uk/record-details?TNF405-Military-Airfields-in-Norfolksubsidiaries (Article)). In addition, Lincolnshire's strategic location on the east coast and its topography lent itself to the development of aviation infrastructure, much of the RAF expansion went into the development of an offensive bomber capacity, and many of the new Lincolnshire airfields were designed for bomber operations. By the end of the Second World War there were 49 military airfields in Lincolnshire, more than any other county in England (http://raf-lincolnshire.info/history.htm).
- 3.4.3.4 In the vicinity of the regional marine archaeology study area, Lincolnshire's long coast and sweeping, flat landscape was a significant focus for aircraft activity. The area was an exit and entry point for Allied offensive bombing operations over continental Europe and the southern North Sea, with the RAF mainly flying at night and the USAF undertaking daylight raids over Germany. At the same time the Humber served as a navigational marker for German bombers which followed the river inland to bomb Hull, and the major industrial and manufacturing cities of the Midlands further inland. Next to London, Hull was the most bombed city in the UK during the Second World War (http://en.wikipedia.org/wiki/Hull_Blitz).
- 3.4.3.5 There were 118 RAF aircraft losses off the coast of Lincolnshire and 217 losses off the coast of Norfolk during the Second World War. RAF Second World War Air/Sea Rescue operation distribution maps record a large number of operations in and around the regional marine archaeology study area (Wessex Archaeology, 2008b). Whilst the mapped locations of these operations are not wholly reliable, they provide a useful general guide to these operations in the area and support the other evidence for a potentially substantial number of aircraft wrecks in the regional marine archaeology study area.
- 3.4.3.6 Losses on both sides were the result of damaged bombers crashing into the sea, aircraft of both sides shot down in aerial combat, and accidents. Many of these losses would have occurred well offshore, and may represent aircraft listed as 'missing' in the records. A selection of aircraft losses on the German side are recorded in Table 3.2 below in order to provide some indication of numbers of losses and types of aircraft involved (Storey, 2010). Presumably very many more German aircraft went missing over the North Sea. The numbers of allied aircraft are significantly greater and are noted in paragraph 3.4.3.6 above.
- 3.4.3.7 Since the Second World War there have been few aviation losses in the vicinity of Hornsea Three. Postwar aircraft remains are, therefore, unlikely to be discovered.

Date	Aircraft type/identification	
6 December 1939	Heinkel (He115 float plane (2081)	Aircraft from laying missic crashed onto at Sheringha
30 July 1940	Junkers Ju88 2(F) /122	Ditched into
24 February 1941	Dornier Do 217E – 4 from Stab111/KG2	Crashed into
3 May 1941	Junkers Ju88A-5 (8180) of 1/KG30	Ditched offsh contemporar guard.
26 May 1941	Junkers Ju88A-4 (0738) of 1/KG 506	Crashed into
15 September 1941	Junkers Ju88A-5 (5247) from 2/KG 606	Crashed into
15 May 1942	Dornier Do 217E – 4 from 4/KG40	Crashed into
19 October 1942	Junkers Ju88D-1 (1342) from 3/(F)/33	Crashed into

Table 3.2: Selected German aircraft losses of Norfolk during the Second World War.

Designated, known and recorded wrecks 3.5

3.5.1 **Designated heritage**

Protection of Wrecks Act 1973

3.5.1.1 There are no designated wrecks within the regional marine archaeology study area or the Hornsea Three marine archaeology study area. The nearest such designated asset is the Dunwich Bank Wreck, probably a 16th or 17th century armed merchant vessel (list entry number 1000073), located approximately 0.5 km off the coast of Suffolk, some 5 km south of Dunwich and some 83 km south of the nearest point of the Hornsea Three marine archaeology study area.

Protection of Military Remains Act 1986

3.5.1.2 Within the regional maritime archaeology study area, the wreck of HMS Umpire, a British submarine sunk northwest of Cromer in 1941 is a designated vessel (a protected place) under the provisions of the Act. The wreck of HMS Umpire is located some 9.2 km from the Hornsea Three offshore cable corridor. There are no sites in the Hornsea Three marine archaeology study area currently designated under the Protection of Military Remains Act 1986.



Annex 9.1 – Marine Archaeology Technical Report **Environmental Statement** May 2018

Notes

n 3/Kustenfliergruppe (Maritime group) 506) on a mine ion flying across the wash to Sheringham. The Heinkel to the West beach a short distance from the lifeboat house

the sea 30 miles off Happisburgh.

to sea off Cromer.

shore at Sparrow Gap Weybourne. Aircraft captured. A ary photograph shows the half submerged aircraft under

to sea off Norfolk coast.

to sea off Happisburgh.

to sea off Happisburgh.

to the sea 20 miles north of Cromer.





3.5.2 Known and recorded wrecks

3.5.2.1 Data for known ship and aircraft wrecks and recorded shipping losses within the regional marine archaeology study area were obtained as appropriate from SeaZone and the NRHE. The SeaZone and NRHE datasets provide a general picture of maritime casualties in the regional marine archaeology study area in the last 150 to 200 years, but should also not be viewed as representing the totality of even the more recent potential maritime archaeological remains in the area.

SeaZone/UKHO

Overview

- 3.5.2.2 Wrecks and obstructions (some of which may represent wrecks or wreck material) listed by SeaZone are generally charted, although a small number lack accurate positional information. Although most of these wrecks and obstructions have at one time or another been located on the seabed, many were first identified before the advent of modern surveying techniques and may have been located using a positional system such as the Decca System, which was considerably less accurate than modern satellite navigation systems, such as the United States' Global Positioning System (GPS).
- 3.5.2.3 Previously charted wrecks or obstructions not located during subsequent surveys may have had their status amended by the UKHO to "dead". This may be the result of mistaken identification when first identified, inaccurate coordinates, the degradation/destruction of the wreck, or its burial by sediment. This cannot be taken to imply that the wreckage is no longer on the seabed.
- 3.5.2.4 All SeaZone records in the regional marine archaeology study area are thus discussed below, regardless of their current status. UKHO data, derived from SeaZone, within the Hornsea Three marine archaeology study area are shown at Appendix A.

Wrecks and obstructions with the regional marine archaeology study area

- 3.5.2.5 SeaZone data indicates that the UKHO holds data for a total of 169 live wrecks and 79 dead wrecks within the regional marine archaeology study area. Of these, a total of 26 SeaZone records lie within the Hornsea Three marine archaeology study area. Of these 12 (two live and two dead wrecks and one live and seven dead obstructions) lie within the Hornsea Three array area, six (five live wrecks and one dead obstruction) lie within the Hornsea Three offshore cable corridor, two (one live and one dead wrecks) within the temporary working area to the west of the Hornsea Three offshore cable corridor and six (two live and three dead wrecks and one live obstruction) lie within the temporary working area to the east of the Hornsea Three offshore cable corridor.
- 3.5.2.6 SeaZone wreck records are shown on Figure 3.10. The SeaZone records contain no references to aircraft crash sites within the Hornsea Three marine archaeology study area.

National Record of the Historic Environment (NRHE)

Overview

- 3.5.2.7 The marine component of the NRHE originally comprised just the UKHO Wreck Index, but this database has since been enhanced by the addition of substantial numbers of historical records of shipping and aircraft casualties, drawn from a range of principally documentary and archival sources. Positions given are often not precise.
- 3.5.2.8 In certain instances the NRHE has created Named Locations (NL) which are aggregations at a single, arbitrary position of one or more maritime records for which no other grid reference or position is available. These positions reflect general loss locations, usually drawn from descriptions in the documentary records, or the indicative positions of seabed finds and do not (except by chance) relate to the position of the physical remains of the sites on the seabed which they list.
- 3.5.2.9 The records from the NRHE include both recorded positions and NLs, mostly within 12 nm of the coast. There are therefore no NRHE records for either the Hornsea Three array area or the offshore terminus of the Hornsea Three offshore cable corridor. The lack of records in the Hornsea Three array area and the clustering of the Hornsea Three offshore cable corridor records close to the coast are a factor of the origins of the NRHE data described above. NRHE records are shown on Figure 3.10.

Recorded positions

- 3.5.2.10 The NRHE lists 126 recorded positions within the regional marine archaeology study area. All recorded positions lie within 45 km from the shoreline. Of these, 100 are or may be wrecks, 71 of which are named vessels. There are four records of aircraft remains.
- 3.5.2.11 The NRHE lists 19 recorded positions within the Hornsea Three marine archaeology study area, 11 of which lie within the Hornsea Three offshore cable corroder and four within each of the temporary working areas to the west and east of the Hornsea Three offshore cable corridor. Of these, five are or may be wrecks, all of which are named vessels. There are no records of aircraft remains. All recorded positions lie within 35 km from the shoreline.







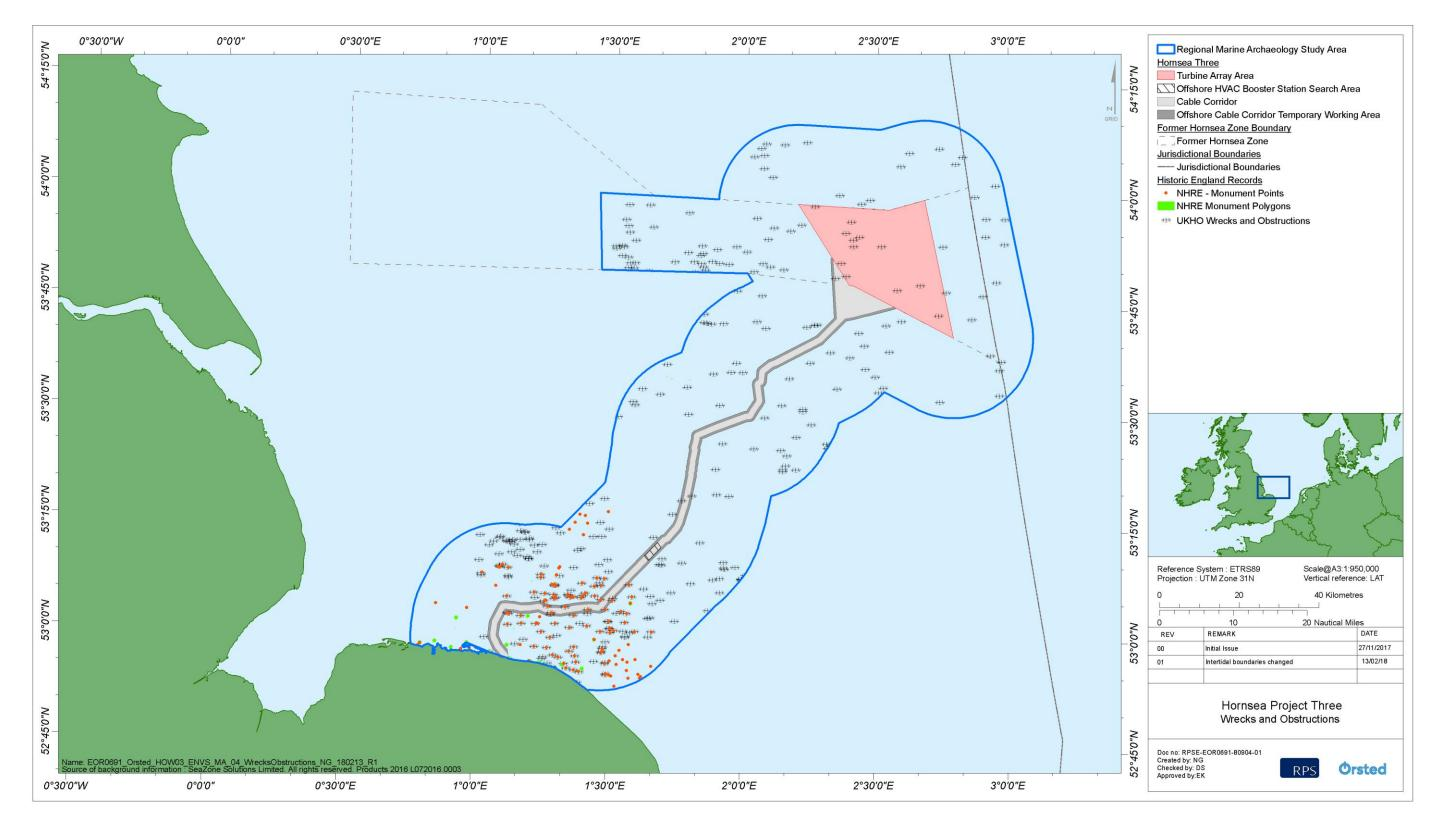


Figure 3.10: The positions of SeaZone and NRHE records within and adjacent to Hornsea Three.







Named Locations (NL)

- 3.5.2.12 The centre points of 24 NRHE NL polygons fall within the regional marine archaeology study area. Together these NLs contain records of 449 maritime casualties, of which some 46 are aircraft. The centre point of one NRHE Named Location polygon falls within the Hornsea Three offshore cable corridor. This NL contains a record of a single maritime casualty. The remains of none, some, or all of these ships and aircraft may be present within the limits of their respective NL polygons. It should be noted that material associated with records listed in some of the NL polygons which lie outside, but near the boundary of the Hornsea Three marine archaeology study area could also be encountered within it.
- As is to be expected, the bulk of the records in the NLs are of 19th and 20th century date. An interesting 3.5.2.13 aspect of the NLs is the number of aircraft losses they record. Within the regional marine archaeology study area, a total of 39 aircraft are recorded. Of these, 28 are British, all from the Second World War, 10 are German, nine from the Second World War and one a First World War Zeppelin, while one is of unknown origin. Within the regional marine archaeology study area a total of nine records are of Queen Bees, a low-cost radio-controlled target aircraft used for realistic anti-aircraft gunnery training during and after the Second World War. These aircraft are likely to have been flown from RAF Weybourne, the location of which is some 700 m south of the Hornsea Three landfall area (http://www.rafweb.org/Stations/Stations-W.htm#Weybourne). A further loss, of a Tiger Moth aircraft, is also recorded from within the regional marine archaeology study area. The recorded aircraft losses all date from the early part of the Second World War, before 1943.

Hornsea Three geophysical survey 3.6

- 3.6.1.1 A total of 254 contacts of both confirmed (where a contact is clearly of anthropogenic origin and is significant) and unconfirmed (where a contact may be of anthropogenic origin and requires further investigation to confirm) archaeological potential have been recognised within the Hornsea Three marine archaeology study area. Of these 123 were identified within the Hornsea Three array area. A further 131 contacts were identified within the Hornsea Three offshore cable corridor. No geophysical survey was undertaken within the temporary working area, nor within the reroute areas.
- 3.6.1.2 In all, three contacts were rated as being of confirmed high archaeological potential within the Hornsea Three marine archaeology study area, 28 of unconfirmed medium archaeological potential and 228 sites of low archaeological potential (see Table 2.1 for a description of the criteria for archaeological potential). The positions of these archaeological contacts are shown in Figure 3.11 below (and listed in Appendix B: gazetteer of potential archaeological anomalies, Appendix C: wreck sheets: high potential archaeological anomalies and Appendix D: information sheets: medium potential archaeological anomalies). These are summarised in Table 3.3 below.

Table 3.3: Distribution of anomalies by archaeological potential.

Archaeological potential	Survey area	Number of contacts	Anomalies per potential rating		
	Hornsea Three array area	1	2		
High	Hornsea Three offshore cable corridor	2	3		
Madium	Hornsea Three array area	10	07		
Medium	Hornsea Three offshore cable corridor	17	27		
1	Hornsea Three array area	112	004		
Low	Hornsea Three offshore cable corridor	224			
Total			254		

- 3.6.1.3 In addition, a total of 123 magnetic anomalies with an intensity >100 nT with no strong correlating seabed contact were identified across the Hornsea Three marine archaeology study area. Of these, 31 lie within or immediately adjacent to the Hornsea Three array area and 92 lie within the Hornsea Three offshore cable corridor. There are 12 magnetic anomalies of greater than 500 nT which have been provisionally identified as areas of archaeological potential. Of these, four are located within the Hornsea Three array area and eight within the Hornsea Three offshore cable corridor. The positions of these magnetic anomalies are shown in Figure 3.11 and listed in Appendix E.
- 3.6.1.4 potential in more detail, considers any potential correlations with the SeaZone and NRHE records and, where applicable, the results of the Humber REC are also included in the discussion. It is important to note that the wrecks of high archaeological potential may not correlate to the most important wrecks on the seabed. They may represent the most clearly identifiable and best-preserved wrecks, generally dating to the past two centuries, the age of steel-hulled shipping. It is likely that archaeologically the most significant, and older wrecks are to be found within the group of medium archaeological potential, given that they tend to have relatively little visibility in terms of sonar and often contain relatively little ferrous material.



Annex 9.1 – Marine Archaeology Technical Report **Environmental Statement** May 2018

This section discusses the confirmed geophysical contacts of high, medium and low archaeological





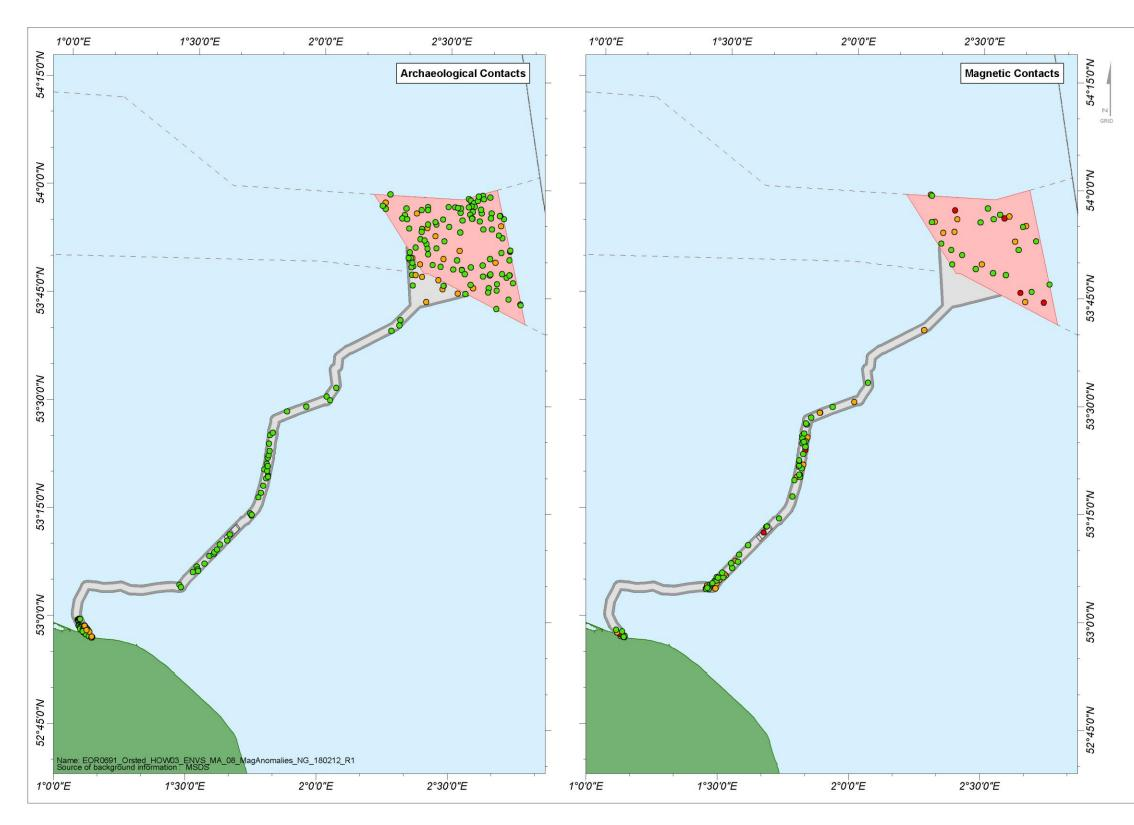


Figure 3.11: The positions of archaeological contacts and magnetic anomalies within Hornsea Three.









Hornsea Three array area 3.6.2

3.6.2.1 The database of archaeological anomalies within the Hornsea Three array area produced by EGS Ltd (EGS, 2016) and Clinton Marine Surveys (CMS 2016) has been reviewed by MSDS Marine and incorporated into a single overarching gazetteer (see Appendix B).

High potential anomalies

3.6.2.2 There is one anomaly of anthropogenic origin and with a high potential of being of archaeological significance within the Hornsea Three array area (see Appendix C for further details).

Anomaly HOW03 ARCH 0122

- 3.6.2.3 HOW03_ARCH_0122 has been identified as being of potential high archaeological significance. The contact was identified in the sidescan dataset but falls outside the multibeam coverage and there was no associated magnetic anomaly. The visible extents of the contact measure 22.9 m by 13.5 m with a measurable height of 0.9 m. The contact lies towards the edge of the data extents and is partly cut off, although to what extent is not known.
- 3.6.2.4 Although largely obscured by shadow and incoherent, the visible elements are typical of that of a collapsed wreck. Prominent linear and angular features, consistent with wreck structure, are clearly visible to the southeast. Further curvilinear features and debris are also visible. Visible outlying debris is minimal with only one piece (HOW03_ARCH_0130) approximately 25 m to the northwest. The wreck is likely post 1900's and of steel construction.
- 3.6.2.5 The wreck is associated with a SeaZone record (UKHO number 9598), where it is described as being in two parts and well collapsed.

Medium potential anomalies

- 3.6.2.6 The distribution of medium potential anomalies across the Hornsea Three array area is shown in Figure 3.11, with further details in Appendix D. Unlike the high potential anomalies which comprise clearly recognisable anthropogenic objects (e.g. shipwrecks), medium potential anomalies represent objects or sites of likely anthropogenic origin that require further investigation in order to fully clarify their nature and establish their archaeological potential.
- 3.6.2.7 There are ten medium potential anomalies within the Hornsea Three array area (see Appendix D for further details). Further investigation would be required in order to establish the identity of these anomalies and any archaeological significance, once the final design of Hornsea Three is finalised and any direct interaction with these anomalies confirmed.

Low potential anomalies

- The distribution of anomalies potentially of anthropogenic origin but unlikely to be of archaeological 3.6.2.8 interest across the Hornsea Three array area is illustrated in Figure 3.11, with further details in Appendix Β.
- 3.6.2.9 Unlike high potential anomalies which comprise clearly recognisable anthropogenic objects (e.g. shipwrecks), low potential anomalies represent objects or sites of possible anthropogenic origin that are unlikely to be of archaeological significance.
- A total of 112 contacts identified as being of low archaeological potential were identified within the 3.6.2.10 Hornsea Three array area. These were a mixture of small contacts, often boulder like, or isolated linear features and modern debris such as rope, chain, fishing gear or lost equipment.
- 3.6.2.11 Low potential contacts have been assessed as being unlikely to be of archaeological significance and as such will not be discussed further. More information regarding the position and dimensions can be found in Appendix B.

Magnetic anomalies

3.6.2.12 A total of 31 magnetic anomalies with no obvious corresponding contacts are located within the Hornsea Three array area. Of these, four were greater than 500 nT and have been provisionally identified as areas of archaeological potential. Their locations are shown in Figure 3.11, with further details in Appendix E.

Recorded wrecks/obstructions

In addition to the identified wrecks, one recorded wreck and eight recorded obstruction are located 3.6.2.13 within the Hornsea Three array area but were not identified within the geophysical datasets. These are considered as historic record of possible archaeological interest with no corresponding geophysical anomaly. There are a number of reasons why this could occur. Mobility of the loose sand and gravels on the seabed could cover features. There is also the possibility or poor recording so that the wrecks and obstructions are actually located elsewhere. Live records are shown below, with dead records listed in Appendix A.

UKHO number 9594, HOW03 UKHO 0003:

3.6.2.14 Described as CPT Ballast Section, an annulus of cast iron rings held together within two steel ring plates, lost from a vessel in 1977. The contact is at a depth of 35.0 m.

UKHO number 9624, HOW03 UKHO 0004:

3.6.2.15 An intact wreck measuring 20.0 m by 8.0 m in a depth of 64.0 m.







Hornsea Three offshore cable corridor 3.6.3

3.6.3.1 The database of archaeological anomalies within the Hornsea Three offshore cable corridor by Bibby Hydromap Ltd (Bibby 2016) and the funnel between the Hornsea Three array area and offshore cable corridor by Clinton Marine Survey Ltd (considered in this report as part of the Hornsea Three offshore cable corridor, Walters, 2016, CMS 2016) has been reviewed by MSDS Marine and incorporated into a single overarching gazetteer (see Appendix B).

High potential anomalies

3.6.3.2 There are a total of two anomalies, both wrecks, of anthropogenic origin and with a high potential of being of archaeological significance within the Hornsea Three offshore cable corridor (see Figure 3.11 and Appendix C for further details).

Anomaly HOW03_ARCH_0002

- 3.6.3.3 HOW03_ARCH_0002 has been identified as being of potential high archaeological significance. The contact was identified in the sidescan and multibeam datasets although there is no associated magnetic anomaly. The extents of the contact a measure 26.6 m by 5.6 m, with a measurable height of 1.0 m.
- 3.6.3.4 The contact is typical of that of a collapsed and fairly low lying wreck. The wreck is in three distinct parts suggesting the condition is poor. Outlying debris is minimal with only two small pieces lying 3.5 m and 9.1 m to the east. The wreck is likely post 1900's and of steel construction although there is no strongly corresponding magnetic anomaly.
- 3.6.3.5 There is no discernible evidence of scour, although the wreck bi-sects and is parallel with a sandwave.

Anomaly HOW03_ARCH_0332

- 3.6.3.6 HOW03_ARCH_0332 has been identified as being of potential high archaeological significance. The contact was identified in the sidescan and multibeam datasets, although there is no associated magnetic anomaly likely due to the technical issues with towing the fish so close to both the shore and a wreck. The extents of the main area of wreck measure 113.5 m by 40.2 m with a measurable height of 1.3 m.
- 3.6.3.7 Not all of the wreck has been esonified due to the proximity to the shore and the depth of water. The wreck appears to be quite collapsed with plates and structural elements having fallen outboard. The majority of debris is contained around the wreck, however a number of potential pieces of debris lay up to c.100 m away. There is evidence of slight scour towards the Northern end of the wreck.
- 3.6.3.8 The wreck is charted and recorded by the UKHO (UKHO ID 10616) as the Rosalie (Possibly). The Rosalie was built in 1914 and was on passage from the Tyne to San Francisco in 1915 when it was torpedoed by UB-11. The Rosalie anchored and later beached at Weybourne. The as built dimensions are 114.6 m by 15.8 m with a draught of 7.3 m.

- 3.6.3.9 The wreck is a local dive site and forms part of the Nautical Archaeological Society's 'Adopt A Wreck' which has 120 scheme. seen over (http://www.nauticalarchaeologysociety.org/content/adopted-wrecks)
- 3.6.3.10 A description of the wreck produced by divers as part of the Seasearch project (http://www.seasearch.org.uk/) notes that:

"the Rosalie is now spread over a large area. There is no superstructure left erect and the opened hull extends more than 20 m either side of the keel in places. The boilers, engine and prop shaft have all remained in place. The engine is 3 to 4 m long and its remains rise 5 m from the seabed. The twin boilers are each 4 m long, 3 m round and lie inshore of the engine - there are only low hull ribs and plating further in.....

Aft of the engine the propshaft runs back for 30 m still supported 1.5 m from the plate covered seabed. Halfway along you will find a propellor, it might seem an odd place to find one but this is the steel spare and so wasn't fitted or salvaged. At the end of the propshaft the quadrant for the rudder stands at an angle marking the end of the wreckage. There is little beyond that point as the seabed is plain and sandy (http://www.1townhouses.co.uk/pelagicpixels/tripreports/veraandrosalie.htm)

Medium potential anomalies

- 3.6.3.11 illustrated in Figure 3.11, with further details in Appendix D.
- 3.6.3.12 Unlike the high potential anomalies which comprise clearly recognisable anthropogenic objects (e.g. shipwrecks), medium potential anomalies represent objects or sites of likely anthropogenic origin that require further investigation in order to fully clarify their nature and establish their archaeological potential.
- 3.6.3.13 There are 17 medium potential anomalies within the Hornsea Three offshore cable corridor (see Appendix D for further details). Further investigation would be required to establish the identity of these anomalies and any archaeological significance, once the final design of Hornsea Three is finalised and any direct interaction with these anomalies confirmed.

Low potential anomalies

- 3.6.3.14 The distribution of anomalies potentially of anthropogenic origin but unlikely to be of archaeological interest across the array is illustrated in Figure 3.11, with further details in Appendix B.
- 3.6.3.15 Unlike high potential anomalies which comprise clearly recognisable anthropogenic objects (e.g. shipwrecks), low potential anomalies represent objects or sites of possible anthropogenic origin that are unlikely to be of archaeological significance.



adopted sites bv local divers

The distribution of medium potential anomalies across the Hornsea Three offshore cable corridor is





- 3.6.3.16 A total of 112 contacts identified as being of low archaeological potential were identified within the Hornsea Three offshore cable corridor survey data. These were a mixture of small contacts, often boulder like, or isolated linear features and modern debris such as rope, chain, fishing gear or lost equipment.
- 3.6.3.17 Low potential contacts have been assessed as being unlikely to be of archaeological significance and as such will not be discussed further.

Magnetic anomalies

3.6.3.18 A total of 92 magnetic anomalies with no obvious corresponding contacts are located are located within the Hornsea Three offshore cable corridor. Of these 8 are greater than 500 nT and have been provisionally identified as areas of archaeological potential. Their locations are shown in Figure 3.11, with further details in Appendix E.

Recorded wrecks/obstructions

3.6.3.19 In addition to the identified wrecks, there are eight recorded wrecks and no recorded obstructions located within the Hornsea Three offshore cable corridor, which were not identified within the geophysical datasets. These lie within the rerouted area at the southern end of the Hornsea Three offshore cable corridor. These are considered as historic records of possible archaeological interest with no corresponding geophysical anomaly. There are a number of reasons why this could occur. Mobility of loose sand and gravels on the seabed could cover features. There is also the possibility of poor recording, so that the wrecks and obstructions are actually located elsewhere. Live records are shown below, with dead records listed in Appendix A.

UHKO 9214:

3.6.3.20 The wreck of the Birtley, a British ship of some 2873 tonnes sunk on 16th September 1941 in the Hornsea Three offshore cable corridor after striking a mine on 15th September. The vessel was on a passage to London.

UHKO 9218:

3.6.3.21 The wreck of the Marden, a British ship of 742 tonnes built in 1904 and carrying paper when sunk in 1929 in the Hornsea Three offshore cable corridor.

UHKO 9219:

3.6.3.22 The wreck of the Efos, a British coal carrier of 1245 tonnes, sunk in 1940 in the Hornsea Three offshore cable corridor Working Aras east. There is apparently an associated debris field and the vessel is recorded as either being in two parts or as representing two wrecks.

UHKO 9220:

3.6.3.23 The wreck of the Minorca built in 1921 and sunk in February of 1941 while carrying a cargo of cement. The vessel was apparently torpedoed by a German E-boat, with the loss of 18 men.

UHKO 9222:

3.6.3.24 An unknown wreck, originally recorded in 1941 and lying in some 19.9 metres of water, located within the Hornsea Three offshore cable corridor working area west.

UHKO 9227:

3.6.3.25 The wreck of the Homefire, a British ship of some 1262 tonnes and sunk in July 1941, when the vessel was bombed and sunk by German aircraft with the loss of two men.

3.7 Hornsea Three intertidal area

- The Hornsea Three offshore cable corridor will make landfall to the north of the village of Weybourne, to 3.7.1.1 the northeast of the former military camp at Muckleburgh. Below is a summary of the geological background of the Hornsea Three intertidal area. For further details see Stafford (2017).
- 3.7.1.2 The bedrock geology at the landfall consists mainly of Cretaceous Chalk, with sand and gravel of the Wroxham Crag Formation, dating from the early Pleistocene, to the east (http://mapapps.bgs.ac.uk/geologyofbritain/home.html). This chalk periodically outcrops on the foreshore but is often obscured by beach material. A few metres are, however, exposed in the cliff face. The Wroxham Crag Formation comprises a marine deposit of gravels sands, silts and clays which is often iron stained. In the cliff face in the vicinity of the westernmost Borehole 1 (see Figure 3.14) it has been partially removed and disturbed by glaciation.
- Middle Pleistocene deposits overlying the bedrock include fluvio-glacial Breton's Lane Sand and Gravel 3.7.1.3 with Weybourne Town Till. To the east these glacial deposits form a prominent eroding cliff line towards Sheringham.
- 3.7.1.4 Head deposits are present infilling two north-south valleys emerging at roughly the locations of the boreholes. These can be seen from lidar data (see Stafford 2017 Fig. 4). Stafford notes that "peat deposits are recorded in an area of marsh at the base of the eastern valley associated with the Spring Beck whose drainage is impeded due to formation of the steep shingle bank along the foreshore. The shingle bank forms part of the eastern extent of the Blakeney Spit and is actively migrating inland. On the seaward side of the shingle bank eroding Holocene marsh and peat are periodically exposed. The original course of the Spring Beck followed the line of Beach Road but was diverted in the eighteenth century for a watermill".







- The onshore heritage desk assessment (see volume 6, annex 5.1: Desk Based Assessment) revealed a 3.7.1.5 concentration of material of Roman date around Weybourne. Weybourne was one of a number of small ports on the Norfolk coast.
- 3.7.1.6 Cartographic evidence indicates coastal erosion in the area since the mid-19th century. Specifically the Coastguard Station shown on the tithe and first edition OS maps, which was formerly location at Weybourne Gap, has been lost to the sea.
- 3.7.1.7 A photograph of the coastguard cottages located immediately adjacent to the coastguard station taken in approximately 1910 shows the shingle beach reaching as far as their yards (http://www.coastguardsofyesteryear.org/photogallery.php?photo_id=352).

3.7.2 Norfolk Rapid Coastal Zone Assessment Survey (RCZAS)

- 3.7.2.1 The Norfolk Rapid Coastal Zone Assessment Survey (Robertson et al., 2005) comprised of a desk based assessment and archaeological fieldwork through a reconnaissance survey in the intertidal zone along the coastline of the county, providing baseline information. Within the intertidal area, some 120 separate finds or sites of material were observed during fieldwork. The material ranged widely in date from prehistoric flints to 20th century material.
- 3.7.2.2 Flint flakes were found by the Norfolk Rapid Coastal Zone Assessment Survey (RCZAS) embedded in cliff-wash deposits (not in situ) at the base of the cliff at the western end of the Hornsea Three landfall area (Robertson et al., 2005), with a Romano-British copper alloy decorative strip/bracelet found loose on an eroded cliff ledge nearby (Robertson et al., 2005).

Hornsea Three landfall area walk-over survey 3.7.3

- The landfall area walkover survey was undertaken in February 2017 (Figure 3.14). 3.7.3.1
- 3.7.3.2 At the time of the walkover survey the beach was shingle covered with a relatively steep slope towards the sea (see Figure 3.12 and Figure 3.13). The cliffs are eroding, with a number of ditch type features cut into the chalk cliffs to the east of Weybourne Gap. These features, where material was visible within them, were of relatively modern origin and may have been associated with the Second World War coastal defences located on the cliff tops. The walkover survey revealed no new archaeological sites or finds.



Figure 3.12: Weybourne Hope shingle ridge beach, with low cliffs in the background.



Figure 3.13: Eroding cliffs and steep shingle beach at the landfall.







3.7.4 Hornsea Three borehole survey

- 3.7.4.1 A borehole survey of the landfall area has been undertaken in connection with Hornsea Three (Figure 3.14). Boreholes were undertaken in two areas immediately south of the Hornsea Three landfall area, two boreholes to the east of Weybourne Gap, and one borehole to its west (as well as a number of boreholes further landward of MHWS, see volume 3, chapter 5: Historic Environment). At the site to the east of Weybourne Gap, one borehole was made through Head deposits, and the other borehole through Glacial Till. At the site to the west of Weybourne Gap, the borehole was made through Head deposits. At the site to the east of Weybourne Gap the sequence broadly comprised topsoil, sand, clay silt and natural chalk. At the site to the west of Weybourne Gap the sequence included made ground which may be associated with wartime defences. Samples from the boreholes were subjected to geoarchaeological analysis (Stafford, 2017).
- 3.7.4.2 BGS mapped the Hornsea Three landfall area and identified sequences of Anglian date and later (<480,000 years BP), which included glacio-fluvial sands and gravels, and glacial till. There is some potential for channel sediments to be preserved beneath these deposits.
- 3.7.4.3 There is potential for remnants of fossiliferous channel systems containing evidence of human activity to survive beneath the glacial till and this has been demonstrated at other Palaeolithic sites such as Cromer, Pakefield and Happisburgh further to the east.
- 3.7.4.4 While no Holocene organic or peat deposits were noted beneath the modern beach shingle on the foreshore, such deposits are known to exist in the wider area. These deposits are sometimes associated with prehistoric artefact scatters and human remains.









Figure 3.14: Location of the Hornsea Three landfall area walkover and borehole surveys.







Conclusions 4

Prehistoric archaeological potential 4.1

- 4.1.1.1 It is clear that there is a substantial prehistoric archaeological potential within the regional marine archaeology study area, of great time depth, linked to the later Pleistocene and Holocene geochronology and sediment history of the southern North Sea. For long periods during the last 800,000 years the formerly terrestrial palaeolandscapes of the southern North Sea basin were probably inhabited by hominins, and although geological and other natural processes over this time span have affected the sediment horizons within which this record is preserved, prehistoric archaeological material may be expected to survive in some form within the seabed and buried sediments of the regional marine archaeology study area.
- 4.1.1.2 It is also clear that for the bulk of the UK's prehistoric period, the available archaeological record is relatively small and limited. This is particularly the case in the marine environment where the paucity of evidence is largely due to the difficulty in locating and identifying archaeological material, and should not be considered to indicate a lack of hominin activity within the formerly terrestrial study area.
- 4.1.1.3 The survival of relict traces of the Early Holocene terrestrial landscape in the southern North Sea has been the subject of recent research, notably the NSPP, the Humber REC and the ongoing Lost Frontiers projects (Gaffney et al., 2007; Tappin et al., 2011, Gaffney et al 2017). These sources draw attention to the high potential of the area, with its river valleys and rich coastal resources, for study of the Early Mesolithic. The results of these earlier surveys are confirmed and amplified through analysis of the results of surveys undertaken for Hornsea Three. These surveys are ongoing and further evidence may be expected to be provided through Hornsea Three. At the western end of Markham's Hole a combination of analysis of geophysical and geotechnical surveys have demonstrated elevated potential for remains of this period: The analysis has shown that the zones of highest potential for the survival of archaeological material are likely to be those on the edges of channels and floodplains, where old ground surfaces and organic remains are most likely to survive. These deposits may often lie beneath relatively thin layers of seafloor sediment and may be vulnerable to exposure.

Maritime and aviation archaeological characterisation and 4.2 site preservation potential

- The southern North Sea has been identified as a region with historically high levels of shipping and 4.2.1.1 military aviation activity and vessel/aircraft loss. The survival of ship and aircraft wrecks in the Hornsea Three marine archaeology study area depends on a range of factors, including the age and construction material of any wreck.
- 4.2.1.2 With respect to shipwrecks, there is a dearth of charted wrecks pre-dating the late 18th century in or near the regional marine archaeology study area. The majority of known shipwrecks are iron and steel vessels dating from the 19th and 20th centuries. As has been made clear above, this overrepresentation of more recent wrecks in the record of known and charted sites is the result not only of the nature of their construction, but also the method in which wrecks were recorded in the past.
- 4.2.1.3 The locations of pre-early 20th century offshore wrecks were often difficult to ascertain. Since the UKHO was given responsibility in 1913 for conducting routine seabed obstruction surveys, large numbers of wrecks have been located and charted offshore. The bulk of these date to within the last 150 years and have been located because of their size and iron or steel construction, which makes such wrecks more likely to be identified during remote sensing surveys (Parham, 2007).
- The preponderance of iron and steel wrecks in the record probably masks the presence of earlier 4.2.1.4 shipwrecks, which are of potentially greater archaeological interest. Compared to iron and steel wrecks, wooden shipwrecks tend to be older, smaller and to have carried less ferrous material. They also tend to break up more guickly than iron and steel wrecks and are thus more likely to be scattered, dispersed and have a generally lower physical profile on the seabed. Consequently, they are less likely to be located by geophysical survey. As indicated above, some of the unconfirmed potential geophysical anomalies may represent such older shipwrecks.
- 4.2.1.5 These earlier wrecks are potentially the most archaeologically important and there should be an ongoing recognition of the potential to encounter currently unknown or unrecorded shipwrecks.
- 4.2.1.6 Other than the German aircraft which crashed at Weybourne on 3 May 1941 and was apparently removed at the time, no specific aircraft wrecks have been identified within the Hornsea Three marine archaeology study area, but from the evidence presented above it is clear that these wrecks should be expected. There are for example some high magnetic response anomalies within the Hornsea Three offshore cable corridor without associated wreck records, which may represent aircraft of this date.





5. References

Allen, R.H. and Sturdy, R.G. (1980) The Environmental Background in Buckley, D.G (ed.) *Archaeology in Essex to AD150*. CBA Research Report No.34. London: Council for British Archaeology pp 1-7

Ashton, N. and Lewis, S. (2002) *Deserted Britain: declining populations in the British Late Middle Pleistocene*. Antiquity 76: 388-396

Barton, N. (2005) Ice Age Britain London: Batsford and English Heritage BGS

Bédoyère, G. de la, (2001) Aviation Archaeology in Britain, Shire Publications Ltd, Buckinghamshire

Bibby HydroMap, (2016a). Volume 1a – Operations Report, MV Bibby Athena. Report produced for DONG Energy

Bibby HydroMap, (2016b). Volume 1b - Operations Report, MV iXPlorer. Report produced for DONG Energy

Bibby HydroMap, (2016c). Volume 2 – Processing and Data Quality Report. Report produced for DONG Energy

Bibby HydroMap, (2016d). Volume 3 - Results Report. Report produced for DONG Energy

BMAPA and English Heritage (2003) *Marine Aggregate Dredging and the Historic Environment: Guidance Note*. British Marine Aggregate Producers Association and English Heritage, London

BMAPA and English Heritage (2005) *Protocol for reporting finds of archaeological interest.* British Marine Aggregate Producers Association and English Heritage, London

Bradley, R, Bradley, R.J, Fulford, M.G. and Tyson, H.J. (1997) The archaeological resource: A regional review in Fulford, M. Champion, T. and Long, A. (eds.) *England's Coastal Heritage: A survey for English Heritage and the RCHME* English Heritage. Archaeological Report 15 pp 154-178

Breen, C, and Forsythe, W. (2004) Boats and shipwrecks of Ireland Tempus Publishing Ltd, Gloucestershire

Brigham R, Buglass J and George R. (2008) *Rapid Coastal Zone Assessment. Yorkshire and Lincolnshire. Bempton to Donna Nook.* English Heritage Project 3729. Humber Archaeology Report No.235.

Buckingham, C.M., Roe, D.A., Scott, K. (1996) *Preliminary report on the Stanton Harcourt channel deposits* (Oxfordshire, England); geological context, vertebrate remains and Palaeolithic stone artefacts. Journal of Quaternary Science 11, 397-415

Cameron, T.D.J., Crosby, A., Balson, P.S., Jeffery, D.H., Lott, G.K., Bulat, J. and Harrison, D.J. (1992) *United Kingdom offshore regional report: the geology of the southern North Sea*. London: HMSO for the British Geological Survey

Chapman, H P, and Chapman, P R. (2005) Seascapes and Landscapes — the Siting of the Ferriby Boat Finds in the Context of Prehistoric Pilotage, The International Journal of Nautical Archaeology Vol. 34, No. 1 April 2005

Chartered Institute for Archaeologists (2017) Standard and Guidance for Historic Environment Desk-based Assessment. Reading IfA

Clark, P. (ed) (2002) *The Dover Bronze Age Boat in Context: Society and water transport in prehistoric Europe*, English Heritage

Clinton Marine Survey, (2016a). Operation Report: Hornsea Project 3. Report produced for DONG Energy

Clinton Marine Survey, (2016b). *Processing and Interpretive Report: Hornsea Project* 3. Report produced for DONG Energy

Cobb, H. L. (2007) *Media for movement and making the world: exploring materials and identity in the Mesolithic of the Northern Irish Sea Basin.* Internet Archaeology, 22, (http://intarch.ac.uk/journal/issue22/cobb_toc.html)

Coles, B.J. (1998) Doggerland: a speculative survey, Proceedings of the Prehistoric Society 64, 45-81

Collaborative Offshore Wind Research into the Environment (COWRIE) (2007) *Historic Environment Guidance for the Offshore Renewable Energy Sector*

Collaborative Offshore Wind Research into the Environment (COWRIE) (2008) *Guidance for Assessment of Cumulative Impacts on the Historic Environment from Offshore Renewable Energy*

Crown Estate and Wessex Archaeology (2010) *Protocol for Archaeological Discoveries.* Offshore Renewables *Projects.* The Crown Estate.

Cunliffe, B. (1990) 'Hengistbury Head: a late prehistoric haven', in McGrail S. (ed.), *Maritime Celts, Frisians and Saxons*, CBA Research Report No. 71:27-31

Cunliffe, B. (2001) Facing the Ocean. The Atlantic and its Peoples, 8000 BC--AD 1500, Oxford, Oxford University Press.

Delgado, J. (1997) Encyclopedia of underwater and maritime archaeology, Yale University Press

Department for Energy and Climate Change (DECC) (2011), Overarching National Policy Statement for Energy (EN-1), Presented to Parliament pursuant to Section 5(9) of The Planning Act 2008, July 2011. London: The Stationery Office, [Internet, available

https://www.gov.uk/government/uploads/system/uploads/attachment_data/file/47854/1938-overarching-nps-for-energy-en1.pdf>, accessed 17th January 2017].

Dove, D., Evans, D.J.A., Lee, J.R., Roberts, D.H., Tappin, D.R., Mellett, C.L., Long, D. & Callard, S.L. 2017. Phased occupation and retreat of the last British-Irish Ice Sheet in the southern North Sea: geomorphic and seismostratigraphic evidence of a dynamic ice lobe. *Quaternary Science Reviews* 163, 114-134.







Dunkley, M. (2016) Ships and Boats: Prehistory to 1840 Historic England

EGS (2016) DONG Energy – Hornsea HOW01, 02 and 03 Lot4 (MV Neptune) Interpretive Report, unpublished report, ref: 5541

Ellis S, Fenwick H, Lillie M and Van de Noort, R. (2001) *Wetland heritage of the Lincolnshire Marsh.* Kingston upon Hull: University of Hull.

Ellmers, D. (1996) Earliest Ships, Conway Maritime Press

English Heritage (1998) *Identifying and Protecting Palaeolithic Remains; Archaeological Guidance for Planning Authorities and Developers*, English Heritage, London

English Heritage (2002) *Military Aircraft Crash Sites: Archaeological guidance on their significance and future management*. English Heritage, London

Fenwick, V. and Gale, A. (1998) *Historic Shipwrecks: Discovered, Protected and Investigated,* Tempus Publishing Ltd, Stroud

Firth, A. (2014) *East Coast War Channels in the First and Second World War A report for English Heritage* Fjordr unpublished report Ref: 16131 English Heritage Ref: 6586

Fitch, S., Thomson, K. and Gaffney, V. (2005) *Late Pleistocene and Holocene depositional systems and the palaeogeography of the Dogger Bank, North Sea*. Quaternary Research, 64, pp. 185-196.

Flemming, N.C. (2002) *The Scope of Strategic Environmental Assessment of North Sea Areas SEA 3 and SEA 2 in regard to prehistoric archaeological remains*: Technical Report SEA3_TR014, Department of Trade and Industry

Friel, I. (2003) Maritime History of Great Britain, London, British Museum Press

Gaffney, V., Thomson, K. and Fitch, S. (eds) (2007) *Mapping Doggerland: The Mesolithic Landscapes of the Southern North Sea*, Archaeopress, Oxford

Gaffney, V. Fitch, S. Smith, D (2009) *Europe's Lost World. The rediscovery of Doggerland*. Research Report No 160. Council for British Archaeology

Gaffney, V., Allaby, R., Bates, R., Bates, M., Ch'ng, E., Fitch, S., Garwood, P., Momber, G., Murgatroyd, P., Pallen, M., Ramsey E., Smith, D. and Smith, O. (2017). Doggerland and the Lost Frontiers Project (2015–2020). In Bailey, G.N., Harff, J. and Sakellariou, D. (eds) *Under the Sea: Archaeology and Palaeolandscapes of the Continental Shelf.* Springer, 305-319

Gibbard, P. L. (1995) *The formation of the Strait of Dover. In Island Britain: a Quaternary perspective*, Ed. R. C. Preece London: Geological Society pp 15-26

Gibbard, P.L., West, R.G., Andrew, R., Pettit, M. (1992) *The margin of the Middle Pleistocene ice advance at Tottenhill, Norfolk, England*. Geological Magazine 129, 59–76

Gibbard, P.L., Pasanen, A., West, R.G., Lunkka, J., Boreham, S., Cohen, K.M., Rolfe, C. J. (2009) *Late Middle Pleistocene glaciation in East Anglia, England*. Boreas - in press

Greenhill, B. (1976) Archaeology of the Boat. National Maritime Museum. London

Gribble, J., and Leather, S. for EMU Ltd. (2010) Offshore Geotechnical Investigations and Historic Environment Analysis: Guidance for the Renewable Energy Sector. Commissioned by COWRIE Ltd (project reference GEOARCH-09)

Historic England (2017) Organic Residue Analysis-and Archaeology: Guidance for Good Practice. (https://historicengland.org.uk/images-books/publications/organicresidue-analysis-and-archaeology/.)

Holt Wilson, T (2011) Geological Landscapes of the Norfolk Coast Norfolk Coast Partnership

Humber Field Archaeology (2008) Rapid Coastal Zone Assessment Yorkshire and Lincolnshire: Bempton to Donna Nook, Report produced for English Heritage, Project 3729

Hutchinson, J. (1997) Medieval Ships and Shipping. London, Leicester University Press

Jacobi, R. and Hgham, T. (2011). The Upper Palaeolithic Recolonisation of Britain: New Results from AMS Radiocarbon Dating. In Ashton, N., Lewis, S. and Stringer, C. (eds) *The Ancient Human Occupation of Britain*. Elsevier, Amsterdam, 223-248

Jackson, G. (1983) The History and Archaeology of Ports, World's Work Ltd, Tadworth

James, M. (2017) Hornsea Project Three Offshore Wind Farm Archaeological Review of Geophysical and Hydrographic Data MSDS Marine unpublished report

Johnson, M., Savage, R.D., and Savage, S.A. (2012) *Hornsea Wind farm Option 3 (southern Route) onshore cable route and substation report on the results of an intertidal walkover survey.* PCAS unpublished report.

Johnstone, P. (1980) The Sea-craft of Prehistory, Routledge, New York

The Joint Nautical Archaeology Policy Committee (JNAPC) (2008) *Code of Practice for Seabed Development*. The Joint Nautical Archaeology Policy Committee

Keen, D.H., Hardaker, T., Lang, A.T.O. (2006) A Lower Palaeolithic industry from the Cromerian (MIS 13) Baginton Formation of Waverley Wood and Wood Farm Pits, Bubbenhall, Warwickshire, UK. Journal of Quaternary Science 21, 457-470

Kermode, J. (1998) *Medieval Merchants: York, Beverley and Hull in the Later Middle Ages*, Cambridge University Press, Cambridge







Kirby, D, and Hinkkanen, M–L. (2000) The Baltic and the North Seas, Routledge, London

Krawiec, K., Hopla, E., and Gearey, B.R. (2012) *Palaeoenvironmental Assessment of near shore and offshore cores from the Hornsea Zone, Birmingham Archaeo-Environmental.* Unpublished report, Reference EMU_2160.

Lambert, A., (2001), Steam, Steel and Shellfire The Steam Warship 1815 - 1905, Conway Press

Leahy, K. (1986) *A dated stone axe-hammer from Cleethorpes, South Humberside*. Proceedings of the Prehistoric Society, vol. 52, pp. 143 – 52.

Larn, R. and Larn, B. (1998) *Shipwreck Index of the British Isles: Volume 4 – Scotland*, Lloyd's Register of Shipping, London

Lavery, B. (1987) The Arming and fitting of English Ships of War 1600-1815, Conway Press

Lillie, M. (2005) *Deconstructing reconstruction: The Bronze Age sewn plank boats from North Ferriby, River Humber, England, UK and their context, Journal of Wetland Archaeology* 5:97-109

Lourandos, H. (1997) Continent of Hunter-Gatherers: New Perspectives in Australian Prehistory, Cambirdge University Press

Lyall, G. (1971) The War in the Air, London, Hutchinson

Marean, C. W., Bar-Matthews, M., Bernatchez, J., Fisher, E., Goldberg, P., Herries, A.I.R., Jacobs, Z., Jerardino, A., Karkanas, P., Minichillo, T., Nilssen, P. J., Thompson, E., Watts, I. and Williams, H. M. (2007) *Early human use of marine resources and pigment in South Africa during the Middle Pleistocene*. Nature 449, 905-909

Marsden, P. (1994) Ships of the Port of London: First to Eleventh Centuries AD, English Heritage

McGrail, S. (1981) *The Brigg 'Raft' and her Prehistoric environment*, British Archaeological Reports, British Series 89

McGrail, S. (1987) Ancient Boats in North-West Europe, London, Longman

McGrail, S. (ed), (1990) Maritime Celts, Frisians, and Saxons : papers presented to a conference at Oxford in November 1988, Council for British Archaeology, London

McGrail, S. (2004) Boats of the World: From the Stone Age to Medieval Times, Oxford: University Press

McGrail, S, and Parry, S.J. (1991) A flat-bottomed boat from the R. Usk at Tredunnoc, Gwent, Wales, in R Reinders and K Paul (eds.) *Carvel Construction Techniques*, Oxbow Monograph 12, 161-169

Milne, G. (1990) *Maritime traffic between the Rhine and Roman Britain: a preliminary note*, in McGrail, S. (ed.), Maritime Celts, Frisians and Saxons, CBA Research Report No 71, pp 82-85

Mithen, S. (2003) After the Ice: A Global Human History 20,000-5000 BC, London Phoenix Press

Nayling, N. and McGrail, S. (2004) Barland's Farm Romano-celtic Boat, Oxbow

Needham, S. (2009) Encompassing the Sea: 'Maritories' and Bronze Age maritime interactions in Clark, P (ed.) Bronze Age connections Cultural Contact in Prehistoric Europe, Oxbow Books, Oxford

North Sea Pilot (1858) Part III UKHO

Parfitt, S.A, Barendregt, R.W, Breda, M, Candy, I, Collins, M.J, Coope, G.R, Durbidge, P, Field, M.H, Lee, J.R, Lister, A.M, Mutch, R, Penkman, K.E.H, Preece, R.C, Rose, J, Stringer, C.B, Symmons, R, Whittaker, J.E, Wymer J.J. and Stuart, A.J. (2005) *The earliest record of human activity in Northern Europe*. Nature, 438: 1008-1012

PMSS (2011) *EMU Limited. Hornsea Round 3, Subzone 1: Archaeological Technical Report.* Reference Number: 31047.

Parfitt, S.A, Barendregt, R.W, Breda, M, Candy, I, Collins, M.J, Coope, G.R, Durbidge, P, Field, M.H, Lee, J.R, Lister, A.M, Mutch, R, Penkman, K.E.H, Preece, R.C, Rose, J, Stringer, C.B, Symmons, R, Whittaker, J.E, Wymer J.J. and Stuart, A.J. (2005) *The earliest record of human activity in Northern Europe*. Nature, 438: 1008-1012

Parfitt, S.A., Ashton, N.M., Lewis, S.G., Abel, R.L., Russell Coope, G., Field, M.H., Gale, R., Hoare, P.G., Larkin, N.R., Lewis, M.D., Karloukovski, V., Maher, B.A., Peglar, S.M., Preece, R.C., Whittaker J.E. and Stringer, C.B. (2010) *Early Pleistocene human occupation at the edge of the boreal zone in northwest Europe*. Nature, 466, pp 229-233

Parham, D. (2007) *Identifying Shipwrecks of Historic Importance Lying within Deposits of Marine Aggregates*, ALSF English Heritage

Parham, D. (2010) The Maritime Archaeology of the Hornsea Area, Southern North Sea, Version 1.1, Unpublished

Planning Policy Statement 5 (PPS5). *Planning for the Historic Environment* (http://www.communities.gov.uk/publications/planningandbuilding/pps5 - last accessed on 26 April 2011)

Rippon, S. (2008) Coastal Trade in Roman Britain: the Investigation of Cardon Bridge, Somerset, a Romano-British Transhipment Port beside the Severn Estuary, Britannia XXXIX, 85-144

Robertson, D., Crawley, P., Barker, A. and Whitmore, S. (2005) *Norfolk Rapid Coastal Zone Archaeological Survey Assessment Report and Updated Project Design Part One: Assessment Report* Norfolk Archaeological Unit unpublished Report No. 1045

Rodger, N.A.M. (2006) The Command of the Ocean: A Naval History of Britain 1649–1815, London: Penguin Books

Rose, J. (2008) *Palaeogeography of Eastern England during the Early and Middle Pleistocene*, in Candy, I, Lee, JR and Harrison, AM (eds) The Quaternary of Northern East Anglia Field Guide. Edinburgh: Quaternary Research Association







RPS Planning and Development, (2012), *Hornsea Offshore Wind Farm Onshore Cable Route and Substation: Historic Environment Desk-Based Assessment*. Unpublished report.

Rule, M, and Monaghan, J. (1993) A Gallo-Roman Trading Vessel from Guernsey; The Excavation and recovery of a Third Century Shipwreck, Guernsey Museum Monograph Number 5

Schreve, D.C., Bridgland, D.R., Allen, P., Blackford, J.J., Gleed-Owen, C.P., Griffiths, H.I., Keen, D.H. and White, M.J. (2002) *Sedimentology, Palaeontology and Archaeology of Late Middle Pleistocene River Thames Deposits at Purfleet, Essex, UK*, Quaternary Science Reviews 21, 1423-64

Shennan, I. Lambeck, K., Horton, B., Innes, J., Lloyd, J., McArthur, J. and Rutherford, M. (2000) 'Holocene isostasy and relative sea level changes on the east coast of England' in Shennan, I and Andrews, J. E. (eds.) *Holocene Land–Ocean Interaction and Environmental Change around the North Sea,* Geological Society Special Publication no.166

Shennan, I and Horton, B.P. (2002) *Relative sea-level changes and crustal movements of the UK*. Journal of Quaternary Science. 16:511-526

Smith, C. (1992) Late Stone Age Hunters of the British Isles, Routledge

Smedley, R.K., Scourse, J.D., Small, D., Hiemstra, J.F., Duller, G.A.T., Bateman, M.D., Burke, M.J., Chiverrell, R.C., Clark, C.D., Davies, S.M., Fabel, D., Gheorghiu, D.M., McCarroll, D., Medialdea, A. and Xu, S. (2017). New age constraints for the limit of the British–Irish Ice Sheet on the Isles of Scilly. *Journal of Quaternary Science* 32 (1), 48-62

Stafford, E (2017) *Hornsea Project Three, Weybourne, Norfolk Geoarchaeological Assessment Report* Oxford Archaeology unpublished assessment report no: 6632

Storey, N. (2010) Norfolk in the Second World War Somerset Halsgrove

Stringer, C. (2006) Homo Brittanicus: The Incredible Story of Human Life in Britain, Penguin Books, London

Stringer, C., Finlayson, J. C., Barton, R. N. E., Fernandez-Jalvo, Y., Caceres, I., Sabin, R.C., Rhodes, E. J., Currant, A. P., Rodriguez-Vidal, J., Giles-Pacheco, F. and Riquelme-Cantal, J. (2008) *Neanderthal exploitation of marine mammals in Gibraltar*. Proceedings of the National Academy of Sciences 105(38), 14319–14324

Sumbler, M.G. (1995) The terraces of the Rivers Thame and Thames and their bearing on the chronology of glaciation in central and eastern England. Proceedings of the Geologists' Association 106, 93–106

Tappin, D R, Pearce, B, Fitch, S, Dove, D, Gearey, B, Hill, J M, Chambers, C, Bates, R, Pinnion, J, Diaz Doce, D, Green, M, Gallyot, J, Georgiou, L, Brutto, D, Marzialetti, S, Hopla, E, Ramsay, E, and Fielding, H. (2011) *The Humber Regional Environmental Characterisation*, British Geological Survey Open Report OR/10/54

Toghill, G. (2004) Royal Navy Trawlers – Part Two: Requisitioned Trawlers, Maritime Books, Liskeard

Van de Noort, R, Middleton, R, Foxon, A. and Bayliss, A. (1999) *The 'Kilnsea-boat' and some implications from the discovery of England's oldest plank boat remains*, Antiquity 73:131-135

Van de Noort, R. (2003) An ancient seascape: the social context of seafaring in the early Bronze Age. World Archaeology 35 (3), 404-414

Van der Noort R. (2004) *The Humber Wetlands. The Archaeology of a Dynamic Landscape*. Macclesfield: Windgatherer Press.

Van de Noort, R R. (2011) North Sea Archaeologies: A Maritime Biography, 10,000 BC to AD 1500, Oxford University Press, Oxford

Villiers, A. (1967) Captain Cook: The Seamen's Seaman, Penguin Books, London

Walters, J. (2016) Hornsea Zone Geophysical Survey Lot 6 Volume 3 Results Report Bibby Hydromap unpublished report ref: REP-F-011-1

Wessex Archaeology (1997) Sandown Long Sea Outfall: Marine Archaeological Investigation, Unpublished Report

Wessex Archaeology (2003) Aggregate Levy Sustainability Fund, Wrecks on the Seabed Round 1, Assessment, Evaluation and Recording, Year 1 Report, Unpublished Report 51536.04

Wessex Archaeology (2004) Artefacts from the Sea. Aggregate Levy Sustainability Fund Marine Aggregates and the Historic Environment Report. Ref. 51541.04

Wessex Archaeology (2006) Aggregate Levy Sustainability Fund, Wrecks on the Seabed R2, Assessment, Evaluation and Recording, Year 1 Report-Appendix C, Unpublished Report 57453.04

Wessex Archaeology (2008a) *Selection Guide Boats and Ships in Archaeological Contexts*, unpublished draft report for English Heritage, (http://ads.ahds.ac.uk/catalogue//adsdata/arch-856-1/dissemination/pdf/Boats_and_Ships_-___Selection_Guide_050208.pdf?CFID=573996&CFTOKEN=39545028)

Wessex Archaeology (2008b) Aircraft Crash Sites at Sea: A Scoping Study. Archaeological Desk-based Assessment, Unpublished Report 66641.02

Wessex Archaeology (2009) *Protocol for reporting finds of archaeological interest*. Annual Report to BMAPA 2008-2009

Wessex Archaeology (2010a) *Protocol for reporting finds of archaeological interest*. Annual Report to BMAPA 2009-2010

Wessex Archaeology (2010b) *Model Clauses for Archaeological Schemes of Investigation*. Offshore Renewables Projects. The Crown Estate.







Wessex Archaeology (2013) *Early Ships and Boats (Prehistory To 1840) EH 6440 Strategic Desk-Based Assessment* Unpublished Report Ref: Ref:84130.01

White, T.S., Bridgland, D.R., Westaway, R., Howard, A.J. and White, M.J. (2010) *Evidence from the Trent terrace archive for lowland glaciation of Britain during the Middle and Late Pleistocene*. Proceedings of the Geologists' Association 121: 2, 141-153

White, T.S., Bridgland, D.R., Westaway, R. and Straw, A. (2017) 'Evidence for late Middle Pleistocene glaciation of the British margin of the southern North Sea. *Journal of Quaternary Science*, 32 (2), 261-275.

Wilkinson, T.J. and Murphy, P.L. (1995) *The Archaeology of the Essex Coast, Volume I: The Hullbridge Survey, Essex County Council Archaeology Section*. East Anglian Archaeology Report No. 71, Chelmsford

Williamson, T. (1993) Place-Name Patterns in Wade-Martins, P. (ed) An Historical Atlas of Suffolk Norfolk, Norfolk Museums Service p44-45.

Woodman, R. (1997) The History of the Ship: The Comprehensive Story of Seafaring from the Earliest Times to the Present Day, Conway Maritime Press

Wymer, J. (1999) The Lower Palaeolithic Occupation of Britain, England, Wessex Archaeology and English Heritage

Young, R. (2004) *The Comprehensive Guide to Shipwreck of the East Coast: Volume 2 (1918-2003)*, Stroud, Tempus







Appendix A UKHO data, derived from SeaZone, within the Hornsea Three Marine Archaeology Study Area

UKHO ID	Туре	Status	Name	Position in Data	Visible in Data	Corresponding Contact	Area	Position
9200	Wreck	Dead	WELHOLME	No	No	-	Hornsea Three offshore cable corridor temporary working area east	Unreliable
9214	Wreck	Live	BIRTLEY	No	No	-	Hornsea Three offshore cable corridor	Surveyed
9218	Wreck	Live	MARDEN	No	No	-	Hornsea Three offshore cable corridor	Surveyed
9219	Wreck	Live	EFOS	No	No	-	Hornsea Three offshore cable corridor temporary working area east	Surveyed
9220	Wreck	Live	MINORCA	No	No	-	Hornsea Three offshore cable corridor	Surveyed
9222	Wreck	Live	Unknown	No	No	-	Hornsea Three offshore cable corridor	Surveyed
9227	Wreck	Live	HOMEFIRE	No No -		-	Hornsea Three offshore cable corridor temporary working area west	Surveyed
9229	Wreck	Live	GARDENIA	No No -		-	Hornsea Three offshore cable corridor temporary working area east	Surveyed
9321	Wreck	Dead	Unknown	No	No	-	Hornsea Three offshore cable corridor temporary working area east	Unreliable
9408	Wreck	Dead	Unknown	No	No	-	Hornsea Three offshore cable corridor temporary working area west	Unreliable
9594	Obstruction	Live	Foul	No	No	-	Hornsea Three array area	Surveyed
9596	Obstruction	Dead	Obstruction	No	No	-	Hornsea Three array area	Precisely known
9598	Wreck	Live	Unknown	No	Partial	HOW03_ARCH_0122	Hornsea Three array area	Surveyed
9600	Wreck	Dead	Unknown	No	No	-	Hornsea Three array area	Precisely known
9601	Obstruction	Dead	Obstruction	Yes	No	-	Hornsea Three array area	Precisely known
9602	Obstruction	Dead	Obstruction	No	No	-	Hornsea Three array area	Precisely known
9605	Obstruction	Dead	Obstruction	No	No	-	Hornsea Three array area	Precisely known
9606	Wreck	Dead	SLASHER	No	No	-	Hornsea Three array area	Unreliable
9608	Obstruction	Dead	Obstruction	No	No	-	Hornsea Three array area	Precisely known
9612	Obstruction	Dead	Obstruction	No	No	-	Hornsea Three array area	Precisely known
9624	Wreck	Live	Unknown	No	Scour	-	Hornsea Three array area	Surveyed
9664	Obstruction	Dead	Obstruction	No	No	-	Hornsea Three array area	Approximate
10616	Wreck	Live	ROSALIE (POSSIBLY)	No	No	HOW03_ARCH_0332-	Hornsea Three offshore cable corridor	Precisely known
67285	Wreck	Dead	Unknown	No	No		Hornsea Three offshore cable corridor temporary working area east	Unreliable
67293	Obstruction	Dead	Foul	Yes	No	-	Hornsea Three offshore cable corridor	Unreliable
77985	Obstruction	Live	Foul	No	No	-	Hornsea Three offshore cable corridor temporary working area east	Precisely known

 Table A.1:
 Gazetteer of UKHO records within Hornsea Three marine archaeology study area.





Appendix B Gazetteer of Potential Archaeological Anomalies

Table B.1: Gazetteer of potential archaeological – anomalies.

Identification number	Archaeological potential	Position co		Area	Length (m)	Width (m)	Height (m)	Magnetometer (nT)	
	potentia	Latitude	Longitude						
HOW03_ARCH_0002	High	53 20.0913 N	01 47.9507 E	Hornsea Three offshore cable corridor	29.6	5.6	1	0	Contact HOW03_ARCH_0002 has to significance. The contact was identifi- there is no associated magnetic and 5.6 m with a measurable height of 1 fairly low lying wreck. The wreck is in Outlying debris is minimal with only wreck is likely post 1900's and of ste scour, although the wreck bi-sects a
HOW03_ARCH_0005	Medium	53 03.8337 N	01 27.2051 E	Hornsea Three offshore cable corridor	18.3	10.5	0.5	0	Contact HOW03_ARCH_0005 is a p feature measures 18.5 m by 10.5 m when associated with linear features origin. No associated magnetic anor in order to establish the contact and
HOW03_ARCH_0007	Low	52 59.4665 N	01 04.6078 E	Hornsea Three offshore cable corridor	1.3	0.5	0.2	0	Potential anthropogenic debris
HOW03_ARCH_0008	Low	52 59.4684 N	01 04.6101 E	Hornsea Three offshore cable corridor	1.4	0.4	0.4	0	Potential anthropogenic debris
HOW03_ARCH_0009	Low	52 59.4005 N	01 04.7265 E	Hornsea Three offshore cable corridor	1.6	0.8	0.3	0	Potential anthropogenic debris
HOW03_ARCH_0010	Low	52 59.4078 N	01 04.7419 E	Hornsea Three offshore cable corridor	2	0.4	0.3	0	Potential anthropogenic debris
HOW03_ARCH_0011	Low	52 59.6211 N	01 04.9281 E	Hornsea Three offshore cable corridor	0.9	0.4	0.4	101.7	Potential anthropogenic debris
HOW03_ARCH_0012	Low	52 59.6083 N	01 05.0326 E	Hornsea Three offshore cable corridor	2.2	0.7	0.3	0	Potential anthropogenic debris
HOW03_ARCH_0013	Low	52 59.5923 N	01 05.2244 E	Hornsea Three offshore cable corridor	1.8	0.8	0.4	37.6	Potential anthropogenic debris
HOW03_ARCH_0066	Low	53 04.6644 N	01 27.9266 E	Hornsea Three offshore cable corridor	5.5	0.1	0.2	0	Potential anthropogenic debris
HOW03_ARCH_0067	Low	53 04.3776 N	01 28.2584 E	Hornsea Three offshore cable corridor	3.9	0.7	0.3	0	Potential anthropogenic debris



Basic description

s been identified as being of potential high archaeological ntified in the sidescan and multibeam datasets although nomaly. The extents of the contact a measure 26.6 m by f 1.0 m. The contact is typical of that of a collapsed and s in three distinct parts suggesting the condition is poor. Iy two small pieces lying 3.5 m and 9.1 m to the east. The steel construction. There is no discernible evidence of s and is parallel with a sand wave.

a prominent mound with apparent linear features. The m with a measurable height of 0.5 m. Mounds, particularly res can indicate buried material of potential anthropogenic nomaly was identified. Further investigation will be required nd any potential archaeological significance.



Identification number	Archaeological potential	Position cc		Area	Length (m)	Width (m)	Height (m)	Magnetometer (nT)	
HOW03_ARCH_0068	Low	53 06.4685 N	01 30.9123 E	Hornsea Three offshore cable corridor	2.4	1.5	0.3	0	Potential anthropogenic debris
HOW03_ARCH_0069	Low	53 06.4695 N	01 30.9144 E	Hornsea Three offshore cable corridor	4.2	2.7	0.8	0	Potential anthropogenic debris
HOW03_ARCH_0070	Low	53 07.2394 N	01 31.7731 E	Hornsea Three offshore cable corridor	41.3	0.1	0.1	0	Potential anthropogenic debris
HOW03_ARCH_0071	Low	53 06.8426 N	01 32.0273 E	Hornsea Three offshore cable corridor	1.8	0.7	0.3	0	Potential anthropogenic debris
HOW03_ARCH_0072	Low	53 06.6369 N	01 32.1002 E	Hornsea Three offshore cable corridor	1.5	0.6	0.1	0	Potential anthropogenic debris
HOW03_ARCH_0073	Low	53 07.6702 N	01 33.5456 E	Hornsea Three offshore cable corridor	1.4	0.9	0.2	0	Potential anthropogenic debris
HOW03_ARCH_0074	Low	53 08.7393 N	01 34.6748 E	Hornsea Three offshore cable corridor	3.1	0.2	0.2	0	Potential anthropogenic debris
HOW03_ARCH_0075	Low	53 09.0474 N	01 35.6482 E	Hornsea Three offshore cable corridor	6.1	0.1	0.1	0	Potential anthropogenic debris
HOW03_ARCH_0076	Low	53 09.0469 N	01 35.6540 E	Hornsea Three offshore cable corridor	6	0.1	0.1	0	Potential anthropogenic debris
HOW03_ARCH_0077	Low	53 09.3144 N	01 35.8084 E	Hornsea Three offshore cable corridor	2.6	0.6	0.1	0	Potential anthropogenic debris
HOW03_ARCH_0078	Low	53 09.6774 N	01 36.3805 E	Hornsea Three offshore cable corridor	2.2	0.8	0.3	0	Potential anthropogenic debris
HOW03_ARCH_0079	Low	53 10.3892 N	01 37.0517 E	Hornsea Three offshore cable corridor	2.7	1.2	0.3	0	Potential anthropogenic debris
HOW03_ARCH_0080	Low	53 10.9411 N	01 38.7479 E	Hornsea Three offshore cable corridor	3.1	0.6	0.3	0	Potential anthropogenic debris
HOW03_ARCH_0081	Low	53 11.7842 N	01 39.2912 E	Hornsea Three offshore cable corridor	1.9	0.6	0.1	0	Potential anthropogenic debris
HOW03_ARCH_0082	Low	53 14.7663 N	01 43.9662 E	Hornsea Three offshore cable corridor	2.9	0.2	0.1	0	Potential anthropogenic debris
HOW03_ARCH_0083	Low	53 14.5044 N	01 44.2753 E	Hornsea Three offshore cable corridor	1.7	0.4	0.3	0	Potential anthropogenic debris
HOW03_ARCH_0084	Low	53 14.5877 N	01 44.3247 E	Hornsea Three offshore cable corridor	1.9	0.2	0.4	0	Potential anthropogenic debris
HOW03_ARCH_0085	Low	53 17.0483 N	01 45.8017 E	Hornsea Three offshore cable corridor	2.1	0.7	0.1	0	Potential anthropogenic debris



Basic description



Identification number	Archaeological potential	Position co		Area	Length (m)	Width (m)	Height (m)	Magnetometer (nT)	E
HOW03_ARCH_0086	Low	53 17.6785 N	01 46.3827 E	Hornsea Three offshore cable corridor	1.3	0.6	0.2	110.3	Potential anthropogenic debris
HOW03_ARCH_0087	Low	53 18.6586 N	01 46.8713 E	Hornsea Three offshore cable corridor	4	0.1	0.1	0	Potential anthropogenic debris
HOW03_ARCH_0088	Low	53 20.9088 N	01 47.0568 E	Hornsea Three offshore cable corridor	1.1	0.3	0.1	0	Potential anthropogenic debris
HOW03_ARCH_0089	Low	53 19.6660 N	01 47.5143 E	Hornsea Three offshore cable corridor	2.2	1.1	0.2	18.7	Potential anthropogenic debris
HOW03_ARCH_0090	Low	53 21.7273 N	01 47.5732 E	Hornsea Three offshore cable corridor	1.3	0.8	0.3	0	Potential anthropogenic debris
HOW03_ARCH_0091	Low	53 20.6870 N	01 47.6887 E	Hornsea Three offshore cable corridor	1.7	0.5	0.1	13.9	Potential anthropogenic debris
HOW03_ARCH_0092	Low	53 21.4196 N	01 47.8502 E	Hornsea Three offshore cable corridor	1.6	1.5	0.3	0	Potential anthropogenic debris
HOW03_ARCH_0093	Low	53 22.5803 N	01 47.8216 E	Hornsea Three offshore cable corridor	12.2	0.1	0.1	0	Potential anthropogenic debris
HOW03_ARCH_0094	Low	53 19.9014 N	01 47.9402 E	Hornsea Three offshore cable corridor	10.2	6.3	1.8	144.3	Potential anthropogenic debris
HOW03_ARCH_0095	Low	53 22.9036 N	01 48.0210 E	Hornsea Three offshore cable corridor	2.9	2.3	0.5	42.4	Potential anthropogenic debris
HOW03_ARCH_0096	Low	53 24.5196 N	01 48.0672 E	Hornsea Three offshore cable corridor	1.9	0.9	0.4	0	Potential anthropogenic debris
HOW03_ARCH_0097	Low	53 23.4883 N	01 48.2492 E	Hornsea Three offshore cable corridor	1.5	1.2	0.4	15.1	Potential anthropogenic debris
HOW03_ARCH_0098	Low	53 25.7052 N	01 48.2670 E	Hornsea Three offshore cable corridor	1	0.5	0.3	195.1	Potential anthropogenic debris
HOW03_ARCH_0099	Low	53 26.0301 N	01 48.8680 E	Hornsea Three offshore cable corridor	2.3	1.9	0.5	70.9	Potential anthropogenic debris
HOW03_ARCH_0100	Low	53 29.0208 N	01 52.0781 E	Hornsea Three offshore cable corridor	1.4	0.5	0.3	0	Potential anthropogenic debris
HOW03_ARCH_0101	Low	53 29.7415 N	01 56.5811 E	Hornsea Three offshore cable corridor	1.4	0.7	0.7	0	Potential anthropogenic debris
HOW03_ARCH_0102	Low	53 31.1886 N	02 01.2991 E	Hornsea Three offshore cable corridor	1	0.9	0.4	10.8	Potential anthropogenic debris
HOW03_ARCH_0103	Low	53 30.6804 N	02 02.1369 E	Hornsea Three offshore cable corridor	1.6	0.4	0.4	6.4	Potential anthropogenic debris



Basic description	





Identification number	Archaeological potential	Position co		Area	Length (m)	Width (m)	Height (m)	Magnetometer (nT)	
HOW03_ARCH_0104	Low	53 32.4222 N	02 03.5491 E	Hornsea Three offshore cable corridor	1.6	0.6	0.2	7.1	Potential anthropogenic debris
HOW03_ARCH_0117	Low	53 40.4267 N	02 16.2259 E	Hornsea Three offshore cable corridor	1.4	1.2	0.2	0	Potential anthropogenic debris
HOW03_ARCH_0118	Low	53 39.7577 N	02 17.0049 E	Hornsea Three offshore cable corridor	1.5	0.7	0.6	7	Potential anthropogenic debris
HOW03_ARCH_0119	Low	53 41.2096 N	02 18.0930 E	Hornsea Three offshore cable corridor	1.4	0.4	0.1	0	Potential anthropogenic debris
HOW03_ARCH_0120	Low	53 41.8938 N	02 18.3337 E	Hornsea Three offshore cable corridor	1.7	1.4	0.4	0	Potential anthropogenic debris
HOW03_ARCH_0121	Low	53 41.8943 N	02 18.3354 E	Hornsea Three offshore cable corridor	1.6	1.1	0.6	0	Potential anthropogenic debris
HOW03_ARCH_0122	High	53 49.6822 N	02 22.8551 E	Hornsea Three array area	22.9	13.5	0.9	0	Contact HOW03_ARCH_0122 has be significance. The contact was identified multibeam coverage, there is no assoc contact a measure 22.9 m by 13.5 m towards the edge of the data extents known. Although largely obscured by typical of that of a collapsed wreck. P wreck structure, are clearly visible to are also visible. Visible outlying debri (HOW03_ARCH_0130) approximatel 1900's and of steel construction.
HOW03_ARCH_0123	Medium	53 53.5975 N	02 26.4288 E	Hornsea Three array area	13.9	6.5	0.6	0	Contact HOW03_ARCH_0123 is a pr length and with a measurable height seabed disturbance. The contact is p potential anthropogenic origin. Furthe identity of the contact and any potent
HOW03_ARCH_0124	Medium	53 54.7215 N	02 24.5295 E	Hornsea Three array area	7.9	7.4	1.7	0	Contact HOW03_ARCH_0124 is an i by 7.4 m with visible linear features. S buried material and the presence of li Further investigation will be required potential archaeological significance.
HOW03_ARCH_0125	Medium	53 49.9768 N	02 40.5400 E	Hornsea Three array area	4.2	7.2	0.5	0	Contact HOW03_ARCH_0125 is a m m. The surface of the mound is irregu which suggests anthropogenic debris further buried material that may be of be required in order to establish the id significance.



Basic description
been identified as being of potential high archaeological ified in the sidescan dataset but falls outside the sociated magnetic anomaly. The visible extents of the m with a measurable height of 0.9 m. The contact lies ts and is partly cut off, although to what extent is not by shadow and incoherent the visible elements are Prominent linear and angular features, consistent with to the south east. Further curvilinear features and debris bris is minimal with only one piece tely 25 m to the northwest. The wreck is likely post
prominent linear, angular, feature measuring 13.9 m in nt of 0.6 m. To the north there is an area of possible potentially geological, however the form may indicate her investigation will be required in order to establish the ntial archaeological significance.
n incoherent area of potential seabed disturbance 7.9 m . Seabed disturbances can indicate buried or partially f linear features may indicate anthropogenic origin. d in order to establish the identity of the contact and any e.
mound 4.2 m by 7.2 m with a measurable height of 0.5 gular with possible partially buried material the form of ris. Mounds with visible potential debris can represent of archaeological significance. Further investigation will e identity of the contact and any potential archaeological





Identification number	Archaeological potential	Position co (ETR		Area	Length (m)	Width (m)	Height (m)	Magnetometer (nT)	
HOW03_ARCH_0126	Medium	53 46.4305 N	02 35.2794 E	Hornsea Three array area	11.9	3.7	0.7	0	Contact HOW04_ARCH_0126 is a p measurable height of 0.7 m. The con size may indicate potential anthropo order to establish the identity of the
HOW03_ARCH_0127	Medium	53 51.5920 N	02 32.0686 E	Hornsea Three array area	3.9	4.7	0.7	0	Contact HOW03_ARCH_0127 is a r m. The surface of the mound is irreg which suggests anthropogenic debri further buried material that may be of be required in order to establish the significance.
HOW03_ARCH_0128	Medium	53 55.0498 N	02 41.8624 E	Hornsea Three array area	7.3	4	0.9	0	Contact HOW03_ARCH_0128 is 7.3 The feature has a prominent linear esouthwest, to the north east the feat prominent linear element may indica required in order to establish the ide significance.
HOW03_ARCH_0129	Medium	53 50.4623 N	02 28.3049 E	Hornsea Three array area	13.8	7.9	1	0	Contact HOW03_ARCH_0129 is lar 1.0 m. Associated with the mound a of anthropogenic debris. A long shar rope/chain in midwater. Potentially r be of archaeological interest. Furthe identity of the contact and any poter
HOW03_ARCH_0130	Medium	53 49.6963 N	02 22.8310 E	Hornsea Three array area	8.3	2.1	0.2	0	Contact HOW03_ARCH_0130 is a c be a large piece of debris to one end of HOW_ARCH_0122 which is belie debris from the wreck. Further inves of the contact and any potential arch
HOW03_ARCH_0131	Medium	53 58.2142 N	02 14.5932 E	Hornsea Three array area	12.2	7.8	0.7	0	Contact HOW03_ARCH_0131 is an and what appears to be partially bur size of the contact may indicate anth Further investigation will be required potential archaeological significance
HOW03_ARCH_0132	Medium	53 56.7517 N	02 22.0206 E	Hornsea Three array area	9.3	7.1	0.5	0	Contact HOW03_ARCH_0132 is an interconnecting linear/curvilinear fea contact suggests likely anthropogen potential archaeological interest. Fu the identity of the contact and any p
HOW03_ARCH_0133	Low	53 46.4307 N	02 38.9824 E	Hornsea Three array area	6.9	3.2	0.8	0	Potential anthropogenic debris
HOW03_ARCH_0134	Low	53 56.4941 N	02 19.0981 E	Hornsea Three array area	5.8	2.5	0.5	0	Potential anthropogenic debris
HOW03_ARCH_0135	Low	53 46.8704 N	02 34.7285 E	Hornsea Three array area	3.9	2.6	0.6	0	Potential anthropogenic debris
HOW03_ARCH_0136	Low	53 56.8214 N	02 37.2060 E	Hornsea Three array area	7.4	3.4	0.8	0	Potential anthropogenic debris
HOW03_ARCH_0137	Low	53 47.1334 N	02 44.6701 E	Hornsea Three array area	2.2	1.4	0.6	0	Potential anthropogenic debris



Basic description

a prominent but incoherent feature 11.9 m by 3.7 m with a contact is potentially geological, however the form and pogenic origin. Further investigation will be required in the contact and any potential archaeological significance.

a mound 3.9 m by 4.7 m with a measurable height of 0.7 regular with possible partially buried material the form of abris. Mounds with visible potential debris can represent of archaeological significance. Further investigation will he identity of the contact and any potential archaeological

7.3 m by 4.0 m contact with a measurable height of 0.9 m. ar element up to which a mound has formed to the eature is irregular. Overall the form of the feature and the licate anthropogenic origin. Further investigation will be identity of the contact and any potential archaeological

large mound 9.1 m by 5.9 m with a measurable height of d are a number of curvilinear features, potentially indicative hadow is evident form the centre which usually indicates ly modern in origin such as snagged fishing gear but could ther investigation will be required in order to establish the tential archaeological significance.

a curvilinear feature 8.3 m in length with what appears to end. The contact lies approximately 25 m to the northwest elieved to be a steel wreck. It is likely the contact is outlying vestigation will be required in order to establish the identity irchaeological significance.

an incoherent area 12.2 m by 7.8 m of seabed disturbance buried material. The presence of linear features and this inthropogenic origin and potential archaeological interest. red in order to establish the identity of the contact and any nce.

an incoherent contact predominantly made up of three feature over an area 9.3 m by 7.1 m. The form of the enic origin, the uniqueness and the size may indicate Further investigation will be required in order to establish potential archaeological significance.



Identification number	Archaeological	Position co	ordinates	Area	Length (m)	Width (m)	Height (m)	Magnetometer (nT)	
	potential	(ETR	89)						
HOW03_ARCH_0138	Low	53 54.6106 N	02 23.2212 E	Hornsea Three array area	2.2	1.7	0.4	0	Potential anthropogenic debris
HOW03_ARCH_0139	Low	53 47.8990 N	02 43.2134 E	Hornsea Three array area	4.4	1.1	0.4	0	Potential anthropogenic debris
HOW03_ARCH_0140	Low	53 48.4179 N	02 42.1456 E	Hornsea Three array area	2.4	1.6	0.3	0	Potential anthropogenic debris
HOW03_ARCH_0141	Low	53 50.3309 N	02 43.8628 E	Hornsea Three array area	4.5	1.7	0.3	0	Potential anthropogenic debris
HOW03_ARCH_0142	Low	53 50.3299 N	02 43.8613 E	Hornsea Three array area	4	1.3	0.3	0	Potential anthropogenic debris
HOW03_ARCH_0143	Low	53 51.3374 N	02 41.9236 E	Hornsea Three array area	3.7	3	0.7	0	Potential anthropogenic debris
HOW03_ARCH_0144	Low	53 57.6951 N	02 29.4239 E	Hornsea Three array area	1	0.8	0.1	15.9	Potential anthropogenic debris
HOW03_ARCH_0145	Low	53 57.6288 N	02 30.9627 E	Hornsea Three array area	2.7	1.2	0.9	0	Potential anthropogenic debris
HOW03_ARCH_0146	Low	53 56.9061 N	02 32.2683 E	Hornsea Three array area	6.6	2.5	0.7	0	Potential anthropogenic debris
HOW03_ARCH_0147	Low	53 53.7714 N	02 41.3127 E	Hornsea Three array area	8.1	2.4	0.7	0	Potential anthropogenic debris
HOW03_ARCH_0148	Low	53 58.8075 N	02 34.2089 E	Hornsea Three array area	3.8	2.3	0.7	0	Potential anthropogenic debris
HOW03_ARCH_0149	Low	53 58.5679 N	02 34.6235 E	Hornsea Three array area	1.2	0.9	0.4	0	Potential anthropogenic debris
HOW03_ARCH_0150	Low	53 58.5706 N	02 34.6204 E	Hornsea Three array area	2.1	1.2	0.4	0	Potential anthropogenic debris
HOW03_ARCH_0151	Low	53 58.2391 N	02 35.4122 E	Hornsea Three array area	1.7	0.9	0.2	0	Potential anthropogenic debris
HOW03_ARCH_0152	Low	53 56.8184 N	02 39.6048 E	Hornsea Three array area	7.2	6.2	0.5	0	Potential anthropogenic debris
HOW03_ARCH_0153	Low	53 59.0551 N	02 39.2676 E	Hornsea Three array area	2.4	1.6	1	0	Potential anthropogenic debris
HOW03_ARCH_0154	Low	53 59.2723 N	02 37.5513 E	Hornsea Three array area	2.4	1.3	0.5	0	Potential anthropogenic debris
HOW03_ARCH_0155	Low	53 56.1247 N	02 34.9852 E	Hornsea Three array area	1.8	1.5	0.5	0	Potential anthropogenic debris
HOW03_ARCH_0156	Low	53 56.1030 N	02 34.9601 E	Hornsea Three array area	1.1	0.8	0.4	0	Potential anthropogenic debris
HOW03_ARCH_0157	Low	53 54.1846 N	02 32.1941 E	Hornsea Three array area	3.3	0.7	0.3	0	Potential anthropogenic debris
HOW03_ARCH_0158	Low	53 54.1835 N	02 32.1927 E	Hornsea Three array area	2	1	0.3	0	Potential anthropogenic debris
HOW03_ARCH_0159	Low	53 57.0228 N	02 35.0855 E	Hornsea Three array area	4	2.7	0.9	0	Potential anthropogenic debris
HOW03_ARCH_0160	Low	53 56.6174 N	02 34.5375 E	Hornsea Three array area	2.1	2.1	0.7	0	Potential anthropogenic debris
HOW03_ARCH_0161	Low	53 58.7797 N	02 37.7674 E	Hornsea Three array area	2.4	1.2	0.3	0	Potential anthropogenic debris
HOW03_ARCH_0162	Low	53 57.5289 N	02 32.3199 E	Hornsea Three array area	1.1	0.9	0.1	0	Potential anthropogenic debris
HOW03_ARCH_0163	Low	53 54.9015 N	02 29.6413 E	Hornsea Three array area	2.5	1	0.2	0	Potential anthropogenic debris
HOW03_ARCH_0164	Low	53 55.2846 N	02 26.5776 E	Hornsea Three array area	6.5	6.1	1	0	Potential anthropogenic debris
HOW03_ARCH_0165	Low	53 52.0289 N	02 21.7834 E	Hornsea Three array area	1.4	0.5	0.5	12.8	Potential anthropogenic debris
HOW03_ARCH_0166	Low	53 58.5686 N	02 36.2864 E	Hornsea Three array area	5.3	2.9	0.5	0	Potential anthropogenic debris



Basic description	
	_



Identification number	Archaeological	Position co	ordinates	Area	Length (m)	Width (m)	Height (m)	Magnetometer (nT)	
	potential	(ETR	89)						
HOW03_ARCH_0167	Low	53 56.0857 N	02 18.5040 E	Hornsea Three array area	3.7	2.8	0.8	0	Potential anthropogenic debris
HOW03_ARCH_0168	Low	53 51.9468 N	02 26.6527 E	Hornsea Three array area	7.1	3.2	0.6	0	Potential anthropogenic debris
HOW03_ARCH_0169	Low	53 48.9641 N	02 32.6370 E	Hornsea Three array area	1.2	0.5	0.3	0	Potential anthropogenic debris
HOW03_ARCH_0170	Low	53 48.9093 N	02 32.6734 E	Hornsea Three array area	1.8	0.9	0.4	0	Potential anthropogenic debris
HOW03_ARCH_0171	Low	53 45.8191 N	02 38.8710 E	Hornsea Three array area	1	0.6	0.2	13916.2	Potential anthropogenic debris
HOW03_ARCH_0172	Low	53 44.2053 N	02 46.4430 E	Hornsea Three array area	7.4	2.8	0.6	0	Potential anthropogenic debris
HOW03_ARCH_0173	Low	53 43.5703 N	02 40.7958 E	Hornsea Three array area	4.1	0.8	0.2	0	Potential anthropogenic debris
HOW03_ARCH_0174	Low	53 46.1201 N	02 40.8533 E	Hornsea Three array area	1.1	0.4	0.2	11.6	Potential anthropogenic debris
HOW03_ARCH_0175	Low	53 48.2259 N	02 43.8930 E	Hornsea Three array area	2.9	1.6	0.4	18.3	Potential anthropogenic debris
HOW03_ARCH_0176	Low	53 47.0035 N	02 40.9003 E	Hornsea Three array area	8.1	4.9	0.6	0	Potential anthropogenic debris
HOW03_ARCH_0177	Low	53 48.2292 N	02 39.2063 E	Hornsea Three array area	2.3	0.4	0.1	0	Potential anthropogenic debris
HOW03_ARCH_0178	Low	53 48.3659 N	02 39.3485 E	Hornsea Three array area	5.5	3.4	2.7	0	Potential anthropogenic debris
HOW03_ARCH_0179	Low	53 51.5357 N	02 43.9869 E	Hornsea Three array area	3	2.6	0.8	0	Potential anthropogenic debris
HOW03_ARCH_0180	Low	53 49.5901 N	02 37.5108 E	Hornsea Three array area	2.7	1.8	0.7	0	Potential anthropogenic debris
HOW03_ARCH_0181	Low	53 48.0435 N	02 37.6114 E	Hornsea Three array area	2.7	0.4	0.1	0	Potential anthropogenic debris
HOW03_ARCH_0182	Low	53 56.0399 N	02 42.5190 E	Hornsea Three array area	7.9	0.3	0.2	0	Potential anthropogenic debris
HOW03_ARCH_0183	Low	53 56.4866 N	02 41.6472 E	Hornsea Three array area	3.4	0.4	0.3	0	Potential anthropogenic debris
HOW03_ARCH_0184	Low	53 56.4895 N	02 41.6434 E	Hornsea Three array area	1.4	0.5	0.3	0	Potential anthropogenic debris
HOW03_ARCH_0185	Low	53 56.4890 N	02 41.6463 E	Hornsea Three array area	1.1	0.7	0.2	0	Potential anthropogenic debris
HOW03_ARCH_0186	Low	53 56.4848 N	02 41.6511 E	Hornsea Three array area	0.6	0.4	0.2	0	Potential anthropogenic debris
HOW03_ARCH_0187	Low	53 56.4871 N	02 41.6494 E	Hornsea Three array area	1.5	0.3	0.2	0	Potential anthropogenic debris
HOW03_ARCH_0188	Low	53 56.4860 N	02 41.6527 E	Hornsea Three array area	0.7	0.4	0.1	0	Potential anthropogenic debris
HOW03_ARCH_0189	Low	53 56.4830 N	02 41.6565 E	Hornsea Three array area	1.1	0.3	0.1	0	Potential anthropogenic debris
HOW03_ARCH_0190	Low	53 56.4823 N	02 41.6581 E	Hornsea Three array area	0.8	0.4	0.1	0	Potential anthropogenic debris
HOW03_ARCH_0191	Low	53 56.4835 N	02 41.6520 E	Hornsea Three array area	1.3	0.4	0.2	0	Potential anthropogenic debris
HOW03_ARCH_0192	Low	53 49.3274 N	02 34.7794 E	Hornsea Three array area	2.4	1.4	1.2	0	Potential anthropogenic debris
HOW03_ARCH_0193	Low	53 48.4033 N	02 33.3190 E	Hornsea Three array area	5.5	2.9	0.5	0	Potential anthropogenic debris
HOW03_ARCH_0194	Low	53 55.7069 N	02 36.8222 E	Hornsea Three array area	3.7	0.6	0.6	0	Potential anthropogenic debris
HOW03_ARCH_0195	Low	53 49.0125 N	02 30.5989 E	Hornsea Three array area	3.5	0.9	0.2	0	Potential anthropogenic debris



Basic description	
	_



Identification number	Archaeological	Position co	ordinates	Area	Length (m)	Width (m)	Height (m)	Magnetometer (nT)	
	potential	(ETR	89)						
HOW03_ARCH_0196	Low	53 56.4850 N	02 41.5495 E	Hornsea Three array area	4	2.1	0.8	0	Potential anthropogenic debris
HOW03_ARCH_0197	Low	53 54.5804 N	02 37.6579 E	Hornsea Three array area	1.3	0.7	0.5	0	Potential anthropogenic debris
HOW03_ARCH_0198	Low	53 57.2697 N	02 23.1214 E	Hornsea Three array area	2.2	0.6	0.8	0	Potential anthropogenic debris
HOW03_ARCH_0199	Low	53 44.8622 N	02 43.6146 E	Hornsea Three array area	8.9	4.2	0.5	0	Potential anthropogenic debris
HOW03_ARCH_0200	Low	53 57.3586 N	02 14.5799 E	Hornsea Three array area	2.2	0.8	0.4	0	Potential anthropogenic debris
HOW03_ARCH_0201	Low	53 49.3707 N	02 27.6779 E	Hornsea Three array area	2.9	2.8	0.7	0	Potential anthropogenic debris
HOW03_ARCH_0202	Low	53 45.6288 N	02 33.5300 E	Hornsea Three array area	5.6	1	0.2	0	Potential anthropogenic debris
HOW03_ARCH_0203	Low	53 49.5907 N	02 25.7806 E	Hornsea Three array area	2.1	0.9	1.3	0	Potential anthropogenic debris
HOW03_ARCH_0204	Low	53 50.2843 N	02 31.4740 E	Hornsea Three array area	0.9	0.4	0.2	13.4	Potential anthropogenic debris
HOW03_ARCH_0205	Low	53 44.0733 N	02 46.5183 E	Hornsea Three array area	3.4	1.9	0.8	0	Potential anthropogenic debris
HOW03_ARCH_0206	Low	53 48.3657 N	02 39.3476 E	Hornsea Three array area	4.4	2.1	0.3	0	Potential anthropogenic debris
HOW03_ARCH_0207	Low	53 48.2262 N	02 43.8888 E	Hornsea Three array area	0.8	0.5	0.9	18.3	Potential anthropogenic debris
HOW03_ARCH_0208	Low	53 50.5136 N	02 39.2793 E	Hornsea Three array area	9.2	2.7	0.6	0	Potential anthropogenic debris
HOW03_ARCH_0209	Low	53 57.7577 N	02 13.8946 E	Hornsea Three array area	4	2.2	2.2	0	Potential anthropogenic debris
HOW03_ARCH_0210	Low	53 57.4590 N	02 19.5108 E	Hornsea Three array area	8.7	6.1	2.8	0	Potential anthropogenic debris
HOW03_ARCH_0211	Low	53 55.9378 N	02 19.6737 E	Hornsea Three array area	0.8	0.4	0.5	15.4	Potential anthropogenic debris
HOW03_ARCH_0212	Low	53 54.6667 N	02 20.2343 E	Hornsea Three array area	2.7	0.9	1.3	0	Potential anthropogenic debris
HOW03_ARCH_0213	Low	53 57.6535 N	02 24.6230 E	Hornsea Three array area	6.2	3.2	0.6	0	Potential anthropogenic debris
HOW03_ARCH_0214	Low	53 53.2114 N	02 22.8961 E	Hornsea Three array area	3.7	1.4	1	0	Potential anthropogenic debris
HOW03_ARCH_0215	Low	53 55.5792 N	02 26.3934 E	Hornsea Three array area	4.8	3.4	0.4	0	Potential anthropogenic debris
HOW03_ARCH_0216	Low	53 54.2380 N	02 23.1692 E	Hornsea Three array area	1.2	0.8	0.1	429.8	Potential anthropogenic debris
HOW03_ARCH_0217	Low	53 55.2720 N	02 24.6876 E	Hornsea Three array area	5.9	2.5	0.7	0	Potential anthropogenic debris
HOW03_ARCH_0218	Low	53 52.5322 N	02 24.3012 E	Hornsea Three array area	1.6	0.4	0.2	0	Potential anthropogenic debris
HOW03_ARCH_0219	Low	53 52.5318 N	02 24.3019 E	Hornsea Three array area	1.1	0.6	0.4	0	Potential anthropogenic debris
HOW03_ARCH_0220	Low	53 57.5567 N	02 31.6633 E	Hornsea Three array area	3.6	0.9	0.6	36.5	Potential anthropogenic debris
HOW03_ARCH_0221	Low	53 57.5574 N	02 31.6596 E	Hornsea Three array area	1.5	0.9	1	36.5	Potential anthropogenic debris
HOW03_ARCH_0222	Low	53 55.9384 N	02 28.1537 E	Hornsea Three array area	4.6	3.5	0.2	0	Potential anthropogenic debris
HOW03_ARCH_0223	Low	53 53.0214 N	02 23.8705 E	Hornsea Three array area	2.9	0.7	0.4	0	Potential anthropogenic debris
HOW03_ARCH_0224	Low	53 52.8985 N	02 28.5457 E	Hornsea Three array area	1.5	0.9	0.3	51.5	Potential anthropogenic debris



Basic description	



Identification number	Archaeological potential	Position co (ETR		Area	Length (m)	Width (m)	Height (m)	Magnetometer (nT)	
HOW03_ARCH_0225	Low	53 55.8094 N	02 32.7110 E	Hornsea Three array area	4.1	1	0.2	0	Potential anthropogenic debris
HOW03_ARCH_0226	Low	53 57.7308 N	02 35.5549 E	Hornsea Three array area	1.7	1	1.1	0	Potential anthropogenic debris
HOW03_ARCH_0227	Low	53 51.8552 N	02 24.5742 E	Hornsea Three array area	3.6	1.2	0.3	0	Potential anthropogenic debris
HOW03_ARCH_0228	Low	53 56.1044 N	02 35.0590 E	Hornsea Three array area	1.3	0.7	0.1	2931.2	Potential anthropogenic debris
HOW03_ARCH_0229	Low	53 56.1229 N	02 34.9870 E	Hornsea Three array area	0.7	0.5	0.4	2931.2	Potential anthropogenic debris
HOW03_ARCH_0230	Low	53 56.1255 N	02 34.9622 E	Hornsea Three array area	1.1	0.4	0.3	2931.2	Potential anthropogenic debris
HOW03_ARCH_0231	Low	53 56.1015 N	02 34.9613 E	Hornsea Three array area	0.8	0.6	0.4	2931.2	Potential anthropogenic debris
HOW03_ARCH_0232	Low	53 51.1218 N	02 24.7219 E	Hornsea Three array area	5.8	3.5	0.3	0	Potential anthropogenic debris
HOW03_ARCH_0233	Low	53 57.2706 N	02 24.6449 E	Hornsea Three array area	1	0.8	0.1	32	Potential anthropogenic debris
HOW03_ARCH_0234	Low	53 56.1773 N	02 39.4112 E	Hornsea Three array area	1.2	0.7	0.7	0	Potential anthropogenic debris
HOW03_ARCH_0235	Low	53 57.3724 N	02 37.0734 E	Hornsea Three array area	2.8	0.3	0.3	0	Potential anthropogenic debris
HOW03_ARCH_0236	Low	53 54.6221 N	02 39.6528 E	Hornsea Three array area	1.2	0.3	0.1	0	Potential anthropogenic debris
HOW03_ARCH_0237	Low	53 53.3877 N	02 42.1432 E	Hornsea Three array area	1.8	0.5	0.2	0	Potential anthropogenic debris
HOW03_ARCH_0238	Low	53 53.7732 N	02 41.3131 E	Hornsea Three array area	3	0.8	0.5	0	Potential anthropogenic debris
HOW03_ARCH_0239	Low	53 57.8041 N	02 34.8278 E	Hornsea Three array area	1.5	0.6	0.7	0	Potential anthropogenic debris
HOW03_ARCH_0240	Low	53 51.6440 N	02 44.0668 E	Hornsea Three array area	1.3	0.7	0.1	0	Potential anthropogenic debris
HOW03_ARCH_0241	Low	53 51.6604 N	02 44.0549 E	Hornsea Three array area	9.7	4.5	0.5	0	Potential anthropogenic debris
HOW03_ARCH_0242	Low	53 57.6348 N	02 34.2013 E	Hornsea Three array area	1	0.3	0.3	0	Potential anthropogenic debris
HOW03_ARCH_0243	Low	53 59.1574 N	02 36.5247 E	Hornsea Three array area	0.9	0.4	0.3	12	Potential anthropogenic debris
HOW03_ARCH_0244	Low	53 59.4013 N	02 15.6535 E	Hornsea Three array area	9	7.3	4.2	0	Potential anthropogenic debris
HOW03_ARCH_0245	Medium	53 00.1817 N	01 17.1006 E	Hornsea Three offshore cable corridor	12.9	6.5	0.6	0	Contact HOW03_ARCH_0245 is a p suggests a mound with associated of measurable height of 0.6 m. Mounda indicate buried material of potential was identified. Further investigation contact and any potential archaeolo
HOW03_ARCH_0246	Low	53 46.7297 N	02 21.1443 E	Hornsea Three offshore cable corridor	3.2	3.1	0.59	N/A	Potential anthropogenic debris
HOW03_ARCH_0247	Low	53 48.2488 N	02 21.0093 E	Hornsea Three offshore cable corridor	5.9	4.1	1.39	N/A	Potential anthropogenic debris



Basic description
prominent but incoherent feature, the form of which debris. The feature measures 12.9 m by 6.5 m with a ds, particularly when associated with potential debris can anthropogenic origin. No associated magnetic anomaly m will be required in order to establish the identity of the ogical significance.





Identification number	Archaeological potential	Position co		Area	Length (m)	Width (m)	Height (m)	Magnetometer (nT)	
HOW03_ARCH_0248	Medium	53 48.1882 N	02 21.8558 E	Hornsea Three offshore cable corridor	17.1	8.3	1.32	N/A	Contact HOW03_ARCH_0248 is a p measurable height of 1.3 m. To the again to the south east. The promin- presence of the mound could indica interest. Further investigation will be and any potential archaeological sig
HOW03_ARCH_0249	Low	53 49.4494 N	02 21.3064 E	Hornsea Three offshore cable corridor	3.4	22.2	0.74	N/A	Potential anthropogenic debris
HOW03_ARCH_0250	Low	53 50.3813 N	02 20.3679 E	Hornsea Three offshore cable corridor	7.3	5.2	1.18	N/A	Potential anthropogenic debris
HOW03_ARCH_0251	Medium	53 50.5393 N	02 21.0649 E	Hornsea Three offshore cable corridor	2.7	12.4	0.56	N/A	Contact HOW03_ARCH_0251 is a li measurable height is 0.56 m. The fe contact likely represents anthropoge cannot be determined.
HOW03_ARCH_0252	Low	53 50.5400 N	02 20.6705 E	Hornsea Three offshore cable corridor	7.1	3.7	0.65	N/A	Potential anthropogenic debris
HOW03_ARCH_0253	Low	53 51.3797 N	02 20.4044 E	Hornsea Three offshore cable corridor	5.5	4.8	0.52	N/A	Potential anthropogenic debris
HOW03_ARCH_0254	Low	53 50.5687 N	02 20.1123 E	Hornsea Three offshore cable corridor	5.9	3.4	0.89	N/A	Potential anthropogenic debris
HOW03_ARCH_0255	Low	53 49.2998 N	02 20.8115 E	Hornsea Three offshore cable corridor	17.6	10.9	0.27	N/A	Potential anthropogenic debris
HOW03_ARCH_0256	Low	53 49.8908 N	02 21.0681 E	Hornsea Three offshore cable corridor	4.2	2.8	0.74	N/A	Potential anthropogenic debris
HOW03_ARCH_0257	Medium	53 47.9251 N	02 23.2928 E	Hornsea Three offshore cable corridor	17.8	9.4	0.4	N/A	Contact HOW03_ARCH_0257 is a s localised area of scour. Running nor contact is likely to be a boulder how buried anthropogenic material. Furth identity of the contact and any poter
HOW03_ARCH_0258	Medium	53 44.4978 N	02 24.3892 E	Hornsea Three offshore cable corridor	11.8	7.9	0.43	N/A	Contact HOW03_ARCH_0258 is two a measurable height of 0.4 m. The find quite prominent. Potentially boulders environment may indicate anthroposi order to establish the identity of the
HOW03_ARCH_0259	Medium	53 47.5327 N	02 27.1537 E	Hornsea Three offshore cable corridor	14.5	3.5	0.38	N/A	Contact HOW03_ARCH_0259 is a p and with a measurable height of 0.4 size may indicate anthropogenic orig establish the identity of the contact a



Basic description

a prominent round feature 6.0m by 5.6m with a ne south east is a 17.1 m by 5.7 m mound with scour, ninent contact is potentially a boulder, however the cate buried anthropogenic material of archaeological be required in order to establish the identity of the contact significance.

a linear feature 12.4 m in length and up to 2.7 m wide, the feature sits within a localised scour pit. The form of the ogenic material although the archaeological significance

a small but prominent feature 2.8 m by 3.1 m within a north east from the contact is a 13.7 m by 2.4 m ridge. The pwever the presence of a linear mound may indicate in ther investigation will be required in order to establish the tential archaeological significance.

two adjacent features measuring 11.8 m by 7.9 m and with e features are in an otherwise flat area of seabed and ers however the size, form and the surrounding bogenic origin. Further investigation will be required in the contact and any potential archaeological significance.

a prominent linear feature 14.5 m in length, 3.5 m wide 0.4 m. The prominence of the feature, the form and the origin. Further investigation will be required in order to ct and any potential archaeological significance.





Identification number	Archaeological potential	Position co (ETR		Area	Length (m)	Width (m)	Height (m)	Magnetometer (nT)	
HOW03_ARCH_0260	Medium	53 46.2763 N	02 28.1355 E	Hornsea Three offshore cable corridor	22.1	14.6	0.24	N/A	Contact HOW03_ARCH_0260 cove height of 0.2 m. The contact is made length. The features lie at 45° to oth feature. The overall form of the cont investigation will be required in orde potential archaeological significance
HOW03_ARCH_0261	Medium	53 45.6666 N	02 31.7193 E	Hornsea Three offshore cable corridor	13.1	2.9	0.3	N/A	Contact HOW03_ARCH_0261 is a c wide, the measurable height is 0.3 n indicate material of anthropogenic o establish the identity of the contact a
HOW03_ARCH_0262	Low	53 46.7218 N	02 28.4207 E	Hornsea Three offshore cable corridor	10.2	4.7	0.2	N/A	Potential anthropogenic debris
HOW03_ARCH_0263	Low	53 46.7246 N	02 28.3953 E	Hornsea Three offshore cable corridor	8.1	4.3	0.25	N/A	Potential anthropogenic debris
HOW03_ARCH_0277	Low	52° 58.804' N	1° 6.273' E	Hornsea Three offshore cable corridor	1.84	0.74	0.28	0	Potential anthropogenic debris
HOW03_ARCH_0279	Low	52° 58.766' N	1° 5.011' E	Hornsea Three offshore cable corridor	1.33	0.45	0.19	0	Potential anthropogenic debris
HOW03_ARCH_0281	Low	52° 58.756' N	1° 4.950' E	Hornsea Three offshore cable corridor	0.76	0.55	0.22	0	Potential anthropogenic debris
HOW03_ARCH_0282	Low	52° 58.723' N	1° 5.329' E	Hornsea Three offshore cable corridor	4.14	3.02	0.19	24.3	Potential anthropogenic debris
HOW03_ARCH_0283	Low	52° 58.695' N	1° 6.223' E	Hornsea Three offshore cable corridor	2.84	1.64	0.11	0	Potential anthropogenic debris
HOW03_ARCH_0285	Low	52° 58.675' N	1° 4.881' E	Hornsea Three offshore cable corridor	2.1	1.3	0.13	0	Potential anthropogenic debris
HOW03_ARCH_0286	Low	52° 58.664' N	1° 6.368' E	Hornsea Three offshore cable corridor	5.12	0.59	0.13	0	Potential anthropogenic debris
HOW03_ARCH_0287	Medium	52° 58.656' N	1° 6.273' E	Hornsea Three offshore cable corridor	9.93	8.37	0.64	0	Contact HOW03_ARCH_0287 is a p including two triangular depressions The contact covers an area 9.9 m by contact indicates anthropogenic orig establish the identity of the contact a
HOW03_ARCH_0288	Low	52° 58.650' N	1° 4.938' E	Hornsea Three offshore cable corridor	1.18	0.49	0.09	0	Potential anthropogenic debris
HOW03_ARCH_0289	Low	52° 58.623' N	1° 6.141' E	Hornsea Three offshore cable corridor	3.97	3.97	0.39	0	Potential anthropogenic debris
HOW03_ARCH_0290	Low	52° 58.615' N	1° 6.256' E	Hornsea Three offshore cable corridor	0.9	0.63	0.17	0	Potential anthropogenic debris



Basic description

overs an area 22.1 m by 14.6 m and has a measurable ade up of two parallel linear features approximately12 m in other natural features. To the east is a smaller, boulder like ontact may indicate anthropogenic origin. Further rder to establish the identity of the contact and any nce.

a crescent shaped feature 13.1 m in length and 2.9 m .3 m. Potentially geological in origin, the unusual form may ic origin. Further investigation will be required in order to and any potential archaeological significance.

a prominent feature comprising of multiple elements ons either side of a linear feature and curvilinear features. n by 9.4 m. The complexity and angular nature of the origin. Further investigation will be required in order to ct and any potential archaeological significance.



Identification number	Archaeological potential	Position co (ETR		Area	Length (m)	Width (m)	Height (m)	Magnetometer (nT)	I
HOW03_ARCH_0291	Low	52° 58.608' N	1° 6.311' E	Hornsea Three offshore cable corridor	1.45	0.84	0.1	0	Potential anthropogenic debris
HOW03_ARCH_0292	Low	52° 58.599' N	1° 6.331' E	Hornsea Three offshore cable corridor	0.58	0.58	0.06	14.37	Potential anthropogenic debris
HOW03_ARCH_0294	Low	52° 58.499' N	1° 5.275' E	Hornsea Three offshore cable corridor	2.48	1.89	0.47	0	Potential anthropogenic debris
HOW03_ARCH_0295	Low	52° 58.496' N	1° 5.285' E	Hornsea Three offshore cable corridor	2.91	0.31	0.07	0	Potential anthropogenic debris
HOW03_ARCH_0296	Low	52° 58.492' N	1° 5.301' E	Hornsea Three offshore cable corridor	5.05	0.4	0.05	0	Potential anthropogenic debris
HOW03_ARCH_0297	Low	52° 58.490' N	1° 5.313' E	Hornsea Three offshore cable corridor	4.04	0.65	0.1	0	Potential anthropogenic debris
HOW03_ARCH_0298	Low	52° 58.480' N	1° 5.565' E	Hornsea Three offshore cable corridor	4.28	2.15	0.29	0	Potential anthropogenic debris
HOW03_ARCH_0301	Low	52° 58.440' N	1° 6.495' E	Hornsea Three offshore cable corridor	2.12	1.39	0.25	0	Potential anthropogenic debris
HOW03_ARCH_0302	Low	52° 58.426' N	1° 6.588' E	Hornsea Three offshore cable corridor	3.94	1.04	0.44	0	Potential anthropogenic debris
HOW03_ARCH_0303	Low	52° 58.393' N	1° 6.020' E	Hornsea Three offshore cable corridor	1.29	0.99	0.47	9.1	Potential anthropogenic debris
HOW03_ARCH_0304	Low	52° 58.359' N	1° 7.457' E	Hornsea Three offshore cable corridor	1.37	0.6	0.36	45.71	Potential anthropogenic debris
HOW03_ARCH_0305	Low	52° 58.325' N	1° 6.576' E	Hornsea Three offshore cable corridor	5.11	1.57	0.45	0	Potential anthropogenic debris
HOW03_ARCH_0306	Low	52° 58.300' N	1° 6.735' E	Hornsea Three offshore cable corridor	2.77	0.33	0.19	0	Potential anthropogenic debris
HOW03_ARCH_0307	Low	52° 58.273' N	1° 6.907' E	Hornsea Three offshore cable corridor	1.83	1.07	0.31	30.4	Potential anthropogenic debris
HOW03_ARCH_0308	Low	52° 58.253' N	1° 5.273' E	Hornsea Three offshore cable corridor	1.54	0.83	0.18	37.9	Potential anthropogenic debris
HOW03_ARCH_0309	Low	52° 58.140' N	1° 5.891' E	Hornsea Three offshore cable corridor	3.51	1.53	0.15	172.45	Potential anthropogenic debris
HOW03_ARCH_0310	Low	52° 58.114' N	1° 6.150' E	Hornsea Three offshore cable corridor	2.01	1.43	0.22	157.39	Potential anthropogenic debris
HOW03_ARCH_0311	Low	52° 58.100' N	1° 6.297' E	Hornsea Three offshore cable corridor	1.4	0.36	0.26	8.29	Potential anthropogenic debris



Basic description	



Identification number	Archaeological potential	Position co (ETR		Area	Length (m)	Width (m)	Height (m)	Magnetometer (nT)	E
HOW03_ARCH_0312	Low	52° 58.073' N	1° 6.903' E	Hornsea Three offshore cable corridor	5.56	1.73	0.31	0	Potential anthropogenic debris
HOW03_ARCH_0313	Low	52° 58.063' N	1° 6.894' E	Hornsea Three offshore cable corridor	1.15	1.07	0.08	40.89	Potential anthropogenic debris
HOW03_ARCH_0314	Low	52° 58.062' N	1° 6.915' E	Hornsea Three offshore cable corridor	1.21	1.09	0.33	0	Potential anthropogenic debris
HOW03_ARCH_0315	Low	52° 58.053' N	1° 7.186' E	Hornsea Three offshore cable corridor	1.59	1.59	0.62	0	Potential anthropogenic debris
HOW03_ARCH_0316	Low	52° 58.015' N	1° 7.540' E	Hornsea Three offshore cable corridor	3.49	1.8	0.24	19.06	Potential anthropogenic debris
HOW03_ARCH_0317	Low	52° 58.004' N	1° 7.621' E	Hornsea Three offshore cable corridor	1.23	0.99	0.14	25.2	Potential anthropogenic debris
HOW03_ARCH_0318	Low	52° 57.998' N	1° 7.699' E	Hornsea Three offshore cable corridor	0.98	0.98	0.05	46.12	Potential anthropogenic debris
HOW03_ARCH_0319	Low	52° 57.942' N	1° 6.994' E	Hornsea Three offshore cable corridor	2.62	0.91	0.21	0	Potential anthropogenic debris
HOW03_ARCH_0320	Medium	52° 57.933' N	1° 7.649' E	Hornsea Three offshore cable corridor	2.57	0.63	0.23	913.69	Contact HOW03_ARCH_0320 is a fea height of 0.23 m. The feature shows n features. The contact has been assign associated magnetic anomaly of 913.0 establish the identity of the contact an
HOW03_ARCH_0322	Low	52° 57.891' N	1° 7.616' E	Hornsea Three offshore cable corridor	2.53	1.27	0.13	21.8	Potential anthropogenic debris
HOW03_ARCH_0324	Low	52° 57.747' N	1° 7.071' E	Hornsea Three offshore cable corridor	1.41	0.78	0.16	0	Potential anthropogenic debris
HOW03_ARCH_0325	Low	52° 57.722' N	1° 6.121' E	Hornsea Three offshore cable corridor	1.33	2.1	0.19	10.27	Potential anthropogenic debris
HOW03_ARCH_0326	Low	52° 57.695' N	1° 6.154' E	Hornsea Three offshore cable corridor	1.66	1.55	0.53	0	Potential anthropogenic debris
HOW03_ARCH_0327	Low	52° 57.600' N	1° 7.323' E	Hornsea Three offshore cable corridor	0.78	1.32	0.17	148	Potential anthropogenic debris
HOW03_ARCH_0329	Low	52° 57.442' N	1° 6.601' E	Hornsea Three offshore cable corridor	1.27	1.24	0.37	0	Potential anthropogenic debris



Basic description
feature measuring 2.57 m by 0.64 m with a measurable rs multiple elements including scour and potentially linear signed a medium potential rating due to the significant 13.69 nT. Further investigation will be required in order to and any potential archaeological significance.





Identification number	Archaeological potential	Position co		Area	Length (m)	Width (m)	Height (m)	Magnetometer (nT)	
HOW03_ARCH_0330	Medium	52° 57.239' N	1° 7.439' E	Hornsea Three offshore cable corridor	12.11	5.61	0.52	1225.51	Contact HOW03_ARCH_0330 mea MBES data as a lozenge shaped ar more in the way of potential features to the south. The contact, with a ma the remains of part of a wrecked ver be required in order to establish the significance.
HOW03_ARCH_0331	Medium	52° 57.209' N	1° 7.978' E	Hornsea Three offshore cable corridor	0.64	0.35	0.15	1123.59	Contact HOW03_ARCH_0331 is a s with a measurable height of 0.2 m. / there is visible scour towards the wa potential due to the associated mag
HOW03_ARCH_0332	High	52° 57.97' N	1° 7.989' E	Hornsea Three offshore cable corridor	113.54	40.18	1.26	0	Contact HOW03_ARCH_0332 has I significance. The contact was identi- there is no associated magnetic and close to both the shore and a wreck m by 40.2 m, with a measurable hei ensonified due to the proximity to th be quite collapsed with plates and s of debris is contained around the wr up to approximately 100 m away. Th of the wreck. The wreck is charted a The Rosalie was built in 1914 and w when it torpedoed by UB-11. The Re as built dimensions are 114.6 m by
HOW03_ARCH_0333	Medium	52° 57.069' N	1° 8.072' E	Hornsea Three offshore cable corridor	2.42	2.56	NA	0	Contact HOW03_ARCH_0333 is a p feature lies approximately 108 m to wreck of the Rosalie and is potentia required in order to establish the ide significance.
HOW03_ARCH_0335	Medium	52° 57.096' N	1° 7.920' E	Hornsea Three offshore cable corridor	3	1.9	NA	0	Contact HOW03_ARCH_0335 is a d by 1.9 m. The feature lies approxima possible wreck of the Rosalie and is be required in order to establish the significance.
HOW03_ARCH_0336	Medium	52° 57.221' N	1° 7.984' E	Hornsea Three offshore cable corridor	0.63	0.23	0.09	518.72	Contact HOW03_ARCH_0331 is a s with a measurable height of 0.1 m. contact has been assigned a mediu magnetic anomaly of 518.72 nT, wh archaeological interest. Further inve identity of the contact and any poter
HOW03_ARCH_0338	Medium	52° 57.887' N	1° 7.446' E	Hornsea Three offshore cable corridor	1.26	0.93	0.32	744.7	Contact_ARCH_0338 is a boulder li measurable height of 0.3 m. The fea potential rating due to the significan investigation will be required in orde potential archaeological significance



Basic description

easures 12.1 m by 5.6 m. The feature is identifiable in the anomaly. The SSS data, whilst still incoherent, shows res, a small boulder like feature lies approximately 10.0 m nagnetic anomaly of 1,225.51 nT, potentially represents vessel or a large piece of debris. Further investigation will ne identity of the contact and any potential archaeological

a small but prominent feature measuring 0.3 m by 0.4 m n. A feint curvilinear feature extends off to one end and water column. The contact has been assigned a medium agnetic anomaly of 1,123.59 nT.

as been identified as being of potential high archaeological ntified in the sidescan and multibeam datasets although anomaly likely due to the technicality of towing the fish so eck. The extents of the main area of wreck measure 113.5 height of 1.3 m. The whole of the wreck has not been the shore and the depth of water. The wreck appears to d structural elements having fallen outboard. The majority wreck, however a number of potential pieces of debris lay There is evidence of slight scour towards the northern end d and recorded by the UKHO as the Rosalie (Possibly). d was on passage from the Tyne to San Francisco in 1915 Rosalie anchored and later beached at Weybourne. The by 15.8 m with a draught of 7.3 m.

a prominent feature measuring 2.4 m by 2.6 m. The to the southeast of HOW03_ARCH_332, the possible tially dispersed debris. Further investigation will be identity of the contact and any potential archaeological

a cluster of features, some linear in form, measuring 3.0 m imately 75.0 m to the west of HOW03_ARCH_332, the I is potentially dispersed debris. Further investigation will he identity of the contact and any potential archaeological

a small but prominent feature measuring 0.6 m by 0.2 m n. There is visible scour towards the water column. The dium potential rating due to the significant associated which may indicate further buried material of ivestigation will be required in order to establish the tential archaeological significance.

r like feature measuring 1.3 m by 0.9 m and with a feature is unremarkable but has been assigned a medium ant associated magnetic anomaly of 744.7 nT. Further rder to establish the identity of the contact and any nce.





Identification number	Archaeological potential	Position co (ETR		Area	Length (m)	Width (m)	Height (m)	Magnetometer (nT)	
HOW03_ARCH_0339	Low	52° 58.285' N	1° 7.635' E	Hornsea Three offshore cable corridor	0.67	0.57	0.21	5.73	Potential anthropogenic debris
HOW03_ARCH_0340	Low	52° 58.190' N	1° 6.049' E	Hornsea Three offshore cable corridor	0.75	0.6	0.13	0	Potential anthropogenic debris
HOW03_ARCH_0341	Low	52° 58.158' N	1° 7.214' E	Hornsea Three offshore cable corridor	1.03	0.94	0.27	0	Potential anthropogenic debris
HOW03_ARCH_0342	Low	52° 58.041' N	1° 7.217' E	Hornsea Three offshore cable corridor	1.09	0.61	0.38	52.67	Potential anthropogenic debris
HOW03_ARCH_0343	Low	52° 58.070' N	1° 6.818' E	Hornsea Three offshore cable corridor	0.84	0.81	0.32	208.21	Potential anthropogenic debris
HOW03_ARCH_0344	Medium	52° 58.081' N	1° 6.713' E	Hornsea Three offshore cable corridor	0.5	0.66	0.31	566.35	Contact_ARCH_0338 is small featur height of 0.3 m. Two feint linear featur medium potential rating due to the si which may indicate further buried may will be required in order to establish archaeological significance.
HOW03_ARCH_0345	Low	52° 57.878' N	1° 5.882' E	Hornsea Three offshore cable corridor	0.83	0.93	0.26	10.19	Potential anthropogenic debris
HOW03_ARCH_0346	Low	52° 57.223' N	1° 7.285' E	Hornsea Three offshore cable corridor	1.87	0.36	0.24	104.83	Potential anthropogenic debris
HOW03_ARCH_0347	Low	52° 57.608' N	1° 7.970' E	Hornsea Three offshore cable corridor	0.59	0.27	0.04	5.59	Potential anthropogenic debris



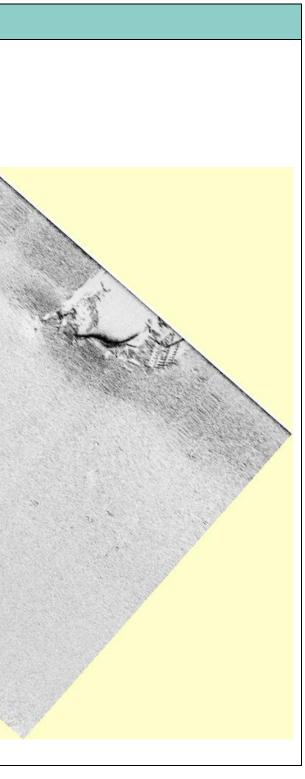
Basic description
ure measuring 0.5 m by 0.7 m and with a measurable atures may also be present. The has been assigned a significant associated magnetic anomaly of 566.35 nT, naterial of archaeological interest. Further investigation h the identity of the contact and any potential



Appendix C Wreck Sheets: High Potential Archaeological Anomalies

Position coordinates (ETR89) 53 49 6822 N, 02 22 8551 E Area Homsea Three array area Archaeological potential High Emergination of the sidescan dataset but is outside the multibeam coverage. Dimensions - 22.9 m by 13.5 m by 0.9 m. No associated magnetic anomaly. Contact was identified in the sidescan dataset but is outside the multibeam coverage. Build Type Unknown Construction Unknown Dimensions Unknown Shipyard Unknown Extent of survival Largely obscured by shadow and incoherent. The visible elements are typical of a collapsed wreck.			High po	tential contact HOW03_ARCH_012	
Geophysical survey dimensions and notes Dimensions - 22.9 m by 13.5 m by 0.9 m. No associated magnetic anomaly. Contact was identified in the sidescan dataset but is outside the multibeam coverage. Build Type Unknown Construction Unknown Dimensions Loss Cause Unknown Extent of survival Largely obscured by shadow and incoherent. The visible elements are typical of a collapsed wreck.		53 49.6822 N, 02 22.8551 E	Area	Hornsea Three array area	
No associated magnetic anomaly. Contact was identified in the sidescan dataset but is outside the multibeam coverage. Type Unknown Construction Unknown Dimensions Unknown Shipyard Unknown Extent of survival Largely obscured by shadow and incoherent. The visible elements are typical of a collapsed wreck.	Archaeological potential	High			
Build Construction Unknown, but probably steel hull. Dimensions Unknown Shipyard Unknown Loss Cause Unknown Extent of survival Largely obscured by shadow and incoherent. The visible elements are typical of a collapsed wreck.	Geophysical survey dimensions and notes	No associated magnetic anomaly. Contact was identified in the sidescan dataset but is outside the multibeam			
Build Dimensions Unknown Shipyard Unknown Loss Cause Unknown Extent of survival Largely obscured by shadow and incoherent. The visible elements are typical of a collapsed wreck.		Туре	Unknown		
Dimensions Unknown Shipyard Unknown Loss Cause Unknown Extent of survival Largely obscured by shadow and incoherent. The visible elements are typical of a collapsed wreck.		Construction	Unknown, but	probably steel hull.	
Loss Cause Unknown Extent of survival Largely obscured by shadow and incoherent. The visible elements are typical of a collapsed wreck. Image: type of the survival of the sur	Build	Dimensions	Unknown		
Extent of survival Largely obscured by shadow and incoherent. The visible elements are typical of a collapsed wreck. Image: type of ty		Shipyard	Unknown		
HOW03_ARCH_012	Loss	Cause	Unknown		
Cotact Location Coastine Costine Matine Archeeology Budy Area	Extent of survival	Largely obscured by shadow and incoherent. The visible elements are typical of a collapsed wreck.			
		HOW03_ARCH_012		Coastine Mathe Archaeology Study Area	










RPS

High potential contact HOW03_ARCH_0002							
Position coordinates (ETR89)	53 20.0913 N, 01 47.9507 E	Area	Hornsea Three offshore cable corridor				
Archaeological potential	High				I		
Geophysical survey dimensions and notes	Dimensions – 25.6 m by 5.6 m by 1 m. No associated magnetic anomaly.				1		
	Туре	Unknown			1		
Build	Construction	uction Unknown, but probably post 1900 steel hull.			1		
	Dimensions	Unknown			I		
	Shipyard	Unknown			I		
Loss	Cause	Unknown					
Extent of survival	Contact typical of that of a collapsed, fairly low lying wreck. In three distinct parts suggesting the condition is poor.			and the second of the second sec			
HOW03_ARCH_0002			Contact Location Coastine Maine Archaeology Study Area	Sidescan sonar			

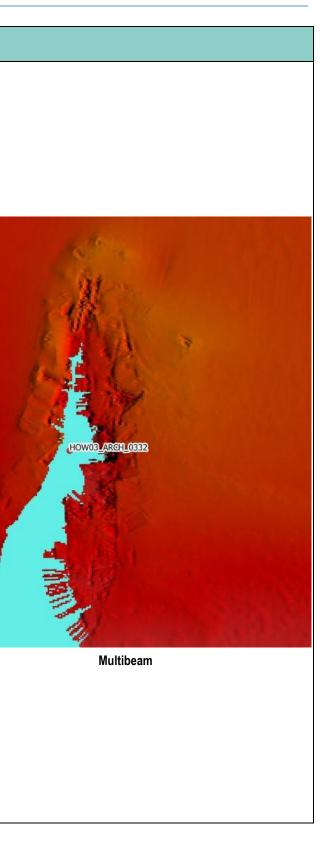








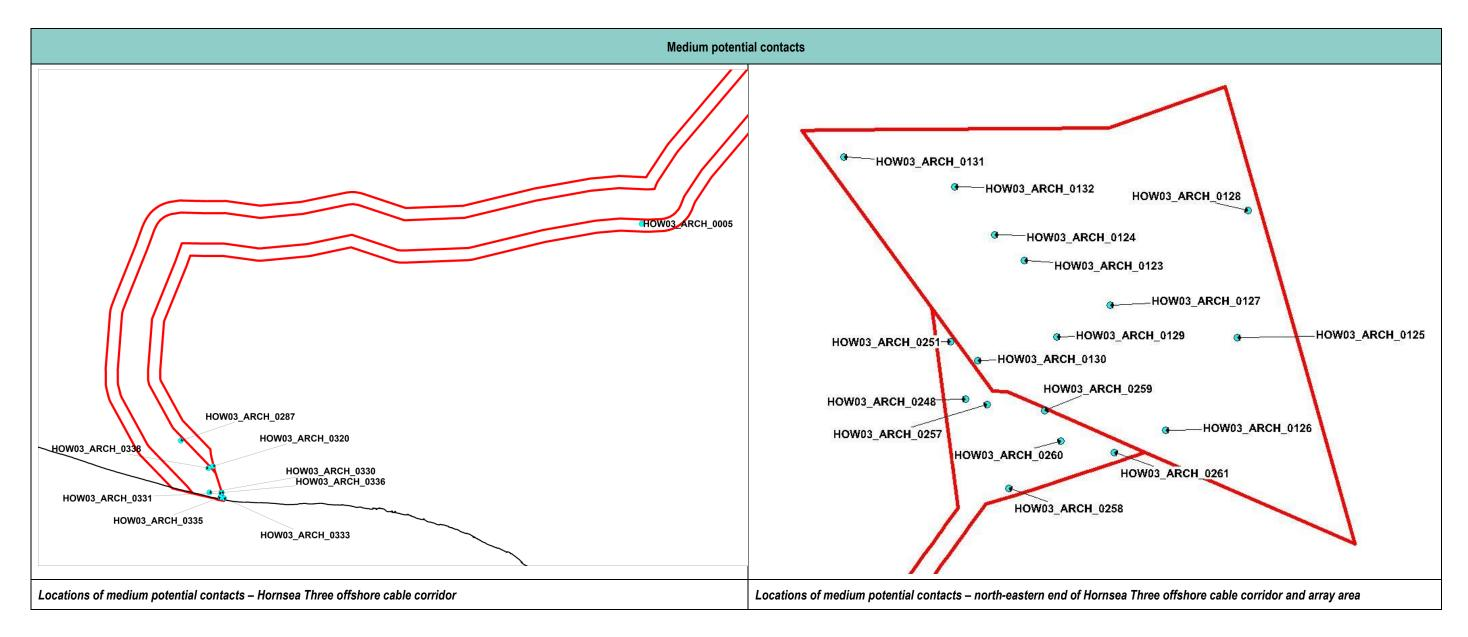








Appendix D Information Sheets: Medium Potential Archaeological Anomalies



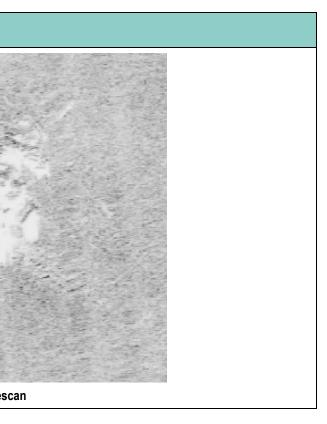






Medium potential contact HOW03_ARCH_0005		
Anomaly number	HOW03_ARCH_0005	
Location	Hornsea Three offshore cable corridor	
Position coordinates (ETR89)	53 03.8337 N, 01 27.2051 E	
Archaeological potential	Medium	
Measurements (m) 18.3 by 10.5 by 0.5 No associated magnetic anomaly		
		Sidesc

	Medium potential contact HOW03_AF	RCH_0123
Anomaly number	HOW03_ARCH_0123	13.373%
Location	Hornsea Three array area	17.12 ····
Position coordinates (ETR89)	53 53.5975 N, 02 26.4288 E	
Archaeological potential	Medium	and the second sec
Measurements (m) 13.9 by 6.5 by 0.6 No associated magnetic anomaly		
		Sidesc





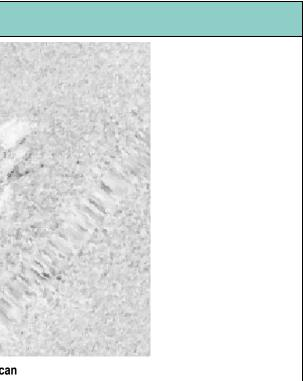


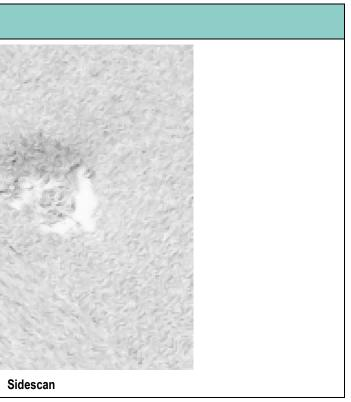


	l i i i i i i i i i i i i i i i i i i i	Medium potential contact HOW03_ARCH_0124
Anomaly number	HOW03_ARCH_0124	
Location	Hornsea Three array area	
Position coordinates (ETR89)	53 54.7215 N, 02 24.5295 E	
Archaeological potential	Medium	
Measurements (m) 7.9 by 7.4 by 1.7 No associated magnetic anomaly		
		Sides

	OW03_ARCH_0125	
Anomaly number	HOW03_ARCH_0125	
Location	Hornsea Three array area	
Position coordinates	53 49.9768 N, 02 40.5400 E	
(ETR89)	55 49.37 00 N, 02 40.5400 L	
Archaeological potential	Medium	a to the second and t
Measurements (m) 4.2 by 7.2 by 0.5		
No associated magnetic anomaly		
		Carl and the second
		and the second
		Cideoco







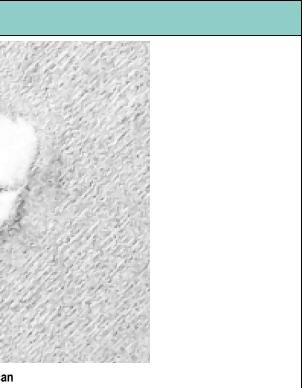




	Medium potential contact HOW03_ARC	CH_0126
Anomaly number	HOW03_ARCH_0126	
Location	Hornsea Three array area	
Position coordinates	53 46.4305 N, 02 35.2794 E	
(ETR89)		State Parts by a
Archaeological potential	Medium	and the second
Measurements (m) 11.9 by 3.7 by 0.7		The Start Start Start Start
No associated magnetic anomaly		
		and the second
		Construction of the second
		Sidesca

Medium potential contact HOW03_ARCH_0127		CH_0127
Anomaly number	HOW03_ARCH_0127	48781112 762
Location	Hornsea Three array area	1 3 4 M
Position coordinates (ETR89)	53 51.5920 N, 02 32.0686 E	
Archaeological potential	Medium	Contraction of the second
Measurements (m) 3.9 by 4.7by 0.7 No associated magnetic anomaly		Sidescar







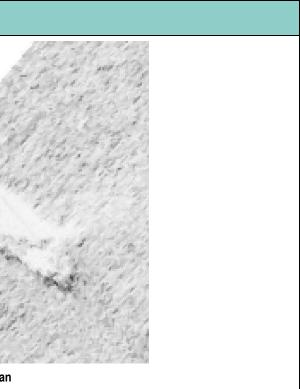




	Medium potential contact HOW03_ARC	CH_0128
Anomaly number	HOW03_ARCH_0128	
Location	Hornsea Three array area	
Position coordinates (ETR89)	53 55.0498 N, 02 41.8624 E	And
Archaeological potential	Medium	
Measurements (m) 7.3 by 4 by 0.9 No associated magnetic anomaly		Sidesca

	Medium p	otential contact HOW03_ARCH_0129
Anomaly number	HOW03_ARCH_0129	
Location	Hornsea Three array area	
Position coordinates (ETR89)	53 50.4623 N, 02 28.3049 E	
Archaeological potential	Medium	
Measurements (m) 13.8 by 7.9 by 1.0 No associated magnetic anomaly		
		Sidesc












	Medium potential contact HOW03_AR0	CH_0130
Anomaly number	HOW03_ARCH_0130	ALL THE STATE
Location	Hornsea Three array area	
Position coordinates	53 49.6963 N, 02 22.8310 E	
(ETR89)		
Archaeological potential	Medium	
Measurements (m) 8.3 by 2.1by 0.2		
No associated magnetic anomaly		
		Sideso

	Medium potential contact HOW03_AR	CH_0131
Anomaly number	HOW03_ARCH_0131	
Location	Hornsea Three array area	
Position coordinates	53 58.2142 N, 02 14.5932 E	
(ETR89)	55 50.2 142 N, 02 14.5502 L	
Archaeological potential	Medium	
Measurements (m) 12.2 by 7.8 by 0.7		
No associated magnetic anomaly		and the second second second
		and fait we also serve as the
		State Proventier and the
		Sidesca











	Medium potential contact HOW03_AR	CH_0132
Anomaly number	HOW03_ARCH_0132	
Location	Hornsea Three array area	
Position coordinates	53 56.7517 N, 02 22.0206 E	the state with the
(ETR89)	55 50.75 17 N, 02 22.0200 L	and the second
Archaeological potential	Medium	
Measurements (m) 9.3 by 7.1 by 0.5		and the second
No associated magnetic anomaly		
		(1) 是一些人的主义。
		and the second provide the
		Sidesca

	Medium potential contact HOW03_ARCH_	0248
Anomaly number	HOW03_ARCH_0248	
Location	Hornsea Three offshore cable corridor	
Position coordinates	53 48.1882 N, 02 21.8558 E	
(ETR89)		
Archaeological potential	Medium	How
Measurements (m) 17.1 by 8.3 by 1.32		
No associated magnetic anomaly		
		and the second
		Multibe











	Medium potential contact HOW03_A	RCH_0251
Anomaly number	HOW03_ARCH_0251	
Location	Hornsea Three offshore cable corridor	
Position coordinates	53 50.5393 N, 02 21.0649 E	a for an and
(ETR89)	55 50.5555 N, 02 21.0045 L	
Archaeological potential	Medium	
Measurements (m) 2.7 by 12.4 by 0.56		
No associated magnetic anomaly		
		and the second se
		and the second
		Multi

	Medium potential contact HOW03_ARC	CH_0257
Anomaly number	HOW03_ARCH_0257	
Location	Hornsea Three offshore cable corridor	And the second
Position coordinates (ETR89)	53 47.9251 N, 02 23.2928 E	
Archaeological potential	Medium	State of the
Measurements (m) 17.8 by 9.4 by 0.4 No associated magnetic anomaly		HOW03_AR
		Multibeam





am





Medium potential contact HOW03_ARCH_0258		
Anomaly number	HOW03_ARCH_0258	
Location	Hornsea Three offshore cable corridor	
Position coordinates (ETR89)	53 44.4978 N, 02 24.3892 E	
Archaeological potential	Medium	
Measurements (m) 11.8 by 7.9 by 0.43 No associated magnetic anomaly		LOWD3_ARCH_0258
		Multibeam

	Medium potent	tial contact HOW03_ARCH_0259
Anomaly number	HOW03_ARCH_0259	
Location	Hornsea Three offshore cable corridor	
Position coordinates (ETR89)	53 47.5327 N, 02 27.1537 E	
Archaeological potential	Medium	Howo3_ARCH_02
Measurements (m) 14.5 by 3.5 by 0.38 No associated magnetic anomaly		
		Multibea







	Medium potential contact HOW03_AR	CH_0260
Anomaly number	HOW03_ARCH_0260	
Location	Hornsea Three offshore cable corridor	
Position coordinates (ETR89)	53 46.2763 N, 02 28.1355 E	
Archaeological potential	Medium	HOW03_ARCH_02
Measurements (m) 22.1 by 14.6 by 0.24 No associated magnetic anomaly		
		Multibeam

	Medium potential contact HOW03_ARC	H_0261
Anomaly number	HOW03_ARCH_0261	
Location	Hornsea Three offshore cable corridor	the bar and the second s
Position coordinates	53 45.6666 N, 02 31.7193 E	and the second second second
(ETR89)	33 43.0000 N, 02 31.7 133 L	and the second
Archaeological potential	Medium	1 1 1 1 1 1 1 1 1 1 1 1 1 1 1 1 1 1 1
Measurements (m) 13.1 by 2.9 by 0.3		Howo
No associated magnetic anomaly		and the second
		the second s
		the second s
		and the second se
		Multibe












	Medium potential contact HOW03_ARCH_028	7
Anomaly number	HOW03_ARCH_0287	
Location	Hornsea Three offshore cable corridor	
Position coordinates	52° 58.656' N 1° 6.273' E	
(ETR89)		
Archaeological potential	Medium	
Measurements (m) 9.93 by 8.37 by 0.64.		
No associated magnetic anomaly.		
		Mul

	Medium potential contact HOW0	3_ARCH_0320
Anomaly number	HOW03_ARCH_0320	
Location	Hornsea Three offshore cable corridor	And a second
Position coordinates	52° 57.933' N 1° 7.649' E	
(ETR89)		
Archaeological potential	Medium	
Measurements (m) 2.57 by 0.63 by 0.23, associated with a magnetic anor	naly of 913.69 nT.	

Multibeam










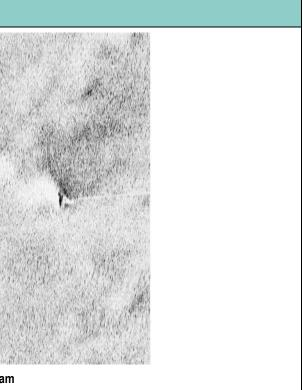


	Medium potential contact HOW03_ARCH_	_0330
Anomaly number	HOW03_ARCH_0330	
Location	Hornsea Three offshore cable corridor	
Position coordinates (ETR89)	52° 57.239' N 1° 7.439' E	
Archaeological potential	Medium	
Measurements (m) 12.11 by 5.61 by 0.52, associated with a magnetic anomaly	y of 1225.51 nT.	

	Medium potential contact HOW03_AR	CH_0331
Anomaly number	HOW03_ARCH_0331	
Location	Hornsea Three offshore cable corridor	
Position coordinates (ETR89)	52° 57.209' N 1° 7.978' E	
Archaeological potential	Medium	
Measurements (m) 0.64 b 0.35 by 0.15, associated with a magnetic anoma	ly of 1123.59 nT.	
		Multibe












	Medium pote	otential contact HOW03_ARCH_0333
Anomaly number	HOW03_ARCH_0333	
Location	Hornsea Three offshore cable corridor	
Position coordinates	52° 57.069' N 1° 8.072' E	
(ETR89)		
Archaeological potential	Medium	
Measurements (m) 2.42 by 2.56 by N/A.		
No associated magnetic anomaly.		
		Multibeam

	Medium potential contact HOW03_ARCH_	0335
Anomaly number	HOW03_ARCH_0335	a and the second sec
Location	Hornsea Three offshore cable corridor	
Position coordinates	52° 57.096' N 1° 7.920' E	
(ETR89)		HE OLD OUT AND A STATE
Archaeological potential	Medium	
Measurements (m) 3.0 by 0.23 by N/A.		a the second
No associated magnetic anomaly.		and to some the second s
		a state
		Multi





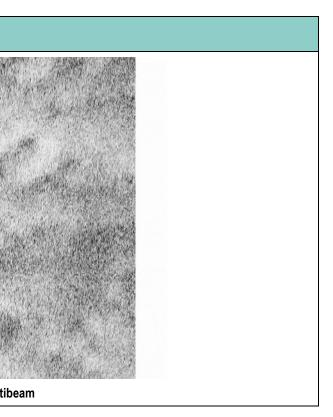





	Medium potential contact HOW03_ARC	H_0336
Anomaly number	HOW03_ARCH_0336	
Location	Hornsea Three offshore cable corridor	
Position coordinates	52° 57.221' N 1° 7.984' E	
(ETR89)		
Archaeological potential	Medium	
Measurements (m) 0.63 by 0.23 by 0.09, associated with a magnetic anomaly	y of 516.72 h1.	
		Mult

	Medium potential contact HOW03_ARCH_	_0338
Anomaly number	HOW03_ARCH_0338	
Location	Hornsea Three offshore cable corridor	
Position coordinates	52° 57 887' N 1° 7 446' F	
(ETR89)		product of the product of the
Archaeological potential	Medium	
Measurements (m) 1.26 by 0.93 by 0.32, associated with a magnetic anomaly	of 744.7 nT.	An and the second second
		the total and the second s
		Sector Sector
		Multiba
	on Hornsea Three offshore cable corridor on coordinates 52° 57.887' N 1° 7.446' E	Multibe









Appendix E Gazetteer of Magnetic Anomalies

Table E.1: Gazetteer of magnetic anomalies.

Identification number	Latitude	Longitude	Area	MAG (nT)	Basic description
HOW03_ARCH_MAG_0005 ª	53 28.8352 N	01 52.2368 E	Hornsea Three offshore cable corridor	2604.2	Asymmetric dipole
HOW03_ARCH_MAG_0009 ª	53 04.6664 N	01 27.8468 E	Hornsea Three offshore cable corridor	1039.3	Negative monopole
HOW03_ARCH_MAG_0011 ª	53 05.6993 N	01 28.9939 E	Hornsea Three offshore cable corridor	802.1	Positive monopole
HOW03_ARCH_MAG_0013 ª	53 12.0687 N	01 39.6299 E	Hornsea Three offshore cable corridor	622.3	Asymmetric dipole
HOW03_ARCH_MAG_0014 ª	53 03.9459 N	01 26.8122 E	Hornsea Three offshore cable corridor	598.8	Asymmetric dipole
HOW03_ARCH_MAG_0016 ª	53 23.6270 N	01 48.9818 E	Hornsea Three offshore cable corridor	539.9	Positive monopole
HOW03_ARCH_MAG_0017 ª	53 05.9859 N	01 31.0148 E	Hornsea Three offshore cable corridor	519.1	Positive monopole
HOW03_ARCH_MAG_0019	53 05.3749 N	01 29.5463 E	Hornsea Three offshore cable corridor	475.1	Asymmetric dipole
HOW03_ARCH_MAG_0021	53 03.7768 N	01 26.4554 E	Hornsea Three offshore cable corridor	470.7	Negative monopole
HOW03_ARCH_MAG_0026	53 07.9269 N	01 33.7566 E	Hornsea Three offshore cable corridor	402.5	Negative monopole
HOW03_ARCH_MAG_0027	53 28.8510 N	01 52.2053 E	Hornsea Three offshore cable corridor	400.5	Negative monopole
HOW03_ARCH_MAG_0033	53 04.3046 N	01 27.1166 E	Hornsea Three offshore cable corridor	344.5	Dipole
HOW03_ARCH_MAG_0034	53 19.8587 N	01 47.0393 E	Hornsea Three offshore cable corridor	344.3	Dipole
HOW03_ARCH_MAG_0037	53 04.5405 N	01 26.8262 E	Hornsea Three offshore cable corridor	338.2	Dipole
HOW03_ARCH_MAG_0038	53 20.1787 N	01 47.9091 E	Hornsea Three offshore cable corridor	335.5	Asymmetric dipole
HOW03_ARCH_MAG_0042	53 40.5021 N	02 16.2873 E	Hornsea Three offshore cable corridor	329.9	Asymmetric dipole
HOW03_ARCH_MAG_0045	53 05.9805 N	01 31.0066 E	Hornsea Three offshore cable corridor	316.7	Positive monopole
HOW03_ARCH_MAG_0049	53 04.1651 N	01 27.2412 E	Hornsea Three offshore cable corridor	285.1	Asymmetric dipole
HOW03_ARCH_MAG_0051	53 30.4225 N	02 00.2013 E	Hornsea Three offshore cable corridor	280.6	Negative monopole
HOW03_ARCH_MAG_0054	53 04.1004 N	01 27.1803 E	Hornsea Three offshore cable corridor	279.2	Negative monopole
HOW03_ARCH_MAG_0056	53 06.1522 N	01 30.7580 E	Hornsea Three offshore cable corridor	270.9	Asymmetric dipole
HOW03_ARCH_MAG_0059	53 25.3772 N	01 49.3831 E	Hornsea Three offshore cable corridor	260.3	Positive monopole
HOW03_ARCH_MAG_0060	53 05.7227 N	01 29.0009 E	Hornsea Three offshore cable corridor	252.6	Asymmetric dipole
HOW03_ARCH_MAG_0063	53 24.5191 N	01 48.6242 E	Hornsea Three offshore cable corridor	232.6	Asymmetric dipole
HOW03_ARCH_MAG_0064	53 21.3230 N	01 47.5705 E	Hornsea Three offshore cable corridor	227.5	Asymmetric dipole
HOW03_ARCH_MAG_0065	53 21.6018 N	01 48.4708 E	Hornsea Three offshore cable corridor	221	Asymmetric dipole







Identification number	Latitude	Longitude	Area	MAG (nT)	Basic description
HOW03_ARCH_MAG_0066	53 04.8746 N	01 28.9491 E	Hornsea Three offshore cable corridor	220.1	Positive monopole
HOW03_ARCH_MAG_0067	53 04.1934 N	01 28.7605 E	Hornsea Three offshore cable corridor	219.1	Complex anomaly
HOW03_ARCH_MAG_0075	53 08.0632 N	01 33.2936 E	Hornsea Three offshore cable corridor	200.2	Positive monopole
HOW03_ARCH_MAG_0076	53 05.5867 N	01 29.0063 E	Hornsea Three offshore cable corridor	197.6	Asymmetric dipole
HOW03_ARCH_MAG_0077	53 27.2081 N	01 49.1723 E	Hornsea Three offshore cable corridor	196.8	Asymmetric dipole
HOW03_ARCH_MAG_0081	53 27.3306 N	01 48.9897 E	Hornsea Three offshore cable corridor	187	Asymmetric dipole
HOW03_ARCH_MAG_0089	53 21.0629 N	01 48.1405 E	Hornsea Three offshore cable corridor	174.9	Asymmetric dipole
HOW03_ARCH_MAG_0091	53 25.8921 N	01 48.5651 E	Hornsea Three offshore cable corridor	172.9	Asymmetric dipole
HOW03_ARCH_MAG_0092	53 12.8783 N	01 40.2237 E	Hornsea Three offshore cable corridor	171.3	Asymmetric dipole
HOW03_ARCH_MAG_0095	53 29.6839 N	01 55.1800 E	Hornsea Three offshore cable corridor	167.6	Asymmetric dipole
HOW03_ARCH_MAG_0096	53 05.7014 N	01 30.4327 E	Hornsea Three offshore cable corridor	166.4	Negative monopole
HOW03_ARCH_MAG_0097	53 07.9285 N	01 33.7590 E	Hornsea Three offshore cable corridor	163.2	Asymmetric dipole
HOW03_ARCH_MAG_0099	53 04.2881 N	01 27.3803 E	Hornsea Three offshore cable corridor	160.4	Negative monopole
HOW03_ARCH_MAG_0101	53 06.3821 N	01 30.2328 E	Hornsea Three offshore cable corridor	160.2	Positive monopole
HOW03_ARCH_MAG_0103	53 17.1602 N	01 46.1902 E	Hornsea Three offshore cable corridor	156.5	Negative monopole
HOW03_ARCH_MAG_0104	53 14.0394 N	01 43.1194 E	Hornsea Three offshore cable corridor	155.6	Asymmetric dipole
HOW03_ARCH_MAG_0105	53 39.9874 N	02 16.0521 E	Hornsea Three offshore cable corridor	155.5	Asymmetric dipole
HOW03_ARCH_MAG_0106	53 25.5970 N	01 48.1810 E	Hornsea Three offshore cable corridor	154.9	Asymmetric dipole
HOW03_ARCH_MAG_0107	53 07.0823 N	01 32.4881 E	Hornsea Three offshore cable corridor	154.6	Asymmetric dipole
HOW03_ARCH_MAG_0109	53 03.8939 N	01 26.4350 E	Hornsea Three offshore cable corridor	152.8	Negative monopole
HOW03_ARCH_MAG_0116	53 19.8509 N	01 47.9012 E	Hornsea Three offshore cable corridor	147.1	Asymmetric dipole
HOW03_ARCH_MAG_0118	53 23.0856 N	01 48.4939 E	Hornsea Three offshore cable corridor	145.5	Asymmetric dipole
HOW03_ARCH_MAG_0123	53 04.6758 N	01 27.3585 E	Hornsea Three offshore cable corridor	141.4	Positive monopole
HOW03_ARCH_MAG_0124	53 24.5762 N	01 48.2986 E	Hornsea Three offshore cable corridor	141.2	Asymmetric dipole
HOW03_ARCH_MAG_0126	53 07.7038 N	01 32.2174 E	Hornsea Three offshore cable corridor	138	Positive monopole
HOW03_ARCH_MAG_0127	53 08.9375 N	01 34.0091 E	Hornsea Three offshore cable corridor	136.4	Asymmetric dipole
IOW03_ARCH_MAG_0128	53 10.2751 N	01 36.0976 E	Hornsea Three offshore cable corridor	136	Asymmetric dipole
HOW03_ARCH_MAG_0129	53 21.5018 N	01 47.6288 E	Hornsea Three offshore cable corridor	133.6	Negative monopole
HOW03_ARCH_MAG_0133	53 04.7328 N	01 27.8952 E	Hornsea Three offshore cable corridor	130.5	Negative monopole
HOW03_ARCH_MAG_0134	53 28.1788 N	01 50.2088 E	Hornsea Three offshore cable corridor	130.5	Asymmetric dipole







Identification number	Latitude	Longitude	Area	MAG (nT)	Basic description
HOW03_ARCH_MAG_0135	53 24.1010 N	01 48.9665 E	Hornsea Three offshore cable corridor	129.5	Asymmetric dipole
HOW03_ARCH_MAG_0138	53 25.2367 N	01 48.2760 E	Hornsea Three offshore cable corridor	126.9	Asymmetric dipole
HOW03_ARCH_MAG_0142	53 20.2232 N	01 47.6551 E	Hornsea Three offshore cable corridor	123.9	Positive monopole
HOW03_ARCH_MAG_0143	53 25.9027 N	01 48.6259 E	Hornsea Three offshore cable corridor	123.3	Asymmetric dipole
HOW03_ARCH_MAG_0147	53 41.5808 N	02 19.2504 E	Hornsea Three offshore cable corridor	121.2	Asymmetric dipole
HOW03_ARCH_MAG_0150	53 24.8383 N	01 48.9034 E	Hornsea Three offshore cable corridor	120.1	Asymmetric dipole
HOW03_ARCH_MAG_0152	53 12.8963 N	01 40.3508 E	Hornsea Three offshore cable corridor	119.8	Asymmetric dipole
HOW03_ARCH_MAG_0153	53 05.2403 N	01 28.5164 E	Hornsea Three offshore cable corridor	119.4	Positive monopole
HOW03_ARCH_MAG_0156	53 04.1071 N	01 26.5198 E	Hornsea Three offshore cable corridor	118.1	Positive monopole
HOW03_ARCH_MAG_0161	53 19.4279 N	01 46.5674 E	Hornsea Three offshore cable corridor	115.1	Asymmetric dipole
HOW03_ARCH_MAG_0162	53 04.0908 N	01 27.1520 E	Hornsea Three offshore cable corridor	115	Asymmetric dipole
HOW03_ARCH_MAG_0163	53 05.3005 N	01 28.9171 E	Hornsea Three offshore cable corridor	115	Positive monopole
HOW03_ARCH_MAG_0165	53 04.0571 N	01 26.5810 E	Hornsea Three offshore cable corridor	112.9	Positive monopole
HOW03_ARCH_MAG_0167	53 24.7492 N	01 48.5432 E	Hornsea Three offshore cable corridor	111.5	Positive monopole
HOW03_ARCH_MAG_0169	53 22.1260 N	01 47.5855 E	Hornsea Three offshore cable corridor	110.6	Asymmetric dipole
HOW03_ARCH_MAG_0173	53 04.2338 N	01 26.9060 E	Hornsea Three offshore cable corridor	108.7	Negative monopole
HOW03_ARCH_MAG_0178	53 05.7256 N	01 29.0051 E	Hornsea Three offshore cable corridor	106.5	Positive monopole
HOW03_ARCH_MAG_0179	53 04.8744 N	01 28.0763 E	Hornsea Three offshore cable corridor	105	Asymmetric dipole
HOW03_ARCH_MAG_0180	53 05.6721 N	01 29.2698 E	Hornsea Three offshore cable corridor	104.7	Asymmetric dipole
HOW03_ARCH_MAG_0181	53 22.1895 N	01 47.6056 E	Hornsea Three offshore cable corridor	104.2	Positive monopole
HOW03_ARCH_MAG_0185	53 33.1368 N	02 03.3866 E	Hornsea Three offshore cable corridor	102.2	Positive monopole
HOW03_ARCH_MAG_0191	52° 57.156' N	1° 7.936' E	Hornsea Three offshore cable corridor	300.18	Dipole
HOW03_ARCH_MAG_0192	52° 57.172' N	1° 7.991' E	Hornsea Three offshore cable corridor	262.89	Dipole
HOW03_ARCH_MAG_0193	52° 57.172' N	1° 7.744' E	Hornsea Three offshore cable corridor	123.56	Dipole
HOW03_ARCH_MAG_0195	52° 57.250' N	1° 7.602' E	Hornsea Three offshore cable corridor	123.68	Dipole
HOW03_ARCH_MAG_0196	52° 57.282' N	1° 7.174' E	Hornsea Three offshore cable corridor	124.76	Dipole
HOW03_ARCH_MAG_0198	52° 57.346' N	1° 7.661' E	Hornsea Three offshore cable corridor	277.24	Dipole
HOW03_ARCH_MAG_0199	52° 57.399' N	1° 7.482' E	Hornsea Three offshore cable corridor	159.2	Dipole
IOW03_ARCH_MAG_0200	52° 57.539' N	1° 7.014' E	Hornsea Three offshore cable corridor	594.19	Dipole
HOW03_ARCH_MAG_0201	52° 57.703' N	1° 6.330' E	Hornsea Three offshore cable corridor	294.47	Dipole







Identification number	Latitude	Longitude	Area	MAG (nT)	Basic description
HOW03_ARCH_MAG_0203	52° 57.923' N	1° 7.519' E	Hornsea Three offshore cable corridor	161.72	Dipole
HOW03_ARCH_MAG_0204	52° 58.134' N	1° 7.359' E	Hornsea Three offshore cable corridor	201.27	Dipole
HOW03_ARCH_MAG_0205	52° 58.140' N	1° 7.286' E	Hornsea Three offshore cable corridor	148.25	Dipole
HOW03_ARCH_MAG_0206	52° 58.122' N	1° 6.073' E	Hornsea Three offshore cable corridor	114.56	Dipole
HOW03_ARCH_MAG_0209	52° 57.169' N	1° 7.893' E	Hornsea Three offshore cable corridor	130.2	Dipole



