

Environmental Statement: Volume 2, Chapter 3 - Fish and Shellfish Ecology

Date: May 2018



Offshore Wind Farm

PINS Document Reference: A6.2.3 APFP Regulation 5(2)(a)





Environmental Impact Assessment

Environmental Statement

Volume 2

Chapter 3 – Fish and Shellfish Ecology

Liability

This report has been prepared by RPS, with all reasonable skill, care and diligence within the terms of their contracts with Orsted Power (UK) Ltd.

Report Number: A6.2.3

Version: Final

Date: May 2018

This report is also downloadable from the Hornsea Project Three offshore wind farm website at: www.hornseaproject3.co.uk

Ørsted	
5 Howick Place,	Prepared by: RPS
London, SW1P 1WG	Checked by: Jennifer Brack
© Orsted Power (UK) 2018., All rights reserved	Accepted by: Stuart Livesey
Front cover picture: Kite surfer near UK offshore wind farm © Orsted Hornsea Project Three (UK) Ltd., 2018.	Approved by: Stuart Livesey





Hornsea 3

Table of Contents

3. Fish	3. Fish and Shellfish Ecology1		
3.1	Introduction	1	
3.2	Purpose of this chapter	1	
3.3	Study area	1	
3.4	Planning policy context	4	
3.5	Consultation	7	
3.6	Methodology to inform the baseline	11	
3.7	Baseline environment	14	
3.8	Key parameters for assessment	23	
3.9	Impact assessment methodology		
3.10	Measures adopted as part of Hornsea Three		
3.11	Assessment of significance		
3.12	Cumulative Effect Assessment methodology	70	
3.13	Cumulative Effect Assessment	81	
3.14	Transboundary effects		
3.15	Inter-related effects		
3.16	Conclusion and summary	102	
3.17	References		

List of Tables

Table 3.1:	Summary of NPS EN-3 policy relevant to fish and shellfish ecology and consideration of the Hornsea Three assessment
Table 3.2:	Summary of NPS EN-1 policy relevant to fish and shellfish ecology and consideration of the Hornsea Three assessment
Table 3.3	Summary of NPS EN-3 policy on decision making with regard to fish and shellfish ecology and consideration in the Hornsea Three assessment
Table 3.4:	East Marine Plan Policies of relevance to fish and shellfish ecology
Table 3.5:	Summary of the Marine Strategy Framework Directive's (MSFD) high level descriptors of Good Environmental Status (GES) relevant to fish and shellfish ecology and consideration in the Hornsea Three assessment
Table 3.6:	Summary of key consultation issues raised during consultation activities undertaken for Hornsea Three relevant to fish and shellfish ecology
Table 3.7:	Summary of key desktop reports
Table 3.8:	Summary of survey data collected across the former Zone and the site specific surveys
Table 3.9:	Summary of spawning and nursery habitats within the Hornsea Three and southern North Sea fish and shellfish study areas from data presented in Coull et al. (1998), Ellis et al. (2010), Rogers et al. (1998), ERM (2012) and surveys across the former Hornsea Zone. Note: Distances should be

	interpreted with caution as boundaries drawn by Cou considered guidelines rather than definitive boundarie Technical Report).
Table 3.10:	Fish and Shellfish Valued Ecological Receptors (VEF shellfish study area and their value/importance within area.
Table 3.11:	Maximum design scenario considered for the assess ecology.
Table 3.12:	Impacts scoped out of the assessment for fish and sh
Table 3.13:	Definition of terms relating to the sensitivity of the rec
Table 3.14:	Definition of terms relating to the magnitude of an imp
Table 3.15:	Matrix used for the assessment of the significance of
Table 3.16:	Designed-in measures adopted as part of Hornsea T
Table 3.17:	Criteria for onset of injury in fish due to piling operation
	presented as sound pressure even for fish without sw exist
Table 3.18:	Summary of the maximum and mean ranges for reco
	location in the NW corner of the Hornsea Three array
	calculated for the average hammer energy). Full resu
	volume 4, annex 3.1: Subsea Noise Technical Repor
Table 3.19:	Summary of the maximum and mean range for TTS i
	and most likely maximum hammer energy. Note: TTS
T	2,000 kJ and 1,250 kJ, were not modelled.
Table 3.20:	Potential risk for the onset of behavioural effects in fis
Table 3.21:	Average magnetic fields (μ T) generated for AC and E cable (assuming cable burial to a depth of 1 m; source
Table 3.22:	List of other projects and plans considered within the
Table 3.23:	Maximum design scenario considered for the assess shellfish ecology
Table 3.24:	Cumulative temporary habitat loss for Hornsea Three assessment within a representative 50 km buffer of H
Table 3.25:	Cumulative piling durations for Hornsea Three and of
10010 0.20.	km buffer of Hornsea Three
Table 3.26:	Cumulative long term habitat loss for Hornsea Three
	assessment within a representative 50 km buffer of H
Table 3.27:	Cumulative habitat creation for Hornsea Three and o
	within a representative 50 km buffer of Hornsea Thre
Table 3.28:	Cumulative EMF for Hornsea Three and offshore win
	representative 50 km buffer of Hornsea Three
Table 3.29:	Summary of potential environment effects, mitigation



ull et al. (1998) and Ellis et al. (2010) should be ries (see volume 5, annex 3.1: Fish and Shellfish
Rs) within the southern North Sea fish and in the Hornsea Three fish and shellfish study 20
sment of potential impacts on fish and shellfish
shellfish ecology
Three
47 coverable injury in species of fish at a modelling ay area (Note: the SELcum ranges have not been sults at each modelling location presented in ort
48 fish from piling operations (Popper et al., 2014).49 DC export cables at horizontal distances from the rce; modified from Normandeau et al., 2011)60 e CEA71 sment of potential cumulative impacts on fish and
ee and other plans/projects/activities in the CEA Hornsea Three82 offshore wind farms within a representative 100
e and other plans/projects in the Tier 1 Hornsea Three
n and monitoring104





List of Figures

Figure 3.1:	Hornsea Three fish and shellfish study area, including site specific epibenthic beam trawl locations and historic otter trawl and epibenthic beam trawl sampling locations from across the former Hornsea Zone, used to inform the characterisation of fish and shellfish ecology within the Hornsea Three fish	I
	and shellfish study area	2
Figure 3.2:	Location of Hornsea Three and the former Hornsea Zone, UK nature conservation designations with	
	fish and shellfish features and other offshore wind farm sites in the southern North Sea fish and shellfish study area	3
Figure 3.3:	Nature conservation designations within the southern North Sea fish and shellfish study area with	
	Annex II fish species listed as qualifying features19)
Figure 3.4:	Spawning habitats for herring, whiting, plaice and sandeel with underwater noise contours	
	(unweighted peak SPL) associated with piling of monopile foundations at the Hornsea Three array	
	area at the maximum hammer energy of 5,000 kJ. Note: contours are shown for illustrative purposes	
	only as no agreed fish behavioural effects criteria are available	2
Figure 3.5:	Spawning habitats for herring, whiting, plaice and sandeel with underwater noise contours	
	(unweighted peak SPL) associated with piling of monopile foundations at the Hornsea Three array	
	area at the most likely maximum hammer energy of 3,500 kJ. Note: contours are shown for	
	illustrative purposes only as no agreed fish behavioural effects criteria are available	3
Figure 3.6:	Offshore project/plans/activities screened into the Hornsea Three Cumulative Effects Assessment	
	(CEA) for fish and shellfish ecology)

List of Annexes

Annex 3.1: Fish and Shellfish Technical Report

Glossary

_	
Term	De
Benthic ecology	Benthic ecology encompasses the study of the organ between them and impacts on the surrounding enviro
Crustacea	Arthropod of the large, mainly aquatic group Crustac
Demersal	Relating to the seabed and area close to it. Demersa the seabed.
Epibenthic	Organisms living on the surface of the seabed.
Epifauna	Animals living on the surface of the seabed.
Intertidal	An area of a seashore that is covered at high tide an
Mollusc	Invertebrate animal belonging to the phylum mollusc octopi.
Nursery habitat	Habitats where high numbers of juveniles of a specie area than other juvenile habitats.
Pelagic	Any part of the water column (i.e. the sea from surface Pelagic spawning species release their eggs into the
Plankton	Small and microscopic organisms drifting or floating protozoans, small crustaceans, and the eggs and lar
Planktivorous	Feeding on plankton
Recoverable injury	Relating to underwater noise impacts, recoverable in hematoma, etc. None of these injuries are likely to re
Spawning	The release or deposition of eggs and sperm, usuall
Swim bladder	Internal gas-filled organ that contributes to the ability
Zooplankton	Plankton consisting of animals (e.g. small crustacear



Definition

anisms living in and on the sea floor, the interactions ironment.

acea, such as a crab, lobster, shrimp, or barnacle.

sal spawning species are those which deposit eggs onto

and uncovered at low tide.

sca that includes the snails, clams, chitons, tooth shells, and

sies occur, having a greater level of productivity per unit

ace to bottom sediments) that is not close to the seabed. ne upper layers of the sea.

g in the sea or fresh water, consisting chiefly of diatoms, arval stages of larger animals.

injury includes hair cell damage, minor internal or external result in mortality.

Ily into water, by aquatic animals.

ty of many bony fish to control buoyancy.

ans or immature stages of larger animals)





Acronyms

Acronym	Description
AC	Alternating Current
ASA	Acoustical Society of America
B field	Magnetic field
BEIS	Department of Business, Energy and Industrial Strategy
CBD	Convention on Biological Diversity
Cefas	Centre for Environment, Fisheries and Aquaculture Science
CEA	Cumulative Effects Assessment
CIEEM	Chartered Institute for Ecology and Environmental Management
СРА	Coast Protection Act
DC	Direct Current
DCO	Development Consent Order
Defra	Department for Environment, Food and Rural Affairs
DECC	Department of Energy and Climate Change
DP	Dynamically Positioned
E field	Electrical field
EA	Environment Agency
EEA	European Economic Area
EIA	Environmental Impact Assessment
EIFCA	Eastern Inshore Fisheries and Conservation Authority
EMF	Electro-Magnetic Fields
EQS	Environmental Quality Standard
ESFJC	Eastern Sea Fisheries Joint Committee
EU	European Union
EUNIS	European Nature Information System
EWG	Expert Working Group
FEPA	Food and Environment Protection Act
GES	Good Environmental Status

Acronym	De
GBF	Gravity Base Foundation
GSI	Gonadal Somatic Index
HDD	Horizontal Directional Drilling
HRA	Habitats Regulations Assessment
HVAC	High Voltage Alternating Current
HVDC	High Voltage Direct Current
ICES	International Council of the Exploration of the Sea
iE field	Induced Electrical field
IHLS	International Herring Larvae Survey
INNS	Invasive and Non-Native Species
IPC	Infrastructure Planning Commission
IBTS	International Bottom Trawl Survey
IUCN	International Union for the Conservation of Nature
JNCC	Joint Nature Conservation Committee
MAREA	Marine Aggregates Regional Environmental Asses
MCA	Maritime and Coastguard Agency
MCZ	Marine Conservation Zone
MHWS	Mean High Water Springs
MNA	Marine Natural Area
ММО	Marine Management Organisation
MSFD	Marine Strategy Framework Directive
NIMF	Nationally Important Marine Features
NPS	National Policy Statement
NSIPs	Nationally Significant Infrastructure Projects
OESEA	Offshore Energy Strategic Environmental Assessr
OSPAR	Oslo Paris Convention (also known as Convention North-East Atlantic)
РАН	Polycyclic Aromatic Hydrocarbon
PEIR	Preliminary Environmental Information Report



escription
а
е
essment
sment
on for the Protection of the Marine Environment of the





Acronym	Description	
PEMMP	Project Environmental Management and Monitoring Plan	
PINS	Planning Inspectorate	
PSA	Particle Size Analysis	
rMCZ	Recommended Marine Conservation Zone	
RMS	Root Mean Square	
SAC	Special Area of Conservation	
SCI	Site of Community Importance	
SEA	Strategic Environmental Assessment	
SEL	Sound Exposure Level	
SELcum (i.e.	Cumulative Sound Exposure Level	
SPL	Sound Pressure Level	
SSC	Suspended Sediment Concentrations	
SSSI	Sites of Special Scientific Interest	
TKOWFL	Triton Knoll Offshore Wind Limited	
TWT	The Wildlife Trust	
UNEP	United Nations Environment Programme	
UK BAP	United Kingdom Biodiversity Action Plan	
VER	Valued Ecological Receptor	
Zol	Zone of Impact	

Units

Unit	
cm	centimetre
dB	Decibel
kg	Kilogram
km	Kilometre
kV	Kilovolt (electrical potential)
	Litre
m	Metre
mm	Millimetre
MW	Megawatt (power)
m ²	Metres squared
m ³	Metres cubed
nm	Nautical mile
Т	Tesla
V	Volt
μPa	Micropascal
μΤ	Microtesla
μV	Microvolt



Description





Fish and Shellfish Ecology 3.

Introduction 3.1

- This chapter of the Environmental Statement presents the results of the Environmental Impact 3.1.1.1 Assessment (EIA) for the potential impacts of the Hornsea Project Three offshore wind farm (hereafter referred to as Hornsea Three) on fish and shellfish ecology. Specifically, this chapter considers the potential impact of Hornsea Three seaward of Mean High Water Springs (MHWS) during its construction, operation and maintenance, and decommissioning phases.
- 3.1.1.2 The detailed technical information which underpins the impact assessments presented within this chapter is contained within volume 5, annex 3.1: Fish and Shellfish Ecology Technical Report which should be reviewed alongside this chapter. The technical report provides a detailed characterisation of the Hornsea Three fish and shellfish study area and the wider southern North Sea fish and shellfish study area, based on existing literature sources and survey data from across the former Hornsea Zone, including the Hornsea Three array area and offshore cable corridor, and includes information on fish and shellfish species of ecological importance and of commercial and conservation value. For the purposes of this assessment, shellfish is considered a generic term to define molluscs and crustaceans.

Purpose of this chapter 3.2

- 3.2.1.1 The primary purpose of the Environmental Statement is to support the Development Consent Order (DCO) application for Hornsea Three under the Planning Act 2008 (the 2008 Act) which accompanies the application to the Secretary of State for Development Consent.
- It is intended that the Environmental Statement will provide statutory and non-statutory consultees with 3.2.1.2 sufficient information to complete the examination of Hornsea Three and will form the basis of agreement on the content of the DCO and/or Marine Licence conditions (as required).
- 3.2.1.3 In particular, this Environmental Statement chapter:
 - Presents the existing environmental baseline established from site specific surveys, desk studies • and consultation;
 - Presents the potential environmental effects on fish and shellfish ecology arising from Hornsea Three, based on the information gathered and the analysis and assessments undertaken;
 - Identifies any assumptions and limitations encountered in compiling the environmental information; • and
 - Highlights any necessary monitoring and/or mitigation measures which could prevent, minimise, reduce or offset the possible environmental effects identified in the EIA process.

Study area 3.3

For the purposes of the fish and shellfish ecology characterisation, two study areas were defined: 3.3.1.1

- The Hornsea Three fish and shellfish study area this was defined as the area encompassing area (Figure 3.1); and
- over a larger scale (e.g. underwater noise).



Hornsea Three array area, the offshore cable corridor and the area in the immediate vicinity of the intertidal area. The Hornsea Three fish and shellfish study area also included much of the former Hornsea Zone, extending from the eastern boundary of the former zone (i.e. approximately 10 km east of Hornsea Three), to the western section of the former zone (i.e. approximately 70 km west of Hornsea Three) and a 4 km buffer to the north and south of the former zone boundary (including Hornsea Three). This study area was the area in which survey data were collected, including Hornsea Three site specific surveys and historic trawl surveys undertaken across the former Hornsea Zone (see section 3.6.3 and Figure 3.1), and therefore within this study area, there is a high degree of confidence in the fish and shellfish ecology baseline characterisation. Two offshore cable corridor reroutes were applied to Hornsea Three after publication of the PEIR, one at the northern end of the Hornsea Three offshore cable corridor and one in the nearshore section, around the west side of the Cromer Shoal Chalk Beds MCZ (see volume 1, chapter 3: Project Description). Both the original and reroute offshore cable corridors are included in the Hornsea Three fish and shellfish ecology study

The southern North Sea fish and shellfish study area – this is the regional fish and shellfish study area and was defined as the southern North Sea region which coincides with the southern North Sea Marine Natural Area (MNA; Jones et al., 2004; Figure 3.2). This study area also included areas within territorial waters of Netherlands, Germany and Denmark, broadly following the 50 m depth contour which separates the southern North Sea fish and shellfish communities from those of the central and northern North Sea (Teal, 2011; see section 3.7.1). This study area provided a wider context for the data from the Hornsea Three fish and shellfish study area and formed the area covered by the desktop review and informed assessments of those impacts affecting fish and shellfish receptors





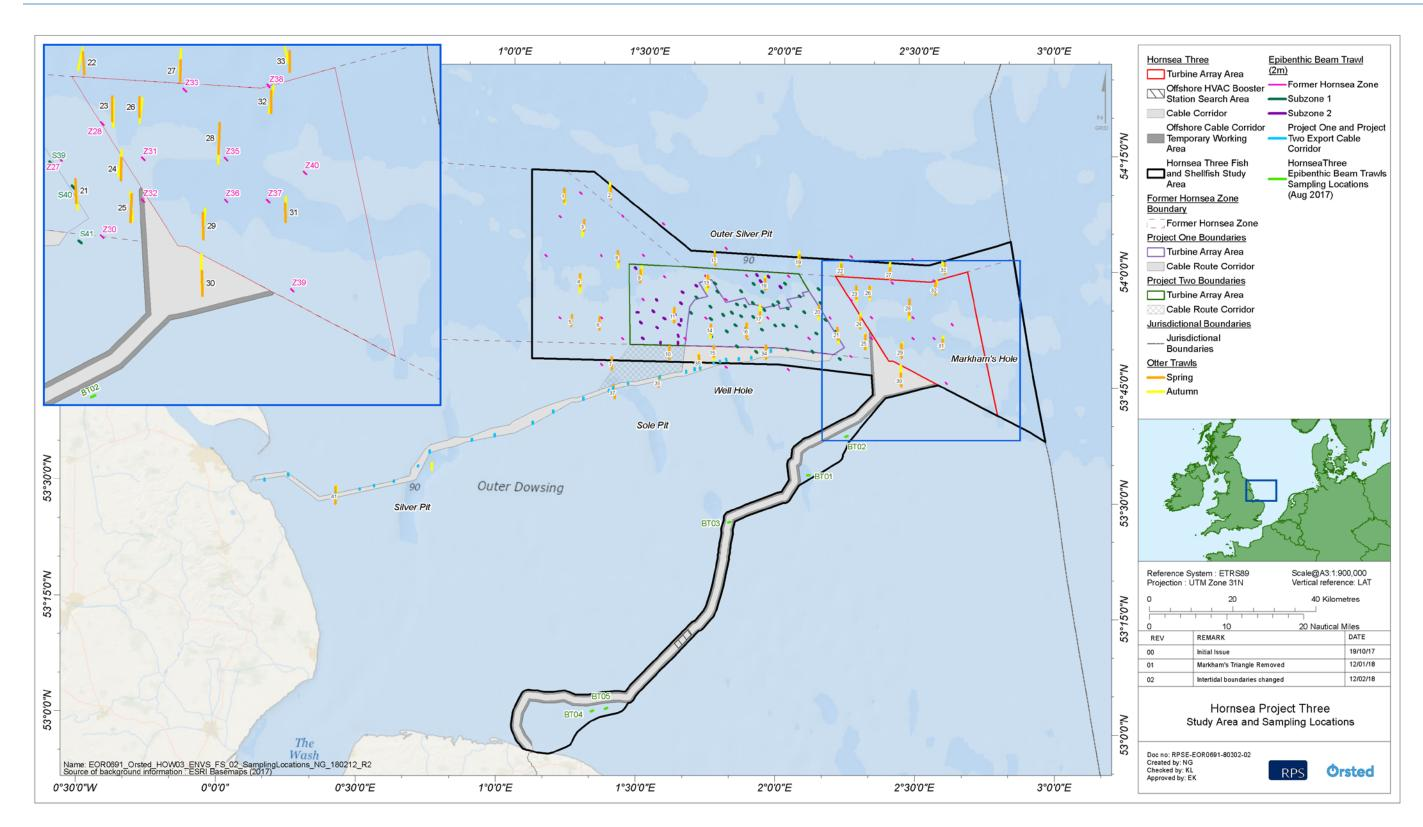


Figure 3.1: Hornsea Three fish and shellfish study area, including site specific epibenthic beam trawl locations and historic otter trawl and epibenthic beam trawl sampling locations from across the former Hornsea Zone, used to inform the characterisation of fish and shellfish ecology within the Hornsea Three fish and shellfish study area.





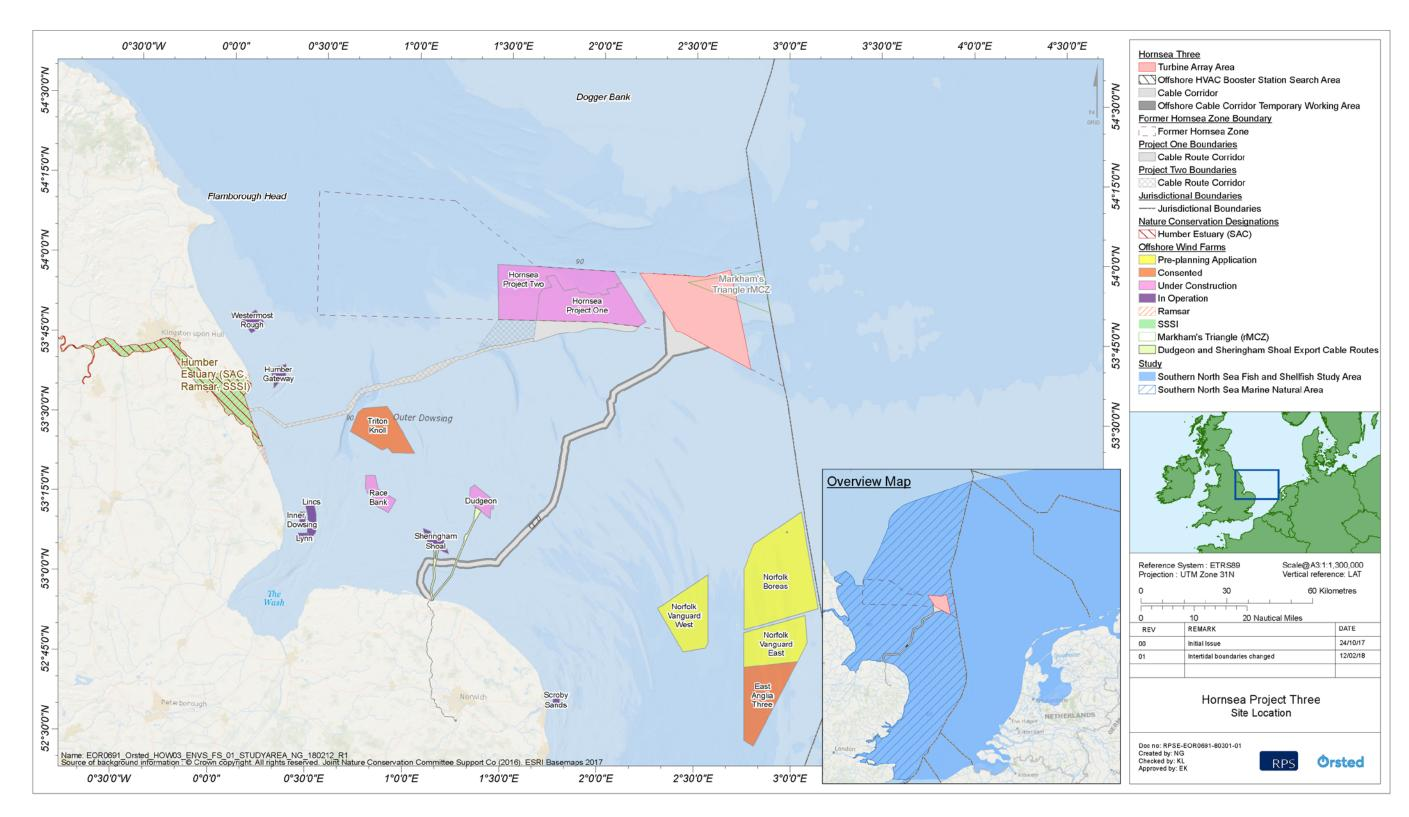


Figure 3.2: Location of Hornsea Three and the former Hornsea Zone, UK nature conservation designations with fish and shellfish features and other offshore wind farm sites in the southern North Sea fish and shellfish study area.







Planning policy context 3.4

3.4.1 National Policy Statements

- 3.4.1.1 Planning policy on offshore renewable energy Nationally Significant Infrastructure Projects (NSIPs), specifically in relation to fish and shellfish ecology, is contained in the Overarching National Policy Statement (NPS) for Energy (NPS EN-1; DECC, 2011a) and the NPS for Renewable Energy Infrastructure (NPS EN-3, DECC, 2011b).
- 3.4.1.2 NPS EN-3 and NPS EN-1 include guidance on what matters are to be considered in the assessment. These are summarised in Table 3.1 and Table 3.2, respectively.
- 3.4.1.3 NPS EN-3 also highlights a number of factors relating to the determination of an application and in relation to mitigation. These are summarised in Table 3.3 below.

3.4.2 Other relevant policies

- 3.4.2.1 A number of other policies are relevant to fish and shellfish ecology. The Marine Policy Statement (MPS) notes that marine planning authorities should be mindful of the high-level marine objectives set out by the UK in order to ensure due consideration of marine ecology and biodiversity interests. It also recognises the role of conservation of ecologically sensitive areas throughout the planning process and mitigation or compensatory actions where significant harm cannot be avoided (paragraph 2.6.1 of the MPS).
- 3.4.2.2 The assessment of potential changes to benthic ecology has also been made with consideration to the specific policies set out in the East Inshore and East Offshore Coast Marine Plans (MMO, 2014). Key provisions are set out in Table 3.4 along with details as to how these have been addressed within the assessment.
- The Marine Strategy Framework Directive (MSFD), adopted in July 2008, has also been considered in the 3.4.2.3 Hornsea Three assessment for fish and shellfish ecology. The relevance of the MSFD to Hornsea Three is described in full in volume 1, chapter 2: Policy and Legislation.
- 3.4.2.4 The overarching goal of the Directive is to achieve 'Good Environmental Status' (GES) by 2020 across Europe's marine environment. To this end, Annex I of the Directive identifies 11 high level gualitative descriptors for determining GES. Those descriptors relevant to the fish and shellfish ecology assessment for Hornsea Three are listed in Table 3.5, including a brief description of how and where these have been addressed in the Hornsea Three assessment.
- 3.4.2.5 Further advice in relation specifically to the Hornsea Three development, has been sought through consultation with the statutory authorities and from the PINS scoping opinion (PINS, 2016) (section 3.5 and Table 3.6).

Table 3.1: Summary of NPS EN-3 policy relevant to fish and shellfish ecology and consideration of the Hornsea Three assessment.

Summary of NPS EN-3 policy relevant to the assessment of fish and shellfish ecology	Ho
Biodiversity	
Applicants should assess the effects on the offshore ecology and biodiversity for all stages of the lifespan of the proposed offshore wind farm (paragraph 2.6.64 of NPS EN-3).	Constru phases
Consultation on the assessment methodologies should be undertaken at early stages with the statutory consultees as appropriate (paragraph 2.6.65 of NPS EN-3).	Consult stakeho Hornse
Any relevant data that has been collected as part of post- construction ecological monitoring from existing, operational offshore wind farms should be referred to where appropriate (paragraph 2.6.66 of NPS EN-3).	Relevan from oth assessi
Applicants should assess the potential for the scheme to have both positive and negative effects on marine ecology and biodiversity (paragraph 2.6.67 of NPS EN-3).	Both the Hornse
Fish and shellfish ecology	
Impacts arising from construction and decommissioning at the seabed with consequential effects on fish communities, migration routes, spawning activities and nursery areas for particular species (paragraph 2.6.73 of NPS EN-3).	The Ho Hornse life stag
In addition, there are potential noise impacts, which could affect fish during construction and decommissioning and to a lesser extent during operation (paragraph 2.6.73 of NPS EN-3).	The Ho fish and paragra paragra decom
The applicant should identify fish species that are the most likely receptors of impacts with respect to feeding areas; spawning grounds; nursery grounds; and migration routes (paragraph 2.6.74 of NPS EN-3).	Particul shellfish known



ow and where considered within the Environmental Statement

uction, operation and maintenance, and decommissioning s of Hornsea Three have been assessed (see section 3.11).

Itation with relevant statutory and non-statutory olders has been carried out from the early stages of ea Three (see section 3.5).

ant data collected as part of post-construction monitoring ther offshore wind farm developments has informed the ment of Hornsea Three (section 3.11).

he positive and negative effects have been assessed for ea Three (see section 3.11).

ornsea Three assessment has considered all phases of the ea Three development on fish and shellfish species with key ges in the vicinity of the development (see section 3.11).

ornsea Three assessment has considered noise effects on d shellfish species arising from construction (piling; see aphs 3.11.1.44 et seq.) and operational noise (see aphs 3.11.2.16 et seq.) as well as throughout missioning (see paragraphs 3.11.3.15 et seq.).

lar attention has been given to impacts on fish (and sh) species at key life stages, such as during spawning or on nursery habitats (see section 3.7).





Table 3.2: Summary of NPS EN-1 policy relevant to fish and shellfish ecology and consideration of the Hornsea Three assessment.

Summary of NPS EN-1 policy relevant to the assessment of fish and shellfish ecology	How and where considered within the Environmental Statement
Biodiversity	
Where the development is subject to EIA the applicant should ensure that the Environmental Statement clearly sets out any effects on internationally, nationally and locally designated sites of ecological or geological conservation importance, on protected species and on habitats and other species identified as being of principal importance for the conservation of biodiversity. The applicant should provide environmental information proportionate to the infrastructure where EIA is not required to help the IPC consider thoroughly the potential effects of a proposed project (paragraph 5.3.3 in NPS EN-1).	Effects on fish and shellfish ecology, including species of conservation importance, including those listed as features of designated sites, are fully considered in sections 3.11.1 (construction phase), 3.11.2 (operation and maintenance phase) and 3.11.3 (decommissioning phase). Baseline information on these receptors is presented in section 3.7, with valuation of these receptors in the context of their conservation importance considered in section 3.7.6.
The most important sites for biodiversity are those identified through international conventions and European Directives. The Habitats Regulations provide statutory protection for these sites but do not provide statutory protection for potential Special Protection Areas (pSPAs) before they have been classified as a Special Protection Area. For the purposes of considering development proposals affecting them, as a matter of policy the Government wishes pSPAs to be considered in the same way as if they had already been classified. Listed Ramsar sites should, also as a matter of policy, receive the same protection (paragraph 5.3.9 in NPS EN-1).	Effects on benthic features of designated sites are fully considered in sections 3.11.1 (construction phase), 3.11.2 (operation and maintenance phase) and 3.11.3 (decommissioning phase). These effects have also been assessed within the Report to Inform the Appropriate Assessment (Orsted, 2018a) for Natura 2000 sites.
Many Sites of Special Scientific Interest (SSSI) are also designated as sites of international importance; those that are not, should be given a high degree of protection (paragraph 5.3.10 of NPS EN-1).	
Where a proposed development within or outside a SSSI is likely to have an adverse effect on a SSSI (either individually or together with other developments), development consent should not normally be granted. Where an adverse effect, after mitigation, on the site's notified special interest features is likely, an exception should only be made where the benefits (including need) of the development at this site clearly outweigh both the impacts on site features and on the broader network of SSSIs. The Secretary of State should use requirements and/or planning obligations to mitigate the harmful aspects of the development, and where possible, ensure the conservation and enhancement of the site's biodiversity or geological interest (paragraph 5.3.11 of NPS EN-1).	For SSSIs, where these are within European sites, the SSSI has been considered as part of that site in this environmental assessment. Where SSSIs are not within European sites these would be considered individually within this chapter, although no such SSSIs with fish features were identified (see paragraph 3.6.2.2).
Marine Conservation Zones (MCZs) introduced under the Marine and Coastal Access Act (MCAA) 2009 are areas that have been designated for the purpose of conserving marine flora and fauna, marine habitat or features of geological or geomorphological interest. The Secretary of State is bound by the duties in relation to MCZs imposed by sections 125 and 126 of the Marine and Coastal Access Act 2009 (paragraph 5.3.12 in NPS EN-1).	Of those MCZs/rMCZs that were identified within the vicinity of the Hornsea Three fish and shellfish study area (see section 3.7.5), none have fish or shellfish features.

Summary of NPS EN-1 policy relevant to the assessment of fish and shellfish ecology

Development proposals provide many opportunities for building-in beneficial biodiversity or geological features as part of good design. When considering proposals, the IPC should maximise such opportunities in and around developments, using requirements or planning obligations where appropriate (paragraph 5.3.15 in NPS EN-1).

Other species and habitats have been identified as being of principal importance for the conservation of biodiversity in England and Wales and thereby requiring conservation action. The Secretary of State should ensure that these species and habitats are protected from the adverse effects of development by using requirements or planning obligations (paragraph 5.3.17 in NPS EN-1).

The applicant should include appropriate mitigation measures as an integral part of the proposed development. In particular, the applicant should demonstrate that:

- During construction, they will seek to ensure that activities will be confined to the minimum areas required for the works;
- During construction and operation best practice will be followed to ensure that risk of disturbance or damage to species or habitats is minimised, including as a consequence of transport access arrangements;
- Habitats will, where practicable, be restored after construction works have finished; and
- Opportunities will be taken to enhance existing habitats and, where practicable, to create new habitats of value within the site landscaping proposals (paragraph 5.3.18 in NPS EN-1).

How and where considered within the Environmental Statement

Designed-in measures to be adopted as part of the Hornsea Three project are presented in section 3.10.

All species receptors, including those of principal importance for the conservation of biodiversity in England are summarised in section 3.7 (full description in volume 5, annex 3.1: Fish and Shellfish Ecology Technical Report), with valuation of these receptors in the context of their conservation importance considered in section 3.7.6.

Mitigation measures proposed for Hornsea Three are presented in section 3.10.



Table 3.3Summary of NPS EN-3 policy on decision making with regard to fish and shellfish ecology and consideration in the
Hornsea Three assessment.

Summary of NPS EN-3 policy on decision making (and mitigation) in relation to fish and shellfish ecology	How and where considered within the Environmental Statement
Biodiversity	
The Secretary of State should consider the effects of a proposal on marine ecology and biodiversity taking into account all relevant information made available to it (paragraph 2.6.68 of NPS EN-3).	This impact assessment (section 3.11) considers the effects of Hornsea Three on fish and shellfish ecology with other marine ecological receptors considered in other chapters (i.e. volume 2, chapter 2: Benthic Ecology, volume 2, chapter 4: Marine Mammals and volume 2, chapter 5: Offshore Ornithology).
The designation of an area as a European site does not necessarily restrict the construction or operation of offshore wind farms in or near that area (paragraph 2.6.69 of NPS EN-3).	European sites have been considered during the assessment (see section 3.7.5).
Mitigation may be possible in the form of careful design of the development itself and the construction techniques employed (paragraph 2.6.70 of NPS EN-3).	Mitigation has been considered during the Hornsea Three assessment (see section 3.10).
Ecological monitoring is likely to be appropriate during the construction and operational phases to identify the actual impact so that, where appropriate, adverse effects can then be mitigated and to enable further useful information to be published relevant to future projects (paragraph 2.6.71 of NPS EN-3).	The requirement for fish and shellfish monitoring has been considered within the impact assessment, with proposed monitoring detailed in paragraphs 3.11.1.91, 3.11.2.100 and 3.11.3.42.
Fish and shellfish ecology	
Where it is proposed that mitigation measures are applied to offshore export cables to reduce EMF (see below) the residual effects of EMF on sensitive species from cable infrastructure during operation are not likely to be significant. Once installed, operational EMF impacts are unlikely to be of sufficient range or strength to create a barrier to fish movement (paragraph 2.6.75 of NPS EN-3).	EMF effects (including cable design and installation) are considered within the Hornsea Three (see Table 3.11 and paragraphs 3.11.2.44 <i>et seq.</i>).
EMF during operation may be mitigated by use of armoured cable for inter- array and export cables which should be buried at a sufficient depth (paragraph 2.6.76 of NPS EN-3).	Mitigation of EMF through cable burial and cable protection has been considered within the Hornsea Three assessment (see paragraphs 3.11.2.44 <i>et seq</i> .).
During construction, 24 hour working practices may be employed so that the overall construction programme and the potential for impacts to fish communities are reduced in overall time (paragraph 2.6.77 of NPS EN-3).	The duration of the proposed construction works has been considered within the Hornsea Three assessment process (section 3.11 and Table 3.11).

Table 3.4: East Marine Plan Policies of relevance to fish and shellfish ecology.

Policy	Key provisions	How and where considered in the Environmental Statement
East Inshore and East Offshore Marine Plans – ECO1	Cumulative impacts affecting the ecosystem of the East marine plans and adjacent areas (marine, terrestrial) should be addressed in decision-making and plan implementation.	Cumulative effects are considered within section 3.13.
East Inshore and East Offshore Marine Plans – MPA1	Any impacts on the overall marine protected area (MPA) network must be taken account of in strategic level measures and assessments, with due regard given to any current agreed advice on an ecologically coherent network.	Designated nature conservation sites within the Hornsea Three and CEA benthic ecology study area have been described in volume 5, annex 3.1: Fish and Shellfish Ecology Technical Report. The predicted changes to fish ecology have been considered in sections 3.11 and 3.13.

Table 3.5:Summary of the Marine Strategy Framework Directive's (MSFD) high level descriptors of Good Environmental Status
(GES) relevant to fish and shellfish ecology and consideration in the Hornsea Three assessment.

Summary of MSFD high level descriptors of GES relevant to fish and shellfish ecology	How and w
Descriptor 1: Biological diversity: Biological diversity is maintained. The quality and occurrence of habitats and the distribution and abundance of species are in line with prevailing physiographic, geographic and climatic conditions.	The effects of within the as sections 3.1
Descriptor 2: Non-indigenous species: Non-indigenous species introduced by human activities are at levels that do not adversely alter the ecosystems.	The effects within the He been assess assessment species con
Descriptor 4: Elements of marine food webs: All elements of the marine food webs, to the extent that they are known, occur at normal abundance and diversity and levels capable of ensuring the long term abundance of the species and the retention of their full reproductive capacity.	The effects of considered v CEA, (see s
Descriptor 6: Sea floor integrity: Seafloor integrity is at a level that ensures that the structure and functions of the ecosystems are safeguarded and benthic ecosystems, in particular, are not adversely affected.	The effects of considered of CEA (see se
Descriptor 8: Contaminants: Concentrations of contaminants are at levels not giving rise to pollution effects.	The effects populations 3.11.2.73 et

where considered within the Environmental Statement

s on biological diversity has been described and considered assessment for Hornsea Three alone and in the CEA (see 11 and 3.13, respectively).

s of non-indigenous species on fish and shellfish ecology Hornsea Three fish and shellfish ecology study area has ssed in paragraphs 3.11.2.29 *et seq.*, with a detailed ht of the potential effects of introduction of non-indigenous nsidered in volume 2, chapter 2: Benthic Ecology.

s on fish and shellfish ecology has been described and I within the assessment for Hornsea Three alone and in the sections 3.11 and 3.13, respectively).

s on fish and shellfish ecology has been described and I within the assessment for Hornsea Three alone and in the sections 3.11 and 3.13, respectively).

s of contaminants on fish and shellfish species and s have been assessed in paragraphs 3.11.1.78 *et seq.*, *et seq.* and 3.11.3.39 *et seq.*





Summary of MSFD high level descriptors of GES relevant to fish and shellfish ecology	How and where considered within the Environmental Statement
Descriptor 9: Contaminants in Seafood Contaminants in fish and other seafood for human consumption do not exceed levels established by Community legislation or other relevant standards.	The effects of contaminants on fish and shellfish species and populations have been assessed in paragraphs 3.11.1.78 <i>et seq.</i> , 3.11.2.73 <i>et seq.</i> and 3.11.3.39 <i>et seq.</i>
Descriptor 10: Marine litter: Properties and quantities of marine litter do not cause harm to the coastal and marine environment.	A Project Environmental Management and Monitoring Plan (PEMMP) will be developed and implemented to cover the construction, and operation and maintenance phases of Hornsea Three. The PEMMP will include planning for accidental spills, address all potential contaminant releases and include key emergency contact details (e.g. the Environmental Agency (EA), Natural England and Maritime and Coastguard Agency (MCA)). A Decommissioning Programme will be developed to cover the decommissioning phase (see section 3.10).
Descriptor 11: Energy incl. Underwater Noise Introduction of energy, including underwater noise, is at levels that do not adversely affect the marine environment.	The effects of underwater noise on fish and shellfish ecology have been assessed in paragraphs 3.11.1.44 <i>et seq.</i> (construction), paragraphs 3.11.2.16 <i>et seq.</i> (operation) and paragraphs 3.13.2.47 <i>et seq.</i> (decommissioning).

3.5 Consultation

3.5.1.1 A summary of the key issues raised during consultation specific to fish and shellfish ecology is outlined below, together with how these issues have been considered in the production of this Environmental Statement.

3.5.2 Hornsea Project One and Hornsea Project Two consultation

3.5.2.1 Hornsea Three has similarities, both in terms of the nature of the development and its location, to Hornsea Project One and Hornsea Project Two. The matters relevant to Hornsea Three, which were raised by consultees during the pre-application and examination phases of Hornsea Project One and Hornsea Project Two regarding fish and shellfish ecology, are set out in volume 4, annex 1.1: Hornsea Project One and Hornsea Project Two Consultation of Relevance to Hornsea Three.

3.5.3 Hornsea Three consultation

3.5.3.1 Table 3.6 below summarises the issues raised relevant to fish and shellfish ecology, which have been identified during consultation activities undertaken to date. Table 3.6 also indicates either how these issues have been addressed within this Environmental Statement or how the Applicant has had regard to them. Further information on the consultation activities undertaken for Hornsea Three can be found in the Consultation Report (document reference number A5.1) that accompanies the application for Development Consent.

3.5.4 **Evidence** Plan

- 3.5.4.1 The purpose of the Evidence Plan process (see Evidence Plan (document reference number A5.1.1)) is to agree the information Hornsea Three needs to supply, as part of a DCO application for Hornsea Three. The Evidence Plan seeks to ensure compliance with the Habitat Regulations Assessment (HRA) and EIA.
- 3.5.4.2 As part of the Evidence Plan process, the Marine Processes, Benthic Ecology and Fish and Shellfish Ecology Expert Working Group (EWG) was established with representatives from the key regulatory bodies and their advisors and statutory nature conservation bodies, including the MMO, Cefas and Natural England. Representatives from the Wildlife Trust (TWT), who were not part of the EWG at the start, joined the EWG from February 2017. Between June 2016 and publication of the Preliminary Environmental Information Report (PEIR), a number of EWG meetings were held that included discussion of key issues with regard to the fish and shellfish ecology elements of Hornsea Three, including characterisation of the baseline environment and the impacts to be considered within the impact assessment. Following Section 42 consultation on the PEIR, a further two meetings were held with the EWG, which included discussions on the updated baseline characterisation following collection of site specific survey data, and amendments to the impact assessment considering Section 42 consultation responses. The identification of key issues was informed by consultation on Hornsea Project One and Project Two, where appropriate. Matters raised during EWG meetings have been included in Table 3.6 below.







Table 3.6: Summary of key consultation issues raised during consultation activities undertaken for Hornsea Three relevant to fish and shellfish ecology.

Date	Consultee and type of response	Issues raised	Response to issue raised	
		Identification of the Humber Estuary Special Area of Conservation (SAC)/Ramsar site, Humber Estuary SSSI and Markham's Triangle MCZ as being located within the surrounding area and relevant to the project in terms of fish and shellfish ecology.	These nature conservation designations and Fish and Shellfish Technical Report.	
		The Secretary of State does not agree that effects from remobilisation of sediment bound contaminants during construction and decommissioning should be scoped out.	Effects of resuspension of sediment bound assessment (see section 3.8.2) as agreed and Shellfish EWG meeting, 5 December 2	
(December 201/	DING Coording Opticing	The Secretary of State does not agree that effects from changes in fishing pressure within and outside the array during operation should be scoped out.	This impact has not been scoped out and i	
6 December 2016	PINS - Scoping Opinion	Offshore Energy Strategic Environmental Assessment 3 (OESEA3) to be reviewed by Applicant.	Comment acknowledged, information from characterisation (volume 5, annex 3.1: Fish	
		Request for pre-application agreement with the MMO and SNCBs in respect of the baseline for fish and shellfish ecology, including any requirement for further surveys.	Agreement on the information used to support through the Marine Processes, Benthic Eco Processes, Benthic Ecology and Fish and	
		Potential impacts scoped into the impact assessment for fish and shellfish ecology are appropriate. However, the Applicant's attention is drawn to the MMO response, which queries whether the construction impacts to be considered relate to both fish and shellfish receptors, or only fish receptors.	Both fish and shellfish receptors are consid	
	MMO - Scoping Opinion	The MMO considers that the most relevant impacts to fish and shellfish ecology have been scoped into the EIA process and that data sources appear to be appropriate.	No response required.	
25 November 2016		MMO currently unable to confirm the sufficiency of the information used to support the baseline characterisation and the proposed approach, but has been provided further information through the Marine Processes, Benthic Ecology and Fish and Shellfish Ecology EWG.	Agreement of the information used to supp through the Marine Processes, Benthic Eco Processes, Benthic Ecology and Fish and	
			It is not clear whether the impacts of construction activities will be considered for both fish and shellfish or just fish (both receptors will be assessed for the other phases). The EIA should consider key shellfish receptors during the construction and other phases. Applicant is encouraged to review existing peer-reviewed literature on effects of noise on invertebrates (e.g. Wale <i>et al.</i> , 2013a, 2013b, Solan <i>et al.</i> , 2016).	Both fish and shellfish receptors are consid noise impacts.
25 November 2016	Natural England - Scoping Request to use the available data or any additional modelling and assess any impacts on stratification and in particular		Effects on the Flamborough Front have the including a number of fish and shellfish recearea. An assessment of the potential effect presented within volume 2, chapter 1: Mari Processes Technical Report. This assessment of water column stratification may occur within of water passing through the Hornsea Three causing only partial and localised mixing of Hornsea Three array area would be needed although, this is unlikely to happen due to a array area over shorter time periods by ress which is stratification in the North Sea w processes and variability. The location and therefore unlikely to be measurably affecte On the basis of the assessment presented fish and shellfish receptors (and other ecol	



d and/or where considered in this chapter

are considered in section 3.7.5 and volume 5, annex 3.1:

nd contaminants were scoped out of the impact ed during the Marine Processes, Benthic Ecology and Fish r 2017 below.

l is considered in full in paragraph 3.11.2.84 et seq.

m the OESEA3 has been considered within the baseline ish and Shellfish Technical Report).

upport the baseline characterisation has been reached Ecology and Fish and Shellfish Ecology EWG (see Marine ad Shellfish EWG meeting, 2 February 2017 below).

sidered for all impacts assessed.

pport the baseline characterisation has been agreed Ecology and Fish and Shellfish Ecology EWG (see Marine ad Shellfish EWG meeting, 2 February 2017 below).

sidered for all impacts assessed and include assessment of

he potential to affect a number of ecological receptors, eceptors in the southern North Sea fish and shellfish study ects of Hornsea Three on the Flamborough Front has been arine Processes and volume 5, annex 1.1: Marine sment predicted that minor decreases in the strength of hin the Hornsea Three array area. Only a small proportion nree array area would interact with individual foundations, of any stratification. Numerous repeat passes through the ded for an initially stratified body of water to become mixed, o displacement of the water body out of the Hornsea Three esidual tidal currents. It is therefore unlikely that water Three array area will become fully mixed. Regional scale will be unaffected and will continue to be subject to natural nd physical characteristics of the Flamborough Front are ted and will remain within the range of natural variability. ed in volume 2, chapter 1: Marine Processes, no impact on cological receptors) are predicted.





Date	Consultee and type of response	Issues raised	Response to issue raised a
6 June 2016	Marine Processes, Benthic Ecology and Fish and Shellfish EWG meeting (see Evidence Plan (document reference number A5.1.1)).	Agreement that due to low levels of sediment contamination recorded during surveys across the former Hornsea Zone, these represent a low risk to marine ecology and therefore it is unlikely that a pathway exists for impacts from contaminated sediments within the Hornsea Three array.	Effects of resuspension of sediment bound assessment (see section 3.8.2) as agreed and Shellfish EWG meeting, 5 December 2
		Agreement on the relevant construction/operation/decommissioning impacts, their applicability to HOW03, the data gaps identified and the approach to fill the data gaps.	No response required.
12 July 2016	Marine Processes, Benthic Ecology and Fish and Shellfish EWG meeting (see Evidence	Key assessment issues from Hornsea Project One and Hornsea Project Two may be applicable to Hornsea Three. No specific Hornsea Three issues identified.	Key issues raised during Hornsea Project (annex 1.1: Hornsea Project One and Horns Three.
12 July 2016	Plan (document reference number A5.1.1)).	Construction methodologies along Hornsea Three offshore cable corridor. Cefas stated that construction is acceptable provided substrate is left in a suitable state after cable installation.	Effects of cable burial and placement of cal considered in including paragraphs 3.11.1.3.3.11.2.3 <i>et seq.</i> (long term habitat loss).
		Electromagnetic fields: Cefas noted that a lot of research into EMF is generally inconclusive and that burial depth is considered an appropriate mitigation. EMF is generally not considered to be an issue, with appropriate burial.	EMF effects on fish and shellfish receptors and paragraphs 3.13.3.39 <i>et seq.</i>
17 November 2016	Marine Processes, Benthic Ecology and Fish and Shellfish EWG meeting (see Evidence Plan (document reference number A5.1.1)).		Effects on commercial fisheries are assess on fish and shellfish receptors are consider
2 February 2017		Discussion of adequacy of fish ecology data to inform impact assessment, including provision of further information on sandeel characterisation.	Further information requested by Cofee pro
24 February 2017	Marine Processes, Benthic Ecology and Fish and Shellfish	Post meeting correspondence: Confirmation from Cefas of adequacy of information to support fish ecology characterisation, including sandeel for Hornsea Three array and offshore cable corridor.	Further information requested by Cefas pro support the baseline characterisation in pos
10 April 2017	EWG meeting (see Evidence Plan (document reference number A5.1.1)).	Post meeting correspondence: Comments from Cefas shellfish team regarding importance of inshore section of the Hornsea three offshore cable corridor for shellfish species, including brown crab <i>Cancer pagurus</i> and European lobster <i>Homarus gammarus</i> .	Characterisation of shellfish populations is volume 5, annex 3.1: Fish and Shellfish Tee Effects on shellfish populations are consider paragraphs 3.11.1.2 <i>et seq.</i> (temporary hat habitat loss).
28 August 2017	Danish Pelagic Producers Organisation (DPPO), Regulation 24 email correspondence	Concerns about effects on sandeels, herring and mackerel and particularly effects on spawning habitats.	Effects on these species are considered, in within the impact assessments presented in (operational phase) and 3.11.3 (decommiss Section 3.13.
28 August 2017	Danish Environmental Protection Agency, Regulation 24 email correspondence	The shortest distance to the two nearest Danish SACs are 300 and 380 km from Hornsea Three. The Danish Environmental Protection Agency find it unlikely that a significant effect on Danish nature sites will be observed due to the construction of Hornsea Three, especially with reference to the substantial distance from Hornsea Three to the designated sites.	No response required; nature conservation section 3.7.5



ed and/or where considered in this chapter and contaminants were scoped out of the impact ed during the Marine Processes, Benthic Ecology and Fish er 2017 below. ct One and Hornsea Project Two summarised in volume 4, prosea Project Two Consultation of Relevance to Hornsea cable protection on fish and shellfish receptors are .1.2 *et seq.* (temporary habitat loss) and paragraphs prs have been considered in paragraphs 3.11.2.44 *et seq.* essed in volume 2, chapter 6: Commercial Fisheries. Effects dered in paragraph 3.11.2.84 *et seq.*

provided, with confirmation of adequacy of information to post meeting correspondence.

is summarised in section 3.7.4 and presented in full in Technical Report.

idered throughout the impact assessment, including nabitat loss) and paragraphs 3.11.2.3 *et seq*. (long term

including detailed consideration of herring and sandeel, d in Sections 3.11.1 (construction phase), 3.11.2 issioning phase) and cumulatively with other projects in

on designations with listed fish features are considered in





Date	Consultee and type of response	Issues raised	Response to issue raised a	
Eastern IECA Section	Eastern IFCA, Section 42	Concerns about impacts on coastal habitats which provide important spawning and nursery areas for fish species. EIFCA in broad agreement that many effects of cable installation may be temporary, with the exception in subtidal chalk and rock habitats where habitats are unlikely to recover, resulting in a permanent loss of spawning and nursery areas. To reduce adverse environmental effects, such features are avoided.	The Hornsea Three offshore cable corridor areas where chalk reef has been historicall fish and shellfish receptors, including coast 3.11.1.2 <i>et seq.</i> (temporary habitat loss) an	
20 September 2017	consultation response	Concerns about effects of offshore wind farm construction on fish and shellfish spawning and nursery grounds, particularly cumulatively with aggregate extraction activities in the Southern North Sea because of cumulative effects on seabed habitats. Further consideration should be given to these cumulative effects.	Further consideration of the cumulative effe extraction activities on fish and shellfish hal justification of significance conclusions. Effe chapter 2: Benthic Ecology.	
		Herring and sandeel have been correctly identified as species of high vulnerability within the southern North Sea fish and shellfish study area. Given the nature of their ecology and habitat requirements, the MMO recommends that separate consideration is given to impacts on herring and sandeel species in the Environmental Statement.	Herring and sandeel are given specific cons assessments presented in sections 3.11.1 (3.11.3 (decommissioning phase) and cumu 3.13.	
20 September 2017 Organisation, Sect	Marine Management Organisation, Section 42 consultation response	Suitability of the sediments in the array area to support sandeel habitat: Methodology is appropriate, however the MMO suggests that the Environmental Statement should acknowledge the disparity in the determination of suitable sandeel habitat between the site-specific PSA data and the regional seabed sediment data sets.	Disparities between site specific and deskto annex 3.1: Fish and shellfish ecology techn was adopted, the entire Hornsea Three arra potentially support sandeel habitats, with so	
		Concerns about effects of construction related underwater noise on herring spawning, reported in PEIR as being located 80 km to the west of the Hornsea Three array area. Further detail required on underwater noise modelling expected in the Environmental Statement. MMO suggests that a map is provided in the Environmental Statement, displaying noise attenuation contours from piling in relation to distance to herring spawning grounds.	Approach to assessing effects of underwate with the EWG following receipt of Section 4 full impact assessment presented, with acc	
		The PEIR calculates the proportion of habitat loss as a percentage of the total southern North Sea fish and shellfish study area, which underestimates the significance of the impact on the local fishing industry. The MMO recommends that the potential magnitude of habitat loss is reassessed in the Environmental Statement.	Habitat loss during cable installation and po been reassessed, presenting habitat loss n north Norfolk coast, where commercial fish	
20 September 2017	Natural England Section 42 Species of importance and concern: sandeel and herring: We note the reported temporary nature of the habitat loss and		Approach to assessing effects of construction sediments and sediment deposition) on the receipt of Section 42 consultation response further justification, where necessary, for sig (construction phase), 3.11.2 (operational ph	
5 December 2017			Discussion of project updates since publication of PEIR, including project description changes, updates to baseline characterisation based on site specific survey data (see section 3.7) and approach to addressing Section 42 consultation responses (as detailed in preceding rows).	No response required.
	Marine Processes, Benthic Ecology and Fish and Shellfish EWG meeting (see Evidence Plan (document reference number A5.1.1)).	Discussion of the baseline characterisation in the context of the offshore cable corridor re-routes (i.e. in the inshore area in the vicinity of the Cromer Shoal Chalk Beds MCZ and the offshore area in the vicinity of the North Norfolk Sandbanks and Saturn Reef SAC).	Baseline characterisation, based on site spo volume 5, annex 3.1: Fish and Shellfish Teo characterise the fish and shellfish communi	
		Discussion of approach to underwater noise assessment, including MMO request (through Section 42 consultation response) for mapping of noise contours relative to key fish spawning habitats.	Full impact assessment presented, with acc	
		Presentation of Hornsea Three site specific sediment chemistry data for offshore cable corridor, consistent with the patterns observed in the Hornsea Three array area (i.e. low and not likely to cause adverse effects on ecology).	Effects of resuspension of sediment bound assessment (see section 3.8.2)	



and/or where considered in this chapter

or has been re-routed since PEIR publication to avoid the ally mapped. Full consideration of habitat loss effects on astal and nearshore species, presented in paragraphs and paragraphs 3.11.2.3 *et seq.* (long term habitat loss).

ffects of offshore wind farm construction and aggregate nabitats are considered in section 3.13, including further Effects on seabed habitats are considered in volume 2,

onsideration, where relevant, within the impact 1 (construction phase), 3.11.2 (operational phase) and nulatively with other projects, plans and activities in section

ktop data sources have been discussed in volume 5, hnical report, however to ensure a precautionary approach array area and offshore cable corridor was assumed to some areas having greater potential than others.

ater noise on fish and shellfish receptors was discussed 1 42 consultation responses (5 December 2017), with the ccompanying maps, in paragraph 3.11.1.43 *et seq.* below.

potential effects on brown crab and lobster habitats have s numbers as a proportion of the mapped areas off the sheries target these species (see paragraph 3.11.1.7).

ction (e.g. habitat loss and increases in suspended hese species was discussed with the EWG following ses (5 December 2017). Impact assessment has provided significance conclusions made: see sections 3.11.1 phase) and 3.11.3 (decommissioning phase).

specific survey data and desktop sources as presented in Fechnical Report, was considered to be adequate to unities within the offshore cable corridor re-routes.

accompanying maps, in paragraph 3.11.1.43 et seq. below.

nd contaminants were scoped out of the impact





3.6 Methodology to inform the baseline

3.6.1 Evidence-based approach

- 3.6.1.1 The approach taken by Hornsea Three to characterise the fish and shellfish communities within the two relevant study areas defined in paragraph 3.3.1.1 was evidence based. This involved utilising existing data and information from sufficiently similar or analogous studies to inform the baseline understanding (and/or impact assessments) for a new proposed development. In this way, the evidence based approach does not necessarily require new data to be collected, or new modelling studies to be undertaken, to characterise potential impacts with sufficient confidence for the purposes of EIA (see volume 1, chapter 5: Environmental Impact Assessment Methodology).
- 3.6.1.2 Hornsea Three is located within the former Hornsea Zone, for which extensive data and knowledge regarding fish and shellfish ecology is already available. This data/knowledge has been acquired through zonal studies and from the surveys and characterisations undertaken for Hornsea Project One and Hornsea Project Two. It was therefore proposed that the Hornsea Three fish and shellfish characterisation be completed primarily using a combination of desktop data and historic survey data collected as part of the characterisations of the Hornsea Project One and Hornsea Project Two offshore wind farms. Historic data were also collected across the former Hornsea Zone and therefore covered the area now proposed for the Hornsea Three array area. Over the series of EWG meetings conducted between June 2016 and publication of the Environmental Statement, it was agreed that this approach (further detailed in the sections below) was appropriate and sufficient for the purposes of characterising the fish and shellfish ecology of Hornsea Three.
- 3.6.1.3 As agreed with the EWG, further Hornsea Three specific survey data, collected during the benthic ecology surveys of the Hornsea Three array area and the Hornsea Three offshore cable corridor, were also incorporated into the baseline characterisation assessment. This included grab sample data to characterise the suitability of sediments as sandeel habitat (i.e. lesser sandeel Ammodytes sp. and greater sandeel Hyperoplus lanceolatus) and herring Clupea harengus spawning habitat and epibenthic beam trawl data within the Hornsea Three offshore cable corridor to provide further site-specific data on fish communities, to supplement desk based information (see Table 3.8).

Desktop study 3.6.2

3.6.2.1 Information on fish and shellfish ecology within the southern North Sea was collected through a detailed desktop review of existing studies and datasets. The key data sources are summarised in Table 3.7 below, although this should not be considered an exhaustive list of references, with further detail, including species specific information sources, presented within volume 5, annex 3.1: Fish and Shellfish Ecology Technical Report. While these data sources span a wide range of dates, with some of these reports dating back to the 1990s, up to date data and information have been used to ensure these sources are still valid, including data from International Council of the Exploration of the Sea (ICES; e.g. the most recent International Bottom Trawl Survey (IBTS) or International Herring Larvae Survey (IHLS) datasets) and commercial fisheries information. These data sources ensure that historic datasets can be validated to ensure an up-to-date baseline appropriate to inform the impact assessment

Table 3.7:	Summary of key d
------------	------------------

Title	Source	Year	Author
Technical Reports for the Offshore Oil and Gas Strategic Environmental Assessment (SEA) Areas 2 and 3	UK Government, Department of Energy and Climate Change (DECC)	2001 2002	Cefas Rogers and Stocks DTI
UK Offshore Energy SEA 3 (OESEA3)	UK Government, DECC (now Department of Business, Energy and Industrial Strategy; BEIS)	2016	DECC
Southern North Sea Marine Natural Area Profile	Natural England, Open Source	2004	Jones <i>et al.</i>
The distribution and abundance of young fish on the east and south coast of England (1981 to 1997)	Cefas Science Series Technical Reports	1998	Rogers <i>et al.</i>
The North Sea fish community: past, present and future	Wettelijke Onderzoekstaken Natuur and Milieu, Wageningen	2011	Teal
Diversity and community structure of epibenthic invertebrates and fish in the North Sea	ICES Journal of Marine Science	2002	Callaway <i>et al.</i>
Spatial patterns of infauna, epifauna, and demersal fish communities in the North Sea	ICES Journal of Marine Science	2013	Reiss et al.
International Council of the Exploration of the Sea (ICES) FishMap	ICES; <u>http://www.ices.dk/marine-</u> data/maps/Pages/ICES-FishMap.aspx	2005	ICES
International Herring Larvae Survey (IHLS)	ICES; http://www.ices.dk/marine-data/data- portals/Pages/Eggs-and-larvae.aspx	2015	ICES

lesktop reports.





Title	Source	Year	Author
International Bottom Trawl Surveys	ICES; http://datras.ices.dk/home/descriptions.aspx	2017	ICES
Spawning and nursery grounds of selected fish species in UK waters	Cefas Scientific Series Technical Report	2012	Ellis <i>et al.</i>
Fisheries Sensitivity Maps in British Waters	UKOOA Ltd: Aberdeen	1998	Coull et al.
Triton Knoll offshore wind farm Environmental Statement	Triton Knoll Offshore Wind Farm Ltd.	2011	RPS
Dudgeon offshore wind farm Environmental Statement	Dudgeon Offshore Wind Limited	2009	Dudgeon Offshore Wind Limited, 2009
Sheringham Shoal <i>o</i> ffshore <i>w</i> ind <i>f</i> arm Environmental Statement and pre- construction survey data.	Scira Offshore Energy	2006 2009	Scira Offshore Energy; Brown and May
Marine Aggregates Regional Environmental Assessment (MAREA) of the Humber and the Outer Wash Region	Humber Aggregate Dredging Association (HADA)	2012	ERM
Eastern Sea Fisheries Joint Committee Research Report	Eastern Sea Fisheries Joint Committee (ESFJC)	2007	Jessop et al.
Fisheries Mapping Project	Eastern Inshore Fisheries and Conservation Authority (EIFCA); <u>http://www.eastern-</u> <u>ifca.gov.uk/about/fisheries/fisheries-mapping-</u> <u>project/</u>	2010	ESFJC
Crab and lobster stock assessments	EIFCA	2015	EIFCA
CIAN AIN INDUCT SIUCK ASSESSITIETIES	Cefas	2014	Cefas

Identification of designated sites

- 3.6.2.2 All designated sites within the southern North Sea fish and shellfish study area that could be affected by the construction, operation and maintenance, and decommissioning of Hornsea Three for fish and shellfish ecology, were identified using the three step process described below:
 - Step 1: All designated sites of international, national and local importance within the southern North Sea fish and shellfish ecology study area were identified using a number of sources. These included the JNCC's website, the European Site European Nature Information System (EUNIS) database for international designations, and the Final Recommendations Reports of the Net Gain project for rMCZs (Net Gain, 2011). National and local designations including NNRs, SSSIs and LNRs were identified using the Department for Environment, Food and Rural Affairs (Defra) MAGIC interactive map applications (http://magic.defra.gov.uk/).
 - Step 2: Information was compiled on the relevant gualifying fish features for each of these sites as • follows:

- 0 where relevant, results of the Hornsea Three fish and shellfish ecology surveys.
- consideration if:
 - 0 corridor (up to Mean High Water Springs (MHWS));
 - 0 and deposition);
 - 0 feature;
 - 0 particular feature or the species;
 - feature; and
 - 0 candidates for designation in future tranches (MMO, 2013).

3.6.3 Site specific surveys

In order to inform the EIA, survey data collected from across the former Hornsea Zone have been used 3.6.3.1 to inform the baseline characterisation, as agreed with the Marine Processes, Benthic Ecology and Fish and Shellfish EWG (see section 3.5.4). A summary of these historic surveys and the Hornsea Three site specific surveys is outlined in Table 3.8 below.

The known occurrence of species within Hornsea Three was based on the relevant desktop information on the fish communities of the southern North Sea fish and shellfish study area and,

Step 3: Using the above information and expert judgement, sites were included for further

A designated site directly overlaps with Hornsea Three including the offshore export cable route

Sites and associated features were located within the potential Zone of Impact (ZoI) for impacts associated with Hornsea Three (e.g. habitat loss/disturbance, increase in suspended sediments

Species of a designated site were either recorded as present during historic surveys across the former Hornsea zone, or identified in the desktop study as having the potential to occur in Hornsea Three and listed as either a primary reason for site selection or listed as a qualifying

Where national and locally designated sites (i.e. SSSIs, rMCZs, NNRs and LNRs) fall within the boundaries of an internationally designated site (e.g. SAC and SCI), only the international site has been considered, as potential effects on the integrity and conservation status of the nationally designated site are assumed to be inherent within the assessment of the internationally designated site (i.e. a separate assessment for the national site is not undertaken). In some cases, however where a national site forms a component of an international site, but the latter designation does not list a qualifying feature that is present on the SSSI citation, the individual SSSI will be taken forward for further assessment for that

Where a national site falls outside of an international site, but within the Hornsea Three fish and shellfish study area, the national site will be taken forward for further assessment for a particular

For rMCZs, only those which have been designated in the first two tranches of designations in 2013 and 2016 have been considered. This is in line with guidance issued by the MMO regarding the lack of a need for formal assessment for MCZ sites identified as possible





Table 3.8: Sumr	mary of survey data collected across	the former Zone and the site	specific surveys.
-----------------	--------------------------------------	------------------------------	-------------------

Title	Extent of survey	Overview of survey	Survey contractor	Year	Reference to further information
Seasonal otter trawl sampling	41 trawls undertaken across the former Hornsea Zone with a 4 km buffer to the north and south. Twelve of these trawls were undertaken within or in the immediate vicinity to the Hornsea Three array area (see Figure 3.1).	Seasonal otter trawl surveys undertaken in spring and autumn 2011 across the former Hornsea Zone, which is now encompassed within the Hornsea Three fish and shellfish study area. The vessel used to conduct these surveys was a commercial fishing vessel fitted with a high-opening 5 m otter trawl and 40 mm cod-end allowing for both demersal and semi-pelagic species to be caught. A total of 41 trawls, of 30 minute duration, were completed (Figure 3.1), after which time the catch was recovered on board and sorted to species level using relevant identification keys. The entire catch was then enumerated and measured to the nearest millimetre. All mature herring captured during the autumn survey were analysed to determine their spawning condition. The gonads were examined and compared to the established International ICES Gonadal Somatic Index (GSI) criteria and the fish grouped into one of seven maturity stages (Bucholtz <i>et al.</i> , 2008).	EMU	2011	Volume 5, annex 3.1: Fish and Shellfish Ecology Technical Report
Epibenthic beam trawl sampling	102 beam trawl samples were collected across the former Hornsea Zone to support the zonal characterisation and baseline characterisations for Hornsea Projects One and Two. Nine of these were undertaken within the Hornsea Three array area (see Figure 3.1).	Epibenthic beam trawl surveys between 2010 and 2012 across the former Hornsea Zone, which is now encompassed within the Hornsea Three fish and shellfish study area. The beam trawls, each lasting ten minutes, were carried out using a standard Cefas 2 m 'Jennings' beam trawl fitted with a 5 mm cod-end. The total catch for each trawl was sorted to species level using the relevant keys and then enumerated and measured within species groups.	EMU	2010 and 2012	Volume 5, annex 3.1: Fish and Shellfish Ecology Technical Report Volume 5, annex 2.1: Benthic Ecology Technical Report
Epibenthic beam trawl sampling of Hornsea Three offshore cable corridor	Five epibenthic beam trawls undertaken across the Hornsea Three offshore cable corridor (see Figure 3.1).	During the Evidence Plan process (section 3.5.4; and Evidence Plan (document reference number A5.1.1)), it was agreed that no further trawl samples would be collected to characterise the Hornsea Three array area. In order to further characterise the Hornsea Three offshore cable corridor, a further five locations, which were sampled in 2017 as part of the benthic ecology survey of the Hornsea Three offshore cable corridor were undertaken.	Ocean Ecology	2017	Volume 5, annex 3.1: Fish and Shellfish Ecology Technical Report







3.7 **Baseline environment**

3.7.1 **Fish populations**

- 3.7.1.1 A detailed characterisation of the fish and shellfish communities within the Hornsea Three and southern North Sea fish and shellfish study areas is presented in volume 5, annex 3.1, with a summary provided here. This Environmental Statement chapter should therefore be read alongside the detailed fish and shellfish ecology characterisation annex.
- 3.7.1.2 The fish communities characterising the Hornsea Three fish and shellfish study area were found to comprise mainly demersal fish species such as whiting Merlangius merlangus, dab Limanda limanda, plaice Pleuronectes platessa, solenette Buglossidium luteum and grey gurnard Eutrigula gurnardus, all of which were recorded in abundance during trawl surveys. The Hornsea Three fish and shellfish study area was also found to be characterised by other demersal species such as lemon sole, common sole and cod. Small demersal species including the short spined sea scorpion Myoxocephalus scorpius, lesser weaver Echiichthys vipera, dragonet Callionymus lyra and scaldfish Arnoglossus laterna were also recorded in surveys across the former Hornsea Zone including the Hornsea Three array area.
- 3.7.1.3 Spatial variability was also noted in the trawl datasets with depth identified as an important factor influencing communities. Offshore areas, including the Hornsea Three array area, the offshore section of the offshore cable corridor and the rest of the former Hornsea Zone, were primarily characterised by a similar suite of demersal species including whiting, dab, plaice, solenette and grey gurnard, with differences apparent in the communities in deeper areas (e.g. increased abundances of whiting). By contrast, communities recorded in shallow, inshore areas were characterised by lower abundances of species like dab (which were abundant elsewhere) and high abundances of crustaceans (discussed in section 3.7.4 below).
- 3.7.1.4 Pelagic species recorded in the Hornsea Three fish and shellfish study area included sprat Sprattus sprattus, herring and mackerel Scomber scombrus with sprat and herring identified as being two of the key characterising species within the Hornsea Three fish and shellfish study area. Mackerel was found to have seasonal variability and appeared to be more abundant in autumn with very low numbers occurring in spring. Sprat showed strong seasonal patterns in abundance, with notably higher abundances in spring than autumn. The high abundances recorded during the spring (April) otter trawl survey may coincide with the start of the peak spawning period for this species (May to June; Coull et al., 1998). As with sprat, herring also showed a strong seasonal pattern, with high abundances recorded during the spring survey in inshore areas close to the Humber Estuary and lower abundances in autumn.

- Two sandeel species were recorded in trawl surveys within the Hornsea Three fish and shellfish study 3.7.1.5 area: lesser sandeel Ammodytes tobianus and greater sandeel which are hereafter referred to collectively as sandeel Ammodytes sp. These species were generally recorded at low abundances during trawl surveys, particularly during otter trawl surveys, compared to many of the other characterising species. Sandeel were also recorded during epibenthic beam trawls and at generally higher abundances than in otter trawls, however, abundances were still lower than for many other key species such as solenette, dab and scaldfish. It should be noted, however, that these survey methods are not specifically designed to sample sandeel. Sandeel abundances as recorded during trawl surveys across the former Hornsea Zone were generally found to be highest to the west of the Hornsea Three array area. Sandeel habitats in the North Sea have been mapped using data collected from fishing vessels targeting sandeel (Jensen et al., 2010) and therefore give an indication of the distribution of sandeel habitats across the North Sea (although it should be noted that these do not represent all the sandeel habitats in the North Sea). Sandeel habitats were shown to occur throughout the southern North Sea fish and shellfish study area, including across the former Hornsea Zone, the Hornsea Three offshore cable corridor (i.e. North Norfolk sandbanks), to the northwest of the former Hornsea Zone and Dogger Bank (see Jensen et al., 2010 and Figure 3.22 of volume 5, annex 3.1: Fish and Shellfish Technical Report).
- 3.7.1.6 Potential sandeel habitats were also mapped using particle size analysis (PSA) data (collected as part of the Benthic Ecology characterisation; see volume 5 annex 2.1: Benthic Ecology Technical Report) and broadscale SeaZone HydroSpatial sediment data, which were processed according to the methodologies described in Latto et al. (2013). This analysis allowed for identification of "preferred", "marginal" and "unsuitable" sandeel habitats in the Hornsea Three and wider southern North Sea fish and shellfish study areas (full details of these methodologies are presented in volume 5, annex 3.1: Fish and Shellfish Technical Report). The results of these analyses (see Figure 3.23 of volume 5, annex 3.1: Fish and Shellfish Technical Report) largely reflected the patterns detected in trawl surveys discussed above. Sandeel habitats were considered to be "preferred" across most of the Hornsea Three fish and shellfish study area, including the Hornsea Three array area, although these were most extensive to the west of the Hornsea Three array area. These habitats were also recorded along the Hornsea Three offshore cable corridor in the vicinity of the North Norfolk Sandbanks, with "marginal" areas in coarse, gravelly areas, including the nearshore sections of the Hornsea Three offshore cable corridor.







Elasmobranchs, including thornback ray Raja clavata and spotted ray Raja montagui, were recorded in 3.7.1.7 surveys across the former Hornsea Zone but at very low abundances across the Hornsea Three fish and shellfish study area (including both the Hornsea Three aray area and the offshore cable corridor). Ray species have also been recorded and tagged in proximity to the nearshore section of the Hornsea Three offshore cable corridor (i.e. offshore of Wells-next-the-Sea) in a recent tagging study by Cefas (McCully et al., 2013). This study showed that elasmobranch catches were dominated by thornback ray, with proportionally more large females recorded here than other nearshore areas surveyed (e.g. off of Southwold and Lowestoft). Other elasmobranch species such as the smooth hound *Mustelus mustelus* and tope shark Galeorhinus galeus have been reported to occur in the southern North Sea fish and shellfish study area and although these species were not recorded during surveys across the former Hornsea Zone, it is thought that spawning and/or nursery habitats may potentially occur in inshore areas of the Hornsea Three fish and shellfish study area (ERM, 2012).

3.7.2 Fish spawning and nursery habitats

3.7.2.1 Spawning and nursery habitats present in the Hornsea Three fish and shellfish study area are summarised in Table 3.9 for all species for which data exist. Nursery and spawning habitats were categorised by Ellis et al. (2012) as either high or low intensity dependant on the level of spawning activity or abundance of juveniles recorded within these habitats (Coull et al. (1998) does not provide this level of detail). These spawning and nursery habitats (including mapping of these relative to Hornsea Three) are fully discussed in volume 5, annex 3.1: Fish and Shellfish Technical Report.

3.7.3 Migratory fish species

3.7.3.1 A number of migratory fish species have the potential to occur in the southern North Sea fish and shellfish study area, migrating to and from rivers and other freshwater bodies in the area which these species use either for spawning habitat (e.g. sea lamprey Petromyzon marinus, river lamprey Lampetra fluviatilis, twaite shad Alosa fallax, allis shad Alosa alosa, Atlantic salmon Salmo salar and sea trout Salmo trutta), or growth and development to the adult phase with spawning occurring at sea (i.e. European eel Anguilla anguilla). These species have the potential to occur in a number of rivers in the southern North Sea fish and shellfish study area, including those flowing into the Wash, although the most important river for these species on the east coast of England is the Humber Estuary (Perez-Dominguez, 2008; Allen et al., 2003; Proctor et al., 2000; Proctor and Musk, 2001). These species are fully discussed in volume 5, annex 3.1: Fish and Shellfish Technical Report, including their likely occurrence in the Hornsea Three array area and offshore cable corridor and in coastal and estuarine habitats in the southern North Sea fish and shellfish study area. Although these may occur within Hornsea Three fish and shellfish study area from time to time, abundances are expected to be very low.

3.7.4 Shellfish species

3.7.4.1 The shellfish ecology of the Hornsea Three fish and shellfish study area was found to be primarily characterised by four commercial species: brown crab, European lobster, Nephrops and common whelk Buccinum undatum. Of these species, brown crab were found to be by far the most abundant species in the Hornsea Three fish and shellfish study area, especially along the nearshore section of the Hornsea Three offshore cable corridor where it is targeted by commercial fisheries along the north Norfolk coast. Lobster was also present along the Hornsea Three offshore cable corridor though at much lower abundances. Both of these species are particularly important to commercial fisheries in the southern North Sea. Whelk is also targeted by commercial fisheries along the Hornsea Three offshore cable corridor, with increasing importance to commercial fisheries in recent times. Nephrops, in contrast, was recorded consistently in deep water, sandy mud habitats within the Hornsea Three array area and in the deep waters to the north and northwest of the array area. *Nephrops* are targeted by commercial fishing fleets from the UK, Belgium and Netherlands within the Hornsea Three array area and the deeper areas to the north (e.g. Outer Silver Pit). Overwintering, spawning and/or nursery habitats for brown crab and Nephrops are expected to coincide with the Hornsea Three fish and shellfish study area (see volume 5, annex 3.1: Fish and Shellfish Technical Report for further discussion).





Table 3.9: Summary of spawning and nursery habitats within the Hornsea Three and southern North Sea fish and shellfish study areas from data presented in Coull *et al.* (1998), Ellis *et al.* (2010), Rogers *et al.* (1998), ERM (2012) and surveys across the former Hornsea Zone. Note: Distances should be interpreted with caution as boundaries drawn by Coull *et al.* (1998) and Ellis *et al.* (2010) should be considered guidelines rather than definitive boundaries (see volume 5, annex 3.1: Fish and Shellfish Technical Report).

		Spawning habitats		Nursery habitats		
:	Species	Description	Distance to Hornsea Three (km)	Description	Distance to Hornsea Three (km)	
Whiting	Merlangius merlangus	Low intensity spawning habitat coinciding with the Hornsea Three fish and shellfish study area, including inshore sections of the Hornsea Three offshore cable corridor. Spawns February to June.	0	High intensity nursery habitat across most of the Hornsea Three fish and shellfish study area. Low intensity nursery habitat in inshore sections of the Hornsea Three offshore cable corridor.	0	
Cod	Gadus morhua	Low intensity spawning habitat coinciding with the Hornsea Three fish and shellfish study area. Spawns January to April.	0	Low intensity nursery habitat coinciding with Hornsea Three (array area and offshore cable corridor); high intensity nursery habitat to the west of former Hornsea Zone.	0	
Dab	Limanda limanda	No data.	No data.	Juvenile dab recorded in sandy coastal habitats, including the Wash and inshore along the north Norfolk coast.	No data.	
Plaice	Pleuronectes platessa	High intensity spawning habitat coinciding with the Hornsea Three fish and shellfish study area. Spawns January to March.	0	Low intensity nursery habitat coinciding with inshore sections of the Hornsea Three offshore cable corridor.	0	
Lemon sole	Microstomus kitt	Spawning grounds coinciding with the Hornsea Three offshore cable corridor, though not the Hornsea Three array area. Spawns April to September.	0	Nursery habitat coinciding with the Hornsea Three offshore cable corridor.	0	
Common sole	Solea solea	Low intensity spawning habitat coinciding with the inshore sections of the Hornsea Three offshore cable corridor and to the north of the Hornsea Three array area. Spawns March to May.	0	Low intensity nursery habitat coinciding with inshore sections of the Hornsea Three offshore cable corridor.	0	
Sprat	Sprattus sprattus	Spawning habitat coinciding with Hornsea Three, excluding much of the Hornsea Three offshore cable corridor. Spawns May to August.	0	Nursery habitats coinciding with Hornsea Three (array area and offshore cable corridor), though not inshore sections of the Hornsea Three offshore cable corridor.	0	
Herring	Clupea harengus	Autumn spawning (September to October) habitat to the west of the Hornsea Three array area, with spring (April) spawning population in the Wash.	Hornsea Three array area: 83 ª Hornsea Three offshore cable corridor: 52 ª	Low intensity nursery habitat coinciding with Hornsea Three (array area and offshore cable corridor), with high intensity nursery habitat further west in the Wash.	0	
Mackerel	Scomber scombrus	Spawning habitat coinciding with the Hornsea Three array area and much of the Hornsea Three offshore cable corridor. Spawns May to August.	0	Low intensity nursery habitats coinciding with Hornsea Three (array area and offshore cable corridor).	0	
Thornback ray	Raja clavata	Spawning females recorded off Wells-next-the-Sea indicating the waters off the north Norfolk coast and the Greater Wash (i.e. the nearshore sections of the Hornsea Three offshore cable corridor) represent spawning habitat for this species (McCully <i>et al.</i> , 2013). Reported to spawn in summer months, with records above made in June and July.	No data.	Low intensity nursery habitat in inshore section of the Hornsea Three offshore cable corridor and to the west within and around the Wash.	0	
Spotted ray	Raja montagui	Spawning in the southern North Sea fish and shellfish study area. Lay egg cases on coarse sediment or rocky substrates in April to July.	No data.	Nursery habitat within the southern North Sea fish and shellfish study area.	No data.	
Sandeel	Ammodytes spp. and Hyperoplus lanceolatus	High intensity spawning grounds to the north of the Hornsea Three array area, with low intensity spawning grounds coinciding with Hornsea Three (array area and offshore cable corridor). Spawns November to February.	0	Low intensity nursery habitats coinciding with Hornsea Three (array area and offshore cable corridor).	0	
Anglerfish	Lophius spp.	No data.	No data.	Low intensity nursery habitat coinciding with the Hornsea Three array area and offshore section of the Hornsea Three offshore cable corridor. Hornsea Three lies at the southern extent of anglerfish nursery habitats in the North Sea.	0	







		Spawning habitats		Nursery habitats	
:	Species	Description	Distance to Hornsea Three (km)	Description	Distance to Hornsea Three (km)
Spurdog	Squalus acanthias	Females give birth in coastal waters in the southern North Sea fish and shellfish study area between August and December.	No data.	Low intensity nursery habitat coinciding with the Hornsea Three array area and offshore section of the Hornsea Three offshore cable corridor. Hornsea Three lies at the southern extent of spurdog nursery habitats in the North Sea.	0
Горе shark	Galeorhinus galeus	Spawning in the southern North Sea fish and shellfish study area during the summer months.	No data.	Low intensity nursery habitat coinciding with the Hornsea Three array area and offshore section of the Hornsea Three offshore cable corridor. Hornsea Three lies at the eastern extent of tope nursery habitat in the southern North Sea.	0
Smooth nound	Mustelus mustelus	Mating and birth in the southern North Sea fish and shellfish study area in summer.	No data.	No data.	No data.
Starry smooth nound	Mustelus asterias	Mating and birth in the southern North Sea fish and shellfish study area in summer.	No data.	No data.	No data.
_esser spotted logfish	Scyliorhinus canicula	Spawning within the southern North Sea fish and shellfish study area in spring and early summer, though little is known about where eggs are deposited.	No data.	No data.	No data.
Blue whiting	Micromesistius poutassou	No known spawning habitats in the Hornsea Three fish and shellfish study area.	N/A	Low intensity nursery habitat immediately to the north of the Hornsea Three array area. Hornsea Three lies at the southern extent of blue whiting nursery habitats in the North Sea.	0
Ling	Molva molva	No known spawning habitats in the Hornsea Three fish and shellfish study area.	N/A	Low intensity nursery habitat immediately to the north of the Hornsea Three array area. Hornsea Three lies at the southern extent of ling nursery habitats in the North Sea.	0
Hake	Merluccius merluccius	No known spawning habitats in the Hornsea Three fish and shellfish study area.	N/A	Low intensity nursery habitat immediately to the north of the Hornsea Three array area. Hornsea Three lies at the southern extent of hake nursery habitats in the North Sea.	0
Haddock	Melanogrammus aeglefinus	No known spawning habitats in the Hornsea Three fish and shellfish study area.	N/A	Nursery habitats located far to the northwest of Hornsea Three array area.	168
Brown crab	Cancer pagurus	Spawning habitats known to occur to the west of the offshore cable corridor.	37	Nursery habitats may be present along the Lincolnshire and North Norfolk coasts, although these have not previously been mapped.	No data
lephrops	Nephrops norvegicus	Spawning habitats coinciding with the Hornsea Three array area and offshore section of offshore cable corridor. Extending further to the north, south and west of the Hornsea Three array area.	0	Nursery habitats coinciding with the Hornsea Three array area and offshore section of offshore cable corridor. Extending further to the north, south and west of the Hornsea Three array area.	0







3.7.5 **Designated sites**

- 3.7.5.1 Designated sites, with fish species as listed features, identified in section 3.6.2, are described here and discussed in full in volume 5, annex 3.1: Fish and Shellfish Ecology Technical Report.
- 3.7.5.2 A number of the fish species which were recorded during historic surveys across the former Hornsea Zone (see Table 3.8 and Figure 3.1), or identified as having the potential to be present within the Hornsea Three fish and shellfish study area, are listed under conservation legislation with five of these species listed as Annex II species under the EU Habitats Directive. This includes sea lamprey and river lamprey which are listed as gualifying features of the Humber Estuary SAC, but not primary reasons for site selection. These two species are also listed on the Humber Estuary Ramsar and Humber Estuary SSSI. There is currently limited understanding of how these species use the Humber Estuary (e.g. during migration), although these species are known to migrate through the Humber Estuary to freshwater spawning habitats, including in the River Derwent SAC, a tributary of the Humber Estuary which lists river and sea lamprey as qualifying features, with river lamprey listed a primary feature for selection of this site. A number of other Natura 2000 sites within the southern North Sea fish and shellfish study area, though outside UK waters, list these Annex II fish species as features. These are presented relative to Hornsea Three in Figure 3.3 and include:
 - Vlakte van de Raan Site of Community Importance (SCI; Belgium; twaite shad and sea lamprey);
 - Bokrum-Riffgrund SCI (twaite shad);
 - Hamburgisches Wattenmeer SCI (twaite shad, sea lamprey and river lamprey); .
 - Unterelbe SCI (twaite shad, Atlantic salmon, sea lamprey and river lamprey); •
 - NTP S-H Wattenmeer un angrenzende Küstengebiete SCI (sea lamprey and river lamprey);
 - Sylt Outer Reef SCI (twaite shad and river lamprey);
 - Vlakte van de Raan SAC (Netherlands; twaite shad, river lamprey, sea lamprey);
 - Waddenzee SAC (twaite shad, river lamprey, sea lamprey); •
 - Noordzeekustzone SAC (twaite shad, river lamprey, sea lamprey); and •
 - Noordzeekustzone II SCI (allis shad, twaite shad, river lamprey, sea lamprey). •
- 3.7.5.3 The Net Gain Marine Conservation Zone (MCZ) Project made recommendations to the UK government in 2011 on the designation of MCZs within the southern North Sea (coinciding with the UK portion of the southern North Sea fish and shellfish study area) and the southern part of the northern North Sea (Net Gain, 2011). European eel and European smelt are both listed as features under the MCZ Project, with European eel reported as being recorded in the Markham's Triangle rMCZ (see Figure 3.3), although it was not proposed as a feature for designation due to uncertainties regarding the importance of this species to this site (Net Gain, 2011).

Valued Ecological Receptors 3.7.6

- 3.7.6.1 The value of ecological features is dependent upon their biodiversity, social, and economic value within a geographic framework of appropriate reference (CIEEM, 2016). Full details of the methods used to provide valuations of fish and shellfish receptors, following the Chartered Institute for Ecology and Environmental Management (CIEEM, 2016) guidelines, are provided in section 4 of volume 5, annex 3.1: Fish and Shellfish Technical Report. Based on the baseline characterisation summarised above and fully presented in volume 5, annex 3.1: Fish and Shellfish Ecology Technical Report, a number of VERs were identified within the southern North Sea fish and shellfish study area. Table 3.10 provides a summary of these VERs and a valuation of their importance within the Hornsea Three fish and shellfish study area based the criteria detailed in volume 5, annex 3.1: Fish and Shellfish Technical Report, including:
 - Populations present within the southern North Sea fish and shellfish study area;
 - Spawning, nursery and migratory behaviour within the southern North Sea fish and shellfish study area; and
 - trophic levels (e.g. prey species for bird and marine mammal species).
- 3.7.6.2 In some cases, a number of fish or shellfish species may be grouped (e.g. migratory fish species, elasmobranchs) as their distribution across the Hornsea Three and southern North Sea fish and shellfish study areas show similarities across a number of species. These may also be grouped based on the relative risks that the Hornsea Three project poses to these species, e.g. similarities in sensitivities (i.e. elasmobranchs) or distances to key habitats for these species (e.g. estuaries for migratory fish species). A detailed justification of how these valuations were assigned is presented in volume 5, annex 3.1: Fish and Shellfish Ecology Technical Report and further information on commercially important species is provided in volume 2, chapter 6: Commercial Fisheries.



Commercial, conservation and ecological interest, including importance in supporting species of high





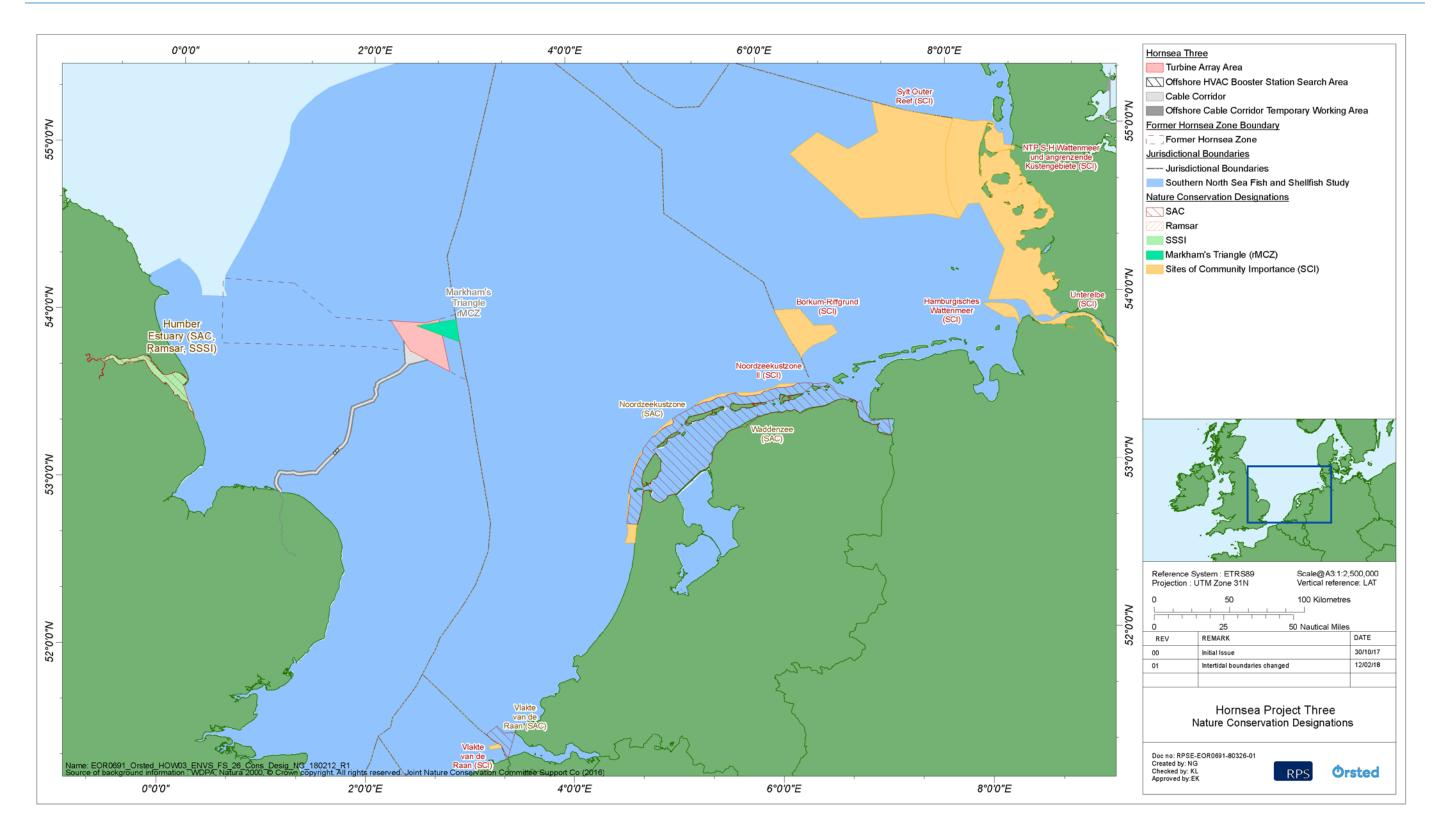


Figure 3.3: Nature conservation designations within the southern North Sea fish and shellfish study area with Annex II fish species listed as qualifying features.







Table 3.10: Fish and Shellfish Valued Ecological Receptors (VERs) within the southern North Sea fish and shellfish study area and their value/importance within the Hornsea Three fish and shellfish study area.

VER	Valuation	Importance within the Hornsea Three fish and shellfish study area and justification
Demersal fish species		
Whiting	Regional	Most abundantly recorded and widely distributed species across the Hornsea Three fish and shellfish study area. Low intensity spawning and high to low intensity species in the region and a key prey species for other marine species (particularly harbour porpoise).
Cod	Regional	Recorded at low abundances throughout the Hornsea Three fish and shellfish study area. Low intensity spawning and nursery habitats, with high intensity nu Commercially important species. UK Biodiversity Action Plan (BAP) priority species, listed by OSPAR as threatened and/or declining and listed as vulnerable (IUCN) Red List.
Dab	Regional	Abundantly recorded throughout the Hornsea Three fish and shellfish study area and one of the key characterising species. Fished commercially, though usu
Plaice	Regional	Recorded at moderate abundances throughout the Hornsea Three fish and shellfish study area and one of the key characterising species. High intensity spatishes inshore areas. Commercially important species. UK BAP priority species.
Lemon sole	Local	Recorded at low abundances. Spawning and nursery habitats coinciding with the Hornsea Three fish and shellfish study area. Targeted by commercial fishin
Common sole	Local	Recorded at very low abundances within the Hornsea Three fish and shellfish study area. Low intensity spawning and nursery grounds, though likely to be at areas. Commercially important species. UK BAP priority species.
Other demersal species	Local	Includes grey gurnard and solenette (key characterising species of the fish assemblage) and small demersal species such as common dragonet, short spine or nursery habitats. Little or no commercial importance. Not listed under nature conservation legislation. Likely prey items for fish, bird and marine mammal s
Elasmobranchs	Local	Species include thornback, spotted, blonde and cuckoo ray, spurdog, starry smooth hound, basking shark and lesser spotted dogfish. All recorded at low aburay in inshore sections of the Hornsea Three offshore cable corridor and low intensity nursery for spurdog and tope. Low commercial value in the southern Ne species or listed by OSPAR as threatened and/or declining.
Pelagic fish species		
Herring	Regional	Recorded at moderate abundances. Nursery habitats likely to occur throughout the Hornsea Three fish and shellfish study area. Autumn spawning ground lo Flamborough Head. UK BAP species and nationally important marine feature (NIMF) although populations in Hornsea Three fish and shellfish study area not mammals. Important commercial fish species.
Sprat	Regional	Abundantly recorded throughout the Hornsea Three fish and shellfish study area and a key characterising species in the fish assemblage. Spawning and nur marine mammal species. Commercially important species.
Mackerel	Local	Seasonally abundant, with relatively high abundances in autumn within the Hornsea Three fish and shellfish study area. Spawning and nursery habitats (low Commercially important species.
Bentho-pelagic fish species		·
Sandeel	Regional	Greater and lesser sandeel recorded throughout the Hornsea Three fish and shellfish study area. Low intensity spawning and nursery habitats occur across intensity spawning grounds immediately to the north of the Hornsea Three array area. Important prey species for fish, birds and marine mammals. Commercial through populations in Hornsea Three fish and shellfish study area not nationally important.

Chapter 3 - Fish and Shellfish Ecology **Environmental Statement** May 2018

intensity nursery habitats. Commercially important fish

nursery to the west of the former Hornsea Zone. ble on the International Union for Conservation of Nature

usually as by-catch.

pawning habitats with low intensity nursery habitats in

hing vessels.

e at the northern extent of the main spawning and nursery

ined sea scorpion and gobies. No information on spawning I species.

abundances. Spawning and nursery habitats for thornback North Sea. Many elasmobranch species listed as UK BAP

l located to the west of the former Hornsea Zone, off not nationally important. Prey species for birds and marine

nursery habitats present. Important prey species for bird and

ow intensity) present. UK BAP species and NIMF.

ss the Hornsea Three fish and shellfish study area, high ercially important species. UK BAP species and a NIMF,





VER	Valuation	Importance within the Hornsea Three fish and shellfish study area and justification
Migratory fish species		
		Likely to undertake migratory movements through the Humber Estuary and other SACs/SCIs in the southern North Sea fish and shellfish study area. Single recorded during historic surveys across the former Hornsea Zone, or close to the Humber Estuary.
River lamprey, sea lamprey, Atlantic salmon, twaite shad, allis shad, sea trout, European	Regional to International	River and sea lamprey, Atlantic salmon and allis and twaite shad are Annex II species and are listed as qualifying features of a number of SACs/SCIs within such these are considered to be of international importance.
eel and European smelt		Sea trout, European eel and European smelt are all listed as UK BAP priority species and European eel is also listed as critically endangered on the IUCN R of regional importance.
		These species may occur within the Hornsea Three fish and shellfish study area, although occurrences are expected to be infrequent and abundances are expected to be abundances.
Shellfish species		
Brown (Edible) crab	Regional	Most important commercial shellfish species in the Hornsea Three fish and shellfish study area, particularly along the Hornsea Three offshore cable corridor overwinter within the Hornsea Three fish and shellfish study area and potential nursery habitat in inshore areas.
European lobster	Regional	Considerably less abundant than brown crab but high commercial value and therefore important species to local fisheries within the Hornsea Three fish and
Nephrops	Regional	Recorded primarily in deep water within the Hornsea Three array area and to the north of it, coinciding with known spawning and nursery habitats. Commerce study area.
Common whelk	Local	Present within the nearshore section of the Hornsea Three offshore cable corridor and of increasing commercial importance to north Norfolk fisheries.
Other shellfish species	Local	Species include velvet swimming crab, brown and pink shrimp in the nearshore section of the Hornsea Three offshore cable corridor and are targeted by cor shellfish study area. European common squid recorded throughout the Hornsea Three fish and shellfish study area though of limited value to commercial fisher the study area.



gle individuals of Atlantic salmon and twaite shad were

thin the southern North Sea fish and shellfish study area. As

Red List and these species are therefore considered to be

re expected to be very low.

dor. Targeted by north Norfolk commercial fisheries. Likely to

nd shellfish study area and wider area.

nercially important in the Hornsea Three fish and shellfish

commercial fishing fleets in the southern North Sea fish and fisheries.





Future baseline scenario 3.7.7

- 3.7.7.1 The Infrastructure Planning (Environmental Impact Assessment) Regulations 2017 requires that "an outline of the likely evolution thereof without implementation of the development as far as natural changes from the baseline scenario can be assessed with reasonable effort on the basis of the availability of environmental information and scientific knowledge" is included within the Environmental Statement.
- 3.7.7.2 In the event that Hornsea Three does not come forward, an assessment of the future baseline conditions has been carried out and is described within this section.
- 3.7.7.3 Recent research has suggested that there have been substantial changes in the fish communities in the northeast Atlantic over several decades as a result of a number of factors including climate change and fishing activities (DECC, 2016a). These communities consist of species that have complex interactions with one another and the natural environment. Fish and shellfish populations are subject to natural variation in population size and distributions, largely as a result of year to year variation in recruitment success and these population trends will be influenced by broad-scale climatic and hydrological variations, as well as anthropogenic activities such as climate change and overfishing. Fish and shellfish play a pivotal role in the transfer of energy from some of the lowest to the highest trophic levels within the ecosystem and serve to recycle nutrients from higher levels through the consumption of detritus. Consequently, their populations will be determined by both top-down factors, such as ocean climate and plankton abundance, and bottom-up factors, such as predation. Fish and shellfish are important prey items for top marine predators including elasmobranchs, seabirds, cetaceans and humans, and small planktivorous species such as sandeel and herring act as important links between zooplankton and top predators (Frederiksen et al. 2006).
- 3.7.7.4 Climate change may influence fish distribution and abundance, affecting growth rates, recruitment, behaviour, survival and response to changes of other trophic levels. Within the southern North Sea, increased sea surface temperatures may lead to an increase in the relative abundance of species associated with more southerly areas. For example data on herring and sardine (Sardina sp.) landings at ports in the English Channel and southern North Sea showed that higher herring landings were correlated with colder winters, while warm winters were associated with large catches of sardine (Alheit and Hagen, 1997). Studies have shown that anchovy Engraulis encrasicolus have extended their distribution throughout the North Sea, from which they were largely absent until the mid-1990s (Alheit et al., 2012).

- One potential effect of increased sea surface temperatures is that some fish species will extend their 3.7.7.5 distribution into deeper, colder waters. In these cases, however, habitat requirements are likely to become important, with some shallow water species having specific habitat requirements in shallow water areas which are not available in these deeper areas. For example sandeel, is less likely to be able to adapt to increasing temperatures as a result of its specific habitat requirements for coarse sandy sediment; declining recruitment in sandeel in parts of the UK has been correlated with increasing temperature (Heath et al., 2012). Climate change may also affect key life history stages of fish and shellfish species, including the timing of spawning migrations (BEIS, 2016). However climate change effects on marine fish populations are difficult to predict and the evidence is not easy to interpret and therefore it is difficult to make accurate estimations of the future baseline scenario for the entire lifetime of the Hornsea Three project.
- 3.7.7.6 the biomass of commercially valuable species, and non-target species. Overfishing can reduce the resilience of fish and shellfish populations to other pressures, including climate change and other anthropogenic impacts. For example, a study on cod in an area where trawl fishing has been banned since 1932 indicated that this population was significantly more resilient to environmental change (including climate change) than populations in neighbouring fished areas (Lindegren et al., 2010). Conversely modelling by Beggs et al. (2013) indicated that cod may be more sensitive to climate variability during periods of low spawning stock biomass. There are indications that overfishing in UK waters is reducing to some degree, with declines in fishing mortality estimates in recent years and ICES advice suggesting that some of the stocks are recovering, with increased guotas for several species in 2016 (see http://www.ices.dk/community/advisory-process/Pages/Latest-advice.aspx). OSPAR's Quality Status Report (OSPAR, 2010) concluded that many fish stocks are still outside safe biological limits, although there have been some improvements in some stocks. Should these improvements continue, this may not result in significant changes in the species assemblage in the southern North Sea fish and shellfish study area, although may result in increased abundances of the characterising species present in the area.
- 3.7.7.7 The Hornsea Three fish and shellfish baseline characterisation described in the preceding sections (and presented in detail in volume 5, annex 3.1: Fish and Shellfish Technical Report) represents a 'snapshot' of the fish and shellfish assemblages of the southern North Sea, within a gradual and continuously changing environment. Any changes that may occur during the lifetime of the project (i.e. construction, operation and decommissioning) should be considered in the context of the natural variability and anthropogenic effects, including climate change, overfishing and other environmental impacts.



In addition to climate change, overfishing subjects many fish species to considerable pressure, reducing





3.7.8 Data limitations

- 3.7.8.1 Mobile species, such as fish, exhibit varying spatial and temporal patterns. All site specific surveys and historic surveys across the former Hornsea Zone (i.e. otter and epibenthic beam trawls) provide a semiseasonal description of the fish and shellfish assemblages within the Hornsea Three fish and shellfish study area. The data collected during these surveys, however, represent snapshots of the fish and shellfish assemblage within the Hornsea Three fish and shellfish study area at the time of sampling and the fish and shellfish assemblages may vary considerably both seasonally and annually. Furthermore, the efficiency of the survey methods employed at collecting particular species will vary depending on the nature of the survey methods used and the species recorded. For example, the semi-pelagic otter trawl would not collect pelagic species (e.g. herring and sprat) as efficiently as a pelagic trawl. Similarly, the 2 m scientific beam trawl would not be as efficient at collecting sandeel and shellfish species as other methods used commercially in the Hornsea Three fish and shellfish study area (e.g. sandeel or shrimp trawls and shellfish potting).
- 3.7.8.2 In order to control for these limitations, the survey data have been discussed in the context of literature reviewed for the wider southern North Sea fish and shellfish study area. This includes commercial fisheries consultation work undertaken as part of the commercial fisheries baseline characterisation (volume 5, annex 6.1: Commercial Fisheries Technical Report), which provides a broader picture of the fish assemblages occurring across the area to ensure a robust characterisation for the purposes of the EIA. Specific data limitations with respect to the success of historic sampling across the former Hornsea Zone are presented in section 2.6 of volume 5, annex 3.1.
- 3.7.8.3 As discussed in section 3.5.4, the approach to data collection, including the use of survey data from across the former Hornsea Zone, Hornsea Project One and Hornsea Project Two, was agreed with the EWG, including representatives from the MMO, Cefas and Natural England.

Key parameters for assessment 3.8

3.8.1 Maximum design scenario

3.8.1.1 to result in the greatest effect on an identified receptor or receptor group. These scenarios have been selected from the details provided in the project description (volume 1, chapter 3: Project Description). Effects of greater adverse significance are not predicted to arise should any other development scenario to that assessed here, based on details within the project Design Envelope (e.g. different turbine layout), be taken forward in the final design scheme.

3.8.2 Impacts scoped out of the assessment

3.8.2.1 On the basis of the baseline environment and the project description outlined in volume 1, chapter 3: Project Description, a number of impacts have been scoped out of the assessment for fish and shellfish ecology as agreed through the Marine Processes, Benthic Ecology and Fish and Shellfish Ecology EWG. These impacts are outlined, together with a justification for scoping them out, in Table 3.12.



The maximum design scenarios identified in Table 3.11 have been selected as those having the potential



Table 3.11: Maximum design scenario considered for the assessment of potential impacts on fish and shellfish ecology.

Potential impact	Maximum design scenario	
Construction phase		I
	Total subtidal temporary habitat loss of up to $68,645,736 \text{ m}^2$ (1,301,520 m ² + 4,235,774 m ² + 1,560,000 m ² + 19,920,000 m ² + 6,300,000 m ² + 4,704,000 m ² + 142,300 m ² + 244,600 m ² + 27,492,030 m ² + 2,405,912 m ² + 339,600 m ²). A further breakdown of the habitat loss is provided in the bullet points below.	
	Hornsea Three array area construction over up to eight years over two phases. A gap of up to three years may occur between an activity finishing in the first phase and starting in the second phase of construction. Pre-construction activities will occur one to two years prior to the start of the eight year construction. The construction activities will occur operiod:	The maximum desig transmission due to offshore HVDC sub:
	 Foundation installation: up to 2.5 years; Cable installation: up to 2.5 years; and Substations and platforms: up to 38 months (two months per structure). 	Seabed preparation maximum design sc habitat loss, compar
	Hornsea Three offshore cable corridor construction over up to eight years over two phases. A gap of up to three years may occur between an activity finishing in the first phase and starting in the second phase of construction. Pre-construction activities will occur one to two years prior to the start of the eight year construction. The construction activities will occur over the following durations within the eight year construction period:	arisings resulting fro The area affected b preparation and sar
	 Cable installation: up to three years; and Substations: up to eight months (two months per substation). 	maximum volume of array, assuming all
	Pre-construction activities may include pre-construction geotechnical surveys; pre-lay grapnel runs of the cable route; sandwave clearance and the deposition of sandwave clearance material; boulder clearance; unexploded ordinance (UXO) clearance; pre-trenching/pre-sweeping; and out of service cable removal.	placed on the seabe "Temporary increas assessment below).
	Hornsea Three array area - foundations	assuming a mound volume 5, annex 1.1
Temporary habitat loss/disturbance from construction operations including foundation installation (e.g. jack-up	• Up to a total of 1,301,520 m ² temporary loss due to jack-up barge deployments for up to 319 foundations (up to 300 turbines, up to 12 offshore transformer substations, up to four offshore High Voltage Direct Current (HVDC) converter substations and up to three offshore accommodation platforms) assuming six spud cans per barge, 170 m ² seabed area affected per spud can and four jack up operations per turbine (319 foundations x six spud cans x 170 m ² per spud can x four jack ups);	seabed affected by cone shaped mound volume 5, annex 1.2 beneath this within t
operations and seabed preparation works) and cable laying operations (including	• Up to a total of 4,235,774 m ² of temporary loss from placement of coarse dredged material to a uniform thickness of 0.5 m (see justification, right) as a result of seabed preparation works prior to the installation of all gravity base foundations (GBFs). Comprising:	Only temporary hab preparation materia
anchor placement) may affect fish ecology.	• Up to a total of 1,225,800 m ³ of material from seabed clearance due to the installation of up to 300 turbines with GBFs (each with a seabed clearance volume of up to 4,086 m ³) affecting up to 2,451,600 m ² ;	associated with the scour protection, is
	• Up to a total of 735,000 m ³ of material from seabed clearance due to the installation of up to 12 offshore transformer substations with box GBFs (each with a seabed clearance volume of up to 61,250 m ³) affecting up to 1,470,000 m ² ;	encompasses, the a itself.
	• Up to a total of 139,552 m ³ of material from seabed clearance for up to four offshore HVDC convertor substations with box GBFs (each with a seabed clearance volume of up to 34,888 m ³) affecting up to 279,104 m ² ; and	The maximum design considered the buria
	• Up to a total of 17,535 m ³ of material from seabed clearance for up to three offshore accommodation platforms (each with a seabed clearance volume of up to 5,845 m ³) affecting up to 35,070 m ² .	burial depth cannot The maximum desig
	Up to a total of 1,560,000 m ² of temporary loss from the clearance of sandwaves prior to turbine installations.	nearshore area from considered the insta
	Hornsea Three array area - cables	potential temporary
	• Up to a total of 19,920,000 m ² from burial of up to 830 km of array cables as follows:	than the temporary eight horizontal dire
	 Up to a total of 14,490,000 m² due to 498 km of the array cable requiring sandwave clearance (up to 30 m wide corridor); and Up to a total of 4,980,000 m² due to boulder clearance and laying of up to 332 km of array cables by trenching, jetting, mass flow excavator, ploughing or vertical injection and similar tools currently under development augmented by cable protection installation (up to 15 m wide corridor). 	The purposeful grou times) may also be 600 m ² per groundir
	• Up to a total of 6,300,000 m ² from burial of up to 225 km of interconnector cables as follows:	from this activity is, associated with buri
	 Up to a total of 4,050,000 m² due to 135 km of the interconnector cable requiring sandwave clearance (up to 30 m wide corridor); and Up to a total of 2,250,000 m² due to boulder clearance and laying of up to 90 km of interconnector cables by trenching, jetting, mass flow excavator, ploughing or vertical injection and similar tools currently under development augmented by cable protection installation (up to 25 m wide corridor). 	



Chapter 3 - Fish and Shellfish Ecology Environmental Statement May 2018

Justification

sign scenario presented is associated with HVDC to the larger foundation sizes associated with the ubstations compared to the HVAC booster stations.

on works prior to GBF installation represents the scenario, with respect to spatial extent, for temporary pared to the temporary habitat loss associated with drill from jacket foundation installation.

I by the placement of material as a result of seabed andwave clearance has been calculated based on the of sediment placed across the entire Hornsea Three all this sediment is coarse material and therefore is abed (i.e. is not dispersed through tidal currents; see ases in suspended sediment concentrations" impact w). The total area of seabed affected was calculated ad of uniform thickness of 0.5 m height. As detailed in 1.1: Marine Processes Technical Report, the area of by this scenario broadly aligns with the scenario of a and of 1.7 m maximum height (see Table 4.24 of 1.1). Temporary loss of benthic habitat is assumed n the Hornsea Three array.

abitat loss associated with the deposition of seabed rial is included since the area of long term habitat loss be footprint of the turbine foundations and associated is greater than, and therefore completely e area impacted by the seabed preparation activity

sign scenario for temporary habitat loss has irial of all subtidal cables, except where the necessary ot be achieved.

sign scenario for temporary habitat loss in the om the installation of cables in the intertidal has stallation of all cables via trenching, as the total ry habitat loss associated with this method is greater y habitat loss associated with the excavation of up to rectional drilling (HDD) exits pits below MLWS.

ounding of the cable installation barge (up to eight e required in the nearshore area affecting up to ding event. The temporary habitat disturbance arising s, however, included within the 27,492,030 m² urial of the export cable.





Potential impact	Maximum design scenario	
	• Up to a total of 4,704,000 m ² from burial of up to 168 km of export cables (up to six trenches of 28 km length) within the array as follows:	
	 Up to a total of 3,024,000 m² due to 100.8 km of the export cables within the array requiring sandwave clearance (up to 30 m wide corridor); and Up to a total of 1,680,000 m² due to boulder clearance and laying of up to 67.2 km of interconnector cables by trenching, jetting, mass flow excavator, ploughing or vertical injection and similar tools currently under development augmented by cable protection installation (up to 25 m wide corridor). 	
	 Up to a total of 142,300 m² from placement of coarse dredged material to a uniform thickness of 0.5 m as a result of sandwave clearance within the Hornsea Three array, assuming a volume of up to 71,150 m³, placed on the seabed within the Hornsea Three array area. Up to a total of 244,600 m² from cable barge anchor placement associated with array, interconnector and export cable laying within the Hornsea Three array area assuming: one anchor (footprint 100 m²) repositioned every 500 m ((830,000 m + 225,000 m + 168,000 m) x one x 100 m² / 500 m = 244,600 m²). 	
	Hornsea Three offshore cable corridor	
	• Up to a total of 27,492,030 m ² from burial of up to 978 km of export cable (up to six trenches of 163 km length) as follows:	
	 Up to a total of 18,396,180 m² due to 613.2 km of the export cable requiring sandwave clearance (up to 30 m wide corridor); Up to a total of 9,095,850 m² due to boulder clearance and cable laying of up to 363.8 km of export cable by trenching, jetting, mass flow excavator, ploughing or vertical injection and similar tools currently under development augmented by cable protection installation (up to 25 m wide corridor for boulder clearance and 15 m wide corridor for cable installation). 	
	 Up to a total of 2,405,912 m² from placement of coarse, dredged material to a uniform thickness of 0.5 m as a result of sandwave clearance on the offshore cable corridor, assuming a volume of up to 1,202,956 m³, placed on the seabed within the Hornsea Three offshore cable corridor. Up to 339,600 m² from cable barge anchor placement associated with cable laying for subtidal export cables within the Hornsea Three offshore cable corridor broken down as follows: 	
	 First 20 km of the offshore cable corridor: Up to seven anchors (footprint of 100 m² each) repositioned every 500 m for up to six export cables (20,000 m x seven x 100 m² x six / 500 m = 168,000 m²); and Export cables beyond 20 km: one anchor (footprint of 100 m²) repositioned every 500 m for up to six export cables ((163,000 m - 20,000 m) x one x 100 m² x six / 500 m = 171,600 m²). 	
	 Drilling operations for foundation installation: Greatest sediment disturbance from a single foundation location Largest turbine monopile foundations (up to 160 monopiles), associated diameter 15 m, drilling to 40 m penetration depth, spoil volume per foundation 	Drilling of individua of relatively larger rates (e.g. potentia
	7,069 m ³ , up to 10% of foundations may be drilled.	duration), than sin for individual GBF
Increased suspended sediment concentrations (SSC) and associated deposition as a result of foundation installation, cable installation and seabed	 Largest offshore transformer substation piled jacket foundations (up to 12 foundations), 24 piles per foundation, 4 m diameter, drilling to 70 m penetration depth, spoil volume per foundation 21,112 m³, up to 100% of foundations may be drilled. Largest offshore HVDC converter substation piled jacket foundations (up to four foundations), 72 piles per foundation, 3.5 m diameter, drilling to 70 m penetration depth, spoil volume per foundation 48,490 m³, up to 100% of foundations may be drilled. Largest offshore accommodation platform monopile foundations (up to three monopiles), associated diameter 15 m, drilling to 40 m penetration depth, spoil 	The greatest volur individual foundati the largest diamet substations in the
preparation resulting in potential effects on	volume per foundation 7,069 m ³ , up to 100% of foundations may be drilled.	The volume of sec offshore accommo
fish and shellfish receptors.	Up to two foundations may be simultaneously drilled, with a minimum spacing of 1,000 m.	smaller than for m
	Disposal of drill arisings at water surface.	The HVDC transm
	Hornsea Three array area construction over up to eight years over two phases. A gap of up to three years may occur between an activity finishing in the first phase and starting in the second phase of construction. Foundation installation over up to 2.5 years within this time and substations and platforms over up to 38 months within this time.	substations and u in the largest num total volume of as compared to the H



Justification

idual turbine monopile foundations results in the release ger volumes of relatively fine sediment, at relatively lower initially leading to SSC effects over a wider area or longer similar potential impacts for bed preparation via dredging BFs (which are separately assessed).

blume of sediment disturbance by drilling, for both dations and for the array as a whole, is associated with neter monopile and piled jacket foundations for he array area.

sediment released through drilling of other turbine and imodation platform foundation types (e.g. piled jackets) is r monopiles.

smission system option (up to12 offshore transformer d up to four offshore HVDC converter substations) results umber of offshore substation foundations and the largest associated sediment disturbance in the array area e HVAC transmission system option.





Potential impact	Maximum design scenario	
	 Dredging for seabed preparation for foundation installation: Greatest sediment disturbance from a single foundation location Largest turbine GBF (up to 160 GBFs), associated base diameter 53 m, associated bed preparation area diameter 61 m, average depth 2 m), spoil volume per foundation 5,845 m³. Largest offshore transformer substation GBF (up to 12 GBFs), associated base dimensions 75 m, associated bed preparation area dimensions 175 m, average depth 2 m, spoil volume per foundation 61,250 m³. Largest offshore HVDC converter substation GBF (up to four GBFs), associated base dimensions 90 x 170 m, associated bed preparation area dimensions 98 x 178 m, average depth 2 m, spoil volume per foundation 34,888 m³. Largest offshore accommodation platform GBF (up to three GBFs), associated base diameter 53 m, associated bed preparation area diameter 61 m, average depth 2 m), spoil volume per foundation 34,888 m³. Largest offshore accommodation platform GBF (up to three GBFs), associated base diameter 53 m, associated bed preparation area diameter 61 m, average depth 2 m), spoil volume per foundation 5,845 m³. Disposal of material on the seabed within Hornsea Three. Dredging carried out using a representative trailer suction hopper dredger (11,000 m³ hopper capacity with split bottom for spoil disposal). Up to two dredgers to be working simultaneously, minimum spacing 1,000 m. Hornsea Three array area construction over up to eight years over two phases. A gap of up to three years may occur between an activity finishing in the first phase and starting in the second phase of construction. Foundation installation over up to 2.5 years within this time and substations and platforms over up to 38 months within this time. 	Dredging as part of s release of relatively s sediment, at relatively over a more restricted individual monopile of assessed above). The greatest sedime associated with the lat the greatest volume of in both scale and nur offshore accommoda The HVDC transmiss substations and up to in the largest numbe total volume of associ compared to the HV/ Note: this assessment passive plume (i.e. s dredging and dispose of coarse dredged mit temporary habitat los
	 Cable Installation Array cables Installation method: mass flow excavator; Total length 830 km; 4,980,000 m³ total spoil volume from installation of up to 830 km cables in a V-shape trench of width = 6 m and depth = 2 m (830 km x 6 m x 2 m x 0.5 (i.e. to account for V-shape of trench) = 4,980,000 m³; and 71,150 m³ total spoil volume from sand wave clearance by dredging or mass flow excavation within the Hornsea Three array area (based on the Hornsea Three array area gophysical survey data combined with cable installation design specifications). Interconnector cables Installation method: mass flow excavator; 15 interconnector cables, total length 225 km; and 1,350,000 m³ total spoil volume from installation of up to 225 km cables in a V-shape trench of width = 6 m and depth = 2 m (225 km x 6 m x 2 m x 0.5 (i.e. to account for V-shape of trench) = 1,350,000 m³). Export cables Up to six cable trenches; each 191 km in length (1,146 km in total); Installation method: mass flow excavator; 6,876,000 m³ total spoil volume from installation of up to 1,146 km cables in a V-shape trench of width = 6 m and depth = 2 m (six x 173 km x 6 m x 2 m x 0.5 (i.e. to account for V-shape of trench) = 6,876,000 m³. Export cables Up to six cable trenches; each 191 km in length (1,146 km cables in a V-shape trench of width = 6 m and depth = 2 m (six x 173 km x 6 m x 2 m x 0.5 (i.e. to account for V-shape of trench) = 6,876,000 m³: add 1,202,956 m³ total spoil volume from sandwave clearance via either a dredger or mass flow excavator within the Hornsea Three offshore cable corridor gophysical survey data combined with cable installation design specifications). Hornsea Three array area construction over up to eight years over two phases. A gap of up to three years within cable installation design specifications). Hornsea Three off	Cable installation ma surface laying with p techniques. Of these disturb the greatest v is considered to be the dispersion. The volume of mater vary according to the and shape) and the h accounting for stable requirements of the of available geophysica to be in the range 1 th offshore cable corrid Sandwave clearance tools. Of these, mass sediment in the clear maximum design sce SSC over more than potentially greater in potentially a greater a shorter duration ar assessment conside (i.e. sediments trans disposal operations. dredge disposal are



Justification

of seabed preparation for individual GBF results in the ly smaller overall volumes of relatively coarser ively higher rates (e.g. leading to higher concentrations cted area), than similar potential impacts for drilling of le or piled jacket foundations (which are separately

ment disturbance from a single GBF location is le largest diameter or dimension GBF, which results in ne of spoil from a single foundation. Due to differences number, GBFs for turbines, electrical substations and odation platforms are separately considered.

nission system option (up to12 offshore transformer p to four offshore HVDC converter substations) results iber of offshore substation foundations and the largest sociated sediment disturbance in the array area HVAC transmission system option.

ment considers effects on benthic ecology from a e. sediments transported via tidal currents) during bosal operations for foundation installation. Placements d materials during dredge disposal are considered in loss.

may involve ploughing, trenching, jetting, rock-cutting, h post lay burial, and/or surface laying installation ese, mass flow excavation will most energetically st volume of sediment in the trench profile and as such e the maximum design scenario for sediment

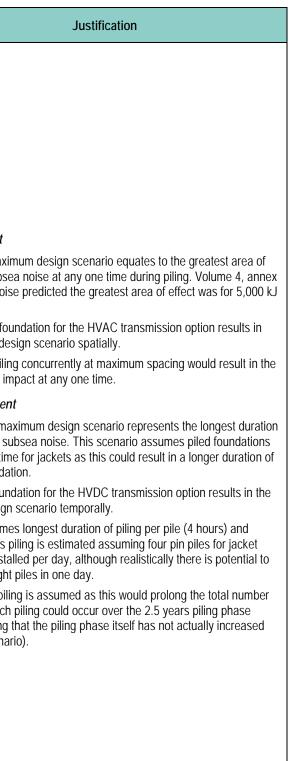
aterial to be cleared from individual sandwaves will the local dimensions of the sandwave (height, length he level to which the sandwave must be reduced (also ble sediment slope angles and the capabilities and he cable burial tool being used). Based on the sical data, the bedforms requiring clearance are likely 1 to 2 m height in the array or 1 to 6 m in height in the ridor.

nce may involve dredging or mass flow excavation ass flow excavation will most energetically disturb earance profile and as such is considered to be the scenario for sediment dispersion causing elevated and a very short period of time. Dredging will result in a r instantaneous local effect in terms of SSC and ter local thickness of sediment deposition, but likely of and smaller extent, respectively. Note: this iders effects on benthic ecology from a passive plume insported via tidal currents) during dredging and ns. Placements of coarse dredged materials during re considered in temporary habitat loss.





Potential impact	Maximum design scenario	
	Maximum design scenario – Spatial extent: monopile foundations with concurrent piling	
	Up to 319 monopiles (300 turbine foundations and 19 foundations for other infrastructure and platform foundations)	
	 Piling of up to 300 monopile foundations; Piling of up to 19 monopile foundations for substations and platforms including: 	
	 Three offshore accommodation platforms; Twelve offshore transformer substations; and Four offshore HVAC booster stations (on the Hornsea Three offshore cable route corridor). 	
	Maximum hammer energies defined as follows:	
	 Absolute maximum hammer energy of up to 5,000 kJ (maximum that installation machinery is capable of); Most likely maximum of 3,500 kJ (highest energy likely to be reached during piling events); and 	Spatial Extent
	Average hammer energy of 2,000 kJ (average hammer energy likely to be reached during piling).	The spatial maxim
	Maximum four hours piling duration per monopile (including 30 minute soft start) within a 24 hour period; Maximum total duration of actual piling is 1,276 hours (four x 319).	effect from subset 3.1: Subsea Noise
	Piling within Hornsea Three array area could occur as single vessel scenario or two concurrent vessels (at opposite ends of the site) although maximum design	hammer.
	spatial scenario is for concurrent piling. Concurrent piling will occur only within the Hornsea Three array area and not within the Hornsea Three offshore cable corridor.	The monopile fou the maximum des
	Assumed that one monopile could be installed in each 24 hours period for single piling or up to two monopiles installed for concurrent piling, plus a 20% contingency allowance.	Two vessels piling largest area of im
Underwater noise as a result of foundation	Maximum number of days on which piling could occur is 319 days (i.e. average of one day per monopile foundation).	Temporal Exten
installation (i.e. piling) and other construction activities (e.g. cable	Foundation installation could occur over 2.5 years in up to two phases with a gap of up to three years between phases. This includes foundation installation for the offshore HVAC booster substations within the Hornsea Three offshore cable corridor which is expected to occur within an eight month piling phase.	The temporal max of effects from su
installation) resulting in potential effects on fish and shellfish receptors	Maximum design scenario – Temporal duration: jacket foundations with single piling	again but this time piling per foundat
	Up to 1,848 pin piles (1,200 for turbine foundations and 648 for other infrastructure and platform foundations).	The pin pile found
	 Piling of up to 300 jacket foundations (four piles per foundation, each pin pile 4 m diameter), with up to 1,200 piles (300 x four) in total; Piling of up to 19 jacket foundations, up to 4 m diameter, for substations and platforms including: 	maximum design Scenario assume
	 Three offshore accommodation platforms, with up to 72 piles (three x 24 piles per foundation) in total; Twelve offshore transformer substations, with up to 288 piles (12 x 24 piles per foundation) in total; and 	number of days p foundations instal install up to eight
	• Four offshore HVDC converter substations with up to 288 piles (four x 72 piles per foundation) in total.	Single vessel pilir
	Maximum hammer energies defined as follows:	of days on which
	 Absolute maximum hammer energy of up to 2,500 kJ (maximum that installation machinery is capable of); Most likely maximum of 1,750 kJ (highest energy likely to be reached during piling events); and Average hammer energy of 1,250 kJ (average hammer energy likely to be reached during piling)Maximum four hours piling duration per pile (including 30 minute soft start); 	(although noting t under this scenar
	Maximum total piling duration 7,392 hours of piling (four x 1,848).	
	Piling could occur as single vessel scenario or two concurrent vessels (at opposite ends of the site) although maximum design temporal scenario is for single piling.	
	Assuming that four pin piles could be installed per day, plus 20% contingency, the total number of days when jacket piling is likely to occur is 554 days.	
	Foundation installation could occur over 2.5 years in up to two phases with a gap of up to three years between phases.	
	Maximum design scenario –UXO	
	Clearance of up to 23 UXO across the Hornsea Three array area and offshore cable corridor.	







Potential impact	Maximum design scenario	
Accidental pollution events during the construction phase resulting in potential effects on fish and shellfish receptors.	 Synthetic compound (e.g. from antifouling biocides), heavy metal and hydrocarbon contamination resulting from offshore infrastructure installation and up to 10,774 vessel round trips during the construction phase: Up to four installation vessels (300 round trips), up to 24 support vessels (1,800 round trips), and up to 12 transport vessels (900 round trips) for wind turbine installation vessels (300 round trips), up to 13 support vessels (1,500 round trips), up to 12 dredging vessels (1,200 round trips) and up to four transport vessels (1,200 round trips) for wind turbine GBF installation: Up to three installation vessels (38 round trips), up to 12 support vessels (228 round trips), and up to four transport vessels (38 round trips), up to 12 support vessels (228 round trips), and up to four transport vessels (38 round trips), up to 12 support vessels (228 round trips), and up to four transport vessels (38 round trips), up to 12 support vessels (228 round trips), and up to four transport vessels (38 round trips), up to 12 support vessels, up to two PLGR vessels, and up to two dredging vessels (1,890 round trips), support vessels or SOVs, up to two service vessels, up to two diver vessels, up to two PLGR vessels, and up to four main laying vessels comprising up to one barge and three associated tugs (120 return trips), up to four main burial vessels comprising up to one barge and three associated tugs (180 return trips) and support vessels comprising up to two crew basts or SOVs, up to two trees vessels) for array cable installation; Water-based drilling muds associated with drilling to install fuel and up to 6, gol 5F6; A typical wind turbine is likely to contain up to 25,000 I of lubricants (hydraulic oil, gear oil and grease), up to 80,000 I of nitrogen, up to 7,000 I of transformer sublaction is likely to contain up to 10,000 I of diesel; up to 0,000 I of transformer oil and up to 1,500 kg of SF6; A typical offshore rensformer substation is likely to conta	



ers represent the maximum design scenario for tion events, including the maximum number of vessel ng construction and the offshore storage of fuel and aximum volumes of potential contaminants carried tion activities.





Potential impact	Maximum design scenario	
Operation phase		1
Long term habitat loss due to presence of turbine foundations and scour/cable protection with potential effects on fish and shellfish ecology.	Long term habitat loss over the lifetime of the project of up to a total of $4,208,028 \text{ m}^2$ ($1,623,300 \text{ m}^2 + 158,700 \text{ m}^2 + 28,628 \text{ m}^2 + 109,200 \text{ m}^2 + 581,000 \text{ m}^2 + 157,500 \text{ m}^2 + 117,600 \text{ m}^2 + 87,500 \text{ m}^2 + 660,000 \text{ m}^2$) comprising the following:	
	Hornsea Three array area – foundations	
	• Up to a total of 1,623,300 m ² across the entire Hornsea Three array from GBFs (including scour protection) for up to 300 turbines, each affecting up to 5,411 m ² of seabed;	
	• Up to a total of 158,700 m ² from box GBFs (including scour protection) for up to 12 offshore transformer substations, each affecting up to 13,225 m ² of	The second second second
	 seabed; Up to a total of 28,628 m² from suction caisson jacket foundations (including scour protection) for up to three offshore accommodation platforms, each affecting up to 9,543 m² of seabed; and 	The maximum design transmission due to offshore HVDC sub
	• Up to 109,200 m ² from pontoon GBFs (including scour protection) for up to four offshore HVDC substations, each affecting up to 27,300 m ² of seabed.	Maximum design se
	Hornsea Three array area – cable protection	all turbines, box GE caisson jacket four
	 Up to a total of 581,000 m² based on installation of cable protection for 10% of the up to 830 km of array cables (i.e. 83 km and 7 m wide cable corridor); Up to a total of 157,500 m² based on the installation of cable protection for 10% of the up to 225 km of interconnector cables (i.e. 22.5 km and 7 m wide cable corridor); 	pontoon GBFs for for
	 Up to a total of 117,600 m² based on the installation of cable protection for 10% of the up to 168 km of export cables within the Hornsea Three array area (i.e. up to six trenches of 28 km length and 7 m wide corridor); 	design scenario als foundations.
	• Up to a total of 87,500 m ² for cable/pipeline crossings, with up to 35 crossings within the Hornsea Three array area, each with long term loss of seabed (i.e. through placement of rock berms) of up to 2,500 m ² ;	The maximum desi the use of cable pro
	• Cable protection may comprise gravel, concrete mattresses, rock placement, bags filled with gravel, grout or other concrete, artificial fronds or seaweed or bags of grout, concrete, or another substance that cures hard over time; and	subtidal array cable
	 Replenishment of 25% of cable length and cable/pipeline crossings during the operation and maintenance phase. 	design scenario as: within designated s
	Hornsea Three offshore cable corridor - cable protection	placement).
	• Up to a total of 684,600 m ² based on the installation of cable protection for 10% of the up to 978 km of export cable. Assumes up to six cables, and up to 7 m width of cable protection per cable;	The replenishment during the operation additional long term
	• Up to a total of 660,000 m ² for cable/pipeline crossings, with up to 44 crossings, assuming up to six cables, with each crossing having a long term loss of seabed (i.e. through placement of rock berms) of up to 2,500 m ² ;	works will be additi construction.
	 Cable protection may comprise gravel, concrete mattresses, rock placement, bags filled with gravel, grout or other concrete, artificial fronds or seaweed or bags of grout, concrete, or another substance that cures hard over time; and Replenishment of 25% of cable length and cable/pipeline crossings during the operation and maintenance phase. 	
	The anticipated design life of Hornsea Three is 35 years. It may be desirable to 'repower' Hornsea Three at or near the end of the design life of Hornsea Three to the end of the 50 year Crown Lease period. If the specifications and designs of the new turbines and/or foundations fell outside of the Maximum design scenario or the impacts of constructing, operation and maintenance, and decommissioning them were to fall outside those considered by this EIA, repowering would require further consent (and EIA) and is therefore outside of the scope of this document.	

Justification			
sign scenario presented is associated with HVDC to the larger foundation sizes associated with the ubstations compared to the HVAC booster stations. scenario is associated with the installation of GBFs for GBFs for offshore transformer substations, suction undations for offshore accommodation platforms and r four offshore HVDC substations as these foundations otal surface area in contact with the seabed and the greatest long term habitat loss. The maximum also assumes scour protection is required for all			
sign scenario for long term habitat loss has considered protection (i.e. rock placement) along 10% of the ples and interconnector power cables. The maximum issumes that up to 10% of the subtidal export cables sites will require cable protection (i.e. rock			
nt of cable protection and cable/pipeline crossings ion and maintenance phase will not result in any rm habitat loss as it is assumed that replenishment itive in areas in which cable protection was laid during			





Potential impact	Maximum design scenario	
Underwater noise as a result of operational turbines and maintenance vessel traffic resulting in potential effects on fish and shellfish receptors.	 Operational turbines Underwater noise over the design lifetime of the project from up to 300 operational turbines. The anticipated design life of Hornsea Three is 35 years. It may be desirable to 'repower' Hornsea Three at or near the end of the design life of Hornsea Three to the end of the 50 year Crown Lease period. If the specifications and designs of the new turbines and/or foundations fell outside of the Maximum design scenario or the impacts of constructing, operation and maintenance, and decommissioning them were to fall outside those considered by this EIA, repowering would require further consent (and EIA) and is therefore outside of the scope of this document. Vessel traffic Underwater noise from vessel activity throughout the Hornsea Three array area and offshore cable corridor, including: Jack up wind turbine visits: up to 132 visits per year over project lifetime; Jack up platform visits: up to eight visits per year over project lifetime; Crew vessel visits: up to 2,433 per year over project lifetime; and Supply vessel accommodation platform visits: up to 312 per year over project lifetime. Total return vessel return trips per year during operation = 2,885. 	The maximum desig turbines over the ma turbine since the effe power output. Noise from vessel m operation and mainte project.
Introduction of turbine foundations and scour/cable protection (hard substrates and structural complexity) leading to effects on fish and shellfish receptors by creating reef habitat.	 Total introduced hard substrate over the lifetime of the project of up to 5,470,308 m² comprising the following: <i>Hornsea Three array area - foundations</i> Turbines: Up to a total of 1,158,303 m² from GBFs for 300 turbines, assuming a conical/frustum shape, with a base diameter of 43 m and a sea surface diameter of 15 m and a water depth of 40 m, giving a per foundation surface area of approximately 3,861 m²; and Up to a total of 1,187,400 m² of scour protection for 300 GBFs for up to 12 offshore transformer substations. Up to a total of 144,000 m² from Box GBFs for up to 12 offshore transformer substations, each with a length and width of 75 m in a water depth of 40 m, giving a per foundation surface area of approximately 12,000 m²; and Up to a total of 144,000 m² fors Box Cour protection for 12 offshore transformer substations, with a per foundation scour protection of 7,600 m². Offshore HVDC substations: Up to a total of 91,200 m² of scour protection for 12 offshore HVDC substations, with a per foundation surface area of approximately 43,600 m²; and Up to a total of 12,470 m² form Box CBFs for type 1) for up to four offshore HVDC substations, with three pontoons per foundation and each pontoon having a length of up to 170 m and width of up to 35 m in a water depth of 40 m, giving a per foundation surface area of approximately 43,600 m²; and Up to a total of 12,079 m² from CBFs for three offshore accommodation platforms, assuming a conical/frustum shape, with a base diameter of 45 m and a sea surface diameter of 15 m and a water depth of 40 m, giving a per foundation surface area of approximately 4,084 m². Hornsea Three array area - cable protection Up to a total of 10,087,33 m² from the installation of cable protection for 10% of the up to 830 km of array cables, up to 25k km of interconnector cables and up to 18 km of export cables within the array (e.e	Maximum surface ar accommodation plat protection for cables assumes that 10% o secondary protection For GBFs, this area and base from the se

Justification

sign scenario is based on the maximum number of maximum lifetime of the project rather than size of effects are expected to be localised regardless of the

I movements based on the maximum number of intenance visits by vessels during the lifetime of the

e area created by turbines, substation and offshore platform foundations, scour protection and surface oles where secondary cable protection is required. This % of inter-array and subtidal export cables require ction.

ea includes the surfaces of the foundation shaft, cone e seabed to MHWS (i.e. including intertidal habitat).





Potential impact	Maximum design scenario			
	The anticipated design life of Hornsea Three is 35 years. It may be desirable to 'repower' Hornsea Three at or near the end of the design life of Hornsea Three to the end of the 50 year Crown Lease period. If the specifications and designs of the new turbines and/or foundations fell outside of the Maximum design scenario or the impacts of constructing, operation and maintenance, and decommissioning them were to fall outside those considered by this EIA, repowering would require further consent (and EIA) and is therefore outside of the scope of this document.			
 Maximum EMF resulting from: Up to 830 km of array cable (maximum voltage of 170 kV); Up to 830 km of array cable (maximum voltage of 170 kV); Up to 225 km of interconnector cables (maximum voltage of 600 kV; HVDC or HVAC transmission); and Up to 1,146 km of HVDC or HVAC export cable (maximum voltage of 600 kV or 400 kV for HVDC and HVAC transmission, respectively). The maximum design scenario is that array cables, interconnector cables and export cables will typically be buried to between 1 to 2 m. A Cable Burial Risk Assessment (CBRA), to be undertaken post consent, will inform cable burial depth which will depend on ground conditions. Where burial to the target depth is not possible, cables may be buried using cable protection. Temporary habitat loss/disturbance over the lifetime of the project of up to 9,770,400 m² comprising: 				
is not possible, cables may be buried using cable protection.		These parameters r requirement for jack and cable reburial o		



Justification
on represents the maximum design scenario for engths, though for induced electrical fields it is unclear HVDC transmission represents the maximum design
s represent the maximum design scenario for the ck-up barge operations for all turbines and substations or repair for the lifetime of the project.





Potential impact	Maximum design scenario				
Accidental release of pollutants (e.g. from accidental spillage/leakage) may affect fish and shellfish.	 Synthetic compound (e.g. from antifouling biocides), heavy metal and hydrocarbon contamination resulting from up to 300 turbines, up to 12 offshore transformer substations, up to four offshore HVDC substations (or up to four offshore HVAC booster substations on the offshore cable corridor) and up to three offshore accommodation platforms. Accidental pollution may also result from offshore refuelling for crew vessels and helicopters: i.e. up to 2,885 round trips to port by operational and maintenance vessels (including supply/crew vessels and jack-up vessels) and up to 4,671 round trips by helicopter per year over the 35 year design life; A typical turbine is likely to contain approximately up to 25,000 I of lubricants (hydraulic oil, gear oil and grease), 80,000 I of liquid nitrogen and 7,000 kg of transformer silicon/ester oil, 2,000 I of diesel, 13,000 I of coolant and up to 6 kg of SF6; A typical offshore transformer substation is likely to contain up to 50,000 I of diesel; A typical offshore transformer substation is likely to contain up to 200,000 I of diesel; A typical offshore accommodation platform is likely to contain up to 10,000 I of coolant, up to 10,000 I of hydraulic oil and up to 3,500 kg of lubricates; Offshore fuel storage tanks: One tank on each of the up to three offshore accommodation platforms for crew transfer vessel fuel and each with a capacity of 210,000 I. Potential leachate from zinc or aluminium anodes used to provide cathodic protection to the turbines. The anticipated design life of Hornsea Three is 35 years. It may be desirable to 'repower' Hornsea Three at or near the end of the design life of Hornsea Three is 35 years. It may be desirable to 'repower' Hornsea Three at or near the end of the design life of Hornsea Three to the end of the 50 year Crown Lease period. If the specifications and designs of the new turbines and/or foundations fell outside of the Maximum design scenario or the impacts of co	These parameters i to maximum numbe required, and there carried during opera			
 The anticipated design life of Hornsea Three is 35 years. It may be desirable to 'repower' Hornsea Three at or near the end of the design life of Hornsea Three to the end of the 50 year Crown Lease period. If the specifications and designs of the new turbines and/or foundations fell outside of the Maximun design scenario or the impacts of constructing, operation and maintenance, and decommissioning them were to fall outside to be considered by this EIA repowering would require further consent (and EIA) and is therefore outside of the scope of this document; Up to 300 turbines with GBFs, 12 offshore transformer substations, three offshore accommodation platforms and up to four offshore HVDC substations, array area and potentially increased fishing pressure outside the Hornsea Three array area and potentially increased fishing ressure outside the Hornsea Three array area. Operational safety zones of 500 m around offshore platforms (up to six offshore transformer substations, two offshore HVDC converter stations, two accommodation platforms). 500 m safety zone during major maintenance activities; No safety zones around turbines. However, assumed 50 m safe operating distance from turbines. 500 m safety zone during major maintenance activities; No safety zones around vessels undertaking major maintenance operations along the array cables, interconnector cables and export cables constitions; and 1 km advisory safety zone around vessels undertaking major maintenance operations along the array cables, interconnector cables and export cables constitues; 		Assessment assum Three but due to log			



Justification
s represent the maximum design scenario with regards ber of turbines, vessel round trips, and machinery refore the maximum volumes of potential contaminants eration and maintenance activities.
mes that fisheries will not be excluded from Hornsea logistical constraints, fishing pressure may be reduced.





Potential impact	Maximum design scenario	
Decommissioning phase		
	Total subtidal temporary habitat loss of up to 57,639,112 m ² (1,301,520 m ² + 19,920,000 m ² + 5,400,000 m ² + 4,032,000 m ² + 142,300 m ² + 244,600 m ² + 23,853,180 m ² + 2,405,912 m ² + 339,600 m ²) comprising the following:	
	Hornsea Three array area - foundations	
	Temporary habitat loss as per construction phase, but excluding seabed preparation works, i.e.:	
	 Up to a total of 1,301,520 m² temporary loss due to jack-up barge deployments for up to 319 foundations (up to 300 turbines, up to 12 offshore transformer substations, up to four offshore High Voltage Direct Current (HVDC) substations and up to three offshore accommodation platforms) assuming six spud cans per barge, 170 m² seabed area affected per spud can and four jack up operations per turbine (319 foundations x six spud cans x 170 m² per spud can x four jack ups). 	
	Hornsea Three array area - cables	
	• Up to a total of 19,920,000 m ² from removal of up to 830 km of array cables as follows:	
	 Up to a total of 14,490,000 m² due to 498 km of the array cable requiring sandwave clearance (up to 30 m wide corridor) prior to cable removal; and Up to a total of 4,980,000 m² due to removal of up to 332 km of array cables by trenching, jetting, mass flow excavator, ploughing or vertical injection and similar tools currently under development (up to 15 m wide corridor). 	
	• Up to a total of 5,400,000 m ² from removal of up to 225 km of interconnector cables as follows:	
	 Up to a total of 4,050,000 m² due to 135 km of the interconnector cable requiring sandwave clearance (up to 30 m wide corridor) prior to removal; and Up to a total of 1,350,000 m² due to removal of up to 90 km of interconnector cables by trenching, jetting, mass flow excavator, ploughing or vertical injection and similar tools currently under development (up to 15 m wide corridor). 	Maximum desi preparation wo buried subtida
Femporary habitat loss/disturbance due to decommissioning of turbine foundations	• Up to a total of 4,032,000 m ² from removal of up to 168 km of export cables (up to six trenches of 28 km length) within the array as follows:	approximately
nd array, substation interconnector and xport cables.	• Up to a total of 3,024,000 m ² due to 100.8 km of the export cables within the array requiring sandwave clearance (up to 30 m wide corridor) prior to	will be reviewe impact of the re
Aport Cables.	 removal; and Up to a total of 1,008,000 m² due removal of up to 67.2 km of interconnector cables by trenching, jetting, mass flow excavator, ploughing or vertical injection and similar tools currently under development augmented by cable protection installation (up to 15 m wide corridor). 	volume 1, char design scenari likely to be ove
	 Up to a total of 142,300 m² from placement of coarse dredged material to a uniform thickness of 0.5 m as a result of sandwave clearance within the Hornsea Three array area, assuming a volume of up to 71,150 m³, placed on the seabed within the Hornsea Three array area; and Up to a total of 244,600 m² from cable barge anchor placement associated with array, interconnector and export cable laying within the Hornsea Three array area assuming: one anchor (footprint 100 m²) repositioned every 500 m ((830,000 m + 225,000 m + 168,000 m) x one x 100 m² / 500 m = 244,600 m²). 	
	Hornsea Three offshore cable corridor	
	• Up to a total of 23,853,180 m ² from removal of up to 978 km of export cable (up to six trenches of 163 km length) as follows:	
	 Up to a total of 18,396,180 m² due to 613.2 km of the export cable requiring sandwave clearance (up to 30 m wide corridor); Up to a total of 5,457,000 m² due to removal of up to 363.8 km of export cables by trenching, jetting, mass flow excavator, ploughing or vertical injection and similar tools currently under development (up to 15 m wide corridor). 	
	 Up to a total of 2,405,912 m² from placement of coarse, dredged material to a uniform thickness of 0.5 m as a result of sandwave clearance on the offshore cable corridor, assuming a volume of up to 1,202,956 m³, placed on the seabed within the Hornsea Three offshore cable corridor; Up to a total of 339,600 m² from cable barge anchor placement associated with cable laying for all subtidal export cables broken down as follows: 	
	 First 20 km of offshore cable corridor: Up to seven anchors (footprint of 100 m² each) repositioned every 500 m for up to six export cables (20,000 m x seven x 100 m² x six / 500 m = 168,000 m²); and Export cables beyond 20 km: one anchor (footprint of 100 m²) repositioned every 500 m for up to six export cables ((143,000 m - 20,000) x 1 x 100 m² x six / 500 m = 171,600 m²). 	

Justification sign scenario as per construction phase, excluding seabed works, and assumes the removal of all foundations and all al cables. Piled foundations would be removed to by 2 m below the seabed. The necessity to remove cables ved at the time, after consideration of the environmental e removal operation and safety of the cables left in situ (see hapter 3: Project Description). Therefore, the maximum ario has assumed the removal of all cables, although this is over precautionary.





Potential impact	Maximum design scenario			
Temporary increases in suspended sediment concentrations and associated sediment deposition from removal of array and substation interconnector cables, export cables and turbine foundations.	Increases of SSC and sediment deposition associated with the removal of up to 319 foundations (i.e. up to 300 turbines, up to 12 offshore transformer substations, up to four offshore HVDC substations (or up to four offshore HVAC booster substations on the offshore cable corridor) and up to three accommodation platforms) and up to 2,201 km of array (including substation interconnector cables) and export cables.			
Decommissioning activities producing subsea noise resulting in potential effect on fish and shellfish receptors.	ubsea noise resulting in potential effect on grinding or drilling techniques, and 2,201 km of array and export cables.			
Effects on fish and shellfish receptors due to removal of foundations and cable protection leading to loss of hard substrates and structural complexity.	 Total removal of up to 1,488,782 m² of hard substrate comprising the following: <i>Hornsea Three array area - Foundations</i> Up to a total of 1,158,303 m² from GBFs for 300 turbines, assuming a conical/frustum shape, with a base diameter of 43 m and a sea surface diameter of 15 m and a water depth of 40 m, giving a per foundation surface area of approximately 3,861 m²; Up to a total of 144,000 m² from Box GBFs for up to 12 offshore transformer substations, each with a length and width of 75 m in a water depth of 40 m, giving a per foundation surface area of approximately 12,000 m²; Up to a total of 174,400 m² from Pontoon GBFs (Type 1) for up to four offshore HVDC substations, with three pontoons per foundation and each pontoon having a length of up to 170 m and width of up to 35 m in a water depth of 40 m, giving a per foundation surface area of approximately 43,600 m²; and Up to a total of 12,079 m² from GBFs for three offshore accommodation platforms, assuming a conical/frustum shape, with a base diameter of 45 m and a sea surface diameter of 15 m and a water depth of 40 m, giving a per foundation surface area of approximately 43,600 m²; and 	Maximum design sc operational phase b protection will be left		



Justification

scenario as per construction phase and assumes the ndations and all subtidal cables.

s will be as per construction phase and assumes the ndations and all subtidal cables.

will be removed using similar methods as those construction, e.g. trenching, jetting, mass flow lations to be removed by methods including abrasive dations removed to approximately 2 m below the

scenario for introduced hard substrate as per e but assuming that scour protection and cable left in situ.





Potential impact	Maximum design scenario		
	Permanent habitat loss/alteration of up to 3,616,852 m ² comprising the following:		
	Hornsea Three array area - foundations		
	 Up to a total of 1,187,400 m² of scour protection for 300 GBFs for turbines, with a per foundation scour protection of 3,958 m²; Up to a total of 91,200 m² of scour protection for 12 offshore transformer substations, with a per foundation scour protection of 7,600 m²; Up to a total of 37,800 m² of scour protection for four offshore HVDC substations, with a per foundation scour protection of 9,450 m²; and Up to a total of 19,791 m² of scour protection for three offshore accommodation platforms, with a per foundation scour protection of 6,597 m². 		
	Hornsea Three array area - cables		
Permanent habitat loss/alteration due to presence of scour/cable protection left <i>in situ</i> post decommissioning with potential effects on fish and shellfish ecology.	 Up to a total of 581,000 m² based on the presence of cable protection for 10% of the up to 830 km of array cables (i.e. 83 km and 7 m wide cable corridor); Up to a total of 157,500 m² based on the presence of cable protection for 10% of the up to 225 km of interconnector cables (i.e. 22.5 km and 7 m wide cable corridor). This includes all cable links between HVAC or HVDC substations and offshore accommodation platforms; Up to a total of 117,600 m² based on the presence of cable protection for 10% of the up to 168 km of export cables within the array (i.e. up to six trenches of 28 km length and 7 m wide corridor); Up to a total of 87,500 m² for cable/pipeline crossings, with up to 35 crossings within the Hornsea Three array area, each with long term loss of seabed (i.e. through placement of rock berms) of up to 2,500 m²; and Cable protection may comprise gravel, concrete mattresses, rock placement, bags filled with gravel, grout or other concrete, artificial fronds or seaweed or bags of grout, concrete, or another substance that cures hard over time. 	Maximum design so phase but assuming cable protection will	
	Hornsea Three offshore cable corridor		
	 Up to a total of 684,600 m² based on the presence of cable protection for 10% of the up to 978 km of export cable. Assumes up to six cables, and up to 7 m width of cable protection per cable; Up to a total of 660,000 m² for cable/pipeline crossings, with up to 44 crossings along the offshore cable corridor, assuming up to six cables, with each crossing with long term loss of seabed (i.e. through placement of rock berms) of up to 2,500 m²; and Cable protection may comprise gravel, concrete mattresses, rock placement, bags filled with gravel, grout or other concrete, artificial fronds or seaweed or 		
	bags of grout, concrete, or another substance that cures hard over time.		
Accidental release of pollutants (e.g. from accidental spillage/leakage) may affect fish and shellfish ecology.			



Justification
scenario for long term habitat loss as per operational ing that foundations will be removed but scour and vill be left in situ.
scenario as per construction phase.





Table 3.12: Impacts scoped out of the assessment for fish and shellfish ecology.

Potential impact	Justification
Construction phase	
Seabed disturbances within the Hornsea Three array area and offshore cable corridor leading to the release of sediment contaminants and resulting in potential effects on fish and shellfish ecology.	Benthic sampling undertaken across the former Hornsea Zone indicated that contamination in offshore sediments is low and at levels which are unlikely to result in adverse effect unlikely that there would be any pathways for an impact on fish and shellfish receptors within the Hornsea Three array area, as agreed with stakeholders through the Marine Pre Ecology EWG (see Table 3.6).
	Following site specific sediment chemistry sampling along the offshore cable corridor, which also showed contaminants as being too low and to result in adverse effects on mar for the Hornsea Three offshore cable corridor. This was also agreed with stakeholders through the Marine Processes, Benthic Ecology and Fish and Shellfish Ecology EWG (see
Decommissioning phase	
Seabed disturbances within the Hornsea Three array area and offshore cable corridor leading to the release of sediment contaminants and resulting in potential effects on fish and shellfish ecology.	Benthic sampling undertaken across the former Hornsea Zone indicated that contamination in offshore sediments is low and at levels which are unlikely to result in adverse effect unlikely that there would be any pathways for an impact on fish and shellfish receptors within the Hornsea Three array area, as agreed with the through the Marine Processes, I EWG (see Table 3.6).
	Following site specific sediment chemistry sampling along the offshore cable corridor, which also showed contaminants as being too low and to result in adverse effects on mar for the Hornsea Three offshore cable corridor. This was also agreed with stakeholders through the Marine Processes, Benthic Ecology and Fish and Shellfish Ecology EWG (see



effects on marine receptors. Therefore it is considered Processes, Benthic Ecology and Fish and Shellfish

marine receptors, this impact has also been scoped out (see Table 3.6).

effects on marine receptors. Therefore it is considered es, Benthic Ecology and Fish and Shellfish Ecology

narine receptors, this impact has also been scoped out (see Table 3.6).





Impact assessment methodology 3.9

3.9.1 Overview

- 3.9.1.1 The fish and shellfish ecology EIA has followed this methodology set out in volume 1, chapter 5: Environmental Impact Assessment Methodology. Specific to the fish and shellfish ecology EIA, the following guidance documents have also been considered:
 - Guidelines for Ecological Impact Assessment in the UK and Ireland. Terrestrial, Freshwater and Coastal (CIEEM, 2016);
 - Offshore Wind Farms. Guidance Note for EIA in Respect of FEPA (Food and Environment Protection • Act 1985) and CPA (Coast Protection Act 1949) Requirements (Cefas et al., 2004);
 - Guidelines for Data Acquisition to Support Marine Environmental Assessments of Offshore • Renewable Energy Projects (Judd, 2012); and
 - Guidance on Environmental Considerations for Offshore Wind Farm Development (OSPAR, 2008). •
- 3.9.1.2 In addition, the fish and shellfish ecology EIA has considered the legislative framework as defined by the Wildlife and Countryside Act 1981 (as amended) and the Marine and Coastal Access Act, 2009, with consideration of the Conservation of Habitats and Species Regulations 2017 (consolidates and updates the Conservation of Habitats and Species Regulations 2010) and the Conservation of Offshore Marine Habitats and Species Regulations 2017 (consolidates and updates the Offshore Marine Conservation (Natural Habitats, &c.) Regulations 2007), although these relate to the Habitats Regulations Assessment (HRA) and not specifically to EIA.
- 3.9.1.3 The EIA has also taken into consideration the requirements of the United Nations Environment Programme (UNEP) Convention on Biological Diversity (CBD), in particular those listed under Article 8 of the Convention. Article 8 of the CBD relates to *in situ* conservation and includes reference to the need to protect areas for nature conservation. Therefore, where necessary, mitigation measures have been designed in to Hornsea Three to ensure the in situ conservation of fish and shellfish ecology.

3.9.2 Impact assessment criteria

3.9.2.1 The criteria for determining the significance of effects is a two-stage process that involves defining the sensitivity of the receptors and the magnitude of the impacts. This section describes the criteria applied in this chapter to assign values to the sensitivity of receptors and the magnitude of potential impacts. The terms used to define sensitivity and magnitude are based on those used in the Design Manual for Roads and Bridges (DMRB) methodology, which is described in further detail in volume 1, chapter 5: Environmental Impact Assessment Methodology.

The sensitivity of fish and shellfish VERs has been defined by an assessment of the combined vulnerability 3.9.2.2 of the receptor to a given impact and the likely rate of recoverability to pre-impact conditions. Vulnerability is defined as the susceptibility of a species to disturbance, damage or death, from a specific external factor. Recoverability is the ability of the same species to return to a state close to that which existed before the activity or event which caused change. It is dependent on its ability to recover or recruit subject to the extent of disturbance/damage incurred. Information on these aspects of sensitivity of the fish and shellfish VERs to given impacts has been informed by the best available evidence following environmental impact or experimental manipulation in the field and evidence from analogous activities such as those associated with aggregate extraction and oil and gas industries. These assessments have been combined with the assessed status (i.e. the level of designation/importance) of the affected receptor as defined in Figure 3.3 and as presented in Table 3.10 for the fish and shellfish VERs being considered in this assessment. The overall sensitivity of a receptor to an impact then identified from a five point scale as presented in Table 3.13.

Table 3.13: Definition of terms relating to the sensitivity of the receptor.

Sensitivity	Definition used in this chapter			
Very High	Nationally and internationally important receptors with high vulnerability and no ability for recovery.			
High	Regionally important receptors with high vulnerability and no ability for recovery. Nationally and internationally important receptors with high vulnerability and low recoverability.			
Medium	Locally important receptors with high vulnerability and no ability for recovery. Regionally important receptors with medium to high vulnerability and low recoverability. Nationally and internationally important receptors with medium vulnerability and medium recoverability.			
Low	Locally important receptors with medium to high vulnerability and low recoverability. Regionally important receptors with low vulnerability and medium to high recoverability. Nationally and internationally important receptors with low vulnerability and high recoverability.			
Negligible	Receptor is not vulnerable to impacts regardless of value/importance. Locally important receptors with low vulnerability and medium to high recoverability.			

3.9.2.3 The criteria for defining magnitude in this chapter are outlined in Table 3.14 below.







Table 3.14: Definition of terms relating to the magnitude of an impact.

Magnitude of impact	Definition used in this chapter			
Major	Loss of resource and/or quality and integrity of resource; severe damage to key characteristics, features or elements (adverse).			
	Large scale or major improvement or resource quality; extensive restoration or enhancement; major improvement of attribute quality (positive).			
Moderate	Loss of resource, but not adversely affecting integrity of resource; partial loss of/damage to key characteristics, features or elements (adverse).			
	Benefit to, or addition of, key characteristics, features or elements; improvement of attribute quality (positive).			
Minor	Some measurable change in attributes, quality or vulnerability, minor loss of, or alteration to, one (maybe more) key characteristics, features or elements (adverse).			
	Minor benefit to, or addition of, one (maybe more) key characteristics, features or elements; some beneficial impact on attribute or a reduced risk of adverse impact occurring (positive).			
Negligible	Very minor loss or detrimental alteration to one or more characteristics, features or elements (adverse).			
	Very minor benefit to, or positive addition of one or more characteristics, features or elements (positive).			
No change	No change from baseline conditions.			

- 3.9.2.4 The significance of the effect upon fish and shellfish ecology is determined by correlating the magnitude of the impact and the sensitivity of the receptor. In order to ensure a transparent and consistent approach with other topic chapters of the Environmental Statement, a matrix approach has been adopted as presented in Table 3.15. It should be noted that this matrix approach has been adopted as a guide and where a range of significance of effect is given in Table 3.15, the final assessment for each effect is based upon the best available scientific evidence, or expert judgement, where appropriate.
- 3.9.2.5 For the purposes of this assessment, any effects with a significance level of minor or less have been concluded to be not significant in terms of the EIA Regulations.

Table 3.15: Matrix used for the assessment of the significance of the effect.

	Magnitude of impact						
		No change	Negligible	Minor	Moderate	Major	
eptor	Negligible	Negligible	Negligible	Negligible or minor	Negligible or minor	Minor	
of receptor	Low	Negligible	Negligible or minor	Negligible or minor	Minor	Minor or moderate	
	Medium	Negligible	Negligible or minor	Minor	Moderate	Moderate or major	
Sensitivity	High	Negligible	Minor	Minor or moderate	Moderate or major	Major or substantial	
	Very high	Negligible	Minor	Moderate or major	Major or substantial	Substantial	

Designated sites 3.9.3

- 3.9.3.1 Where Natura 2000 sites (i.e. internationally designated sites) are considered, this chapter summarises the assessments made on the interest features of internationally designated sites as described within section 3.7.5 of this chapter (with the assessment on the site itself deferred to the Report to Inform Appropriate Assessment (document reference number A5.2)).
- 3.9.3.2 With respect to nationally and locally designated sites, where these sites fall within the boundaries of an internationally designated site (e.g. SSSIs which have not been assessed within the Report to Inform the Appropriate Assessment (document reference number A5.2)), only the international site has been taken forward for assessment. This is because potential effects on the integrity and conservation status of the nationally designated site are assumed to be inherent within the assessment of the internationally designated site (i.e. a separate assessment for the national site is not undertaken). However, where a nationally designated site falls outside the boundaries of an international site, but within the southern North Sea fish and shellfish study area, an assessment of the impacts on the overall site is made in this chapter using the EIA methodology. As detailed in volume 5, annex 3.1: Fish and Shellfish Technical Report, there are no nationally (e.g. SSSIs or MCZs) designated sites with listed fish or shellfish features which lie outside internationally designated sites within the southern North Sea fish and shellfish study area and therefore no assessment has been undertaken.
- 3.9.3.3 The Report to Inform the Appropriate Assessment (document reference number A5.2) has been prepared in accordance with Advice Note Ten: Habitats Regulations Assessment Relevant to Nationally Significant Infrastructure Projects (PINS, 2016) and has been submitted as part of the Application for Development Consent.





Measures adopted as part of Hornsea Three 3.10

As part of the project design process, a number of designed-in measures have been proposed to reduce 3.10.1.1 the potential for impacts on fish and shellfish ecology (see Table 3.16). As there is a commitment to implementing these measures, they are considered inherently part of the design of Hornsea Three and have therefore been considered in the assessment presented in section 3.11 below (i.e. the determination of magnitude and therefore significance assumes implementation of these measures). These measures are considered standard industry practice for this type of development.

Table 3.16: Designed-in measures adopted as part of Hornsea Three.

Measures adopted as part of Hornsea Three	Justification
A PEMMP will be developed and implemented to cover the construction, and operation and maintenance phases of Hornsea Three. The PEMMP will include planning for accidental spills, contain a biosecurity plan to limit the spread of invasive and non-native species (INNS), address all potential contaminant releases and include key emergency contact details (e.g. Environment Agency, Natural England and MCA). A Decommissioning Programme will be developed to cover the decommissioning phase.	Measures will be adopted to ensure that the potential for release of pollutants from construction, operation and maintenance, and decommissioning plant is minimised. In this manner, accidental release of potential contaminants from rigs and supply/service vessels will be strictly controlled, thus providing protection for marine life across all phases of the offshore wind farm development.
Array, inter-accommodation, export and inter-connector cables will typically be buried to between 1 to 2 m. A cable burial risk assessment (CBRA) will inform cable burial depth which will depend on ground conditions, with this CBRA to be undertaken post consent.	While burial of cables will not reduce the strength of EMF, it does increase the distance between cables and fish and shellfish receptors, thereby potentially reducing the effect on those receptors.
During piling operations, soft starts will be used, with lower hammer energies (i.e. approximately 15% of the maximum hammer energy; see paragraph 3.11.1.45) used at the beginning of the piling sequence before increasing energies to the higher levels.	This measure will reduce the risk of injury to fish species in the immediate vicinity of piling operations.

3.11 Assessment of significance

3.11.1 Construction phase

The impacts of the offshore construction of Hornsea Three have been assessed on fish and shellfish 3.11.1.1 ecology. The potential impacts arising from the construction of Hornsea Three are listed in Table 3.11, along with the maximum design scenario against which each construction phase impact has been assessed. A description of the potential effect on fish and shellfish receptors caused by each identified impact is given below.

Temporary habitat loss/disturbance from construction operations including foundation installation (e.g. jack-up operations and seabed preparation works) and cable laying operations (including anchor placement) may affect fish ecology.

Magnitude of impact

- 3.11.1.2 Temporary habitat loss/disturbance will occur during construction operations and is likely to include sediment compaction and disturbance during foundation installation (i.e. jack up operations and anchor placements), sediment disturbance during seabed preparation prior to gravity base installation and cable burial operations (including sandwave clearance for cable installation in the Hornsea Three array area and offshore cable corridor). All fish and shellfish receptors have the potential to be affected by this impact through loss of spawning, nursery or feeding habitats, though demersal fish and shellfish species and demersal spawning species have the greatest potential to be affected. For the purposes of the current assessment, coarse, granular material disturbed during seabed preparation and sandwave clearance activities and disposed of within Hornsea Three during construction will result in sediment deposition in mounds of depths of between tens of centimetres to several metres. Due to the depth of sediment deposition, this may lead to mortality of some less mobile fish and shellfish species (e.g. crustaceans or sandeel) and loss of habitat beneath these areas. Any mounds of granular material will, however, erode over time and displaced material will re-join the natural sedimentary environment, gradually reducing the size of the mounds (see section 1.9 in volume 2, chapter 1: Marine Processes). As the sediment type deposited to the seabed will be similar to those in surrounding areas, fish and shellfish VERs would be expected to recolonise these areas (discussed further below) and this habitat loss has therefore been considered temporary.
- 3.11.1.3 The total maximum area of subtidal habitat loss due to construction activities described in Table 3.11 is predicted to be approximately 68,645,736 m² (68.65 km²). This equates to 5.8% of the area within the Hornsea Three project boundary. Activities resulting in the temporary habitat loss will occur intermittently throughout the construction period and will be highly localised to the vicinity of the construction activities (i.e. limited to the immediate footprints).
- 3.11.1.4 The total maximum area of subtidal habitat loss/disturbance of 5.8% of the seabed habitat within the Hornsea Three project boundary is not expected to diminish regional ecosystem functions (i.e. fish habitat or biodiversity functions). The seabed habitats affected are exclusively broadscale habitats including sandy, gravelly and mixed sediments, which are widespread within the southern North Sea fish and shellfish study area (see volume 2, chapter 2: Benthic Ecology). No direct impacts will occur on subtidal chalk reef habitats associated with inshore areas off the north Norfolk coast (see volume 2, chapter 2: Benthic Ecology)
- The impact is predicted to be of local spatial extent (i.e. within Hornsea Three), short term duration, 3.11.1.5 intermittent and reversible. It is predicted that the impact will affect fish and shellfish receptors directly. The magnitude is therefore, considered to be minor.







Sensitivity of the receptor

- In general, mobile fish species are able to avoid temporary disturbance (EMU, 2004). The most vulnerable 3.11.1.6 species are likely to be shellfish which are much less mobile than fish. Overwintering female berried brown crab bury themselves in sediment, often seeking out gravel banks, during which time these animals are relatively immobile and therefore particularly sensitive to habitat loss/disturbance. Egg bearing lobster are likely to be more mobile than egg bearing brown crab, though one mark recapture study in Norway showed that 84% of berried female lobster remained within 500 m of their release site (Agnalt et al., 2007). Evidence from other stocks around the world are less clear, with limited movement recorded for some stocks and long distance migrations documented for other stocks (e.g. Campbell and Stasko, 1985; Comeau and Savoie, 2002). The Hornsea Three offshore cable corridor is likely to coincide with overwintering and spawning grounds for brown crab and potentially lobster (see volume 5, annex, 3.1: Fish and Shellfish Ecology Technical Report), though the proportion of this habitat affected through cable installation is small in the context of the available habitat in the southern North Sea fish and shellfish study area (see paragraph 3.11.1.4). Indirect effects on fish and shellfish species include loss of feeding habitat and prey items. However, since this impact is predicted to affect only a small proportion of benthic habitats in the southern North Sea fish and shellfish study area, with similar habitats (and prey species) occurring throughout the area (see volume 2, chapter 2: Benthic Ecology), these effects are likely to be limited.
- 3.11.1.7 As discussed above, the Hornsea Three offshore cable route corridor was found to coincide with a part of the southern North Sea which is known to be important habitat for a number of shellfish species, including brown crab and lobster, which potentially have spawning and overwintering grounds in this part of the southern North Sea, including parts of the offshore cable corridor. Shellfish are targeted by commercial fisheries across a wide area off the Norfolk coast, covering approximately 2,650 km² (see http://www.eastern-ifca.gov.uk/wp-content/uploads/2016/03/crustacea.pdf). Habitat loss in this area will represent temporary disturbance to habitats (i.e. during cable laying), with recovery of sediments, and following this, recovery of associated communities (see volume 2, chapter 2: Benthic Ecology) including shellfish populations into these areas. Assuming a length of approximately 50 km of offshore cable within the area mapped by the EIFCA where brown crab and lobster are targeted, with six cables each installed within a corridor of 15 to 30 m width within the Hornsea Three offshore cable route corridor, the temporary habitat loss would represent between 0.17% and 0.34% of this habitat (i.e. approximately 4.5 km² to 9 km² of temporary habitat loss). These relatively small corridors within which temporary habitat loss/disturbance will occur, will be affected intermittently during the construction phase are not likely to create a barrier to migrating crustacean species.

- 3.11.1.8 have been mapped (see volume 5, annex 3.1: Fish and Shellfish Technical Report) and temporary loss/disturbance of seabed habitats as a result of construction activities within Hornsea Three are predicted to affect a small proportion of these. The most important habitats for this species within Hornsea Three are the deep water, muddy sand habitats in Markham's Hole (in the southeast of the Hornsea Three array area) and Outer Silver Pit (along the northern boundary). However, these habitats only cover a relatively small part of the Hornsea Three array area and extend over a wider area to the north and northwest of Hornsea Three, with only a relatively small proportion of these habitats affected within the Hornsea Three array area.
- 3.11.1.9 The recoverability and rate of recovery of an area after large-scale sea bed disturbance (e.g. dredging or trawling activities) is linked to the substrate type (Newell et al., 1998; Desprez 2000). Mud or sand habitats, similar to those found in the Hornsea Three fish and shellfish study area, have been shown to return to baseline species abundance after approximately one to two years (Newell et al., 1998; Desprez, 2000; volume 2, chapter 2: Benthic Ecology). Harder gravely and rocky substrate takes proportionally longer to re-establish: up to ten years for boulder coastlines (Newell et al., 1998).
- 3.11.1.10 Larger crustacea (e.g. Nephrops, brown crab, European lobster) are classed as equilibrium species (Newell et al., 1998), only capable of recolonising an area once the original substrate type has returned. The sensitivity of these receptors is therefore higher than for smaller benthic organisms which move in and colonise new substrate immediately after the effect. Therefore, although recovery of benthic assemblages may occur over relatively fast timescales (e.g. within one to two years; see volume 2, chapter 2: Benthic Ecology), recovery of the equilibrium species may take up to ten years in some areas of coarse sediments (Phua et al., 2002). Larval settlement will also increase the rate of recovery in an area (Phua et al., 2002), with shellfish spawning and nursery habitats in the vicinity of Hornsea Three (see volume 5, annex 3.1: Fish and Shellfish Technical Report) potentially increasing the rate of recovery into disturbed areas.
- 3.11.1.11 The fish species in the southern North Sea fish and shellfish study area which are likely to be most sensitive to temporary habitat loss are those species which spawn on or near the seabed sediment (e.g. herring, sandeel, short spined sea scorpion, dragonet and elasmobranchs including the spotted ray). Elasmobranchs occur within the southern North Sea fish and shellfish study area, though at low abundances. Spawning and nursery habitats for these species are also likely to occur within the inshore sections of the Hornsea Three offshore cable corridor (Walker et al., 1997; Ellis et al., 2012; McCully et al., 2013).



Spawning and nursery habitats for Nephrops within the southern North Sea fish and shellfish study area





- 3.11.1.12 Sandeel are known to have low intensity spawning habitats within the Hornsea Three fish and shellfish study area with high intensity (i.e. more important) spawning habitat for this species located to the north of the Hornsea Three array area, outside the area affected by temporary habitat loss (see Table 3.9 and Figure 3.20 and 3.21 of volume 5, annex 3.1: Fish and Shellfish Technical Report). Temporary habitat loss is predicted to affect only a small proportion of sandeel habitats within the Hornsea Three boundary (i.e. <6% of the Hornsea Three array area and offshore cable corridor). This area is smaller still in the context of the known sandeel habitats (e.g. as mapped by Jensen *et al.*, 2010; see Figure 3.22 of volume 5, annex 3.1: Fish and Shellfish Technical Report) and the potential sandeel habitats in the wider southern North Sea fish and shellfish study area (i.e. "preferred" sediment types defined by Latto et al., 2013; see Figure 3.23 of volume 5, annex 3.1: Fish and Shellfish Technical Report). It should also be noted, however, that the maximum temporary habitat loss predicted is likely to be spread over the potential construction period (see Table 3.11), with temporary habitat loss only affecting a small proportion of this total at any one time.
- 3.11.1.13 Physical disturbance to sandeel habitats may also lead to direct effects on adult and juvenile sandeel (e.g. increased mortality), where individuals are not able to colonise viable sandy habitats in the immediate vicinity, or where habitats may be at carrying capacity. Sandeel may also be particularly vulnerable during their winter hibernation period when these animals are less mobile. Recovery of sandeel populations would be expected following construction operations, with the rate of recovery into disturbed areas depending on the recovery of sediments to a state where they are suitable for recolonization by adult and juvenile sandeel. Effects of offshore wind farm construction (Jensen *et al.*, 2004) and operation (i.e. post construction van Deurs et al., 2012) on sandeel populations have been examined through short term and long term monitoring studies at the Horns Rev offshore wind farm. These monitoring studies have shown that offshore wind farm construction and operation has not led to significant negative effects on sandeel populations.
- 3.11.1.14 Further information on recovery potential of sandeel can also be inferred from a study by Jensen *et al.* (2010), which examined mixing of adult sandeel populations at different fishing grounds within the entire North Sea. This study showed evidence of mixing between sandeel populations from different fishing grounds located up to 5 km apart and in some cases mixing between sandeel populations within fishing grounds to distances of up to 28 km. This suggests that some recovery of adult populations would be predicted following construction operations, with adults recolonising suitable sandy substrates from adjacent un-impacted habitats (e.g. the high intensity spawning habitats to the north of the Hornsea Three array area). Recovery may also occur through larval recolonisation of suitable sandy sediments (which was not investigated in the Jensen et al., 2010 study) with sandeel larvae likely to be distributed throughout the southern North Sea fish and shellfish study area, particularly the high intensity spawning habitats to the north of Hornsea Three during spring months following spawning in winter/spring (see Ellis et al., 2012, Table 3.9 and volume 5, annex 3.1: Fish and Shellfish Technical Report).

- 3.11.1.15 The main autumn herring spawning habitat in the southern North Sea is located off Flamborough Head, outside the area affected by temporary habitat loss, although some areas of coarse, gravelly sediment where herring spawning has been recorded historically within the Hornsea Three array area and offshore cable corridor. The proportion of coarse gravelly sediments affected during construction of Hornsea Three are expected to be limited in the context of the available coarse gravely sediment habitat within the Hornsea Three fish and shellfish study area and the wider southern North Sea fish and shellfish study area.
- 3.11.1.16 Most fish and shellfish receptors in the southern North Sea fish and shellfish study area are deemed to be of low vulnerability, high recoverability and of local to international importance within the southern North Sea fish and shellfish study area. The sensitivity of these receptors is therefore considered to be low.
- 3.11.1.17 Brown crab, European lobster and *Nephrops* are deemed to be of high vulnerability, medium to high recoverability and of regional importance within the southern North Sea fish and shellfish study area. The sensitivity of these receptors is therefore considered to be medium.
- 3.11.1.18 Sandeel and herring are deemed to be of high vulnerability, medium recoverability and of regional importance within the southern North Sea fish and shellfish study area. The sensitivity of these receptors is therefore considered to be medium.

- 3.11.1.19 The proportion of fish and shellfish habitats (including spawning, nursery and feeding habitats) affected by temporary habitat loss/disturbance is predicted to be small, with similar habitats occurring throughout the southern North Sea fish and shellfish study area and with recovery of these habitats expected following disturbance.
- 3.11.1.20 Overall, the magnitude of the impact was deemed to be minor and therefore for those fish and shellfish receptors which have low sensitivity to this impact, the effect will be of minor adverse significance, which is not significant in EIA terms. For those species with medium sensitivity to this impact, it is also predicted that the effect will be of minor adverse significance and therefore not significant in EIA terms, for the following reasons:
 - For brown crab and lobster, temporary habitat loss effects will only occur as a result of cable largely limited to six 15 m to 30 m wide cable burial corridors;
 - of habitat loss will occur outside these habitats:



installation (i.e. a relatively small proportion of the maximum area affected) and any effects will be

For Nephrops, their key habitat within the Hornsea Three array area and offshore cable corridor covers a relatively small area within Markham's Hole and the outer Silver Pit, with extensive areas outside Hornsea Three, unaffected by Hornsea Three habitat loss effects and therefore the majority





- For herring, their key spawning ground in this part of the southern North Sea is well outside the Hornsea Three project boundary and therefore there is no pathway for effects on herring spawning habitats; and
- For sandeel, although temporary habitat loss within the Hornsea Three array area and the offshore cable corridor will result in loss of sandeel individuals and disturbance to sandeel habitats, the proportion of their habitats affected within Hornsea Three and the wider southern North Sea fish and shellfish study area is small and sandeels will recolonise suitable sediments following construction operations.
- 3.11.1.21 For migratory fish species, due to the small scale of the impact, the large distance between Hornsea Three and SACs/SCIs (i.e. the Humber Estuary SAC is over 140 km from the Hornsea Three array area), the low sensitivity and the absence of barrier effects, effects on migratory fish species (i.e. river lamprey, sea lamprey, allis shad, twaite shad and Atlantic salmon) designated as features of SACs/SCIs within the southern North Sea fish and shellfish study area (see section 3.7.5), are predicted to be of **negligible** significance, which is not significant in EIA terms.
- 3.11.1.22 Conclusions on the effect on the site integrity of European sites within the southern North Sea fish and shellfish study area are beyond the scope of this Environmental Statement. A full account of the screening and appropriate assessment is presented within the Report to Inform Appropriate Assessment (document reference number A5.2).

Increased suspended sediment concentrations (SSC) and associated sediment deposition as a result of foundation installation, cable installation and seabed preparation resulting in potential effects on fish and shellfish receptors.

Magnitude of impact

3.11.1.23 Table 3.11 presents the maximum design scenario associated with increases in SSC and deposition associated with drilling operations for monopile foundation installation. The Marine Processes assessment (volume 2, chapter 1: Marine Processes) concluded that SSC during this activity will be increased by tens to hundreds of thousands of mg/l at the point of sediment release (i.e. near the water surface). Further afield SSC increases of low tens of mg/l will be present in a narrow plume, tens to a few hundreds of metres wide and between 3.5 and 7 km length, aligned with the tidal stream downstream from the source. Outside of this area, SSC of less than 10 mg/l may occur due to ongoing dispersion and dilution of fine material. Fine sediment concentrations may persist in suspension for hours to days, but will become diluted to concentrations indistinguishable from the background levels within around one day. Deposition of coarse grained and sandy deposits from drilling of a single monopile foundation will result in sediment accumulation of tens of centimetres to metres and for the purposes of this impact assessment this would be considered habitat loss and is therefore considered in paragraph 3.11.1.2 et seq. Fine grained material from drilling operations will be dispersed widely within the surrounding region and will not settle with a measurable thickness.

- 3.11.1.24 Table 3.11 presents the maximum design scenario associated with increases in SSC and deposition associated with seabed preparation for installation of GBFs. As described in paragraph 3.11.1.2, deposition of coarse, granular sediments from seabed preparation activities is considered temporary habitat loss for the purposes of this assessment. Increases in SSC and subsequent deposition are therefore related to the passive phase of the plume comprised of finer sediments which are likely to stay in suspension and will therefore affect a larger area. Volume 2, chapter 1: Marine Processes predicted that sand sized material could remain in suspension for up to approximately 15 minutes and therefore may be transported up to approximately 0.5 km, with increases in SSC in excess of natural ranges over a short timescale. Finer sediment fractions would remain in suspension for a longer period, affecting a larger area for a longer period. Elevations in SSC above background levels at distances of hundreds of metres to a few kilometres are predicted to be relatively low (i.e. less than ~20 mg/l) and within the range of natural variability. After 24 hours, elevations in SSC are predicted to typically be less than 5 mg/l, i.e. well within the range of natural variability.
- 3.11.1.25 The maximum design scenario for increases in SSC associated with inter array, substation interconnector and export cable installation are predicted to occur as a result of installation by mass flow excavator (see Table 3.11 and volume 2, chapter 1: Marine Processes for full details). Disturbance of medium to coarse sand and gravels during cable installation are likely to result in a temporally and spatially limited plume affecting SSC levels (and settling out of suspension) in close proximity to the point of release. SSC will be locally elevated within the plume close to the active cable burial by up to tens or hundreds of thousands of mg/l, although the change will only be present for a very short time locally (i.e. seconds to tens of seconds) before the material resettles to the seabed. Changes in SSC and deposition will be spatially limited to within metres downstream of the cable for gravels and within tens of metres for sands, with some variability depending on the height to which the material is ejected and current speeds at the time of release. Finer material will be advected away from the release location by the prevailing tidal current. High initial concentrations (similar to sands and gravels) are to be expected but will be subject to rapid dispersion, both laterally and vertically, to near-background levels (tens of mg/l) within hundreds to a few thousands of metres of the point of release. Only a small proportion of the material disturbed is expected to be fines, with a corresponding reduction in the expected levels of SSC.
- 3.11.1.26 Irrespective of sediment type, the volumes of sediment being displaced and deposited locally are relatively limited (up to 6 m³ per metre of cable burial) which also limits the combinations of sediment deposition thickness and extent that might realistically occur. The assessment presented in volume 2, chapter 1: Marine Processes suggests that the extent and so the area of deposition will normally be much smaller for sands and gravels, leading to a greater average thickness of deposition in the order of tens of centimetres to a few metres in the immediate vicinity of the cable trench. Fine material, by contrast, will be distributed much more widely, becoming so dispersed that it is unlikely to settle in measurable thickness locally.







- 3.11.1.27 As detailed in Table 3.11, sandwave clearance is also expected to be required at discrete locations both within the Hornsea Three array area and along the Hornsea Three offshore cable corridor. As described in paragraph 3.11.1.2, deposition of coarse, granular sediments from sandwave clearance is considered temporary habitat loss for the purposes of this assessment. Increases in SSC and subsequent deposition are therefore related to the passive phase of the plume comprised of finer sediments which are likely to stay in suspension and therefore will affect a larger area. Volume 2, chapter 1: Marine Processes predicted that impacts related to increases in SSC were likely to be similar to those for seabed preparation for GBF installation (see paragraph 3.11.1.24), with elevated SSCs in close proximity to sandwave clearance activities and lower levels, reflective of natural baseline conditions, at greater distances. It was predicted that increases in depth averaged SSC of 5-10 mg/l would extend less than 13 km upstream and downstream of the source where a trailer suction hopper dredger was used for sandwave clearance. Where a mass excavator tool was used SSC of 5-10 mg/l would extend less than 17.5 km from the source (volume 2, chapter 1: Marine Processes).
- 3.11.1.28 The installation of cables in nearshore areas of the Hornsea Three offshore cable corridor may occur in areas of seabed where chalk is present at, or very close to, the surface (though not chalk reef; see paragraph 3.11.1.4). In summary, cable burial into chalk will locally give rise to elevated SSC of up to hundreds of thousands of mg/l for several seconds at locations immediately adjacent (i.e. within a few tens of metres) from the cable trench. Any fine chalk arisings may persist in suspension for longer than sand sized materials (order of days) but the plume of increased SSC will be subject to significant dispersion in that time, reducing any change to SSC to tens of mg/l or less in the same timeframe. As a result of dispersion, no measurable thickness of accumulation of fine sediment is expected. Further details are provided within volume 5, annex 1.1: Marine Processes Technical Annex and volume 2, chapter 1: Marine Processes.
- 3.11.1.29 The impact of construction operations leading to increases in SSC and associated sediment deposition is predicted to be of local spatial extent, short term duration, intermittent and reversible. It is predicted that the impact will affect fish and shellfish receptors indirectly. The magnitude is therefore, considered to be minor.

Sensitivity of the receptor

- 3.11.1.30 In terms of SSC, adult fish species are more mobile than many of the other fish and shellfish receptors, and therefore may show avoidance behaviour within areas affected by increased SSC (ABP Research, 2007; EMU, 2004), making them less susceptible to physiological effects of this impact. Juvenile fish are more likely to be affected by habitat disturbances such as increased SSC than adult fish. This is due to the decreased mobility of juvenile fish and these animals are therefore less able to avoid impacts. Juvenile fish are likely to occur throughout Hornsea Three, with some species using offshore areas as nursery habitats while inshore areas are more important for other species (see section 3.7.2). Due to the temporary increases in SSC associated with winter storm events and the occurrence of juveniles in inshore areas (where SSCs are typically higher), it can be expected that most fish juveniles expected to occur in Hornsea Three (e.g. plaice, sprat, herring, whiting and sandeel) will be largely unaffected by the low level temporary increases in SSC, as the concentrations are likely to be within the range of natural variability for these species.
- 3.11.1.31 Following submission of the PEIR, queries were raised regarding the increases in SSC potentially affecting fish eggs and larvae, including potentially affecting development or survival rates (see Table 3.6). As detailed in paragraph 3.11.1.23 et seq., any increases in SSC, beyond a few hundred metres foundation installation, will be broadly reflective of the baseline environment (i.e. tens of mg/l) and will be short lived. Any increases in SSC in the immediate vicinity of foundation installation may be subjected to increases in SSC of thousands of mg/l, which have the potential to affect development of eggs and larvae (Appleby and Scarratt, 1989). It should be noted, however, that these increases will be extremely short lived (i.e. coarse sediments settling on the seabed within minutes) and affect a highly limited area around each foundation (i.e. within a few hundred metres), Any potential risk of adverse effects on development and survival of eggs and larvae are therefore likely to be extremely low due to the highly spatially and temporally limited nature of the impact. Further discussion of effects on sandeel and herring eggs and larvae are discussed in paragraphs 3.11.1.35 and 3.11.1.36, respectively.
- 3.11.1.32 Migratory fish species known to occur in the area are also expected to have some tolerance to naturally high SSC, given their migration routes pass through estuarine habitats (e.g. the Humber Estuary) which have background SSC which are considerably higher than those expected in the southern North Sea. As it is predicted that construction activities associated with Hornsea Three will produce temporary and short lived increases in SSC, with levels below those experienced in estuarine environments, it would be expected that any migratory species should only be temporarily affected by such an issue. Any adverse effects on these species are likely to be short-term behavioural effects (i.e. avoidance), and are not expected to create a barrier to migration to rivers or estuaries used by these species (e.g. including the Humber Estuary) in the southern North Sea fish and shellfish study area (see section 3.7.5).





- 3.11.1.33 Many shellfish species, such as brown crab, have a high tolerance to SSC and are reported to be insensitive to increases in turbidity; however, they are likely to avoid areas of increased suspended sediment concentration as they rely on visual acuity during predation (Neal and Wilson, 2008). Berried crustaceans (e.g. brown crab, European lobster and Nephrops) are likely to be more vulnerable to increased SSC as the eggs carried by these species require regular aeration. Increased SSC along the Hornsea Three offshore cable corridor (potential habitat for egg bearing and spawning brown crab and lobster in the Hornsea Three fish and shellfish study area) will only affect a small area at any one time and will be temporary in nature, with sediments settling to the seabed quickly following disturbance (see paragraph 3.11.1.25). Where sediments stay in suspension for longer periods of time (e.g. when cables are being installed through subcropping chalk), these will be dispersed quickly and will be of the order of tens of mg/l (i.e. close to background levels in nearshore areas) while they remain in suspension for a period of a few days (paragraph 3.11.1.28). *Nephrops* are not considered to be sensitive to increases in SSC or subsequent sediment deposition, since this is a burrowing species with the ability to excavate any sediment deposited within their burrows (Sabatini and Hill, 2008).
- 3.11.1.34 The species likely to be affected by sediment deposition are those which either feed or spawn on or near the sea bed. The majority of species which have known spawning grounds in close proximity to Hornsea Three are pelagic spawners and so it is likely that these species will not be affected. Demersal spawners within the Hornsea Three fish and shellfish study area include herring and sandeel.
- 3.11.1.35 Sandeel eggs are likely to be tolerant to sediment deposition due to the nature of re-suspension and deposition within their natural high energy environment. High intensity spawning sites for sandeel occur within the Hornsea Three fish and shellfish study area (see section 3.7.2 and Table 3.9), however the main area of high intensity spawning is to the north of Hornsea Three where sediment deposition is expected to be minimal (see paragraphs 3.11.1.23 and 3.11.1.24 and volume 2, chapter 1: Marine Processes) and so it can be concluded that effects on sandeel spawning populations are predicted to be limited. Sandeel populations are also sensitive to sediment type within their habitat, preferring coarse to medium sands and showing reduced selection or avoidance of gravel and fine sediments (Holland *et al.*, 2005). Therefore, any increase in the fine sediment fraction of their habitat may cause avoidance behaviour until such time that the current removes fine sediments in suspension or on the seabed. Again it is unlikely that these effects will have any impact on sandeel receptors within the Hornsea Three fish and shellfish study area as sediment deposition levels here are expected to be low.
- 3.11.1.36 With respect to the effects of sediment deposition on herring spawning activity, it has been shown that herring eggs are tolerant of very high levels of SSC (Mesieh et al., 1981; Kiorbe et al., 1981). Detrimental effects may be seen if smothering occurs and the deposited sediment is not removed by the currents (Birklund and Wijsmam, 2005), however this would be expected to occur quickly with such a small amount of sediment deposition being forecast. Furthermore, as discussed in section 3.2.6 of volume 5, annex 3.1, evidence of herring spawning has not been recorded in the vicinity of Hornsea Three in recent years, despite the presence of suitable sediments, and therefore no effects of sediment deposition are predicted on this species.

- 3.11.1.37 Based on the increase in sensitivity of herring eggs to the smothering effects of increased sediment deposition, herring is deemed to be of medium vulnerability, high recoverability and of regional importance in the southern North Sea fish and shellfish study area, and therefore the sensitivity of this receptor is considered to be medium. However, due to the distance between known spawning grounds and Hornsea Three, no effects of increased SSC and sediment deposition are predicted to occur on herring spawning habitats.
- 3.11.1.38 All other fish and shellfish receptors within the southern North Sea fish and shellfish study area are deemed to be of low vulnerability, high recoverability and of local to international importance. The sensitivity of the receptor is therefore considered to be low.
- 3.11.1.39 Brown crab and lobster are deemed to be of medium vulnerability, high recoverability and regional importance in the southern North Sea fish and shellfish study area. The sensitivity of the receptor is therefore, considered to be low.

- 3.11.1.40 Increases in SSC and associated sediment deposition will represent a temporary and short term, intermittent impact, affecting a relatively small proportion of the fish and shellfish habitats in the southern North Sea fish and shellfish study area. Most fish and shellfish receptors are predicted to have some tolerance to this impact. Overall, the sensitivity of fish and shellfish receptors is considered to be low and the magnitude of the impact is deemed to be minor. The effect will, therefore, be of minor adverse significance, which is not significant in EIA terms.
- 3.11.1.41 Due to the small scale of the impact, the low sensitivity and the absence of barrier effects, effects on migratory fish species (i.e. river lamprey, sea lamprey, allis shad, twaite shad and Atlantic salmon) designated as features of SACs/SCIs within the southern North Sea fish and shellfish study area (see section 3.7.5), are predicted to be of **negligible** significance, which is not significant in EIA terms.
- 3.11.1.42 Conclusions on the effect on the site integrity of European sites within the southern North Sea fish and shellfish study area are beyond the scope of this Environmental Statement. A full account of the screening and appropriate assessment is presented within the Report to Inform Appropriate Assessment (document reference number A5.2).







Underwater noise as a result of foundation installation (i.e. piling) and other construction activities (e.g. cable installation) resulting in potential effects on fish and shellfish receptors.

3.11.1.43 As detailed in Table 3.11, construction activities, in particular the pile-driving of foundations for offshore structures, will result in high levels of underwater noise that will be audible to fish and shellfish over ranges of hundreds of metres to tens of kilometres around Hornsea Three, depending on the relative sensitivity of the individual species. At the highest noise levels, sub-lethal and lethal effects may occur, resulting in injury and in extreme cases cause the death of exposed species. The assessment below focusses on underwater noise from pile driving for the installation of foundations for offshore structures (i.e. turbines, substations and accommodation platforms). While other activities (e.g. cable laying or burial, dredging operations, vessel movements) will result in underwater noise, these have the potential to affect a relatively small area in the immediate vicinity of the activities and are therefore inconsequential in the context of the underwater noise from piling operations.

Magnitude of impact

- 3.11.1.44 Piling operations will take place intermittently within Hornsea Three during the construction phase; with piling operations potentially occurring over 2.5 years in up to two phases with a gap of up to three years between phases (see Table 3.11). As outlined in Table 3.11, two maximum design scenarios are considered with respect to underwater noise during the construction phase: a spatial maximum design scenario and a temporal maximum design scenario. To inform this impact assessment subsea noise modelling has been undertaken, with consideration of the key parameters associated with these two scenarios (e.g. hammer energies), with full details of the modelling undertaken presented in volume 4, annex 3.1.
- 3.11.1.45 The spatial maximum design scenario considers the greatest area of effect from subsea noise at any one time during piling, and subsea noise modelling indicated that the greatest potential area of effect was for a monopile being driven at a 5,000 kJ hammer energy. It should be noted that this maximum hammer energy is considered highly conservative. Although the absolute maximum hammer energy to be identified within the design envelope is 5,000 kJ, hammer energies will be significantly lower for the overwhelming majority of the time and the driving energy will be raised to 5,000 kJ only when absolutely necessary. To minimise fatigue loading on the piles, hammer energies are continuous, set at the minimum required, which also reduces likelihood of breakdown of the equipment. Hammer energies will therefore typically start at low levels (15% soft start of 750 kJ) and gradually increase to the maximum required installation energy during the piling of the final metres, which is typically significantly less than the maximum consented hammer energy. In order to present a more realistic picture of piling impacts throughout the construction phase the following piling scenarios, with associated hammer energies, have been defined to inform the assessment (see Table 3.11):
 - Absolute maximum hammer energy of up to 5,000 kJ (maximum that installation machinery is • capable of);

- Most likely maximum of 3,500 kJ (the average maximum hammer energy across the piling profile); • and
- Average hammer energy of 2,000 kJ (average hammer energy likely to be reached during piling).
- 3.11.1.46 The temporal maximum design scenario represents the longest duration of effects from subsea noise and assumes a scenario whereby piled jacket foundations are used for all offshore structures. As with the spatial maximum design scenario, the following piling scenarios, with associated hammer energies for pin pile installation, have been defined to inform the assessment see Table 3.11):
 - capable of);
 - Most likely maximum of 1,750 kJ (highest energy likely to be reached during piling events); and •
 - Average hammer energy of 1,250 kJ (average hammer energy likely to be reached during piling).
- 3.11.1.47 With respect to the duration of piling activities, the maximum design scenarios detailed in Table 3.11 also make conservative assumptions. The maximum duration of piling is assumed to be four hours per pile, with the temporal maximum design scenario assuming a maximum total duration of piling of 7,392 hours, based on this maximum per pile duration. This duration would be considerably less in the event of fewer foundations, different foundation types (e.g. monopiles), or shorter piling durations. Analysis of recent piling records at Ørsted wind farms indicates that average piling durations for monopiles are typically three hours or less, with timings slightly longer at the beginning of construction and reducing as experience is gained from the site, e.g. site-specific ground conditions.
- 3.11.1.48 As detailed in paragraph 3.11.1.44, in order to guantify the spatial extent of any potential noise impacts on fish populations, predictive subsea modelling was undertaken, with modelling undertaken using the hammer energies outlined in Table 3.11 at five representative locations: three at points around the boundary of the Hornsea Three array area and two within the offshore HVAC booster substation search area (i.e. in the nearshore section of the Hornsea Three offshore cable corridor). The following sensitivity assessment provides a summary of the key results of this modelling in the context of the impact assessment on fish receptors, with full details of the underwater noise modelling presented in volume 4, annex 3.1: Subsea Noise Technical Report. No specific guidance for effects (e.g. injury or behavioural effects) on shellfish species are currently available and therefore a qualitative assessment was undertaken on these species, with no underwater noise modelling completed specifically for shellfish



Absolute maximum hammer energy of up to 2,500 kJ (maximum that installation machinery is





- 3.11.1.49 As detailed in Table 3.11, as part of the site preparation activities for Hornsea Three, UXO clearance will be completed within the Hornsea Three array area and offshore cable corridor, approximately one to two years before the start of construction works. Until detailed pre-construction surveys are undertaken across the Hornsea Three array area and offshore cable corridor, the number of potential UXO which will need to be cleared is unknown. However, given the potential for in situ detonation cannot be discounted, Hornsea Three has used its experience from other sites in the southern North Sea to estimate the number of UXO that may require clearance as 23. The maximum design scenario assumes that each of these will be detonated, noting that many of these may not be UXO or may be left in situ and microsited around. Detonation of UXO would represent a short term (i.e. seconds) increase in underwater noise (i.e. sound pressure levels and particle motion) and while noise levels will be elevated to levels which may result in injury or behavioural effects on fish and shellfish species (discussed further in paragraphs 3.11.1.60 and 3.11.1.72 below), these effects would be considerably less than those associated with piling operations.
- 3.11.1.50 The impact of construction related underwater noise is predicted to be of local to regional spatial extent, short to medium term duration (i.e. up to a 2.5 year piling phase), intermittent and reversible (for noninjurious effects). It is predicted that the impact will affect fish and shellfish receptors directly. The magnitude is therefore, considered to be minor.

Sensitivity of the receptor

- 3.11.1.51 Underwater noise can potentially have a negative impact on fish species ranging from physical injury/mortality to behavioural effects. In general, biological damage as a result of sound is either related to a large pressure change (barotrauma) or to the total quantity of sound energy received by a receptor. Barotrauma injury can result from exposure to a high intensity sound even if the sound is of short duration, such as an explosion. However, when considering injury due to the energy of an exposure, the time of the exposure becomes important. For example, a continuous source operating at a given sound pressure level has a higher total energy and is therefore more damaging (Southall et al., 2007) than an intermittent source reaching the same sound pressure level (SPL).
- 3.11.1.52 Recent papers on the effects of underwater noise on fish and shellfish species have highlighted the lack of clear evidence to support setting thresholds for impacts on fish and shellfish receptors (Hawkins and Popper, 2016; Popper et al., 2014). These have highlighted some of the shortcomings of impact assessments, including the use of broad criteria for injury and behavioural effects based on limited studies. One of the key data gaps with respect to impacts on fish and shellfish populations relates to the effects of the particle motion element of underwater noise, which is considered to be more important for many fish species, and particularly invertebrates (i.e. including shellfish), than sound pressure which has been the main consideration in noise impact assessments to date.

- 3.11.1.53 Recent peer reviewed guidelines have been published by the Acoustical Society of America (ASA) and provide directions and recommendations for setting criteria (including injury and behavioural criteria) for fish. For the purposes of this assessment, these Sound Exposure Guidelines for Fishes and Sea Turtles (Popper et al., 2014) were considered to be most relevant for impacts of underwater noise on fish species. The Popper *et al.* (2014) guidelines broadly group fish into the following categories based on their anatomy and the available information on hearing of other fish species with comparable anatomies:
 - sensitivity to a narrow band of frequencies (includes flatfishes and elasmobranchs);
 - (includes salmonids and some tuna);
 - Group 3: Fishes with swim bladders that are close, but not intimately connected to the ear. These range than groups 1 and 2, extending to about 500 Hz (includes gadoids and eels); and
 - sprat and shads).
- 3.11.1.54 There have been a few studies on the ability of aquatic invertebrates (including shellfish) to respond to noise (e.g. Wale et al., 2013; Roberts et al., 2016), although these are insufficient to make firm conclusions about sensitivity. It is highly likely that aquatic invertebrates can detect particle motion, including seabed vibration and what evidence there is indicates those species are primarily sensitive to particle motion at frequencies well below 1 kHz (Hawkings and Popper, 2016).

Injury criteria

3.11.1.55 Table 3.17 summarises the fish injury criteria recommended for pile driving based on the recent ASA guidelines (Popper et al., 2014). For the purposes of the current assessment, the underwater noise technical report has modelled the criteria given for Group 4 Fish, i.e. those where the swim bladder is involved in hearing, as the most precautionary threshold. The modelling results for SEL_{cum} (i.e. cumulative sound exposure level) assume a fleeing animal, with the receptor fleeing from the source at a constant rate of 1.5 m/s based on data from Hirata (1999).



Group 1: Fishes lacking swim bladders that are sensitive only to sound particle motion and show

Group 2: Fishes with a swim bladder where the organ does not appear to play a role in hearing. These fish are sensitive only to particle motion and show sensitivity to a narrow band of frequencies

fishes are sensitive to both particle motion and sound pressure and show a more extended frequency

Group 4: Fishes that have special structures mechanically linking the swim bladder to the ear. These fishes are sensitive primarily to sound pressure, although they also detect particle motion. These species have a wider frequency range, extending to several kHz and generally show higher sensitivity to sound pressure than fishes in Groups 1, 2 and 3 (includes clupeids such as herring,



	Mortality and potential mortal injury		Recoverable injury		− TTS ^b (SEL _{cum} weighted dB re 1 µPa ² .s)	
Type of fish	SPL _{peak} unweighted (dB re 1 µPa) SEL _{cum} weighted (dB re 1 µPa ² .s)		SPL _{peak} unweighted (dB re 1 µPa) SEL _{cum} weighted (dB re 1 µPa ² .s)			
Group 1 Fish: no swim bladder (particle motion detection)	>213	>219	>213	>216	>>186	
Group 2 Fish: swim bladder is not involved in hearing (particle motion detection)	>207	210	>207	>203	>186	
Groups 3 and 4 Fish: swim bladder involved in hearing (pressure and particle motion detection)	>207	207	>207 203		186	
Eggs and larvae	>207	>210	N: Moderate risk ^a I: Low risk F: Low risk		N: Moderate risk ^a I: Low risk F: Low risk	

Table 3.17: Criteria for onset of injury in fish due to piling operations (Popper et al., 2014). All criteria are presented as sound pressure even for fish without swim bladders since no data for particle motion exist.

3.11.1.56 The full results of the modelling of injury ranges for fish species are presented in volume 4, annex 3.1: Subsea Noise Technical Report, with a summary of these results presented in for each of the hammer energies considered in the assessment at the hammer energies presented in Table 3.18. Table 3.18 show injury ranges from the northwest corner of the Hornsea Three array area only (volume 3, annex 3.1: Subsea Noise Technical Report present these ranges from five locations), as the ranges from this location were found to greatest (i.e. the maximum adverse scenario for fish injury ranges). These show that for the 5,000 kJ hammer energy (i.e. monopile foundations) within the Hornsea Three array area, recoverable injury effects may be expected within a range of less than 200 m, based on SPL_{peak}, and less than 100 m based on SEL_{cum}, assuming a fleeing animal. Injury ranges for the other, less conservative hammer energies are smaller than the maximum hammer energy, down to a maximum range of 84 m for pin piles at a hammer energy of 1,250 kJ.

- 3.11.1.57 These injury ranges are for recoverable injury, with full recovery occurring after exposure, although decreased fitness during this recovery period may result in increased susceptibility to predation or disease (Popper et al., 2014). Potential for mortality or mortal injury may occur in very close proximity to the pile, although the risk of this occurring will be reduced by use of soft start techniques at the start of the piling sequence (i.e. starting at lower hammer energies and building up to the maximum hammer energy; see paragraph 3.11.1.47). This means that fish in close proximity to piling operations will move away from the impact range, before noise levels reach a level likely to cause irreversible injury.
- 3.11.1.58 Although there is currently limited understanding of the effects of piling noise on fish eggs and larvae, a study by the Institute for Marine Resources and Ecosystem Studies (IMARES) (Bolle et al., 2011; 2012) which exposed common sole larvae to piling noise, observed no statistically significant effect on their survival rates for a piling sequence which resulted in a SEL dose of 206 dB re 1 µPa²·s. For fish larvae, the risk of mortality due to prolonged noise exposure would be significantly reduced by any drift of larvae due to water currents (up to 0.7 m/s in the Hornsea Three array area; see volume 2, chapter 1: Marine Processes) and would substantially reduce the risk of mortality to an insignificant level based on recent work by Bolle et al. (2011; 2012). Effects on fish larvae may therefore occur within ranges smaller than those summarised in paragraph 3.11.1.56 above, noting that the ranges these are based on are the most precautionary criteria for fish injury. It is, however, not possible to establish if, or indeed at what range, mortality might occur, as the work by Bolle et al. (2011: 2012) was unable to induce a statistically significant change in survival rates of fish larvae, following a prolonged exposure with a substantial cumulative SEL dose.

Table 3.18: Summary of the maximum and mean ranges for recoverable NW corner of the Hornsea Three array area (Note: the SELcum ranges have Full results at each modelling location presented in volume 4

Fish (Recoverable injury)	207 dB re 1 µPa Unweighted SPLpeak		203 dB re 1 µPa2s Unweighted SELcum (Fleeing 1.5 m/s)		
	Maximum range Mean range		Maximum range Mean range		
Monopile (5,000kJ)	190 m	190 m	< 100 m	< 100 m	
Monopile (3,500kJ)	160 m	160 m	< 100 m	< 100 m	
Monopile (2,000kJ)	120 m	120 m	-	-	
Pin Pile (2,500kJ)	130 m	130 m	< 100 m	< 100 m	
Pin Pile (1,750kJ)	110 m	110 m	< 100 m	< 100 m	
Pin Pile (1,250kJ)	84 m	84 m	-	-	



e injury in species of fish at a modelling location in the
ve not been calculated for the average hammer energy).
, annex 3.1: Subsea Noise Technical Report.





- 3.11.1.59 Temporary threshold shift (TTS) is a temporary reduction in hearing sensitivity caused by exposure to intense sound. TTS has been demonstrated in some fishes, resulting from temporary changes in sensory hair cells of the inner ear and/or damage to auditory nerves. However, sensory hair cells are constantly added to fishes and are replaced when damaged and therefore the extent of TTS is of variable duration and magnitude. Normal hearing ability returns following cessation of the noise causing TTS, though this period is variable. When experiencing TTS, fish may have decreased fitness due to a reduced ability to communicate, detect predators or prey, and/or assessing their environment. Table 3.19 presents the ranges at which TTS in fish may occur as a result of piling operations during the Hornsea Three construction phase, for the maximum hammer and most likely maximum hammer energies for both monopiles and pin piles (Note: TTS ranges for average hammer energies, i.e. 2,000 kJ and 1,250 kJ, were not modelled). This indicates that effects of TTS may occur to maximum ranges of up to 11 km (noting that this is the maximum range for the most conservative hammer energy) and mean ranges of 0.3 km to 8.8 km for monopiles and 0.1 km to 5.7 km for pin piles. As indicated in Table 3.17, the TTS criteria for onset of TTS used in the subsea noise modelling is highly precautionary for Group 1 fish species (i.e. flatfish and elasmobranchs), with the ranges presented in Table 3.19 expected to be overestimates for these species.
- 3.11.1.60 Underwater noise modelling has not been undertaken for underwater noise associated with UXO detonation, however the ASA guidelines (Popper *et al.*, 2014) indicate that the noise levels at which potential injury effects in fish species may occur are higher for explosions than for piling activities. As such, any injury effects associated with UXO detonation would be within the areas presented Table 3.18.

Behavioural impacts

3.11.1.61 As indicated in the fish groupings presented in paragraph 3.11.1.53 (and paragraph 3.11.1.54 for shellfish), different fish and shellfish species will have varying sensitivities to piling noise, depending on how these species perceive sound in the environment. Behavioural effects in response to construction related underwater noise include a wide variety of responses including startle responses (also known as C-turn responses), strong avoidance behaviour, changes in swimming or schooling behaviour or changes of position in the water column. Depending on the strength of the response and the duration of the impact, there is potential for some of these responses to lead to significant effects at an individual level (e.g. reduced fitness, increased susceptibility to predation) or at a population level (e.g. avoidance or delayed migration to key spawning grounds), although these may also result in short term, intermittent changes in behaviour that have no wider effect, particularly once acclimatisation to the noise source is taken into account. The recent ASA guidelines (Popper *et al.*, 2014) provide qualitative behavioural criteria for fish from a range of noise sources. These categorise the risks of effects in relative terms as "high", "moderate" or "low" at three distances from the source: "near" (i.e. tens of metres), "intermediate" (i.e. hundreds of metres) or "far" (i.e. thousands of metres). These behavioural criteria for piling operations are summarised in Table 3.20 for the four fish groupings considered in paragraph 3.11.1.53.

Table 3.19:Summary of the maximum and mean range for TTS in species of fish for maximum hammer energy and most likely
maximum hammer energy. Note: TTS ranges for average hammer energies, i.e. 2,000 kJ and 1,250 kJ, were not modelled.

Fish (TTS)		186 dB re 1 µPa2s unweighted SELcum (Fleeing 1.5 m/s)			
		Maximum range	Mean range		
	Northwest	10.8 km	8.7 km		
Monopile (5,000kJ)	Northeast	10.2 km	8.8 km		
	South	7.6 km	6.9 km		
	HVAC North	0.4 km	0.3 km		
	HVAC South	3.3 km	2.8 km		
	Northwest	7.2 km	6.1 km		
	Northeast	6.8 km	6.1 km		
Monopile (3,500kJ)	South	5.2 km	4.9 km		
()	HVAC North	0.1 km	0.1 km		
	HVAC South	2.0 km	1.7 km		
	Northwest	6.9 km	5.6 km		
	Northeast	6.5 km	5.7 km		
Pin Pile (2,500kJ)	South	4.7 km	4.4 km		
(2,00010)	HVAC North	0.1 km	0.1 km		
	HVAC South	1.3 km	1.1 km		
	Northwest	3.9 km	3.3 km		
	Northeast	3.7 km	3.3 km		
Pin Pile (1,750kJ)	South	2.8 km	2.6 km		
(HVAC North	0.1 km	0.1 km		
	HVAC South	0.4 km	0.3 km		







Type of fish	Masking ^a	Behaviour ^a
Group 1 Fish: no swim bladder (particle motion detection)	N: Moderate risk	N: High risk
	I: Low risk	I: Moderate risk
	F: Low risk	F: Low risk
Group 2 Fish: swim bladder is not involved in hearing (particle motion detection)	N: Moderate risk	N: High risk
	I: Low risk	I: Moderate risk
	F: Low risk	F: Low risk
Group 3 and 4 Fish: swim bladder	N: High risk	N: High risk
involved in hearing (pressure and particle	I: High risk	I: High risk
motion detection	F: Moderate risk	F: Moderate risk
Eggs and larvae	N: Moderate risk	N: Moderate risk
	I: Low risk	I: Low risk
	F: Low risk	F: Low risk

Table 2.20. Detential rick for the enert of behavioural offects in fich from piling energians (Denner et al. 2014)

3.11.1.62 Group 1 Fish (e.g. flatfish and elasmobranchs), Group 2 Fish (e.g. salmonids) and shellfish are less sensitive to sound pressure, with these species detecting sound in the environment through particle motion (paragraph 3.11.1.53). Fish sensitivity to the acoustic particle velocity component of the sound field has been noted by a number of researchers (Hawkins, 2006; Nedwell et al., 2007; Popper and Hastings, 2009; Sigray and Andersson, 2011) and the potential for marine piling to generate the type of sound fields that may contain substantial acoustic particle velocity components has been noted in the literature (Hawkins, 2009). Sensitivity to particle motion in fish is also more likely to be important for behavioural responses rather than injury (Hawkins, 2009; Mueller-Blenkle et al., 2010; Hawkins et al., 2014a).

- 3.11.1.63 Information on the impact of underwater noise on marine invertebrates is scarce, and no attempt has been made to set exposure criteria (Hawkins et al., 2014b). Studies on marine invertebrates have shown sensitivity of marine invertebrates to substrate borne vibration (Roberts et al., 2016). Aquatic decapod crustaceans are equipped with a number of receptor types potentially capable of responding to the particle motion component of underwater noise (e.g. the vibration of the water molecules which results in the pressure wave) and ground borne vibration (Popper et al., 2001). It is generally their hairs which provide the sensitivity, although these animals also have other sensor systems which could be capable of detecting vibration. It has also been reported that slow, rolling interface waves that move out from a source like a pile driver can produce large particle motion amplitudes travelling considerable distances (Hawkins and Popper, 2016), with implications for demersal and sediment dwelling fish (e.g. sandeel) and shellfish (e.g. *Nephrops*) in close proximity to piling operations. Sandeel may be particularly affected by vibration through the seabed during winter hibernation when they remain buried in sandy sediments.
- 3.11.1.64 When considering particle motion, it should be noted that little or no data exists on the effect on demersal fish or shellfish species or on the levels generated during marine impact piling (Hawkins and Popper, 2016). However as indicated by the risk criteria outlined for Group 1 and Group 2 species in Table 3.20, particle motion generated from piling would be expected to decay more rapidly than the acoustic pressure component in the water (see volume 4, annex 3.1: Subsea Noise Technical Report), with a low risk of behavioural effects in the far field (i.e. kilometres from the source). Behavioural effects on Group 1 and Group 2 fish and shellfish populations (i.e. those for which particle motion is more relevant) in the Hornsea Three fish and shellfish study area are likely to be spatially limited to within kilometres of piling operations. Although spawning and nursery habitats are present within Hornsea Three fish and shellfish study area (e.g. for plaice, lemon sole, sole, sandeel and Nephrops), these extend over a wide area across the southern North Sea fish and shellfish study area. The relative proportion of these habitats affected by piling operations at any one time will therefore be small in the context of the wider habitat available. Effects of underwater noise on brown crab and lobster habitats in the inshore sections of the Hornsea Three offshore cable corridor are expected to be more limited than the Hornsea Three array area, due to the relatively small amount of piling required at the offshore HVAC booster substation on the Hornsea Three offshore cable corridor (Table 3.11).







- 3.11.1.65 Group 3 (including gadoids such as cod and whiting) and Group 4 fish (including herring and sprat) are more sensitive to the sound pressure component of underwater noise (see paragraph 3.11.1.53) and, as indicated in Table 3.20, the risk of behavioural effects in the intermediate and far fields are therefore greater for these species. A number of studies have examined the behavioural effects of the sound pressure component of impulsive noise (including piling operations and seismic airgun surveys) on fish species, including gadoids. Mueller-Blenkle et al. (2010) measured behavioural responses of cod (and sole) to sounds representative of those produced during marine piling, with considerable variation across subjects (i.e. depending on the age, sex, condition etc. of the fish, as well as the possible effects of confinement in cages on the overall stress levels in the fish). This study concluded that it was not possible to find an obvious relationship between the level of exposure and the extent of the behavioural response, although an observable behavioural response was reported at 140 to 161 dB re 1 µPa SPL_{peak} for cod and 144 to 156 dB re 1 µPa SPL_{peak} for sole. However, these thresholds should not be interpreted as the level at which an avoidance reaction will be elicited, as the study was not able to show this.
- 3.11.1.66 A study by Pearson *et al.* (1992) on the effects of geophysical survey noise on caged rockfish *Sebastes* spp. observed a startle or C-turn response at peak pressure levels beginning around 200 dB re 1 µPa, although this was less common with the larger fish. Studies by Curtin University in Australia for the oil and gas industry by McCauley et al. (2000) exposed various fish species in large cages to seismic airgun noise and assessed behaviour, physiological and pathological changes. The study made the following observations:
 - A general fish behavioural response to move to the bottom of the cage during periods of high level exposure (greater than root mean square (RMS) levels of around 156-161 dB re 1 µPa; approximately equivalent to SPL_{peak} levels of around 168 to 173 dB re 1 µPa);
 - A greater startle response by small fish to the above levels; •
 - A return to normal behavioural patterns some 14 to 30 minutes after airgun operations ceased;
 - No significant physiological stress increases attributed to air gun exposure; and .
 - Some preliminary evidence of damage to the hair cells when exposed to the highest levels, although it was determined that such damage would only likely occur at short range from the source.
- 3.11.1.67 The authors did point out that any potential seismic effects on fish may not necessarily translate to population scale effect or disruption to fisheries and McCauley et al. (2000) show that caged fish experiments can lead to variable results. While these studies are informative to some degree, these, and other similar studies, do not provide an evidence base that is sufficiently robust to propose quantitative criteria for behavioural effects (Hawkins and Popper, 2016; Popper et al., 2014) and as such the qualitative criteria outlined in Table 3.20 are proposed.

- 3.11.1.68 It should also be noted that fish and shellfish behavioural responses to underwater noise are highly dependent on a number of factors such as the type of fish/shellfish, its sex, age and condition, as well as other stressors to which the fish is or has been exposed. For example, it would be expected that smaller fish might show behavioural responses at slightly lower levels. In addition to this, the response of the fish will depend on the reasons and drivers for the fish being in the area. Foraging or spawning, for example, may increase the desire for the fish to remain in the area despite the elevated noise level (see Peña et al., 2013).
- 3.11.1.69 Behavioural effects on cod, whiting, sprat and herring would therefore be expected to occur over the range of tens of kilometres, although as detailed above, this may not necessarily result in a strong avoidance reaction. Spawning and nursery habitats for these species coincide with Hornsea Three and extend across the wider southern North Sea fish and shellfish study area and effects on these habitats would be expected to occur. The proportion of these habitats that are likely to be affected by underwater noise from piling operations within Hornsea Three would be expected to be small in the context of the widespread nature of these habitats in the southern North Sea fish and shellfish study area. Key spawning habitats for herring are located approximately 80 km to the west of the Hornsea Three array area and therefore adult spawning herring at these spawning habitats would not be expected to be affected by construction related underwater noise at Hornsea Three.
- 3.11.1.70 To illustrate the level of overlap between piling noise and spawning habitats of some of the key fish receptors in the southern North Sea fish and shellfish study area, Figure 3.4 and Figure 3.5 show modelled noise contours (volume 4, annex 3.1: Subsea Noise Technical Report) of monopile piling in the Hornsea Three array area, at the absolute maximum hammer energy (5,000 kJ) and the most likely maximum hammer energy (3,500 kJ). These are for illustrative purposes only to show the maximum possible overlap between piling noise and fish spawning habitats and therefore these have not been shown for all hammer energies considered (see paragraph 3.11.1.45 and 3.11.1.46). Contours are shown in SPL_{peak} at 10 dB increments from approximately 200 dB re 1 µPa to 140 dB re 1 µPa, although as discussed above, as there are no agreed criteria for effects of underwater noise on fish behaviour. As such, these figures give a broad indication of the possible extents of behavioural effects, but the type of response (e.g. startle, strong avoidance response etc.) cannot be inferred from these figures.







- 3.11.1.71 Effects on migratory species may also occur as a result of construction related underwater noise from Hornsea Three. Shad would be expected to have similar sensitivities as herring and sprat (all are members of the clupeid family; Group 4, see paragraph 3.11.1.53), with potential behavioural responses to the far field (i.e. kilometres to tens of kilometres). European eel would be expected to have some sensitivity to both particle motion and sound pressure components of piling noise (Group 3 Fish, see paragraph 3.11.1.53) and therefore may show some behavioural responses in the far field, although as discussed above, these may not necessarily include strong avoidance responses. Salmonids (including salmon and trout) are included in Group 2 Fish (see paragraph 3.11.1.53) and would therefore be sensitive to the particle motion component of piling noise, with a low risk of behavioural effects in the far field. Sea lamprey would similarly be expected to be more sensitive to the particle motion component of piling noise (Group 2 Fish, see paragraph 3.11.1.53), again with a low risk of behavioural effects in the far field. Due to the considerable distance between Hornsea Three and the coast of the UK and the temporary and intermittent nature of any potential noise impacts, significant effects on migration, including barrier effects, effects on coastal migrations or movement to/from coastal habitats during key migration periods, would not be expected.
- 3.11.1.72 As detailed in paragraph 3.11.1.49, up to 23 UXO may be detonated across the Hornsea Three array area and offshore cable corridor during site preparation activities. These will result in elevated noise levels with consequent effects on fish and shellfish behaviour, potentially over the same extent expected for piling operations (i.e. at a range of kilometres to tens of kilometres). However, these detonations will represent very short duration occurrences (i.e. seconds) and therefore will have a considerably shorter overall duration than piling operations.
- 3.11.1.73 Herring, sprat, cod, whiting, allis and twaite shad and European eel are considered to be of medium vulnerability, high recoverability and of regional to international importance. The sensitivity of these receptors is therefore considered to be medium.
- 3.11.1.74 All other fish and shellfish VERs within the southern North Sea fish and shellfish study area are deemed to be of low vulnerability, high recoverability and of local to international importance. The sensitivity of these receptors is therefore considered to be low.

- 3.11.1.75 Construction related underwater noise will represent a temporary, short to medium term duration (i.e. up to a 2.5 year piling phase) and intermittent impact, affecting a relatively small proportion of the habitats in the southern North Sea fish and shellfish study area. Overall, the magnitude of this impact is deemed to be minor and for those fish and shellfish receptors with low sensitivity, the effect will be of minor adverse significance. For those species of medium sensitivity, the effect is also predicted to be of minor adverse significance and therefore not significant in EIA terms, for the following reasons:
 - population; and
 - Whiting, sprat and cod spawning and nursery habitats occur over a large area across the wider • any effects on these species will be temporary and reversible.
- 3.11.1.76 Due to the large distance between Hornsea Three and coastal areas, the low to medium sensitivity of receptors and the absence of barrier effects on fish migration, effects on migratory fish species (i.e. river lamprey, sea lamprey, allis shad, twaite shad and Atlantic salmon) designated as features of SACs/SCIs within the southern North Sea fish and shellfish study area (see section 1.7.5), are predicted to be of minor adverse significance, which is not significant in EIA terms.
- 3.11.1.77 Conclusions on the effect on the site integrity of European sites within the southern North Sea fish and shellfish study area are beyond the scope of this Environmental Statement. A full account of the screening and appropriate assessment is presented within the Report to Inform Appropriate Assessment (document reference number A5.2).

For herring, although this is a species known to be sensitive to underwater noise, the key spawning habitats for this species are too great a distance from Hornsea Three array area and offshore cable corridor to be affected by subsea noise and Hornsea three does not represent a particularly important habitat for these species (e.g. for foraging) and therefore significant effects are not predicted on this

southern North Sea, including the Hornsea Three array area and offshore cable corridor, and Hornsea Three does not represent a particularly important habitat for these species (e.g. for breeding or foraging). While avoidance behaviour would be expected in these habitats during piling, the proportion of the habitats affected will be small (in the context of the wider habitat availability) and





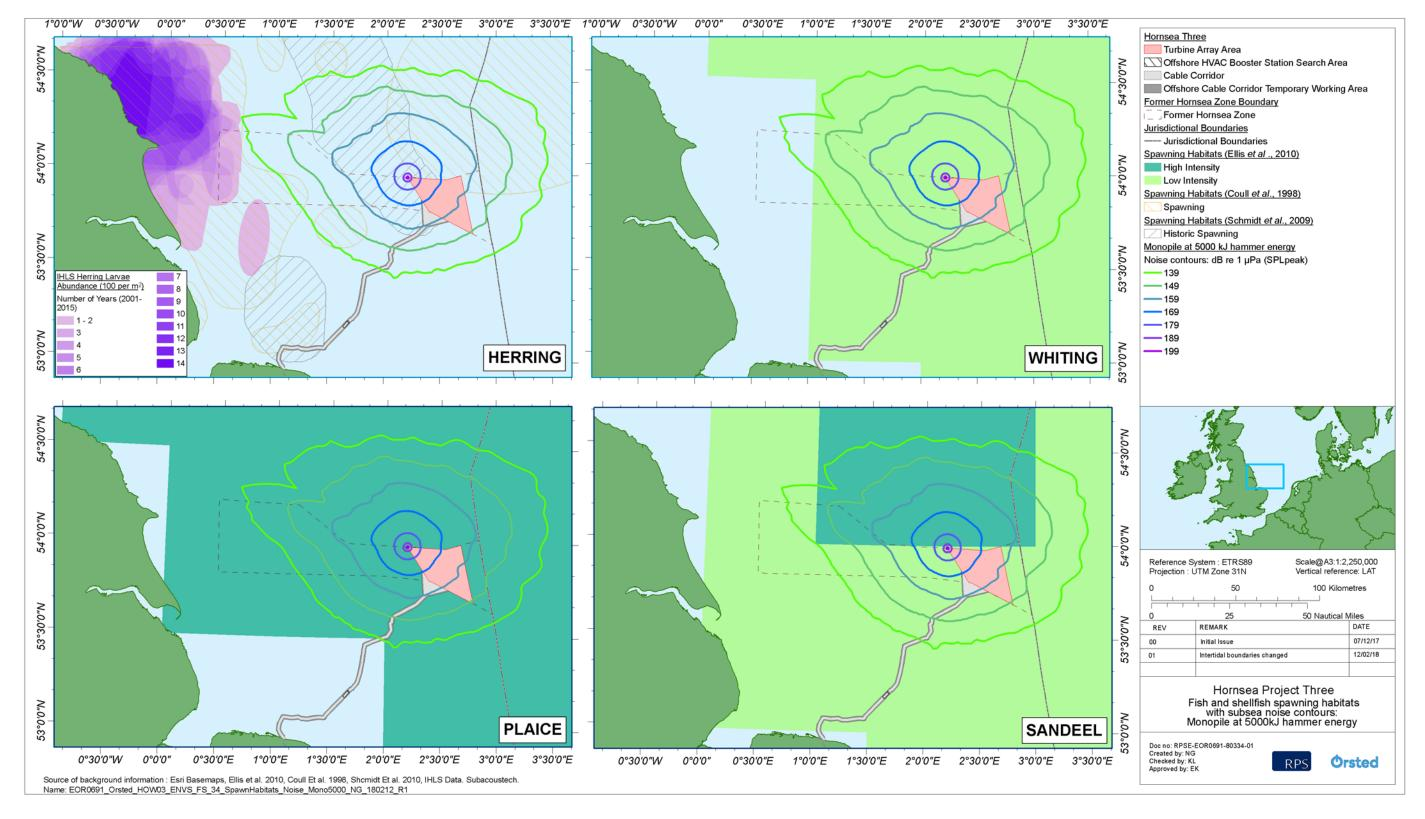


Figure 3.4: Spawning habitats for herring, whiting, plaice and sandeel with underwater noise contours (unweighted peak SPL) associated with piling of monopile foundations at the Hornsea Three array area at the maximum hammer energy of 5,000 kJ. Note: contours are shown for illustrative purposes only as no agreed fish behavioural effects criteria are available.



Chapter 3 - Fish and Shellfish Ecology Environmental Statement May 2018





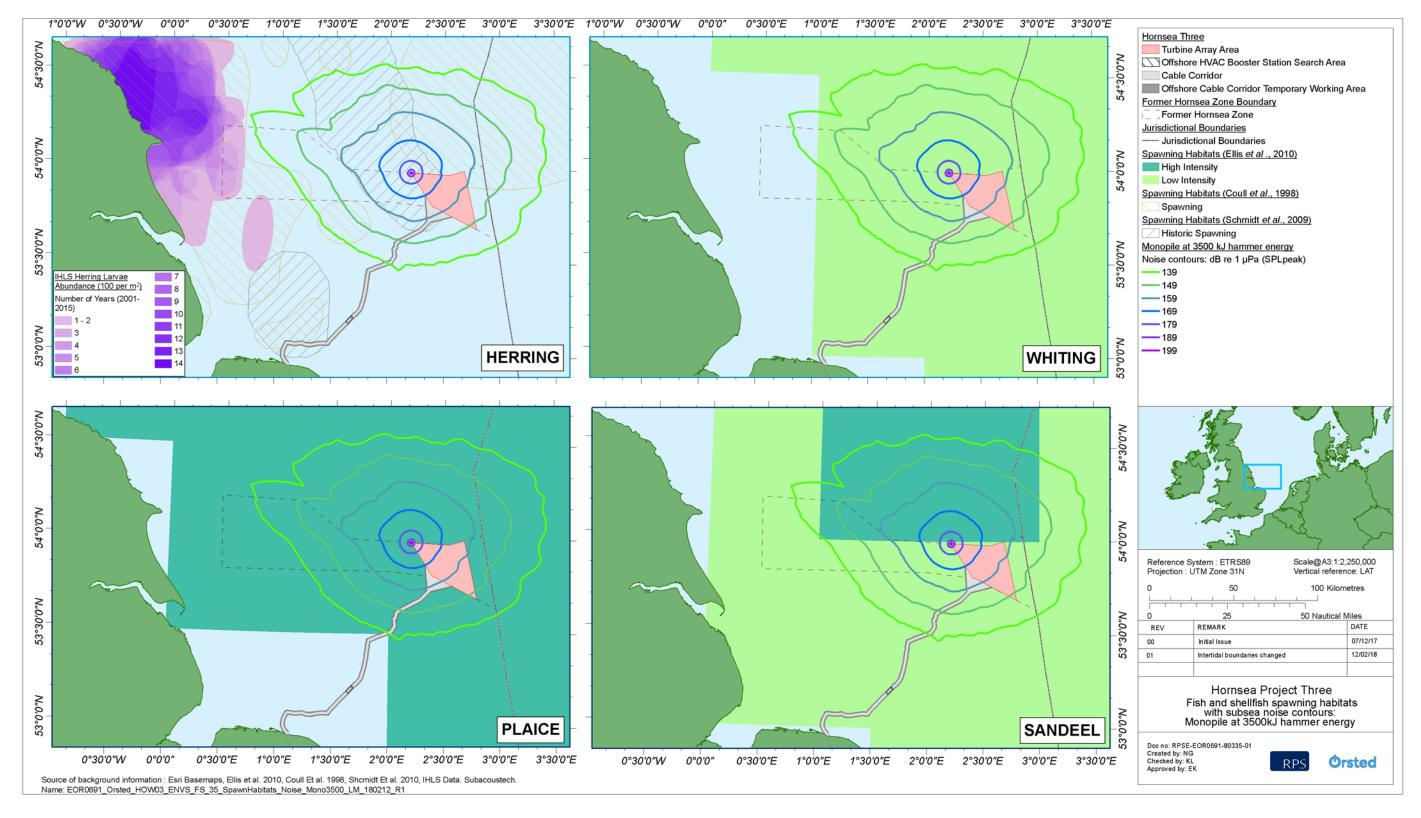


Figure 3.5: Spawning habitats for herring, whiting, plaice and sandeel with underwater noise contours (unweighted peak SPL) associated with piling of monopile foundations at the Hornsea Three array area at the most likely maximum hammer energy of 3,500 kJ. Note: contours are shown for illustrative purposes only as no agreed fish behavioural effects criteria are available.



Chapter 3 - Fish and Shellfish Ecology Environmental Statement May 2018





Accidental pollution events during the construction phase resulting in potential effects on fish and shellfish receptors.

3.11.1.78 Accidental spillage of chemicals and substances (e.g. grout) from vessels used in the construction phase and offshore fuel storage tanks may impact on fish and shellfish, with extreme spills potentially resulting in behavioural effects such as avoidance of affected areas and impacts on spawning within the area affected by such a spill. Chemical spills may also have sub-lethal to lethal effects dependent on the spatial and temporal extent of the exposure and the level of toxicity.

Magnitude of impact

- 3.11.1.79 Table 3.11 provides a summary of the potential sources of pollution during the construction phase, including vessel movements, use of drilling muds and storage of chemicals including lubricants, coolant, hydraulic oil and fuel on offshore platforms. The magnitude of the impact is dependent on the nature of the pollution incident but the SEA carried out by DECC (2011; section 5.13.2.1) recognised that, "renewable energy developments have a generally limited potential for accidental loss of containment of hydrocarbons and chemicals, due to the relatively small inventories contained on the installations (principally hydraulic, gearbox and other lubricating oils, depending on the type of installation)". Any spill or leak within the offshore regions of Hornsea Three would be immediately diluted and rapidly dispersed.
- 3.11.1.80 Throughout construction there will be the requirement to store fuel offshore for the purposes of refuelling crew transfer vessels (CTVs) and/or helicopters with fuel storage assumed to be placed on offshore accommodation platforms (see Table 3.11). An impact upon fish and shellfish receptors would only be realised if an incident occurs where the fuel is accidentally released.
- 3.11.1.81 The historical frequency of pollution events in the southern North Sea fish and shellfish study area is low considering the density of existing marine traffic in the area. For example, as reported in volume 5, annex 7.1: Navigation Risk Assessment, within a 10 nm buffer from the Hornsea Three array area, only five unique incidents were reported during a ten year period from 2005 to 2014, with only one of those reporting an escape of harmful substances. Given the designed-in mitigation (Table 3.16) which is proposed during the construction phase of Hornsea Three (i.e. a PEMMP and Marine Pollution Contingency Plan; MPCP), it is considered that the likelihood of accidental release is extremely low.
- 3.11.1.82 The impact is predicted to be of local to regional spatial extent, short term duration, intermittent and reversible. It is predicted that the impact has the potential to affect fish and shellfish receptors both directly and indirectly, although due to control measures to be implemented throughout the construction phase, the likelihood of such as impact is extremely low. The magnitude is therefore, considered to be negligible.

Sensitivity of the receptor

- 3.11.1.83 The sensitivity of the receptors will vary depending on a range of factors including species and life stage. Due to their increased mobility, adult fish are less likely to be affected by marine pollution than fish eggs and larvae which are likely to be particularly sensitive, with potentially toxic effects of pollutants on fish eggs and larvae (Westerhagen, 1988). Effects of marine pollution (e.g. heavy metals and hydrocarbon pollution) on fish eggs and larvae are likely to include abnormal development, delayed hatching and reduced hatching success (Bunn et al., 2000). Any such events therefore will have varying levels of effect dependent on the species present and pollutants involved. However, as fuel and oil spills are likely to be dispersed on the surface, effects on fish and shellfish receptors are likely to be limited.
- 3.11.1.84 The scientific literature suggests that the majority of issues arising from severe pollution events (although as noted above, these are unlikely to occur for Hornsea Three) occur after the initial pollutant is cleared (Piatt and Anderson, 1996; Amara et al., 2004; Claireaux et al., 2004). The primary mortalities which occur whilst the spill is present on the water surface may be unavoidable, however, after clearing has commenced, it has been shown that major ecological effects are present months after the event (Amara et al., 2004; Claireaux et al., 2004). Juvenile sole have been shown to exhibit greatly reduced growth rates from three months after exposure to petroleum oil with no recovery seen after six months from the time of exposure (Amara et al., 2004). This suggests that whilst surface spills may not affect fish and shellfish species through direct contact with the pollutant, indirect effects from pollution events may impact fish and shellfish species due to delayed response to reduced feeding capabilities and habitat quality resulting from the initial spill.
- 3.11.1.85 Incidental bioaccumulation may also occur as a result of accidental pollution events such as oil or petroleum spills with implications for fish and shellfish receptors. Bechmann et al., (2010) showed that exposure of shrimp embryos to polycyclic aromatic hydrocarbons (PAHs) caused high mortality rates in the larvae when kept in clean water after hatching had occurred. The species Pandalus borealis used in this study is a good biomarker for bioaccumulation as it utilises the entire water column through diurnal migration, therefore experiencing both high surface concentrations and low benthic concentrations of PAH (Bechmann et al., 2010).
- 3.11.1.86 Accidental release of pollutants and consequent bioaccumulation has been shown to affect many flatfish (Eggens et al., 1995; Ingrasdøttir et al., 2012) and crustacean species (Palmork and Solbakken, 1979; Berge and Brevik, 1996). Due to the high level of commercial fisheries operating in the southern North Sea fish and shellfish study area, any release of pollutants such as heavy metals (e.g. mercury, cadmium, copper etc.) or petroleum-based compounds (e.g. PAH) have the potential to accumulate within commercial fish stocks through trophic dynamics (Baeyens et al., 2003).
- 3.11.1.87 The fish and shellfish receptors within the southern North Sea fish and shellfish study area are deemed to be of low to medium vulnerability, high recoverability and local to international importance in the southern North Sea fish and shellfish study area. The sensitivity of the receptor is therefore, is considered to be low to medium.





- 3.11.1.88 Overall, the sensitivity of fish and shellfish receptors is low to medium and the magnitude of the impact is deemed to be negligible, with a low likelihood of a pollution event occurring due to the implementation of the PEMMP (see Table 3.16). The effect will, therefore, be of negligible significance, which is not significant in EIA terms.
- 3.11.1.89 Due to the small scale of the impact, the large distance between Hornsea Three and SACs/SCIs and the low to medium sensitivity of receptors, effects on migratory fish species (i.e. river lamprey, sea lamprey, allis shad, twaite shad and Atlantic salmon) designated as features of SACs/SCIs within the southern North Sea fish and shellfish study area (see section 3.7.5), are predicted to be of **negligible** significance, which is not significant in EIA terms.
- 3.11.1.90 Conclusions on the effect on the site integrity of European sites within the southern North Sea fish and shellfish study area are beyond the scope of this Environmental Statement. A full account of the screening and appropriate assessment is presented within the Report to Inform Appropriate Assessment (document reference number A5.2).

Future monitoring

3.11.1.91 No fish and shellfish monitoring to test the predictions made within the impact assessment for the construction phase is considered necessary at this stage.

3.11.2 Operational and maintenance phase

- 3.11.2.1 The impacts of the offshore operation and maintenance of Hornsea Three have been assessed on fish and shellfish ecology. The environmental impacts arising from the operation and maintenance of Hornsea Three are listed in Table 3.11 along with the maximum design scenario against which each operation and maintenance phase impact has been assessed.
- 3.11.2.2 A description of the potential effect on fish and shellfish receptors caused by each identified impact is given below.

Long term habitat loss due to presence of turbine foundations and scour/cable protection with potential effects on fish and shellfish ecology.

3.11.2.3 The presence of turbine and substation foundations and associated scour protection and cable protection for offshore cables (including cable crossings) has the potential to impact on fish and shellfish by the removal of essential habitats for survival (e.g. spawning, nursery and feeding habitats). As detailed in paragraph 3.11.1.6 et seq., shellfish species (e.g. brown crab, lobster and Nephrops) and demersal spawning fish species (e.g. sandeel and herring) with spawning grounds coinciding with the Hornsea Three fish and shellfish study area are likely to be most vulnerable to long term habitat loss as these species have specific spawning habitat requirements.

Magnitude of impact

- 3.11.2.4 The long term habitat loss due to the presence of foundations, scour protection and cable protection is estimated to be up to 4.21 km² (Table 3.11) which represents 0.36% of the area within the Hornsea Three project boundary. Comparable habitats are present and widespread within the southern North Sea fish and shellfish study area (see volume 2, chapter 2: Benthic Ecology). No long term habitat loss due to maintenance activity is expected.
- 3.11.2.5 The impact is predicted to be of a local spatial extent (i.e. within Hornsea Three), long term duration, continuous and irreversible (during the lifetime of the project). It is predicted that the impact will affect the fish and shellfish receptors directly. The magnitude is therefore considered to be minor.

Sensitivity of the receptor

- 3.11.2.6 Fish and shellfish species that are reliant upon the presence of suitable sediment/habitat for their survival are considered to be more vulnerable to change depending on the availability of habitat within the wider geographical region. The Hornsea Three fish and shellfish study area coincides with fish spawning and nursery habitats including plaice, lemon sole, common sole, dab, herring, sprat, whiting, cod, sandeel and elasmobranchs (i.e. thornback and spotted ray; Coull et al., 1998, Ellis et al., 2012; see section 3.7.2). The fish species most vulnerable to habitat loss include herring and sandeel which are demersal spawning species (i.e. eggs are laid on the seabed), as these have specific habitat requirements for spawning (i.e. gravelly sediments for herring and sandy sediments for sandeel). The main herring spawning ground in the southern North Sea fish and shellfish study area is located to the far west of Hornsea Three, off Flamborough Head and therefore will not be affected by long term habitat loss. As well as laying demersal eggs, sandeel also have specific habitat requirements throughout their juvenile and adult life history and loss of this specific type of habitat could represent an impact on this species. However, as detailed in paragraph 3.11.1.13, monitoring at other offshore wind farm sites has indicated that the presence of operational wind farm structures has not led to significant negative effects on sandeel populations in the long term.
- 3.11.2.7 The Hornsea Three fish and shellfish study area also coincides with low intensity sandeel spawning habitat and long term habitat loss will result in direct impacts on this habitat, though as detailed above (paragraph 3.11.1.13), the proportion of habitat affected within the Hornsea Three project boundary is small and this area is smaller still in the context of the known sandeel habitats (e.g. as mapped by Jensen et al., 2010; see Figure 3.22 of volume 5, annex 3.1: Fish and Shellfish Technical Report) and the potential sandeel habitats (i.e. "preferred" sediment types defined by Latto et al., 2013; see Figure 3.23 of volume 5, annex 3.1: Fish and Shellfish Technical Report) in the wider southern North Sea fish and shellfish study area.







- Hornsea Three coincides with known Nephrops spawning habitat in the southern North Sea fish and 3.11.2.8 shellfish study area and long term habitat loss is predicted to affect a small proportion of this habitat, particularly where structures are placed in deep water areas within Markham's Hole (in the east of the Hornsea Three array area) and the Outer Silver Pit (along the northern boundary of Hornsea Three). As well as affecting a relatively small proportion of *Nephrops* habitat within the Hornsea Three array area, extensive areas of *Nephrops* habitat to the north and northwest of the Hornsea Three array area (i.e. the majority of the Outer Silver Pit) will be unaffected by long term habitat loss. Brown crab and lobster spawning and nursery habitats have the potential to occur along the Hornsea Three offshore cable corridor, particularly the inshore sections, and therefore have the potential to be affected by long term habitat loss due to placement of cable protection. The proportion of brown crab and lobster spawning and overwintering habitats affected is, however, likely to be small in the context of the available habitats in this part of the southern North Sea fish and shellfish study area.
- 3.11.2.9 Most fish and shellfish receptors in the southern North Sea fish and shellfish study area are deemed to be of low vulnerability and of local to international importance within the southern North Sea fish and shellfish study area (recoverability is not applicable for this impact due to the impact occurring over the lifetime of the project). Given the widespread nature of spawning and nursery habitat in the wider southern North Sea fish and shellfish study area, the sensitivity of these receptors is therefore considered to be low.
- 3.11.2.10 Brown crab and European lobster are deemed to be of high vulnerability and of regional importance within the southern North Sea fish and shellfish study area. The sensitivity of these receptors is therefore considered to be medium.
- 3.11.2.11 Sandeel and herring are deemed to be of high vulnerability and of regional importance within the southern North Sea fish and shellfish study area. Due to the specific habitat requirement of these species, the sensitivity of these receptors is considered to be medium (although no effects of long term habitat loss are predicted for herring).

3.11.2.12 Long term habitat loss will represent a long term and continuous impact throughout the lifetime of the project. However, only a relatively small proportion of the fish and shellfish habitats in the southern North Sea fish and shellfish study area are likely to be affected.

- 3.11.2.13 Overall, it is predicted that the magnitude of the impact was deemed to be minor and therefore for those fish and shellfish receptors which have low sensitivity to this impact, the effect will be of minor adverse significance, which is not significant in EIA terms. For those species with medium sensitivity to this impact, it is also predicted that the effect will be of minor adverse significance and therefore not significant in EIA terms, for the following reasons:
 - substrates into the marine environment (i.e. reef effects; see paragraph 3.11.2.28 et seq.);
 - of habitat loss will occur outside these habitats;
 - part of the southern North Sea and Hornsea Three; and
 - For sandeel, only a small proportion of sandeel habitats will be affected by Hornsea Three, with no long term habitat loss occurring within high intensity sandeel spawning habitats.
- 3.11.2.14 For migratory fish species, due to the small scale of the impact, the large distance between Hornsea Three and SACs/SCIs, the low sensitivity and the absence of barrier effects, effects on migratory fish species (i.e. river lamprey, sea lamprey, allis shad, twaite shad and Atlantic salmon) designated as features of SACs/SCIs within the southern North Sea fish and shellfish study area (see section 3.7.5), are predicted to be of **negligible** significance, which is not significant in EIA terms.
- 3.11.2.15 Conclusions on the effect on the site integrity of European sites within the southern North Sea fish and shellfish study area are beyond the scope of this Environmental Statement. A full account of the screening and appropriate assessment is presented within the Report to Inform Appropriate Assessment (document reference number A5.2).



For brown crab and lobster, long term habitat loss effects will only occur as a result of Hornsea Three cable protection placement (i.e. a relatively small proportion of the maximum area affected), with minimal interaction with the infrastructure placed within the Hornsea Three array area. Furthermore, for these species, there is potential for positive effects as a result of the introduction of hard

For Nephrops, their key habitat within the Hornsea Three array area and offshore cable corridor covers a relatively small area within Markham's Hole and the outer Silver Pit, with extensive areas outside Hornsea Three, unaffected by Hornsea Three habitat loss effects and therefore the majority

For herring, there is no potential habitat loss interaction between the key spawning ground in this





Underwater noise as a result of operational turbines and maintenance vessel traffic resulting in potential effects on fish and shellfish receptors.

3.11.2.16 Underwater noise levels during the operational phase are predicted to be considerably lower than those of the construction phase, being limited to noise from operational turbines and maintenance vessel traffic.

Magnitude of impact

- 3.11.2.17 As detailed in Table 3.11, during the operational phase, underwater noise is predicted to occur as a result of the operation of up to 300 turbines within the Hornsea Three array area. Underwater noise from an operational turbine mainly originates from the mechanically generated vibration from the turbines which is transmitted into the sea through the structure of the support pile and foundations (volume 4, annex 3.1: Subsea Noise Technical Report; see also Madsen *et al.*, 2005; Tougaard *et al.*, 2009). The radiated levels are low and the spatial extent of the potential impact of the operational wind farm noise on marine receptors is generally estimated to be small and thus unlikely to result in any injury to fish (Wahlberg and Westerberg, 2005). Besides the sound source level, the potential for impact will also depend on the propagation environment, the receptor's hearing ability and the ambient sound levels.
- 3.11.2.18 Marine animals may perceive the radiated tonal components where these exist above the ambient noise levels, which may result in a behavioural response of the receptor or lead to a reduced detection of other sounds due to masking. Previous studies show that behavioural responses of fish are only likely at close ranges from the turbine (i.e. a few metres; Wahlberg and Westerberg, 2005). Although effects on fish are difficult to establish given the lack of information available in the scientific literature, there is indicative evidence that fish would be unlikely to show significant avoidance to the noise levels radiating from the turbine.
- 3.11.2.19 Studies of very low frequency sound have indicated that consistent deterrence from the source is only likely to occur at particle accelerations equivalent to a free-field SPL of 160 dB re 1 µPa (RMS) (Sand et al., 2001). Particle acceleration resulting from an operational wind turbine has also been measured by Sigray *et al.* (2011) with the resultant levels being considered too low to be of concern for behavioural reactions from fish. Furthermore, the particle acceleration levels measured at 10 m from the turbine were comparable with hearing thresholds. Whilst limited, the available data provides an indicator that operational wind turbines are unlikely to result in disturbance of fish except within very close proximity of the turbine structure, as postulated by Wahlberg and Westerberg (2004). Volume 4, annex 3.1: Subsea Noise Technical Report presents operational noise levels measured from a number of operational offshore wind farm projects and predicted source levels for the range of possible turbine sizes at Hornsea Three. These showed generally low levels of operational noise, with the largest 15 MW turbine predicted to have a SPL of 158.5 dB re 1 µPa @ 1 m (RMS), below the level stated by Sand et al. (2001). Any potential avoidance reactions (should they occur) would, however, be limited to a short distance from the operational turbine with the potential for acclimatisation occurring over the lifetime of the project.

- 3.11.2.20 As detailed in Table 3.11, noise would also result from surface vessels servicing the offshore wind farm, with up to 2,885 return vessel round trips per year during operation. However, noise levels reported by Malme et al. (1989) and Richardson et al. (1995) for large surface vessels indicate that physiological damage to fish and shellfish is unlikely, although the levels could be sufficient to cause local disturbance of sensitive marine fauna (e.g. clupeids such as herring and sprat) in the immediate vicinity of the vessel, depending on ambient noise levels. Considering the operational turbine noise of the offshore wind farm and any associated service vessels, the ambient noise levels within the Hornsea Three project boundary would be expected to be lower than those present in the vicinity of nearby shipping lanes.
- 3.11.2.21 The impact is predicted to be of a highly localised spatial extent (i.e. in the immediate vicinity of operational turbines and service vessels), long term duration, continuous and irreversible (during the lifetime of the project). It is predicted that the impact will affect the fish and shellfish receptors indirectly. Due to the extremely localised spatial extent, the magnitude is therefore, considered to be negligible.

Sensitivity of the receptor

- 3.11.2.22 Given the low noise levels associated with turbines, any risk of significant behavioural disturbance for fish and shellfish would be limited to the area immediately surrounding the turbine, which represents a very small proportion of the total area of Hornsea Three. A major contributor to the ambient noise is sea-state, which would be expected to increase as the turbine rotational speed increases with wind speed. Increased ambient noise may exceed the turbine noise, as has been observed by Tougaard et al. (2009) at three offshore wind farms; Middelgrunden and Vindeby in Denmark and Bockstigen-Valar in Sweden. Investigations at all three offshore wind farms resulted in no response by fish and shellfish receptors. Sensitivities of fish and shellfish receptors to underwater noise are discussed fully in paragraph 3.11.1.51 et seq.
- 3.11.2.23 Herring, sprat, cod, whiting, allis and twaite shad and European eel are considered to be of medium vulnerability, high recoverability and of regional to international importance. The sensitivity of these receptors is therefore considered to be medium.
- 3.11.2.24 All other fish and shellfish VERs within the southern North Sea fish and shellfish study area are deemed to be of low vulnerability, high recoverability and of local to international importance. The sensitivity of these receptors is therefore considered to be low.

Significance of the effect

3.11.2.25 Subsea noise resulting from turbine operation and vessel movement will represent a long term and continuous impact throughout the lifetime of the project. However, any risk of significant behavioural disturbance for fish and shellfish would be highly limited to the area around the turbine/vessel. Overall, the sensitivity of fish and shellfish receptors is low to medium and the magnitude of the impact is predicted to be negligible. The effect will, therefore, be of negligible significance, which is not significant in EIA terms.







- 3.11.2.26 Due to the highly localised scale of the impact, the large distance between Hornsea Three and SACs/SCIs and the low to medium sensitivity of receptors, effects on migratory fish species (i.e. river lamprey, sea lamprey, allis shad, twaite shad and Atlantic salmon) designated as features of SACs/SCIs within the southern North Sea fish and shellfish study area (see section 3.7.5), are predicted to be of **negligible** significance, which is not significant in EIA terms.
- 3.11.2.27 Conclusions on the effect on the site integrity of European sites within the southern North Sea fish and shellfish study area are beyond the scope of this Environmental Statement. A full account of the screening and appropriate assessment is presented within the Report to Inform Appropriate Assessment (document reference number A5.2).

Introduction of turbine foundations and scour/cable protection (hard substrates and structural complexity) leading to effects on fish and shellfish receptors by creating reef habitat.

3.11.2.28 Foundation and scour protection components of offshore wind farms can be viewed as artificial reefs, as these add hard substrate to areas typically characterised by soft, sedimentary environments. Man-made structures placed on the seabed attract many marine organisms including benthic species normally associated with hard substrates (see volume 2, chapter 2: Benthic Ecology) and therefore, may have indirect effects on fish and shellfish populations through their potential to act as artificial reefs and to bring about changes to food resources (Inger et al., 2009). Additionally, man-made structures may also have direct effects on fish through their potential to act as fish aggregation devices; significant increases in abundances of fish species such as sprat have been observed following installation of these structures (Petersen and Malm, 2006).

Magnitude of impact

- 3.11.2.29 As detailed in Table 3.11, up to 5,470,308 m² of new hard substrate habitat will be created in Hornsea Three as a result of the installation of GBFs, associated scour protection and cable protection for array, substation interconnector and export cables, including cable and pipeline crossings.
- 3.11.2.30 The impact is predicted to be of local spatial extent (i.e. within Hornsea Three), long term duration, continuous and irreversible (during the lifetime of the project). It is predicted that the impact has the potential to affect fish and shellfish receptors both directly and indirectly. The magnitude is therefore, considered to be minor.

Sensitivity of the receptor

3.11.2.31 Hard substrate habitat created by the introduction of turbine foundations and scour/cable protection are likely to be primarily colonised within hours or days after construction by demersal and semi-pelagic fish species (Andersson, 2011). Continued colonisation has been seen for a number of years after the initial construction, until a stratified recolonised population is formed (Krone et al., 2013). Fish aggregate from the surrounding areas, attracted by feeding opportunities or the prospect of encountering other individuals which may increase the carrying capacity of the area (Andersson and Öhman, 2010; Bohnsack, 1989).

- seabed) will determine the number of new species found on the introduced vertical hard surface and associated scour protection. When placed on an area of seabed which is already characterised by rocky substrates, few species will be added to the area, but the increase in total hard substrate could sustain higher abundance (Andersson and Öhman, 2010). Conversely, when placed on a soft seabed, most of the colonising fish will be normally associated with rocky (or other hard bottom) habitats, thus the overall diversity of the area may increase (Andersson et al., 2009). A new baseline species assemblage will be formed via recolonisation and the original soft-bottom population will be displaced (Desprez, 2000). This was observed in studies by Leonhard et al. (Danish Energy Agency, 2012) at the Horns Rev offshore wind farm, and Bergström et al. (2013) at the Lillgrund offshore wind farm, where an increase in fish species associated with reefs, such as goldsinny wrasse Ctenolabrus rupestris, lumpsucker Cycloplerus lumpus and eelpout Zoarces viviparous, and a decrease in the original sandy-bottom fish population, were reported.
- 3.11.2.33 The longest monitoring programme conducted to date at the Lillgrund offshore wind farm in the Öresund Strait in southern Sweden, showed no overall increase in fish numbers, although redistribution towards the foundations within the offshore wind farm area was noticed for some species (i.e. cod, eel and eelpout; Andersson, 2011). More species were recorded after construction than before, which is consistent with the hypothesis that localised increases in biodiversity may occur following the introduction of hard substrates in a soft sediment environment. Overall, results from earlier studies reported in the scientific literature did not provide robust data (e.g. some were visual observations with no quantitative data) that could be generalised to the effects of artificial structures on fish abundance in offshore wind farm areas (Wilhelmsson *et al.*, 2010). More recent papers are, however, beginning to assess population changes and observations of recolonisation in a more quantitative manner (Krone et al., 2013).



3.11.2.32 The dominant natural substrate character of the construction area (e.g. soft sediment or hard rocky





- 3.11.2.34 There is uncertainty as to whether artificial reefs facilitate recruitment in the local population, or whether the effects are simply a result of concentrating biomass from surrounding areas (Inger *et al.*, 2009). Linley et al. (2007) concluded that finfish species were likely to have a neutral to positive likelihood of benefitting, which is supported by evidence demonstrating that abundance of fish can be greater within the vicinity of wind turbine foundations than in the surrounding areas, although species richness and diversity show little difference (Wilhelmsson et al., 2006a; Inger et al., 2009). A number of studies on the effects of vertical structures and offshore wind farm structures on fish and benthic assemblages have been undertaken in the Baltic Sea (Wilhelmsson et al., 2006a; 2006b). These studies have shown evidence of increased abundances of small demersal fish species (including gobies Gobidae, and goldsinny wrasse) in the vicinity of structures, most likely due to the increase in abundance of epifaunal communities which increase the structural complexity of the habitat (e.g. mussels and barnacles Cirripedia spp.). It was speculated that in true marine environments (e.g. the North Sea), offshore wind farms may enhance local species richness and diversity, with small demersal species such as gobies providing prey items for larger, commercially important species including cod (which have been recorded aggregating around vertical steel constructions in the North Sea; Wilhelmsson et al., 2006a). Monitoring of fish populations in the vicinity of an offshore wind farm off the coast of the Netherlands indicated that the offshore wind farm acted as a refuge for at least part of the cod population (Lindeboom et al., 2011; Winter et al., 2010).
- 3.11.2.35 In contrast, post construction fisheries surveys conducted in line with the FEPA licence requirements for the Barrow and North Hoyle offshore wind farms, found no evidence of fish abundance across these sites being affected, either positively or negatively, by the presence of the offshore wind farms (Cefas, 2009; BOWind, 2008) therefore suggesting that any effects, if seen, are likely to be highly localised.
- 3.11.2.36 It is likely that the greatest potential for positive effects exists for crustacean species, such as crab and lobster, due to expansion of their natural habitats (Linley et al., 2007) and the creation of additional refuge areas. Where foundations and scour protection are placed within areas of sandy and coarse sediments, this will represent novel habitat and new potential sources of food in these areas and could potentially extend the habitat range of some shellfish species. Post-construction monitoring surveys at the Horns Rev offshore wind farm noted that the hard substrates were used as a hatchery or nursery grounds for several species, and was particularly successful for brown crab. They concluded that larvae and juveniles rapidly invade the hard substrates from the breeding areas (BioConsult, 2006). As both crab and lobster are commercially exploited within the Hornsea Three fish and shellfish study area, particularly along nearshore sections of the Hornsea Three offshore cable corridor, there is potential for benefits to the fisheries, depending on the materials used in construction of the offshore wind farm.

- 3.11.2.37 Other shellfish species, such as the blue mussel Mytilus edulis, have the potential for great expansion of their normal habitat due to increased hard substrate in areas of sandy habitat. Krone et al., (2013) coined the term 'mytilusation' to describe this mass biofouling process recorded at a platform in the German Bight, North Sea. It was found that over a three year period, almost the entire vertical surface of area of the platform piles had been colonised by three key species blue mussel, the amphipod Jassa spp. and anthozoans (mainly *Metridium senile*). These three species were observed to occur in depth-dependent bands, attracting pelagic fish species such as horse mackerel Trachurus trachurus and demersal pouting Trisopterus luscus in great numbers. Layers of shell detritus were visible at the base of the foundations due to the mussel populations above and both velvet swimming crab and brown crabs were recorded here. These species were not typical of baseline species assemblage, providing further evidence of localised changes in fish and shellfish assemblages in the vicinity of foundation structures.
- 3.11.2.38 The colonisation of new habitats may potentially lead to the introduction of non-indigenous and invasive species (see volume 2, chapter 2: Benthic Ecology for detailed discussion). With respect to fish and shellfish populations, this may have indirect adverse effects on shellfish populations as a result of competition. However, no non- indigenous species were identified as present in the area during surveys across the former Hornsea Zone and some of the more common non-indigenous species that are now found in the waters of the UK such as the Chinese mitten crab Eriocheir sinensis prefer more estuarine conditions and more sheltered, lower energy environments. There is little evidence of adverse effects resulting from colonisation of other offshore wind farms by non-indigenous species; the post construction monitoring report for the Barrow offshore wind farm demonstrated no evidence of invasive or alien species on or around the monopiles (EMU, 2008a), and a similar study of the Kentish Flats monopiles only identified slipper limpet Crepidula fornicata (EMU, 2008b). Potential negative effects of the introduction of non-indigenous species are discussed in detail in volume 2, chapter 2: Benthic Ecology.
- 3.11.2.39 Shellfish receptors in the southern North Sea fish and shellfish study area are deemed to be of medium vulnerability and of local to regional value in the southern North Sea fish and shellfish study area (recoverability is not relevant to this impact). The sensitivity of the receptor is therefore considered to be medium.
- 3.11.2.40 Fish receptors in the southern North Sea fish and shellfish study area are deemed to be of low vulnerability and local to international value in the southern North Sea fish and shellfish study area (recoverability is not relevant to this impact). The sensitivity of the receptors is therefore considered to be low.

3.11.2.41 There is some uncertainty associated with the likely effects of introduction of hard substrates into the marine environment on fish and shellfish VERs. Fish populations are unlikely to show noticeable benefits as a result of this impact, though there is evidence that shellfish populations (particularly brown crab and lobster) would benefit from the introduction of hard substrates. Overall, the sensitivity of fish and shellfish receptors is low to medium and the magnitude of the impact is deemed to be minor. The effect will, therefore, be of **minor** beneficial significance, which is not significant in EIA terms.







- 3.11.2.42 Due to the localised scale of the impact, the large distance between Hornsea Three and SACs/SCIs and the low sensitivity of receptors, effects on migratory fish species (i.e. river lamprey, sea lamprey, allis shad, twaite shad and Atlantic salmon) designated as features of SACs/SCIs within the southern North Sea fish and shellfish study area (see section 3.7.5), are predicted to be of **negligible** significance, which is not significant in EIA terms.
- 3.11.2.43 Conclusions on the effect on the site integrity of European sites within the southern North Sea fish and shellfish study area are beyond the scope of this Environmental Statement. A full account of the screening and appropriate assessment is presented within the Report to Inform Appropriate Assessment (document reference number A5.2).

Electromagnetic fields (EMF) emitted by array and export cables during the operational phase causing behavioural responses in fish and shellfish receptors.

3.11.2.44 EMF will result from the installation of array, substation interconnector and export cables, with the potential for both AC and DC cables to be installed, depending on the design of the offshore transmission infrastructure (see Table 3.11). The transport of electricity through subsea power cables has the potential to emit a localised EMF which could potentially affect the sensory mechanisms of some species of fish and shellfish, particularly electrosensitive species (including elasmobranchs) and migratory fish species (CMACS, 2003).

Magnitude of impact

3.11.2.45 EMF comprise both the electric (E) fields, measured in volts per metre (V/m), and the magnetic (B) fields, measured in tesla (T). Background measurements of the magnetic field are approximately 50 µT in the North Sea, and the naturally occurring electric field in the North Sea is approximately 25 µV/m (Tasker et al., 2010). It is common practice to block the direct electrical field (E) using conductive sheathing, meaning that the EMFs that are emitted into the marine environment are the magnetic field (B) and the resultant induced electrical field (iE). A key misconception in the understanding of the effects of EMF has been the assertion that cable burial will mitigate iE and B field effects and that there will be no externally detectable electric fields generated by industry standard subsea power cables. The conclusion of the COWRIE EMF study (Gill *et al.*, 2005) and subsequent clarification in the Phase 2 COWRIE EMF report (Gill *et al.*, 2009) highlights the fact that it is impractical to assume that cables can be buried at depths that will reduce the magnitude of the B field, and hence the sediment-sea water interface iE field, is below that at which these fields could be detected by certain marine organisms on or close to the seabed.

- 3.11.2.46 A variety of design and installation factors affect EMF levels in the vicinity of the cable. These include current flow, distance between cables, cable orientation relative to the earth's magnetic field (DC only), cable insulation, number of conductors, configuration of cable and burial depth. Clear differences between AC and DC systems are apparent: the flow of electricity in an AC cable changes direction (as per the frequency of the AC transmission) and creates a constantly varying electric field in the surrounding marine environment (Huang, 2005). Conversely, DC cables transmit energy in one direction creating a static electric and magnetic field. Average magnetic fields of DC cables are also higher than those of equivalent AC cables (Table 3.21).
- 3.11.2.47 Induced electric fields emitted from AC and DC cables are not directly comparable, though modelling studies have shown average iE fields from submarine DC cables of 194 µV/m at 0 m horizontal distance from the cable (assuming cable burial to 1 m below seabed and a 5 knot current), with field strength decreasing with horizontal and vertical distance from the cable. As fish and other mobile marine organisms also cause movement of electrical charges even in still water, the movement of a fish at five knots would also experience a similar electrical field. The modelling of induced electrical fields for AC cables requires consideration of the size of an organism and its distance from the cable. Modelling of induced electrical fields in a small shark of 150 cm length, swimming 0.6 m above and parallel to a 60 Hz AC cable buried to 1 m produced a maximum iE field strength of 765 µV/m Normandeau et al., 2011). Other orientations will result in lower values of induced electric fields. Ultimately, the effects would depend on site and project specific factors related to both the magnitude of EMFs and the ecology of local populations including spatial, temporal patterns of habitat use.
- 3.11.2.48 The strength of the magnetic field (and consequently, induced electrical fields) decreases rapidly horizontally and vertically with distance from source. Modelling studies have indicated that the range of the field is in the order of 10 m each side of the cable (assuming 1 m burial) (see Table 3.23; Normandeau et al., 2011).

Table 3.21: Average magnetic fields (µT) generated for AC and DC export cables at horizontal distances from the cable (assuming cable burial to a depth of 1 m; source; modified from Normandeau et al., 2011).

Distance above	Magnetic field (µT) measured at horizontal distance from cable					
seabed (m)	0 m AC	0 m DC	4 m AC	4 m DC	10 m AC	10 m DC
0	7.85	78.27	1.47	5.97	0.22	1.02
5	0.35	2.73	0.29	1.92	0.14	0.75
10	0.13	0.83	0.12	0.74	0.08	0.46







3.11.2.49 The impact is predicted to be of local spatial extent (i.e. restricted to within Hornsea Three, long term duration (i.e. the lifetime of the project), continuous and irreversible (during the lifetime of the project). It is predicted that the impact has the potential to affect both fish and shellfish receptors both directly. The magnitude is therefore, considered to be minor.

Sensitivity of the receptor

- 3.11.2.50 Molluscs, crustaceans and fish (particularly elasmobranchs) are able to detect applied or modified magnetic fields. Species for which there is evidence of a response to E and B fields include elasmobranchs (sharks, skates and rays), river lamprey, sea lamprey, cod (E field only), European eel, plaice and Atlantic salmon (Gill et al., 2005). Data on the use that marine species make of these capabilities is limited, although it can be inferred that the life functions supported by an electric sense may include detection of prey, predators or conspecifics to assist with feeding, predator avoidance, and social or reproductive behaviours. Life functions supported by a magnetic sense may include orientation, homing, and navigation to assist with long or short-range migrations or movements (Gill et al., 2005; Normandeau et al., 2011). Therefore, the EMF emitted by subsea cables may interfere with these functions in areas where the cable EMF levels are detectable by the organism, causing expenditure of energy moving to areas which may not be suitable for finding either prey species or members of the same species, or expenditure of energy to moving away from areas where predators are mistakenly located.
- 3.11.2.51 Crustacea, including lobster and crab, have been shown to demonstrate a response to B fields, with the Caribbean spiny lobster Panulirus argus shown to use a magnetic map for navigation (Boles and Lohmann, 2003). However, it is uncertain if other crustaceans including commercially important brown crab and European lobster are able to respond to magnetic fields in this way. Limited research undertaken with the European lobster found no neurological response to magnetic field strengths considerably higher than those expected directly over an average buried power cable (Normandeau et al., 2011; Ueno et al., 1986). Indirect evidence from post construction monitoring programmes undertaken in operational offshore wind farms do not suggest that the distribution of potentially magnetically sensitive species of crustaceans or molluscs have been affected by the presence of submarine power cables and associated magnetic fields. However, it should be noted that there have been no shellfish specific EMF monitoring programmes.
- 3.11.2.52 Elasmobranchs (i.e. sharks, skates and rays) are known to be the most electro-receptive of all fish. These species possess specialised electro-receptors which enable them to detect very weak voltage gradients (down to 0.5 µV/m) in the environment naturally emitted from their prey (Gill et al., 2005). Both attraction and repulsion reactions to E-fields have been observed in elasmobranch species. Spurdog, one of the elasmobranch species known to occur within the southern North Sea fish and shellfish study area, though at low abundances, avoided electrical fields at 10 µV/cm (Gill and Taylor, 2001). Gill and Taylor (2001) found limited laboratory based evidence that the lesser spotted dogfish avoids DC E-fields at emission intensities similar to those predicted from offshore wind farm AC cables (i.e. 10 µV/cm), but was attracted to DC emissions at levels similar to those emanating from their prey (i.e. 0.1 µV/cm at 10 cm from the source). A COWRIE-sponsored mesocosm study demonstrated that the lesser spotted dogfish and thornback ray were able to respond to EMF of the type and intensity associated with subsea cables; the responses of some ray individuals suggested a greater searching effort when the cables were switched on. However, the responses were not predictable and did not always occur (Gill et al., 2009). The offshore areas of the Hornsea Three fish and shellfish study area (i.e. where most of the electrical cabling will be installed) was not found to be of particular importance for elasmobranch species, with only very low abundances of these species recorded in these areas (e.g. in the vicinity of the Hornsea Three array area) during surveys across the former Hornsea Zone. Inshore areas were more important, particularly for thornback and spotted ray where records of spawning were recorded (McCully et al., 2013; see Table 3.9).
- 3.11.2.53 Another concern with EMF is the potential for interference with the navigation of sensitive migratory species. Lampreys possess specialised ampullary electroreceptors that are sensitive to weak, low frequency electric fields (Bodznick and Northcutt, 1981; Bodznick and Preston, 1983), but information regarding what use they make of the electric sense is limited. Chung-Davidson et al. (2008) found that weak electric fields may play a role in the reproduction of sea lamprey and it was suggested that electrical stimuli mediate different behaviours in feeding-stage and spawning-stage individuals. This study (Chung-Davidson et al, 2008) showed that migration behaviour of sea lamprey was affected (i.e. adults did not move) when stimulated with electrical fields of intensities of between 2.5 and 100 mV/m, with normal behaviour observed at electrical field intensities higher and lower than this range. These levels were considerably higher than modelled induced electrical fields expected from DC or AC subsea cables (i.e. 0.194 and 0.765 mV/m, respectively; see paragraph 3.11.2.46).







- 3.11.2.54 Atlantic salmon and European eel have both been found to possess magnetic material of a size suitable for magnetoreception, and these species can use the earth's magnetic field for orientation and direction finding during migration (Gill and Bartlett, 2010). Mark and recapture experiments undertaken at the operational offshore wind farm of Nysted showed that eel did cross the export cable (Hvidt *et al.*, 2003) but studies on European eel in the Baltic Sea have highlighted some limited effects of subsea cables. The swimming speed during migration was shown to change in the short term (tens of minutes) with exposure to AC electric subsea cables, even though the overall direction remained unaffected (Westerberg and Langenfelt, 2008). The authors concluded that any delaying effect (i.e. on average 40 minutes) would not be likely to influence fitness in a 7,000 km migration. Research in Sweden on the effects of a HVDC cable on the migration patterns of a range of fish species, including salmonids, failed to find any effect (Westerberg et al., 2007; Wilhelmsson et al., 2010).
- 3.11.2.55 Woodruff *et al.* (2012) undertook a study on the effects of EMF on representative fish and shellfish species. Species were chosen for the laboratory tests based on their ecology, commercial value and potential to encounter EMF in their natural habitat and included: juvenile coho salmon Oncorhynchus kisutch, Atlantic halibut Hippoglossus hippoglossus, California halibut Paralicthys californicus, rainbow trout Oncorhynchus mykiss, and Dungeness crab Metacarcinus magister (Woodruff et al., 2012). Throughout the laboratory tests, these species were subjected to a range of EMF intensities which may be encountered under field conditions in order to observe any effects on development, physiology or behaviour. Woodruff et al. (2012) summarised that few statistically significant effects were observed over all laboratory tests from preliminary results and that replication of these tests was needed to confirm the negligible effects of EMF on these species.
- 3.11.2.56 The review by Gill and Bartlett (2010) highlights the mixed results from the few studies that have been reported and that there is no clear evidence as to what, if any, the overall effect of EMFs on migration and movement behaviour of these species is likely to be. It concludes that EMFs from subsea cables and cabling orientation may interact with migratory eel (and perhaps salmonids) if their migration route takes them over the cables, particularly in shallow waters (less than 20 m) where there is a greater probability of encounter with the high voltage cables coming ashore. Current understanding suggests that where a migration route is parallel to the EMF source there is likely to be no influence on the direction of migration (Öhman et al., 2007), whereas there may be a limited effect (i.e. reduced swimming speed in immediate vicinity of cables) on eel migratory routes for cables that are either at right or oblique angles to the migration route (Westerberg and Langenfelt, 2008). Effects on fish migration may therefore be expected in the inshore section of the Hornsea Three offshore cable corridor, should this coastal route be used by migratory species, although as discussed above any such effects are likely to be short lived and affecting only a small area of habitat within metres of the buried cable.
- 3.11.2.57 Elasmobranch species are deemed to be of medium vulnerability and local importance in the southern North Sea fish and shellfish study area and therefore are considered to have low sensitivity.

- 3.11.2.58 Migratory fish species are deemed to be of medium vulnerability and regional to international importance in the southern North Sea fish and shellfish study area and therefore are considered to have low to medium sensitivity, although effects will be largely limited to coastal areas close to the Hornsea Three offshore cable corridor landfall.
- 3.11.2.59 All other fish and shellfish receptors are deemed to be of low vulnerability and are of local to regional importance in the southern North Sea fish and shellfish study area. The sensitivity of these receptors is therefore, considered to be low.

- 3.11.2.60 EMF from Hornsea Three electrical cables will represent a long term and continuous impact throughout the lifetime of the project. However, effects will be highly localised, affecting a relatively small proportion of the fish and shellfish habitats in the southern North Sea fish and shellfish study area, i.e. within metres of the cables. Overall, the sensitivity of fish and shellfish (excluding migratory fish species) is low and the magnitude of the impact is deemed to be minor. The effect will, therefore, be of minor adverse significance, which is not significant in EIA terms.
- 3.11.2.61 For migratory fish species, due to the small scale of the impact, the large distance between Hornsea Three and SACs/SCIs, the low to medium sensitivity and the absence of barrier effects, effects on migratory fish species (i.e. river lamprey, sea lamprey, allis shad, twaite shad and Atlantic salmon) designated as features of SACs/SCIs within the southern North Sea fish and shellfish study area (see section 1.7.5), are predicted to be of **minor** adverse significance, which is not significant in EIA terms.
- 3.11.2.62 Conclusions on the effect on the site integrity of European sites within the southern North Sea fish and shellfish study area are beyond the scope of this Environmental Statement. A full account of the screening and appropriate assessment is presented within the Report to Inform Appropriate Assessment (document reference number A5.2).





Hornsea 3 Offshore Wind Farm

> Temporary habitat loss and disturbance from maintenance operations (e.g. jack up operations and cable reburial).

3.11.2.63 Temporary habitat loss/disturbance is likely to occur during the operational phase of Hornsea Three as a result of spud-can leg impacts from maintenance operations including jack-up operations and cable reburial works (where necessary). The impacts associated with these operations are likely to be similar in nature to those associated with the construction phase (see paragraphs 3.11.1.2 et seq.).

Magnitude of impact

- 3.11.2.64 Maintenance operations (i.e. jack up operations and cable reburial and repair) will lead to temporary habitat loss/disturbance of up to 9,770,400 m² (Table 3.11) over the entire design lifetime of Hornsea Three (i.e. 35 years). This represents approximately 0.8% of the Hornsea Three array area and offshore cable corridor. Impacts will be limited to the immediate area around the turbine foundations, where spudcan legs will come into contact with the seabed. Similarly, subtidal cable reburial/repair works (if and when necessary) will affect habitats in the immediate vicinity of cable reburial operations. These maintenance operations will represent intermittent occurrences throughout the lifetime of the project, with only a small proportion of the total area of temporary habitat loss/disturbance being affected at any one time.
- 3.11.2.65 The impact is predicted to be of local spatial extent (i.e. within Hornsea Three), short term duration, intermittent and reversible. It is predicted that the impact has the potential to affect fish and shellfish receptors both directly. The magnitude is therefore, considered to be negligible.

Sensitivity of the receptor

- 3.11.2.66 Sensitivity of receptors to temporary habitat loss/disturbance is discussed in detail in paragraph 3.11.1.6 et seq. The receptors affected by this impact during the operational phase would be largely restricted to those within the Hornsea Three project boundary, i.e. within the Hornsea Three array area, in the immediate vicinity of offshore HVAC booster substations on the Hornsea Three offshore cable corridor and, if cable reburial is required, at discrete sections of the Hornsea Three offshore cable corridor. The species most likely to be affected are demersal fish species and shellfish species whose life strategies are strongly connected to the use of the sea bed for shelter (i.e. through burrowing) or for reproduction (e.g. herring and sandeel spawn eggs onto the seabed).
- 3.11.2.67 Most fish and shellfish receptors in the southern North Sea fish and shellfish study area are deemed to be of low vulnerability, high recoverability and of local to international importance within the southern North Sea fish and shellfish study area. The sensitivity of these receptors is therefore considered to be low.
- 3.11.2.68 Brown crab, European lobster and *Nephrops* are deemed to be of high vulnerability, medium to high recoverability and of regional importance within the southern North Sea fish and shellfish study area. The sensitivity of these receptors is therefore considered to be medium.

3.11.2.69 Sandeel and herring are deemed to be of high vulnerability, medium recoverability and of regional importance within the southern North Sea fish and shellfish study area. The sensitivity of these receptors is therefore considered to be medium.

Significance of the effect

- 3.11.2.70 Temporary habitat loss as a result of maintenance operations during the lifetime of Hornsea Three is predicted to affect a very small proportion of fish and shellfish habitats within the Hornsea Three fish and shellfish study area, with limited effects on fish and shellfish VERs. Overall, the sensitivity of fish and shellfish is considered to be low to medium and the magnitude of the impact is deemed to be negligible. The effect will, therefore, be of **negligible** significance, which is not significant in EIA terms.
- 3.11.2.71 For migratory fish species, due to the small scale of the impact, the large distance between Hornsea Three and SACs/SCIs, the low sensitivity and the absence of barrier effects, effects on migratory fish species (i.e. river lamprey, sea lamprey, allis shad, twaite shad and Atlantic salmon) designated as features of SACs/SCIs within the southern North Sea fish and shellfish study area (see section 3.7.5), are predicted to be of **negligible** significance, which is not significant in EIA terms.
- 3.11.2.72 Conclusions on the effect on the site integrity of European sites within the southern North Sea fish and shellfish study area are beyond the scope of this Environmental Statement. A full account of the screening and appropriate assessment is presented within the Report to Inform Appropriate Assessment (document reference number A5.2).

Accidental release of pollutants (e.g. from accidental spillage/leakage) may affect fish and shellfish.

3.11.2.73 Accidental spillage of chemicals and substances from vessels used in maintenance activities, from offshore fuel storage tanks and from the turbines and offshore substations themselves may impact on fish and shellfish, resulting in behavioural effects such as displacement from affected areas and prevention of spawning. Chemical spills may also have sub-lethal to lethal effects dependent on the life stage of the organism, exposure level and the level of toxicity.

Magnitude of impact

3.11.2.74 The magnitude of the impact is entirely dependent on the nature of the pollution incident but it is recognised that the potential for accidental loss is generally limited due to the small inventories contained on the installations (DECC, 2011). Any spill or leak within Hornsea Three would be subject to immediate dilution and rapid dispersal.







- 3.11.2.75 A typical turbine (nominal output 7 MW) within Hornsea Three will also contain components which will require lubricants and hydraulic oils in order to operate (see Table 3.11). However, the nacelle, tower and hub of the turbines will be designed to retain any leaks should any occur. With respect to leachate from anodes, dissolved zinc from anodes is toxic to marine life at low concentrations; the Environmental Quality Standard (EQS) is 40 µg/l (annual mean value), but no such EQS currently exists for aluminium. The concentrations of zinc and aluminium released into the marine environment from sacrificial anodes are likely to be minimal and well below the EQS for zinc.
- 3.11.2.76 A potential for accidental spills will also occur as a result of the 2,885 round trips to port per year by maintenance and operational vessels and up to 4,671 round trips by helicopter per year over the 35 year design life of the project (Table 3.11). However, as the majority of these vessels will be crew/supply vessels and helicopters, these will be typically small and will therefore be carrying only limited amounts of potential contaminants. Although larger operational and maintenance vessels may contain larger quantities of potential pollutants (e.g. jack up vessels) such as diesel oil, movements of these vessels will be far fewer in comparison to smaller vessels. Throughout the operational phase there will be the requirement to store fuel offshore for the purposes of refuelling crew transfer vessels and/or helicopters, with this storage expected to be placed on offshore accommodation platforms (see Table 3.11).
- 3.11.2.77 An impact upon fish and shellfish receptors would only be realised if an incident occurs where the fuel is accidentally released. Historically, the number of accidental pollution incidents in the southern North Sea fish and shellfish study area is low, particularly considering the large amount of industrial and commercial marine users. Given the designed-in mitigation (Table 3.16) which is proposed for the operation and maintenance phase (i.e. a PEMMP and Marine Pollution Contingency Plan; MPCP), it is considered that the likelihood of accidental release is extremely low.
- 3.11.2.78 The impact is predicted to be of local to regional spatial extent, short term duration, intermittent and reversible. It is predicted that the impact will affect the receptor directly and indirectly, though due to the implementation of appropriate control measures during the operational phase, the risk of a spill occurring is extremely low. The magnitude is therefore, considered to be negligible.

Sensitivity of the receptor

3.11.2.79 The sensitivity of the receptors will vary depending on a range of factors including species and life stage (see paragraph 3.11.1.83 *et seq.*), with adult fish less likely to be affected by marine pollution, due to their increased mobility, compared to fish eggs, larvae, juveniles and shellfish species. Any such pollution events will therefore have varying levels of effect dependent on the species present and pollutants involved. However, as fuel and oil spills are likely to be dispersed on the surface, effects on fish and shellfish receptors are likely to be limited.

3.11.2.80 The fish and shellfish receptors within the southern North Sea fish and shellfish study area are considered to be of low to medium vulnerability, high recoverability and local to international importance in the southern North Sea fish and shellfish study area. The sensitivity of the receptor is therefore, considered to be low to medium.

Significance of the effect

- 3.11.2.81 Overall, the sensitivity of fish and shellfish receptors is low to medium and the magnitude of the impact is deemed to be negligible, with a low likelihood of a pollution event occurring due to the implementation of the control measures during the operational phase (see Table 3.16). The effect will, therefore, be of negligible significance, which is not significant in EIA terms.
- 3.11.2.82 Due to the small scale of the impact, the large distance between Hornsea Three and SACs/SCIs and the low to medium sensitivity of receptors, effects on migratory fish species (i.e. river lamprey, sea lamprey, allis shad, twaite shad and Atlantic salmon) designated as features of SACs/SCIs within the southern North Sea fish and shellfish study area (see section 3.7.5), are predicted to be of negligible significance, which is not significant in EIA terms.
- 3.11.2.83 Conclusions on the effect on the site integrity of European sites within the southern North Sea fish and shellfish study area are beyond the scope of this Environmental Statement. A full account of the screening and appropriate assessment is presented within the Report to Inform Appropriate Assessment (document reference number A5.2).

Potentially reduced fishing pressure within the Hornsea Three array area offering some protection and possible local enhancement within the Hornsea Three array area and potentially increased fishing pressure outside the Hornsea Three array area.

3.11.2.84 During the Hornsea Three operational phase, the intensity of fishing activities (including trawling and potting) may be reduced within the Hornsea Three array area and on the offshore cable corridor in the vicinity of offshore HVAC booster substations. This has the potential to enhance fish and shellfish populations by providing refuge from fishing activities for certain species targeted by commercial fisheries in the southern North Sea fish and shellfish study area.

Magnitude of impact

3.11.2.85 Fishing activity may be reduced within Hornsea Three as a result of 500 m operational safety zones around offshore substations and as a result of the physical presence of the infrastructure within the Hornsea Three array area. The maximum design scenario for reduced fishing pressure in the Hornsea Three array area assumes no fishing restrictions or safety zones enforced around the turbines or the Hornsea Three offshore cable corridor during the design life of Hornsea Three (see Table 3.11). It is assumed, however, that for logistical and safety reasons, trawling activity may potentially be reduced within Hornsea Three. However, the extent to which this additional reduction will take place, outside the enforced 500 m operational safety zones around offshore substations, is not possible to quantify.







- 3.11.2.86 Other scenarios will result in greater exclusions of fishing activity within the Hornsea Three array area, up to a scenario of exclusion of all fishing activity within the Hornsea Three array area (i.e. the maximum design scenario assessed in volume 2, chapter 6: Commercial Fisheries). These scenarios would result in a less adverse scenario (i.e. greater benefit) to fish and shellfish than the minimal exclusion scenario assessed here.
- 3.11.2.87 The impact is predicted to be of a local spatial extent (within the Hornsea Three array area), long term duration, continuous and irreversible (during the lifetime of the project). It is predicted that the impact will affect the fish and shellfish receptors directly. The magnitude is therefore considered to be minor.
- 3.11.2.88 A reduction in fishing pressure within the Hornsea Three array area may increase fishing pressure in areas adjacent to Hornsea Three. However it is expected that any increase in fishing activity in areas adjacent to the Hornsea Three array area would have a localised effect on fish populations in the southern North Sea fish and shellfish study area, with any population level effects minimised by fisheries management measures (e.g. quotas, days at sea etc.).
- 3.11.2.89 The impact is predicted to be of a local spatial extent (i.e. adjacent Hornsea Three array area), long term duration, continuous and irreversible (during the lifetime of the project). It is predicted that the impact will affect the fish and shellfish receptors directly. The magnitude is therefore considered to be negligible.

Sensitivity of the receptor

- 3.11.2.90 A range of species are targeted by commercial fisheries in the region including many of the fish and shellfish VERs identified in the Hornsea Three fish and shellfish study area (e.g. plaice, sole, cod, whiting, herring, *Nephrops*, brown crab and lobster; Table 3.10). These species are likely to observe the greatest benefit from a reduction in fishing effort within the Hornsea Three array area, although non-target fish caught as by-catch are also likely to benefit due to a reduction in fishing mortality.
- 3.11.2.91 The habitat protected from trawling may also become a refuge for young and spawning fish, thus providing benefits to the fish populations beyond the immediate exclusion area (Byrne Ó Cléirigh et al., 2000). However, many of the commercially important species in the area are highly mobile and therefore may not significantly benefit from a reduction in fishing pressure. Fishing pressure may be displaced from Hornsea Three to neighbouring areas, which these commercially important species also inhabit (Rodmell and Johnson, 2003). Sandeel may benefit from a reduction in fishing activities within the Hornsea Three array area due to the site fidelity and specific habitat requirements of this species which are present within some parts of the Hornsea Three array area (Holland *et al.*, 2005). However, beneficial effects on sandeel populations within offshore wind farm sites (due to fisheries exclusion) has not been detected in long term monitoring studies (van Deurs et al., 2012).
- 3.11.2.92 Trawling can damage the seabed and its marine life (Hart *et al.*, 2004). Therefore, the potential reduction in trawl fishing within Hornsea Three may benefit shellfish communities that were historically disturbed by trawling activity (Byrne Ó Cléirigh et al., 2000).

- 3.11.2.93 Fish and shellfish receptors are deemed to be of low vulnerability, high recoverability and of local to international importance within the southern North Sea fish and shellfish study area. The sensitivity of these receptors is therefore considered to be low.
- 3.11.2.94 Receptors likely to be affected by an increase in fishing pressure outside the Hornsea Three array area include those demersal fish species targeted by commercial fisheries occurring within Hornsea Three, (e.g. plaice, sole and Nephrops). It would not be expected that any changes in fishing activities in this area (should these effects occur at all) would lead to changes in populations of these species in the southern North Sea fish and shellfish study area.
- 3.11.2.95 Fish and shellfish receptors in the southern North Sea fish and shellfish study area are deemed to be insensitive to this impact and of local to international importance in the southern North Sea fish and shellfish study area. The sensitivity of these receptors is therefore, considered to be negligible.

Significance of the effect

- 3.11.2.96 There is considerable uncertainty associated with the potential benefits to fish and shellfish populations as a result of the potential reduction of fishing activities within the Hornsea Three array area due to the mobility of most of the receptors identified. Potential benefits are most likely to be realised by species with limited mobility and specific habitat requirement (e.g. sandeel, Nephrops and other crustaceans). Overall, the sensitivity of fish and shellfish receptors to potential reduction in fishing pressure is considered to be low and the magnitude of the impact is deemed to be minor. The effect will therefore be of minor beneficial significance, which is not significant in EIA terms.
- 3.11.2.97 Limited displacement of fishing activity within the Hornsea Three array area may lead to increases in fishing activity outside the Hornsea Three array area. The extent to which commercial fisheries will be displaced will have a limited effect on fish and shellfish populations in the southern North Sea fish and shellfish study area, with fish and shellfish receptors not likely to be sensitive to this change in fishing activity. Overall, the sensitivity of fish and shellfish receptors to displacement of fishing activity from the Hornsea Three array area is considered to be negligible and the magnitude of the impact is deemed to be negligible. The effect will therefore be of **negligible** significance, which is not significant in EIA terms.
- 3.11.2.98 Due to the localised scale of the impact, the large distance between Hornsea Three and SACs/SCIs and the low sensitivity of receptors, effects on migratory fish species (i.e. river lamprey, sea lamprey, allis shad, twaite shad and Atlantic salmon) designated as features of SACs/SCIs within the southern North Sea fish and shellfish study area (see section 3.7.5), are predicted to be of negligible significance, which is not significant in EIA terms.
- 3.11.2.99 Conclusions on the effect on the site integrity of European sites within the southern North Sea fish and shellfish study area are beyond the scope of this Environmental Statement. A full account of the screening and appropriate assessment is presented within the Report to Inform Appropriate Assessment (document reference number A5.2).







Future monitoring

3.11.2.100 No fish and shellfish monitoring to test the predictions made within the impact assessment for the operation and maintenance phase is considered necessary at this stage.

3.11.3 Decommissioning phase

- 3.11.3.1 The impacts of the offshore decommissioning of Hornsea Three have been assessed on fish and shellfish ecology. The environmental effects arising from the decommissioning of Hornsea Three are listed in Table 3.11 along with the maximum design scenario against which each decommissioning phase impact has been assessed.
- 3.11.3.2 A description of the potential effect on fish and shellfish receptors caused by each identified impact is given below.

Temporary habitat loss/disturbance due to decommissioning of turbine foundations and array, substation interconnector and export cables.

3.11.3.3 The nature and extent of temporary habitat loss/disturbance during decommissioning (i.e. from cable removal operations and working areas etc.) is likely to be similar to that described for installation of these during the construction phase in paragraphs 3.11.1.2 *et seq.* (i.e. cable installation, anchor placements and jack-up operations). However, this approach is precautionary, as there is no statutory requirement for decommissioned cables to be removed. Therefore, cables may be left buried in place or alternatively partially removed by pulling the cables back out of the ducts (see volume 1, chapter 3: Project Description). Such details will be included within the Decommissioning Programme which will be developed to minimise environmental disturbance and will be updated throughout the lifetime of Hornsea Three to account for changing best practice.

Magnitude of impact

- As detailed in Table 3.11, the magnitude of temporary habitat loss/disturbance is predicted to be lower 3.11.3.4 than that described for the construction phase (paragraphs 3.11.1.2 *et seq.*), as seabed preparation works and/or drilling will not be required. The total maximum area of temporary loss/disturbance due to the decommissioning activities described above is predicted to be 57,639,112 m². This equates to 4.87% of the area of Hornsea Three. The impacts on subtidal habitats will occur intermittently throughout the decommissioning phase.
- 3.11.3.5 As with the construction phase, the impact is predicted to be of local spatial extent (i.e. within Hornsea Three), short term duration, intermittent and reversible. It is predicted that the impact will affect fish and shellfish receptors directly. The magnitude is therefore, considered to be minor.

Sensitivity of the receptor

- Sensitivity of fish and shellfish VERs to temporary habitat loss/disturbance is fully discussed in paragraph 3.11.3.6 3.11.1.6 et seq., with those species with the greatest sensitivity to this impact being the species with limited mobility and those with specific habitat requirements. Most fish and shellfish receptors in the southern North Sea fish and shellfish study area are deemed to be of low vulnerability, high recoverability and of local to international importance within the southern North Sea fish and shellfish study area. The sensitivity of these receptors is therefore considered to be low.
- 3.11.3.7 Brown crab, European lobster and *Nephrops* are deemed to be of high vulnerability, medium to high recoverability and of regional importance within the southern North Sea fish and shellfish study area. The sensitivity of these receptors is therefore considered to be medium.
- Sandeel and herring are deemed to be of high vulnerability, medium recoverability and of regional 3.11.3.8 importance within the southern North Sea fish and shellfish study area. The sensitivity of these receptors is therefore considered to be medium.

Significance of the effect

- 3.11.3.9 Overall, the sensitivity of fish and shellfish is considered to be low to medium and the magnitude of the impact is deemed to be minor. The effect will, therefore, be of minor adverse significance, which is not significant in EIA terms, for the reasons outlined in paragraph 3.11.1.20.
- 3.11.3.10 For migratory fish species, due to the small scale of the impact, the large distance between Hornsea Three and SACs/SCIs, the low sensitivity and the absence of barrier effects, effects on migratory fish species (i.e. river lamprey, sea lamprey, allis shad, twaite shad and Atlantic salmon) designated as features of SACs/SCIs within the southern North Sea fish and shellfish study area (see section 3.7.5), are predicted to be of **negligible** significance, which is not significant in EIA terms.
- 3.11.3.11 Conclusions on the effect on the site integrity of European sites within the southern North Sea fish and shellfish study area are beyond the scope of this Environmental Statement. A full account of the screening and appropriate assessment is presented within the Report to Inform Appropriate Assessment (document reference number A5.2).





Hornsea 3 Offshore Wind Farm

> Temporary increases in suspended sediment concentrations (SSC) and associated sediment deposition from removal of array and substation interconnector cables, export cables and turbine foundations.

- 3.11.3.12 Based on the information available at the time of writing, the effects of temporary increases in SSC and associated sediment deposition associated with removal of turbine foundations and electrical cables during the decommissioning phase on fish and shellfish VERs are expected to be the same or similar to the effects from construction. The significance of effect is therefore minor adverse, which is not significant in EIA terms (see paragraph 3.11.1.23 et seg.).
- 3.11.3.13 Due to the small scale of the impact, the low sensitivity and the absence of barrier effects, effects on migratory fish species (i.e. river lamprey, sea lamprey, allis shad, twaite shad and Atlantic salmon) designated as features of SACs/SCIs within the southern North Sea fish and shellfish study area (see section 3.7.5), are predicted to be of **negligible** significance, which is not significant in EIA terms.
- 3.11.3.14 Conclusions on the effect on the site integrity of European sites within the southern North Sea fish and shellfish study area are beyond the scope of this Environmental Statement. A full account of the screening and appropriate assessment is presented within the Report to Inform Appropriate Assessment (document reference number A5.2).

Decommissioning activities producing subsea noise resulting in potential effect on fish and shellfish receptors.

Magnitude of impact

- 3.11.3.15 Decommissioning of offshore infrastructure for Hornsea Three may result in temporarily elevated underwater noise levels which may have behavioural effects on fish species, with subsequent effects on spawning and nursery habitats. These elevated noise levels may be due to increased vessel movements and removal of the turbine foundations with the resulting noise levels dependant on the method used for removal of the foundation. As detailed in volume 4, annex 3.1: Noise Technical Report, these may include high powered water jetting/cutting apparatus and grinding of drilling techniques. Abrasive cutting, often anticipated for wind turbine removal, would not be expected to be significantly higher than general surface vessel noise. Studies of underwater construction noise (decommissioning) reported source levels which are similar to those reported for medium sized surface vessels and ferries (Malme et al., 1989; Richardson et al., 1995). The noise resulting from wind turbine decommissioning employing abrasive cutting is unlikely to result in any injury, avoidance or significant disturbance of local marine animals. Some temporary minor disturbance might be experienced in the immediate vicinity of the decommissioning activity, for example, from dynamically positioned (DP) vessels.
- 3.11.3.16 The impact is predicted to be of highly local spatial extent, short term duration, intermittent and reversible. Based on the information available at the time of writing, and due to the extremely localised spatial extent, the expected magnitude is considered to be negligible.

Sensitivity of the receptor

- 3.11.3.17 Given the low noise levels associated with offshore wind farm decommissioning, any risk of significant behavioural disturbance (i.e. avoidance) for fish and shellfish would be limited to the area immediately surrounding the decommissioning activities. These noise levels are highly unlikely to result in injury or mortality of fish and shellfish species. Sensitivities of fish and shellfish receptors to underwater noise are discussed fully in paragraph 3.11.1.51 et seq.
- 3.11.3.18 The fish and shellfish receptors within the southern North Sea fish and shellfish study area are considered to be of low to medium vulnerability, high recoverability and local to international importance in the southern North Sea fish and shellfish study area. The sensitivity of the receptor is therefore, considered to be low to medium.

Significance of the effect

- 3.11.3.19 Overall, the sensitivity of fish and shellfish receptors is considered to be low to medium and the magnitude of the impact is deemed to be negligible. The effect will, therefore, be of negligible significance, which is not significant in EIA terms.
- 3.11.3.20 Due to the small scale of the impact, the large distance between Hornsea Three and SACs/SCIs and the low to medium sensitivity of receptors, effects on migratory fish species (i.e. river lamprey, sea lamprey, allis shad, twaite shad and Atlantic salmon) designated as features of SACs/SCIs within the southern North Sea fish and shellfish study area (see section 3.7.5), are predicted to be of **negligible** significance, which is not significant in EIA terms.
- 3.11.3.21 Conclusions on the effect on the site integrity of European sites within the southern North Sea fish and shellfish study area are beyond the scope of this Environmental Statement. A full account of the screening and appropriate assessment is presented within the Report to Inform Appropriate Assessment (document reference number A5.2).







Effects on fish and shellfish receptors due to removal of foundations and cable protection leading to loss of hard substrates and structural complexity.

Magnitude of impact

- 3.11.3.22 As detailed in Table 3.11, the removal of foundations during the decommissioning phase of Hornsea Three (assuming all scour and cable protection is left in situ) is predicted result in the loss of 1,595,791 m² of hard substrate. This has the potential to negatively affect fish populations that may have colonised the Hornsea Three array area during the operational phase (see paragraphs 3.11.2.28 *et seq.*). In those areas where hard substrate will be removed, the baseline species assemblage may revert back to being dominated by soft-bottom species as opposed to the opportunistic reef inhabitants which may have colonised this area during the design life with the increased amount of hard substrate available.
- 3.11.3.23 The impact is predicted to be of local (i.e. within Hornsea Three), long term duration, intermittent and irreversible. It is predicted that the impact will affect the receptor directly and indirectly. The magnitude is therefore, considered to be minor.

Sensitivity of the receptor

- 3.11.3.24 Information on sensitivity of fish and shellfish VERs to either the increase or decrease of hard substrate are outlined in paragraphs 3.11.2.31 et seq. The loss of reef habitats due to removal of GBFs is likely to impact these same species however the previous species assemblage may benefit from the seabed returning to the baseline state present before construction of the offshore wind farm. In this case, the impacts of reef removal may balance the losses experienced throughout the construction of the offshore wind farm and the habitat may return to previous conditions.
- 3.11.3.25 As discussed in paragraph 3.11.2.39, shellfish receptors in the southern North Sea fish and shellfish study area are deemed to be of medium vulnerability and of local to regional value in the southern North Sea fish and shellfish study area (recoverability is not relevant to this impact). The sensitivity of the receptor is therefore considered to be medium.
- 3.11.3.26 Fish receptors in the southern North Sea fish and shellfish study area are deemed to be of low vulnerability and local to international value in the southern North Sea fish and shellfish study area (recoverability is not relevant to this impact). The sensitivity of the receptors is therefore considered to be low.

Significance of the effect

3.11.3.27 Overall, the sensitivity of fish and shellfish receptors is low to medium and the magnitude of the impact is predicted to be minor. The effect will, therefore, be of minor adverse significance, which is not significant in EIA terms.

- 3.11.3.28 Due to the localised scale of the impact, the large distance between Hornsea Three and SACs/SCIs and the low sensitivity of receptors, effects on migratory fish species (i.e. river lamprey, sea lamprey, allis shad, twaite shad and Atlantic salmon) designated as features of SACs/SCIs within the southern North Sea fish and shellfish study area (see section 3.7.5), are predicted to be of negligible significance, which is not significant in EIA terms.
- 3.11.3.29 Conclusions on the effect on the site integrity of European sites within the southern North Sea fish and shellfish study area are beyond the scope of this Environmental Statement. A full account of the screening and appropriate assessment is presented within the Report to Inform Appropriate Assessment (document reference number A5.2).

Permanent habitat loss/alteration due to presence of scour/cable protection left in situ post decommissioning with potential effects on fish and shellfish ecology.

3.11.3.30 As detailed in Table 3.11, it is assumed that during the decommissioning phase, all offshore infrastructure will be removed from the seabed during decommissioning (i.e. all foundations and subsea cables), with the exception of scour protection and cable protection which is assumed, based on current evidence, willbe left in situ. The precise decommissioning programme to be followed will use the best available advice and guidance at the time and as per the decommissioning programme to be agreed with MMO as per conditions to the Deemed Marine Licence. Hornsea Three will continue to discuss the need for, and feasibility of, removal of cable and scour protection in certain sensitive areas as the project progresses.

Magnitude of impact

- 3.11.3.31 Removal of foundations and cables will result in the reversal of a proportion of the long term habitat loss predicted during the operational phase (see paragraphs 3.11.2.3 et seq.), although due to cable and scour protection being left in situ there will be some habitat loss which will continue post decommissioning, which is considered permanent habitat loss for the purposes of this assessment. This permanent habitat loss is predicted to affect up to 3,624,391 m² of seabed habitats within the Hornsea Three project boundary which equates to 0.3% of the seabed within the Hornsea Three project boundary.
- 3.11.3.32 The impact is predicted to be of local spatial extent (i.e. within Hornsea Three), permanent, continuous and irreversible. It is predicted that the impact will affect the receptors directly and indirectly. The magnitude is therefore, considered to be minor.







Sensitivity of the receptor

- 3.11.3.33 Sensitivity of fish and shellfish receptors to habitat loss are discussed in paragraph 3.11.2.6 et seq. with those species with the greatest sensitivity to this impact being the species with limited mobility and/or with specific habitat requirements (which are likely to be different to the substrates to be left in situ following decommissioning). In particular, within the Hornsea Three array area, sandeel and Nephrops are dependent on sandy and muddy sand sediments. Therefore such a permanent change in substrate type from soft sediments to hard substrate (should cable protection be placed in these sediments during construction/operation) would represent a reduction in habitat resource for these species. However, as discussed in paragraph 3.11.2.6 et seq., these habitats are widespread across the southern North Sea and the area affected by cable protection is predicted to be small in the context of these habitats. Most fish and shellfish receptors in the southern North Sea fish and shellfish study area are deemed to be of low vulnerability and of local to international importance within the southern North Sea fish and shellfish study area (recoverability is not applicable for this impact). Given the widespread nature of spawning and nursery habitat in the wider southern North Sea fish and shellfish study area, the sensitivity of these receptors is therefore considered to be low.
- 3.11.3.34 Brown crab, European lobster and Nephrops are deemed to be of high vulnerability and of regional importance within the southern North Sea fish and shellfish study area. The sensitivity of these receptors is therefore considered to be medium.
- 3.11.3.35 Sandeel and herring are deemed to be of high vulnerability and of regional importance within the southern North Sea fish and shellfish study area. Due to the specific habitat requirement of these species, the sensitivity of these receptors is therefore considered to be medium (although no effects of this impact are predicted for herring).

Significance of the effect

- 3.11.3.36 Permanent habitat loss following decommissioning will represent a permanent and continuous impact. However, only a relatively small proportion of the fish and shellfish habitat in the southern North Sea fish and shellfish study area is likely to be affected. Overall, the effect for low sensitivity species will be of minor adverse significance, which is not significant in EIA terms. For medium sensitivity species, the effect is also predicted to be **minor** adverse significance and therefore not significant in EIA terms for the following reasons:
 - Brown crab and lobster spawning and nursery habitats are predicted to be affected by permanent • habitat loss, although since these species rely on hard substrates, cable protection left in situ would not represent a significant loss of habitat resource, particularly if these species colonised the cable protection during the operational phase (see paragraph 3.11.2.28 *et seq.*); and
 - Sandeel and Nephrops rely on soft sediment habitats and therefore the presence of cable protection may represent a loss of resource post decommissioning. However, these species occur across a wide area within the southern North Sea fish and shellfish study area and loss of ~0.3% of this

resource within the Hornsea Three array area and offshore cable corridor is not likely to result in significant effects on the populations of these species within Hornsea Three or in the wider southern North Sea.

- 3.11.3.37 For migratory fish species, due to the small scale of the impact, the large distance between Hornsea Three and SACs/SCIs, the low sensitivity and the absence of barrier effects, effects on migratory fish species (i.e. river lamprey, sea lamprey, allis shad, twaite shad and Atlantic salmon) designated as features of SACs/SCIs within the southern North Sea fish and shellfish study area (see section 3.7.5), are predicted to be of **negligible** significance, which is not significant in EIA terms.
- 3.11.3.38 Conclusions on the effect on the site integrity of European sites within the southern North Sea fish and shellfish study area are beyond the scope of this Environmental Statement. A full account of the screening and appropriate assessment is presented within the Report to Inform Appropriate Assessment (document reference number A5.2).

Accidental release of pollutants (e.g. from accidental spillage/leakage) may affect fish and shellfish ecology.

- 3.11.3.39 Based on the information available at the time of writing, the effects of accidental pollution evens during the decommissioning phase on fish and shellfish VERs are expected to be the same or similar to the effects from construction. The significance of effect is therefore negligible, which is not significant in EIA terms.
- 3.11.3.40 Due to the small scale of the impact, the large distance between Hornsea Three and SACs/SCIs and the low to medium sensitivity of receptors, effects on migratory fish species (i.e. river lamprey, sea lamprey, allis shad, twaite shad and Atlantic salmon) designated as features of SACs/SCIs within the southern North Sea fish and shellfish study area (see section 3.7.5), are predicted to be of **negligible** significance, which is not significant in EIA terms.
- 3.11.3.41 Conclusions on the effect on the site integrity of European sites within the southern North Sea fish and shellfish study area are beyond the scope of this Environmental Statement. A full account of the screening and appropriate assessment is presented within the Report to Inform Appropriate Assessment (document reference number A5.2).

Future monitoring

3.11.3.42 No fish and shellfish monitoring to test the predictions made within the impact assessment for the decommissioning phase is considered necessary at this stage.







Cumulative Effect Assessment methodology 3.12

3.12.1 Screening of other projects and plans into the Cumulative Effect Assessment

- 3.12.1.1 The Cumulative Effect Assessment (CEA) takes into account the impact associated with Hornsea Three together with other projects and plans. The projects and plans selected as relevant to the CEA presented within this chapter are based upon the results of a screening exercise undertaken as part of the 'CEA long' list' of projects (see volume 4, annex 5.2: Cumulative Effects Screening Matrix and annex 5.3: Location of Schemes). Each project on the CEA long list has been considered on a case by case basis for scoping in or out of this chapter's assessment based upon data confidence, effect-receptor pathways and the spatial/temporal scales involved.
- 3.12.1.2 In undertaking the CEA for Hornsea Three, it is important to bear in mind that other projects and plans under consideration will have differing potential for proceeding to an operational stage and hence a differing potential to ultimately contribute to a cumulative impact alongside Hornsea Three. For example, relevant projects and plans that are already under construction are likely to contribute to cumulative impact with Hornsea Three (providing effect or spatial pathways exist), whereas projects and plans not yet approved or not yet submitted are less certain to contribute to such an impact, as some may not achieve approval or may not ultimately be built due to other factors. For this reason, all relevant projects and plans considered cumulatively alongside Hornsea Three have been allocated into 'Tiers', reflecting their current stage within the planning and development process. This allows the CEA to present several future development scenarios, each with a differing potential for being ultimately built out. Appropriate weight may therefore be given to each Tier in the decision making process when considering the potential cumulative impact associated with Hornsea Three (e.g. it may be considered that greater weight can be placed on the Tier 1 assessment relative to Tier 2). An explanation of each tier is included below:
 - Tier 1: Hornsea Three considered alongside:
 - Other project/plans currently under construction; and/or Ο
 - Those with consent, and, where applicable (i.e. for low carbon electricity generation projects), 0 that have been awarded a Contract for Difference (CFD) but have not yet been implemented; and/or
 - Those currently operational that were not operational when baseline data was collected, and/or 0 those that are operational but have an on-going impact.
 - Tier 2: All projects/plans considered in Tier 1, as well as: ٠
 - Those project/plans that have consent but, where relevant (i.e. for low carbon electricity generation projects) have no CFD; and/or
 - Submitted but not yet determined. 0

- is available and/or those projects which have published a PEIR.
- 3.12.1.3 It is noted that offshore wind farms seek consent for a maximum design scenario and the 'as built' offshore wind farm will be selected from the range of consented scenarios. In addition, the maximum design scenario guoted in the application (and the associated Environmental Statement) are often refined during the determination period of the application. For example, it is noted that the Applicant for Hornsea Project One considered an overall maximum number of turbines of 332 in the Environmental Statement, but has gained consent for 240 turbines. In addition, it is now known that Hornsea Project One 'as built' will consist of 174 turbines. Similarly, Hornsea Project Two has gained consent for an overall maximum number of turbines of 300, as opposed to 360 considered in the Environmental Statement. A similar pattern of reduction in the project envelope from that assessed in the Environmental Statement, through to the consented project and then to the 'as built' project is also seen across other offshore wind farms of relevance to this CEA. This process of refinement can result in a reduction to other project parameters as well as turbine numbers, for example, the number of cables and offshore substations to be installed. The CEA presented in this Fish and Shellfish Ecology chapter has been undertaken on the basis of information presented in the Environmental Statements for the other projects, plans and activities. Given that this broadly represents a maximum design scenario, the level of cumulative impact on fish and shellfish ecology would highly likely be reduced from those presented here.
- 3.12.1.4 The specific projects scoped into this CEA and the tiers into which they have been allocated, are outlined in Table 3.22. The projects included as operational in this assessment have been commissioned since the baseline studies for Hornsea Three were undertaken and as such were excluded from the baseline assessment.



Tier 3: All projects/plans considered in Tier 2, as well as those on relevant plans and programmes likely to come forward but have not yet submitted an application for consent (the PINS programme of projects and the adopted development plan including supplementary planning documents are the most relevant sources of information, along with information from the relevant planning authorities regarding planned major works being consulted upon, but not yet the subject of a consent application). Specifically, this Tier includes all projects where the developer has advised PINS in writing that they intend to submit an application in the future, those projects where a Scoping Report





Table 3.22: List of other projects and plans considered within the CEA.

Tier	Phase	Project/Plan	Distance from Hornsea Three array area	Distance from Hornsea Three offshore cable route corridor	Details	Date of Construction (if applicable)	Overlap of construction phase with Hornsea Three construction phase	Overlap of operation phase with Hornsea Three operation phase
	Offshore wind farms							
	Operational	Dudgeon	87 km	11 km	168 turbines consented, of which 67 turbines were constructed.	2015 to 2017	No	Yes
	Operational	Race Bank	114 km	28 km	206 turbines consented, of which 91 turbines to be constructed.	2015 to 2017	No	Yes
	Under construction	Hornsea Project One	7 km	7 km	332 turbines assessed in the Environmental Statement (although 240 turbines actually consented), of which 174 turbines to be constructed.	2017 to 2019	No	Yes
		Hornsea Project Two	7 km	18 km	360 turbines assessed in the Environmental Statement (although 300 turbines actually consented).	2020 to 2022	No	Yes
	Approved	Triton Knoll	100 km	44 km	288 turbines consented, of which 90 to be constructed.	2017 to 2021	Yes	Yes
	Aggregate extraction a	and disposal sites						
		Humber 3 - 484	43 km	0 km	Application for operation sought up to 31 December 2029	N/A	Yes (operational activity overlapping with Hornsea Three construction)	No
1		Inner Dowsing - 481/1-2	126 km	41 km	Operational until end 2023	N/A	Yes (operational activity overlapping with Hornsea Three construction)	No
		Inner Dowsing - 481/1-2	127 km	38 km	Operational until end 2023	N/A	Yes (operational activity overlapping with Hornsea Three construction)	No
	Operational (with on-	Inner Dowsing - 481/1-2	126 km	41 km	Operational until end 2023	N/A	Yes (operational activity overlapping with Hornsea Three construction)	No
	going effects)	Inner Dowsing - 481/1-2	127 km	38 km	Operational until end 2023	N/A	Yes (operational activity overlapping with Hornsea Three construction)	No
		Outer Dowsing - 515/1-2	102 km	41 km	Application for operation sought up to 31 December 2029	N/A	Yes (operational activity overlapping with Hornsea Three construction)	No
		Outer Dowsing - 515/1-2	88 km	38 km	Application for operation sought up to 31 December 2029	N/A	Yes (operational activity overlapping with Hornsea Three construction)	No
		Inner Dowsing - 481	125 km	38 km	Operational until end 2023	N/A	Yes (operational activity overlapping with Hornsea Three construction)	No





Phase	Project/Plan	Distance from Hornsea Three array area	Distance from Hornsea Three offshore cable route corridor	Details	Date of Construction (if applicable)	Overlap of construction phase with Hornsea Three construction phase	Overlap of operation phas with Hornsea Three operation phase
	Inner Dowsing - 481	125 km	38 km	Operational until end 2023	N/A	Yes (operational activity overlapping with Hornsea Three construction)	No
	Humber (Disposal site)	77 km	32 km	Operational	N/A	Yes (operational activity overlapping with Hornsea Three construction)	Yes
	Humber 4 and 7 - 506	13 km	8 km	Application for operation sought up to 31 December 2029	N/A	Yes (operational activity overlapping with Hornsea Three construction)	No
Cables and pipelir	nes						
	PL2237 - SATURN TO MIMAS	33 km	22 km	3 inch Pre-commission CHEMICAL pipeline operated by CONOCOPHILLIPS	2017 to 2018	No	Yes
	PLU3122 - JULIET TO PICKERILL A UMBILICAL	89 km	50 km	138 mm Pre-commission MIXED HYDROCARBONS pipeline operated by ENGIE	2017 to 2018	No	Yes
5	PL3088 - CYGNUS TO ETS GAS PIPELINE	48 km	64 km	24 inch Pre-commission GAS pipeline operated by ENGIE	2017 to 2018	No	Yes
Pre-commission	PL2894 - KATY TO KELVIN GAS EXPORT PIPELINE	39 km	53 km	10 inch Pre-commission GAS pipeline operated by CONOCOPHILLIPS	2019 to 2021	Yes	Yes
	PL2895 - KELVIN TO KATY METHANOL PIPELINE	39 km	53 km	2 inch Pre-commission METHANOL pipeline operated by CONOCOPHILLIPS	2019 to 2021	Yes	Yes
	PL3121 - JULIET TO PICKERILL A GAS PIPELINE	50 km	89 km	12 inch Pre-commission MIXED HYDROCARBONS pipeline operated by ENGIE	2019 to 2021	Yes	Yes
Under-construction	PL0219_PR K4-Z to K5-A	20 km	35 km	6-inch Under construction Gas pipeline operated by Total E&P Nederland B.V.	2017 to 2018	No	Yes
Under-construction	PL0219_UM K4-Z to K5-A	20 km	35 km	5-inch Under construction Control pipeline operated by Total E&P Nederland B.V.	2017 to 2018	No	Yes
Oil and Gas Deco	nmissioning						
	Leman BH	79 km	34 km	Gas platform	N/A	Yes (decommissioning activity overlapping with Hornsea Three construction	No
	Viking Charlie Drilling (CD)	39 km	22 km	Gas platform	N/A		No
Decommissioning	Viking Delta Drilling (DD)	37 km	21 km	Gas platform	N/A	Yes (decommissioning activity	No
	Viking Echo Drilling (ED	45 km	12 km	Gas platform	N/A	overlapping with Hornsea Three	No
	Viking Golf Drilling (GD)	40 km	15 km	Gas platform	N/A	construction	No
	Viking Hotel Drilling (HD)	33 km	13 km	Gas platform	N/A		No







Tier	Phase	Project/Plan	Distance from Hornsea Three array area	Distance from Hornsea Three offshore cable route corridor	Details	Date of Construction (if applicable)	Overlap of construction phase with Hornsea Three construction phase	Overlap of operation phase with Hornsea Three operation phase
		PL89 – Gas Pipeline (Decommissioning)	37.9 km	20.4 km		N/A		No
		PL90 – Gas Pipeline (Decommissioning)	36.7 km	20.4 km		N/A		No
		PL91 – Gas Pipeline (Decommissioning)	37.9 km	11.5 km		N/A		No
		PL92 – Gas Pipeline (Decommissioning)	37.9 km	16.0 km		N/A		No
		PL93 – Gas Pipeline (Decommissioning)	33.3 km	17.7 km		N/A		No
		PL132 – Gas Pipeline (Decommissioning)	37.9 km	20.4 km	Pipelines associated with Viking field	N/A		No
		PL131 – Gas Pipeline (Decommissioning)	36.7 km	20.4 km		N/A		No
		PL133 – Gas Pipeline (Decommissioning)	37.9 km	11.5 km		N/A		No
		PL66 – Gas Pipeline (Decommissioning)	37.9 km	16.0 km		N/A		No
		PL130 – Gas Pipeline (Decommissioning)	33.3 km	17.7 km		N/A		No
		Vulcan UR	67.4 km	12.9 km	Gas platform	N/A		No
		Viscount VO	50 km	15 km	Gas platform	N/A		No
		Vampire/Valkyrie	45 km	4 km	Gas platform	N/A		No
		PL462 - Vulcan UR to Vulcan RD	67.4 km	12.9 km	Pipeline associated with Vulcan platforms	N/A		No
		PL463 - Vulcan RD to Vulcan UR	67.4 km	12.9 km	Pipeline associated with Vulcan platforms	N/A	Yes (decommissioning activity	No
		PL1962 - Viscount VO to Vampire OD	44.7 km	4.5 km	Pipeline associated with Viscount and Vampire platforms	N/A	overlapping with Hornsea Three construction	No
		PL1963 - Vampire OD to Viscount VO	44.7 km	4.5 km	Pipeline associated with Viscount and Vampire platforms	N/A		No
		PL1692 - Vampire OD to LOGGS PR	44.7 km	4.4 km	Pipeline associated with Vampire platform	N/A		No
		PL1693 - LOGGS PR to Vampire OD	44.7 km	4.4 km	Pipeline associated with Vampire platform	N/A		No





Tier	Phase	Project/Plan	Distance from Hornsea Three array area	Distance from Hornsea Three offshore cable route corridor	Details	Date of Construction (if applicable)	Overlap of construction phase with Hornsea Three construction phase	Overlap of operation phase with Hornsea Three operation phase
		Audrey A (WD)	39 km	1 km	Gas platform	N/A		No
		Audrey B (XW)	39 km	6 km	Gas platform	N/A		No
		PL496	39.0 km	0 (crosses Hornsea Three offshore cable corridor)		N/A		No
		PL497	39.0 km	0 (crosses Hornsea Three offshore cable corridor)		N/A	Yes (decommissioning activity overlapping with Hornsea Three	No
		PL723	38.6 km	1.3 km	Pipelines associated with Audrey field	N/A	construction	No
		PL724	38.6 km	1.3 km		N/A		No
		PL575	39.0 km	1.3 km		N/A		No
		PL576	39.0 km	1.3 km		N/A		No
	Offshore wind farms							
		Dogger Bank Creyke Beck A	76 km	91 km	300 turbines assessed in the Environmental Statement (although 200 turbines actually consented).	2021 to 2024	Yes	Yes
	Approved	Dogger Bank Creyke Beck B	99 km	115 km	300 turbines assessed in the Environmental Statement (although 200 turbines actually consented).	2021 to 2024	Yes	Yes
		Dogger Bank Teesside B (Sofia offshore wind farm)	95 km	108 km	Up to 200 turbines assessed in the Environmental Statement and consented.	2022 to 2026	Yes	Yes
	Aggregate extraction	n and disposal sites						
2		Humber 5 – 483	132 km	8 km	Application for operation sought up to 31 December 2029	N/A	Yes (operational activity overlapping with Hornsea Three construction)	No
	Application	Inner Dowsing - 439	131 km	48 km	Application for operation sought up to 31 December 2029	N/A	Yes (operational activity overlapping with Hornsea Three construction)	No
	Cables and pipelines	\$	1	1	1	1		1
		PL0221_HS D18-A to D15- FA-1	19 km	45 km	2-inch Proposed Methanol pipeline operated by GDF SUEZ E&P Nederland B.V.	2019 to 2021	Yes	Yes
	Proposed	PL0221_PR D18-A to D15- FA-1	19 km	45 km	8-inch Proposed Gas pipeline operated by GDF SUEZ E&P Nederland B.V.	2019 to 2021	Yes	Yes
		Viking Interconnector	13 km	18 km	High voltage (up to 500 kV) Direct Current (DC) electricity interconnector	2019 to 2022	Yes	Yes







Tier	Phase	Project/Plan	Distance from Hornsea Three array area	Distance from Hornsea Three offshore cable route corridor	Details	Date of Construction (if applicable)	Overlap o with Horns	
	Offshore wind farms							
	Proposed	Norfolk Vanguard	73 km	51 km	Seeking consent for up to 257 turbines.	2020 to 2022	Yes	
3	Coastal protection	Coastal protection						
	Concept	Bacton Gas Terminal Coastal Defence Scheme	122.2 km	23.2 km	Measures to protect Bacton Gas Terminal against ongoing cliff erosion.	Not available	Yes	



of construction phase nsea Three construction phase	Overlap of operation phase with Hornsea Three operation phase
	Yes
	Yes





3.12.2 Maximum design scenario

- 3.12.2.1 The maximum design scenarios identified in Table 3.23 have been selected as those having the potential to result in the greatest effect on an identified receptor or receptor group. The cumulative impact presented and assessed in this section have been selected from the details provided in the Hornsea Three project description (volume 1, chapter 3: Project Description), as well as the information available on other projects and plans, in order to inform a 'maximum design scenario'. Effects of greater adverse significance are not predicted to arise should any other development scenario, based on details within the project Design Envelope (e.g. different turbine layout), to that assessed here be taken forward in the final design scheme.
- 3.12.2.2 The following impact assessments set out in Table 3.11 have not been considered within the CEA due to the highly localised nature of some of the impacts (i.e. within the Hornsea Three boundary only) and/or where the potential significance of impact has been assessed as negligible for Hornsea Three alone. These impacts are:
 - Underwater noise as a result of operational turbines and maintenance vessel traffic resulting in potential effects on fish and shellfish receptors (significance assessed as negligible);
 - Temporary habitat loss and disturbance from maintenance operations (i.e. jack up operations) resulting in potential effects on fish and shellfish receptors (significance assessed as negligible); and
 - Accidental pollution events during the construction, operation and maintenance and decommissioning phases resulting in potential effects on fish and shellfish receptors (significance assessed as negligible).
- 3.12.2.3 Accidental pollution events during the construction phase resulting in potential effects on fish and shellfish receptors has also been screened out of the CEA due to the assumption that management measures, similar to those being employed for Hornsea Three, will also be in place for the other projects considered within the CEA. These management measures will reduce the risk of these incidents occurring and minimise the magnitude of the impact, should these occur (e.g. PEMMP, see Table 3.16).

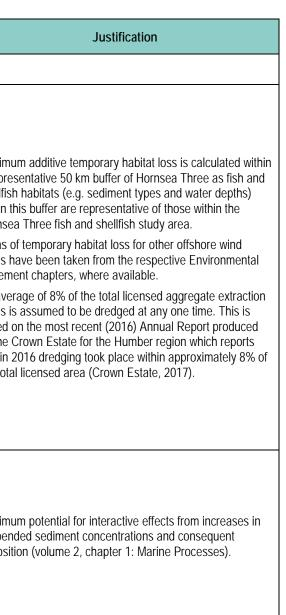




Table 3.23: Maximum design scenario considered for the assessment of potential cumulative impacts on fish and shellfish ecology.

Potential impact	Maximum design scenario	
Construction phase		
	Maximum design scenario as described for construction phase assessed cumulatively with the full development of the following marine projects within a representative 50 km buffer of Hornsea Three: <i>Tier 1</i>	
Cumulative temporary habitat loss/disturbance	 All licensed aggregate extraction and disposal areas (i.e. Humber 3 - 484, Inner Dowsing - 481/1-2, Outer Dowsing - 515/1-2, Outer Dowsing - 515/1-2, Inner Dowsing - 481, Inner Dowsing - 481, Humber 4 and 7 - 506, Humber 5 – 483, and Humber Disposal Site; assuming an average of 8% of the total licensed area is dredged at any one time); Cables and pipelines (i.e. PL2237 – Saturn to Mimas, PLU3122 and PL3121 – Juliet to Pickerill A gas pipeline and umbilical, PL3088 – Cygnus to ETS gas pipeline, PL2894 – Katy to Kelvin gas export pipeline, PL2895 – Kelvin to Katy methanol pipeline, PL0219_PR and PL0219_UM K4-Z to K5-A pipeline route and umbilical); 	Maximu a repres shellfish within th Hornsea
of fish and shellfish habitats as a result of offshore wind farm construction, aggregate extraction and dredge disposal activities and	 Operational offshore wind farm projects (i.e. Dudgeon and Race Bank); Offshore wind farm projects under construction (i.e. Hornsea Project One and Hornsea Project Two); Consented offshore wind farm projects (i.e. Triton Knoll); and 	Areas o farms h Stateme
cable and pipeline installation.	 Consented birstore wind faith projects (i.e. Thich know), and Oil and Gas decommissioning activities within the Viking field (Viking CD, Viking DD, Viking ED, Viking GD and Viking HD and infield pipelines), Lincolnshire Offshore Gas Gathering Station (LOGGS) area (Vampire/Valkyrie OD, Viscount VO and Vulcan UR and pipelines), Audrey field (Audrey A and B platforms and pipelines) and Leman field (Leman BH). 	An aver areas is based o
	Tier 2	by the (that in 2
	 All application aggregate extraction areas (i.e. Inner Dowsing - 439); and Cables and pipelines (i.e. PL0221_HS D18-A to D15-FA-1 and PL0221_PR D18-A to D15-FA-1, Viking Interconnector) 	the tota
	Tier 3	
	Bacton Gas Terminal Coast Defence Scheme.	
	Maximum design scenario as described for construction phase of Hornsea Three (for both foundation and cable installation) assessed cumulatively with the following Tier 1 licensed/consented/ aggregate extraction areas:	
Cumulative temporary increases in suspended sediment concentrations (SSC) and sediment	 Humber 3 (484); and Humber 4 and 7 (506). 	Maximu
deposition as a result of offshore wind farm construction and aggregate extraction	Tier 2:	suspen depositi
activities.	• Humber 5 (483).	ucpositi
	Tier 3:	
	No Tier 3 projects.	









Potential impact	Maximum design scenario	
Cumulative effect of underwater noise from piling operations at other offshore wind farm sites	 Maximum design scenario as described for construction phase assessed cumulatively with the full development of the following marine projects within a representative 100 km buffer of the Hornsea Three array area: <i>Tier 1</i> Offshore wind farm projects under construction (i.e. Hornsea Project Two); and Consented offshore wind farm projects (i.e. Triton Knoll). <i>Tier 2</i> Consented offshore wind farms but with no CfD (i.e. Dogger Bank Creyke Beck A and B, Dogger Bank Teesside B (now Sofia offshore wind farm). Tier 3 Proposed offshore wind farm project (i.e. Norfolk Vanguard). 	Maximum noise as consider Hornsea this impa expecter construct be expe impacts occur wi of it. Fish and depths) within th wider so
Operation phase		1
Cumulative long term loss of fish and shellfish habitats from offshore wind farm infrastructure and cables and pipelines.	 Maximum <i>design</i> scenario as described for operation and maintenance phase assessed cumulatively with the full development of the following marine projects within a representative 50 km buffer of Hornsea Three: Tier 1 Cables and pipelines (i.e. PL2237 – Saturn to Mimas, PLU3122 and PL3121 – Juliet to Pickerill A gas pipeline and umbilical, PL3088 – Cygnus to ETS gas pipeline, PL2894 – Katy to Kelvin gas export pipeline, PL2895 – Kelvin to Katy methanol pipeline and PL0219_PR and PL0219_UM K4-Z to K5-A pipeline route and umbilical); Operational offshore wind farm projects (i.e. Dudgeon and Race Bank); Offshore wind farm projects (i.e. Triton Knoll); and Oil and Gas decommissioning activities within the Viking field (Viking CD, Viking DD, Viking ED, Viking GD and Viking HD and infield pipelines), Lincolnshire Offshore Gas Gathering Station (LOGGS) area (Vampire/Valkyrie OD, Viscount VO and Vulcan UR and infield pipelines), Audrey field (Audrey A and B platforms and pipelines) and Leman field (Leman BH). <i>Tier 2</i> Cables and pipelines (i.e. PL0221_HS D18-A to D15-FA-1, PL0221_PR D18-A to D15-FA-1 and Viking Interconnector). Tier 3 No Tier 3 projects. 	Maximur a repres shellfish within th Hornsea Areas of farms ha Stateme



Justification

num potential for interactive effects from underwater associated with offshore wind farm piling activities is dered within a representative 100 km buffer of the sea Three array area. This larger buffer was used for npact assessment as effects of underwater noise are cted to occur over a wider area than other impacts, i.e. ruction related noise impacts on fish behaviour would pected over the range of 10s of km, while other cts (e.g. habitat loss, increase in SSC), would only within the Hornsea Three boundary or within a few km

and shellfish habitats (e.g. sediment types and water s) within this 100 km buffer are representative of those the Hornsea Three fish and shellfish study area and southern North Sea fish and shellfish study area.

num additive long term habitat loss is calculated within resentative 50 km buffer of Hornsea Three as fish and ish habitats (e.g. sediment types and water depths) this buffer are representative of those within the sea Three fish and shellfish study area.

s of temporary habitat loss for other offshore wind have been taken from the respective Environmental ments, where available.





Potential impact	Maximum design scenario	
Cumulative introduction of hard substrates from offshore wind farm infrastructure leading to effects on fish and shellfish receptors by creating reef habitat.	 Maximum <i>design</i> scenario as described for operation and maintenance phase assessed cumulatively with the full development of the following marine projects within a representative 50 km buffer of Hornsea Three: Tier 1 Operational offshore wind farm projects (i.e. Dudgeon and Race Bank); Offshore wind farm projects under construction (i.e. Hornsea Project One and Hornsea Project Two); Consented offshore wind farm projects (i.e. Triton Knoll); and Oil and Gas decommissioning activities within the Viking field (Viking CD, Viking DD, Viking ED, Viking GD and Viking HD and pipelines), Lincolnshire Offshore Gas Gathering Station (LOGGS) area (Vampire/Valkyrie OD, Viscount VO and Vulcan UR and pipelines), Audrey field (Audrey A and B platforms and pipelines) and Leman field (Leman BH). <i>Tier 2</i> Cables and pipelines (i.e. PL0221_HS D18-A to D15-FA-1, PL0221_PR D18-A to D15-FA-1 and Viking Interconnector). Tier 3: No Tier 3 projects. 	Maximu represe shellfish within th Hornsea
Cumulative effects of EMF emitted by subsea cables from offshore wind farms and interconnectors leading to effects on fish and shellfish ecology.	 Maximum <i>design</i> scenario as described for operational phase assessed cumulatively with the following proposed or existing marine projects within a 50 km buffer of Hornsea Three. Tier 1: Operational offshore wind farm projects (i.e. Dudgeon and Race Bank); Offshore wind farm projects under construction (i.e. Hornsea Project One and Hornsea Project Two); and Consented offshore wind farm projects (i.e. Triton Knoll). <i>Tier 2</i> Cables and pipelines (i.e. Viking Interconnector). Tier 3 No Tier 3 projects. 	Maximu cabling l buffer of sedimer represer shellfish
Cumulative displacement of fishing pressure as a result of offshore wind farm operation leading to effects on fish and shellfish ecology.	 Maximum <i>design</i> scenario as described for operation and maintenance phase assessed cumulatively with the full development of the following marine projects within a representative 50 km buffer of Hornsea Three: Tier 1: Operational offshore wind farm projects (i.e. Dudgeon and Race Bank); Offshore wind farm projects under construction (i.e. Hornsea Project One and Hornsea Project Two); and Consented offshore wind farm projects (i.e. Triton Knoll). Tier 2 and Tier 3: No Tier 2 or Tier 3 projects. 	Maximu conside Three a water de within th



Justification mum cumulative habitat creation is calculated within a esentative 50 km buffer of Hornsea Three as fish and fish habitats (e.g. sediment types and water depths) in this buffer are representative of those within the sea Three fish and shellfish study area. mum cumulative effects of EMF from subsea electrical ng lengths is considered within a representative 50 km or of Hornsea Three as fish and shellfish habitats (e.g. nent types and water depths) within this buffer are esentative of those within the Hornsea Three fish and fish study area.

num potential cumulative displacement of fisheries is dered within a representative 50 km buffer of Hornsea e as fish and shellfish habitats (e.g. sediment types and depths) within this buffer are representative of those the Hornsea Three fish and shellfish study area.



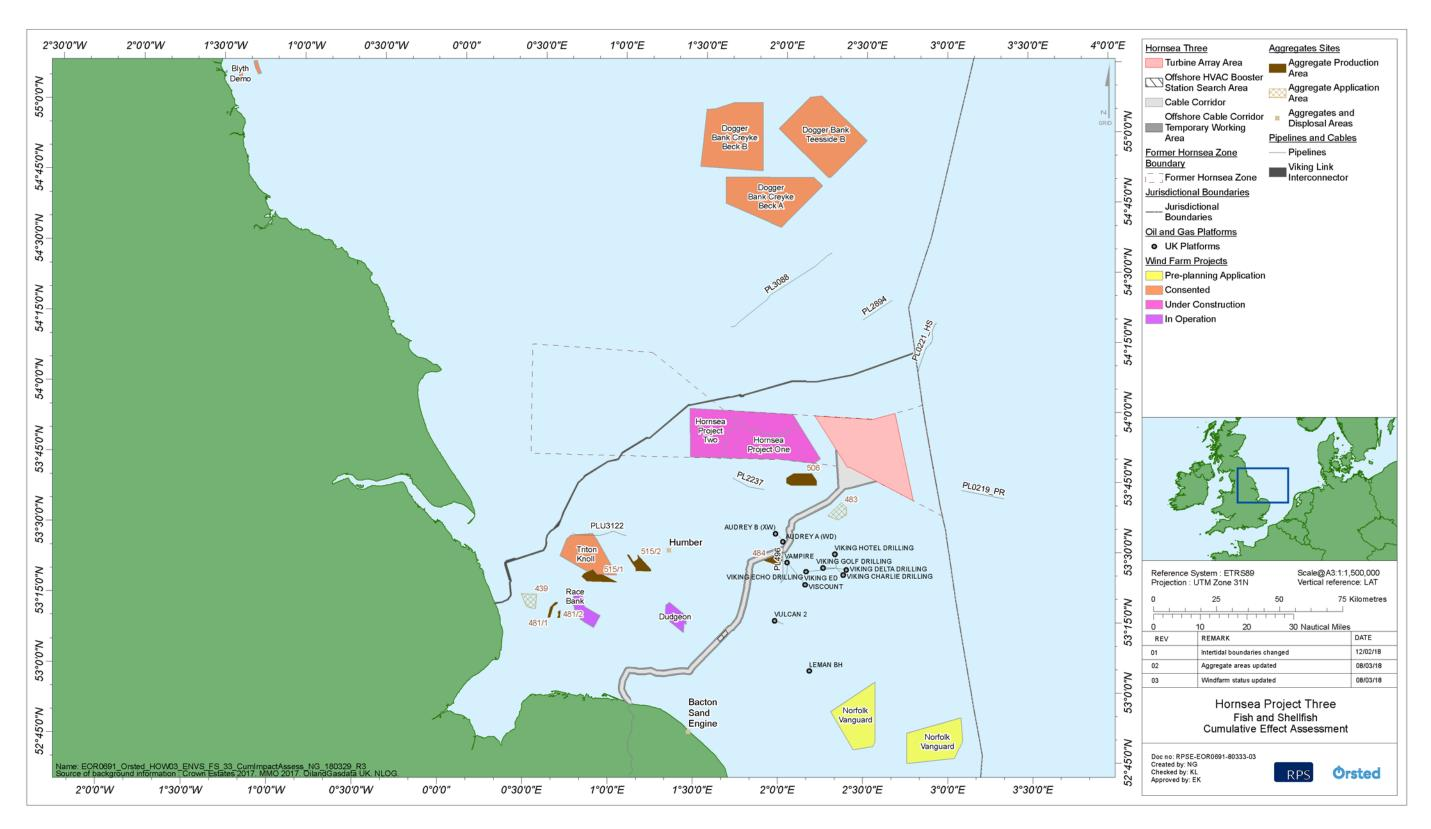


Figure 3.6: Offshore project/plans/activities screened into the Hornsea Three Cumulative Effects Assessment (CEA) for fish and shellfish ecology.







3.13 Cumulative Effect Assessment

3.13.1.1 A description of the significance of cumulative effects upon fish and shellfish ecology receptors arising from each identified impact is given below.

3.13.2 Construction phase

Cumulative temporary habitat loss/disturbance of fish and shellfish habitats as a result of offshore wind farm construction, aggregate extraction and dredge disposal activities and cable and pipeline installation.

- 3.13.2.1 There is the potential for cumulative temporary habitat loss as a result of construction activities associated with Hornsea Three and other offshore wind farm projects (i.e. from cable burial, anchor placements and seabed preparation for the installation of GBFs), aggregate extraction and dredge disposal activities and cable and pipeline installation (see Table 3.23 and Figure 3.6). For the purposes of this Environmental Statement, this additive impact has been assessed within a representative 50 km buffer of Hornsea Three using the tiered approach outlined above in section 3.12.1). The 50 km buffer area was used as within this buffer, fish and shellfish habitats (e.g. sediment types and water depths) are representative of those within the Hornsea Three fish and shellfish study area and therefore the impacts and receptors affected by projects within this buffer are likely to be similar to those for Hornsea Three.
- 3.13.2.2 As discussed in paragraph 3.12.1.3, the CEA has been based on information available in Environmental Statements where available and it is noted that the project parameters quoted in Environmental Statements are often refined during the determination period of the application or post consent. The assessments presented within this assessment are therefore considered to be conservative, with the level of impact on fish and shellfish ecology expected to be reduced from those presented here.
- 3.13.2.3 This CEA has been based on information available in Environmental Statements where available. It is noted however, that the project parameters quoted in Environmental Statements, particularly offshore wind farms, are often refined during the determination period of the application or post consent. Specifically, it is noted that the Applicant for Hornsea Project One has gained consent for an overall maximum number of turbines within Hornsea Project One of 240, as opposed to 332 assumed within this CEA and it is now known that Hornsea Project One 'as built' will consist of 174 turbines (see paragraph 3.12.1.3). Similarly, Hornsea Project Two has gained consent for an overall maximum number of turbines within Hornsea Project Two of 300, as opposed to 360 assumed within this CEA. The assessment for Hornsea Three has been undertaken on the basis of a design envelope for Hornsea Project One of up to 332 turbines as presented in the submission documentation in July 2013 and for Hornsea Project Two of up to 360 turbines as presented in the submission documentation in January 2015. However, as the Secretary of State has awarded Development Consent for a maximum of 240 turbines for Hornsea Project One and 300 turbines for Hornsea Project Two (with further reductions for the "as built" projects), the level of impact on fish and shellfish ecology will be considerably reduced from those presented here.

Tier 1

Magnitude of impact

- 3.13.2.4 Predicted cumulative temporary habitat loss/disturbance from each of the Tier 1 plans/projects/activities is presented in Table 3.24 together with a breakdown of the sources of this data from the relevant Environmental Statements and any assumptions made where necessary information was not presented in these Environmental Statements. Table 3.24 shows that for all projects/plans/activities in the Tier 1 assessment, the cumulative temporary habitat loss/disturbance is estimated at 196.26 km². However, as discussed in paragraph 3.12.1.3, these areas are likely to be highly precautionary. This represents approximately 0.81% of the habitats within the 50 km buffer of Hornsea Three, affecting fish and shellfish habitats of a similar nature to those recorded within the Hornsea Three fish and shellfish study area. Cumulative temporary habitat loss impacts will be localised to within the project boundaries shown in Figure 3.6.
- 3.13.2.5 For licensed aggregate extraction areas (assuming an average of 8% of the total licensed areas is dredged at any one time; see Table 3.23 for justification) the maximum total temporary habitat loss/disturbance is approximately 16.88 km². The estimate of temporary habitat loss resulting from aggregate extraction activities is also likely to be an over-estimation as the most recent Crown Estate report (Crown Estate, 2017) states that 90% of regional dredging effort in the Humber region took place within only 8.49 km². Furthermore, as only a proportion of the active licence areas are dredged at any one time this allows for recovery between dredging events.
- 3.13.2.6 Temporary habitat loss associated with Oil and Gas decommissioning activities for the first Viking Decommissioning Programme 1 (VDP1) and the first Lincolnshire Offshore Gas Gathering Station (LOGGS) Decommissioning Programme (LDP1) is predicted as 17.28 km², and of this total, an estimated 17.2 km² will result from over-trawlability surveys following completion of the decommissioning activities, to identify any snagging risk and to recover debris (BEIS, 2017). All pipelines associated with the VDP1 and LDP1 are to be left in situ, with no consequent temporary habitat loss/disturbance effects (Conoco Phillips, 2017a and 2017b). For decommissioning activities associated with the Audrey Field (i.e. decommissioning of Audrey A and B platforms and removal of pipelines; some pipelines to be left in situ), temporary habitat loss is predicted to affect up to 11.68 km² of seabed habitat, with the majority of this (i.e. 11.27 km²) coming from over-trawlability surveys (Centrica, 2017). Numbers for habitat disturbance associated with the Leman BH decommissioning were not provided in the Decommissioning Programme (Shell UK Ltd., 2017) and have therefore not been incorporated into the numbers presented in this assessment. The area of physical impact from decommissioning will, however, be very localised to the oil and gas infrastructure. For cable and pipeline installation projects the total temporary habitat loss is estimated at 3.02 km² (Table 3.24).







3.13.2.7 The cumulative impact of temporary habitat loss is predicted to be of regional spatial extent, medium term duration, intermittent and reversible but with a relatively small proportion of the total loss occurring at any one time. It is predicted that the impact will affect the receptors directly. The magnitude is therefore, considered to be minor.

Table 3.24:Cumulative temporary habitat loss for Hornsea Three and other plans/projects/activities in the CEA assessment
within a representative 50 km buffer of Hornsea Three.

Project	Total predicted temporary habitat loss (km ²)	Source
Tier 1		
Offshore wind farms		
Hornsea Three	68.65	See Table 3.11
Dudgeon	1.23	Values taken from Environmental Statement (Dudgeon Offshore Wind Limited, 2009, 2009): 1.2 km ² from cable installation and 0.0315 km ² from jack-up barges.
Race Bank	1.02	Values taken from Environmental Statement (Centrica Energy, 2009): 0.01236 km ² from jack-up barges, 0.8641 km ² from export cable installation and 139 km of array cables (1 m width disturbance).
Triton Knoll	2.45	Values taken from Environmental Statement (TKOWFL, 2012): 0.53 km ² from array and inter-substation cable installation, 0.60 km ² from jack-up barges and 1.319 km ² from seabed preparation.
Hornsea Project One	28.52	Values taken from Environmental Statement (SMart Wind, 2013): 0.143 km ² from jack-up barges, 5.3 km ² from array and inter-connector cable burial, 6 km ² from export cable burial, 16.8 km ² from seabed preparation and 0.279 km ² from anchor placements.
Hornsea Project Two	45.53	Values taken from Environmental Statement (SMart Wind, 2015): 0.466 km ² from jack up barges, 8.47 km ² from array and inter-connector cable burial, 17.498 km ² from export cable burial, 18.162 km ² from seabed preparation and 0.930 km ² from anchor placements.
Total Offshore Wind Farms	147.40	-
Cables and Pipelines		
PL2237 - Saturn to Mimas	0.28	Assumptions made for the cumulative assessment: trench width of 21 m along the entire 13.4 km pipeline length.
PLU3122 and PL3121 Juliet to Pickerill A Gas Pipeline and Umbilical	0.46	Values taken from Environmental Statement (GDF Suez, 2012).

Project	Total predicted temporary habitat loss (km ²)	
PL3088 - Cygnus to ETS Gas Pipeline	1.33	Values taken from
PL2894 - Katy to Kelvin Gas Export Pipeline	0.29	Assumptions mad along the entire 1-
PL2895 - Kelvin to Katy Methanol Pipeline	0.29	Assumptions mad along the entire 14
PL0219_PR and PL0219_UM K4-Z to K5- A pipeline route and umbilical	0.36	Assumptions mad along the entire 1
Total Cables and Pipelines	3.02	-
Aggregate extraction and	d dredge disposal areas	
Licensed areas	16.88	8% of total licence
Total aggregate extraction	16.88	-
Oil and Gas Decommissi	ioning	
Viking CD, DD, ED, GD, HD; Vulcan UR; Viscount VO; Vampire/Valkyrie	17.28	Values taken from first Viking Decom Offshore Gas Gat (LDP1) (Departme 2017).
		All pipelines to rer
Audrey A and B platforms and associated pipelines	11.68	Values taken from
Total Oil and Gas	28.96	-
Total Tier 1	196.26	-
Tier 2		
Cables and Pipelines		
PL0221_HS D18-A to D15-FA-1	0.45	Assumptions mad along the entire 1
PL0221_PR D18-A to D15-FA-1	0.45	Assumptions mad along the entire 1



Chapter 3 - Fish and Shellfish Ecology Environmental Statement May 2018

Source m Environmental Statement (GDF Suez, 2011). de for the cumulative assessment: trench width of 21 m 14 km pipeline length. de for the cumulative assessment: trench width of 21 m 14 km pipeline length. de for the cumulative assessment: trench width of 21 m 17.2 km pipeline length. ced areas of 211 km². m the Habitats Regulations Assessment undertaken for the mmissioning Programme (VDP1) and the first Lincolnshire thering Station (LOGGS) Decommissioning Programme nent for Business, Energy and Industrial Strategy (BEIS), emain in situ (Conoco Phillips, 2017a and 2017b). m Centrica (2017).

de for the cumulative assessment: trench width of 21 m 17.2 km pipeline length.

de for the cumulative assessment: trench width of 21 m 17.2 km pipeline length.





Project	Total predicted temporary habitat loss (km ²)	Source
Viking Interconnector.	2.86	Assumptions made for the cumulative assessment: trench width of 20 m for up to 2 cable circuits along the 93 km interconnector length in UK waters within a 50 km buffer of Hornsea Three.
Total cables and pipelines	3.77	-
Aggregate extraction and	d dredge disposal areas	
Application areas	4.36	8% of total application areas of 28.20 km ² .
Total Tier 2	226.51	-

Sensitivity of the receptor

- 3.13.2.8 Full discussion of the sensitivity of fish and shellfish VERs to temporary habitat loss is presented in section 3.11.1.6 *et seq.* which concludes that most species have a relatively low vulnerability to temporary habitat loss and disturbance. Those species which have specific habitat requirements, including sandeel and other demersal spawning species and shellfish species, are considered to have greater sensitivity. In the context of sandeel spawning habitats within the southern North Sea fish and shellfish study area, the total sandeel habitat as mapped by Jensen et al. (2010) covers approximately 33,566 km². Cumulative temporary habitat loss from Tier 1 projects is predicted to result in a loss of a small proportion of sandeel spawning habitat (see Figure 3.20 and 3.21 of volume 5, annex 3.1: Fish and Shellfish Technical Report for extent of these), with the vast majority of this (including all temporary habitat loss from Hornsea Three) occurring outside high intensity sandeel spawning habitats to the north. The predicted cumulative temporary habitat loss is also small in the context of the seabed sediment suitable for colonisation by sandeel (i.e. "preferred" sediment types as defined by Latto et al., 2013; see Figure 3.23 of volume 5, annex 3.1: Fish and Shellfish Technical Report) which extend over much of the southern North Sea fish and shellfish study area.
- Cumulative effects of habitat loss are likely to affect brown crab and lobster populations in the area inshore 3.13.2.9 of the Hornsea Three array area (i.e. along the offshore cable corridor), where potential overwintering, spawning and nursery habitats are likely to occur. Cumulative habitat losses within the Hornsea Three array area and the Hornsea Projects One and Two arrays are unlikely to affect brown crab and lobster overwintering, spawning or nursery habitats as the baseline characterisation indicated that these habitats primarily occur closer to the coast in inshore waters. These habitats are therefore more likely to be affected by Round 2 offshore wind farm projects and aggregate extraction activities, in addition to the aforementioned Round 3 export cabling, which are located in more inshore areas. As detailed in paragraph 3.13.2.4, the temporary habitat loss from these more inshore projects and activities is likely to be limited in extent at any one time and the proportion of available habitat affected is expected to be small. Cumulative effects of temporary habitat loss on Nephrops are likely to be limited, with the majority of effects expected within the Hornsea Three array area. This species is more likely to occur in deeper, muddy sand habitats such as Markham's Hole and Outer Silver Pit to the north of Hornsea Three. Most of the projects considered within this CEA (particularly offshore wind farms and aggregate extraction sites) largely occur within shallower areas, with sediments characterised by sand and gravel which are unsuitable for this species.
- 3.13.2.10 Most fish and shellfish receptors in the southern North Sea fish and shellfish study area are deemed to be of low vulnerability, high recoverability and of local to international importance within the southern North Sea fish and shellfish study area. The sensitivity of these receptors is therefore considered to be low.
- 3.13.2.11 Brown crab, European lobster and *Nephrops* are deemed to be of high vulnerability, medium to high recoverability and of regional importance within the southern North Sea fish and shellfish study area. The sensitivity of these receptors is therefore considered to be medium.
- 3.13.2.12 Sandeel and herring are deemed to be of high vulnerability, medium recoverability and of regional importance within the southern North Sea fish and shellfish study area. The sensitivity of these receptors is therefore considered to be medium.







Significance of the effect

- 3.13.2.13 Overall, the cumulative magnitude of the impact was deemed to be minor and therefore for those fish and shellfish receptors which have low sensitivity to this impact, the effect will be of minor adverse significance, which is not significant in EIA terms. For those species with medium sensitivity to this impact, it is also predicted that the effect will be of minor adverse significance and therefore not significant in EIA terms, for the following reasons:
 - For brown crab and lobster, temporary habitat loss effects will only occur as a result of Hornsea • Three cable installation (i.e. a relatively small proportion of the maximum area affected), cumulatively with ongoing aggregate extraction and Round 2 wind farm developments, with minimal interaction with the Hornsea Projects One and Two and Hornsea Three array areas;
 - For *Nephrops*, their key habitat within the area considered in the CEA are those habitats within Markham's Hole and the outer Silver Pit, with only Hornsea Three and two of the pipeline projects (i.e. PL3088 and PL2894) potentially interacting with these habitats;
 - For herring, there is no potential habitat loss interaction between the key spawning ground in this • part of the southern North Sea and Hornsea Three and other projects considered in the CEA; and
 - For sandeel, only a small proportion of sandeel habitats will be affected by the Tier 1 projects, with • the majority of these within low intensity sandeel spawning habitats and where effects of temporary habitat loss may occur, recovery of sandeels would be expected into these areas following cessation of these activities.
- 3.13.2.14 For migratory fish species, due to the relatively small scale of the impact, the low sensitivity and the absence of barrier effects, effects on migratory fish species (i.e. river lamprey, sea lamprey, allis shad, twaite shad and Atlantic salmon) designated as features of SACs/SCIs within the southern North Sea fish and shellfish study area (see section 3.7.5), are predicted to be of **minor** adverse significance, which is not significant in EIA terms.
- 3.13.2.15 Conclusions on the effect on the site integrity of European sites within the southern North Sea fish and shellfish study area are beyond the scope of this Environmental Statement. A full account of the screening and appropriate assessment is presented within the Report to Inform Appropriate Assessment (document reference number A5.2).

Tier 2

Magnitude of impact

3.13.2.16 The Tier 2 assessment includes all Tier 1 projects, all application aggregate extraction areas and the proposed cables and pipelines (see Table 3.24). The cumulative temporary habitat loss associated with the Tier 2 projects is predicted at up to 8.13 km² which when combined with the Tier 1 projects gives a total estimated temporary habitat loss for the Tier 2 assessment of 204.38 km².

3.13.2.17 The cumulative impact of temporary habitat loss is predicted to be of regional spatial extent, medium term duration, intermittent and reversible but with a relatively small proportion of the total loss occurring at any one time. It is predicted that the impact will affect the receptors directly. The magnitude is therefore, considered to be minor.

Sensitivity of the receptor

- 3.13.2.18 Most fish and shellfish receptors in the southern North Sea fish and shellfish study area are deemed to be of low vulnerability, high recoverability and of local to international importance within the southern North Sea fish and shellfish study area. The sensitivity of these receptors is therefore considered to be low.
- 3.13.2.19 Brown crab, European lobster and *Nephrops* are deemed to be of high vulnerability, medium to high recoverability and of regional importance within the southern North Sea fish and shellfish study area. The sensitivity of these receptors is therefore considered to be medium.
- 3.13.2.20 Sandeel and herring are deemed to be of high vulnerability, medium recoverability and of regional importance within the southern North Sea fish and shellfish study area. The sensitivity of these receptors is therefore considered to be medium.

Significance of the effect

- 3.13.2.21 Overall, the cumulative magnitude of the impact was deemed to be minor and therefore for those fish and shellfish receptors which have low sensitivity to this impact, the effect will be of minor adverse significance, which is not significant in EIA terms. For those species with medium sensitivity to this impact, it is also predicted that the effect will be of minor adverse significance and therefore not significant in EIA terms, for the following reasons:
 - For brown crab and lobster, temporary habitat loss effects will only occur as a result of Hornsea with the Hornsea Projects One and Two and Hornsea Three array areas;
 - these habitats;
 - part of the southern North Sea and Hornsea Three and other projects considered in the CEA; and
 - of these activities.



Three cable installation (i.e. a relatively small proportion of the maximum area affected), cumulatively with ongoing aggregate extraction and Round 2 wind farm developments, with minimal interaction

For Nephrops, their key habitat within the area considered in the CEA are those habitats within Markham's Hole and the outer Silver Pit, with only Hornsea Three, three of the pipeline projects (i.e. PL3088, PL2894 and PL0221 HS) and the Viking interconnector project potentially interacting with

For herring, there is no potential habitat loss interaction between the key spawning ground in this For sandeel, only a small proportion of sandeel habitats will be affected by the Tier 2 projects, with the majority of these within low intensity sandeel spawning habitats and where effects of temporary habitat loss may occur, recovery of sandeels would be expected into these areas following cessation





- 3.13.2.22 For migratory fish species, due to the relatively small scale of the impact, the low sensitivity and the absence of barrier effects, effects on migratory fish species (i.e. river lamprey, sea lamprey, allis shad, twaite shad and Atlantic salmon) designated as features of SACs/SCIs within the southern North Sea fish and shellfish study area (see section 3.7.5), are predicted to be of **minor** adverse significance, which is not significant in EIA terms.
- 3.13.2.23 Conclusions on the effect on the site integrity of European sites within the southern North Sea fish and shellfish study area are beyond the scope of this Environmental Statement. A full account of the screening and appropriate assessment is presented within the Report to Inform Appropriate Assessment (document reference number A5.2).

Tier 3

3.13.2.24 The only Tier 3 project which has been identified in the CEA with the potential to result in cumulative temporary habitat loss with Hornsea Three is the Bacton Gas Terminal Coastal Defence Scheme. There is, however, currently no information on the impact of the Bacton Gas Terminal Coastal Defence Scheme on fish and shellfish ecology receptors, although the Scoping Report (Royal Haskoning, 2016) for this project has identified that smothering due to placement of sediment on the nourishment zone (i.e. considered for the purposes of the Hornsea Three assessment as temporary habitat loss; see Table 3.11) will be an impact to be assessed in the EIA. Therefore, no quantification of Tier 3 cumulative impacts is possible at this stage.

Cumulative temporary increases in suspended sediment concentrations (SSC) and sediment deposition as a result of offshore wind farm construction and aggregate extraction activities.

Tier 1

3.13.2.25 There is potential for cumulative impacts from increased SSC and associated sediment deposition to occur during the construction of Hornsea Three and aggregate extraction activities within one tidal excursion (see Table 3.23 and volume 2, chapter 1: Marine Processes).

Magnitude of impact

3.13.2.26 The licensed aggregate extraction area Humber 3 (484) is located 43 km from the Hornsea Three array area and is immediately adjacent to the Hornsea Three offshore cable corridor (see Figure 3.6). The aggregate extraction area Humber 4 and 7 (506) is located 13 km from the Hornsea Three array area and 8 km from the Hornsea Three offshore cable corridor (see Figure 3.6).

- 3.13.2.27 The target material in marine aggregate areas is sands and gravels. The aggregate deposits in this region are generally understood to contain <5% fines (silt and clay) and therefore the concentrations of this fraction in the overflow from the dredging vessels are anticipated to be relatively low. Aggregate extraction operations may release sediment into the water column through overspill and/or screening. The spatial extent of this plume will largely be determined by the sediments being extracted and the local hydrodynamic regime, with heavier gravel-sized particles settling rapidly at the discharge point, whilst sand-sized particles typically settling within about 250 m to 500 m and within 5 km where tidal currents are strong (volume 2, chapter 1: Marine Processes).
- 3.13.2.28 Plume dispersion modelling results for Humber 3 (Area 484) showed that the maximum extent of a turbid plume resulting from dredging activity would be 15.5 km (ABPmer, 2013b). Maximum increases in nearseabed concentrations could exceed 600 mg/l in close proximity to the dredger within the application areas for a period of one hour, before reducing to approximately 50 to 150 mg/l for the remainder of the dredging period. It is expected that a return to near background concentrations would take approximately four days during spring tides or slightly longer during neap tides. The maximum sedimentation thickness resulting from the dredge plumes is expected to be approximately 1 mm in very close proximity to the dredge location, though the settled material will be transitory with the changing flood/ebb and spring/neap variations in the tidal currents (ABPmer, 2013b). Deposition of dispersed sediment resulting from cable laying activities in Hornsea Three at aggregate extraction areas is considered to be low, as levels of deposition resulting from cable laying is predicted to be approximately 0.06 m within 100 m from the Hornsea Three offshore cable corridor (volume 2, chapter 1: Marine Processes).
- 3.13.2.29 The turbid plume arising from the dredging activities at Humber 4 and 7 (506; see Figure 3.6) is predicted to extend between 2.5 to 4 km to the north northwest and between 2 to 3 km to the south southwest of the area (ABPmer, 2010). Depth averaged increases in SSC of between 50 and 70 mg/l above background levels would be likely to occur within the dredging area and in the streamline of the dredger at Area 506 (ABPmer, 2010). Outside of the dredging area, SSC of 50 mg/l above background levels would be likely to occur. The plume was predicted to extend no further than 4 km north northwest or 3 km south southwest and at this point, the predicted increase in SSC was less than 10 mg/l. In terms of deposition the dredging footprint based on the maximum design scenario was predicted to extend up to 2 km (ABPmer, 2010).
- 3.13.2.30 The plumes arising from both aggregate extraction-related dredging activity and the Hornsea Three extraction activity are generally predicted to coalesce together, creating a larger plume with concentrations similar to the alone activities, as opposed to an additive plume with a higher concentration (volume 2, chapter 1: Marine Processes). It is considered that activities would mostly likely cause an additive plume of higher concentrations only if cable installation for Hornsea Three took place at the same time and in the vicinity of the eastern margin of Humber 4 and 7 (Area 506) aggregate extraction area, although this is predicted to cause a maximum additive plume of only a few 10's mg/l over the construction of Hornsea Three alone, as described in paragraphs 3.11.1.23 et seq. (see also volume 2, chapter 1: Marine Processes). These higher concentration plumes would also be short lived, persisting for no longer than a few hours.







3.13.2.31 The cumulative impact of increases in SSC and associated sediment deposition from Tier 1 projects is predicted to be of local to regional spatial extent, short term duration, intermittent and reversible. It is predicted that the impact will affect the receptor directly and indirectly. The magnitude is therefore considered to be minor.

Sensitivity of the receptor

- 3.13.2.32 The sensitivity of fish and shellfish VERs to increases in SSC and associated sediment deposition is fully discussed in paragraphs 3.11.1.30 *et seq.* Fish and most shellfish receptors within the southern North Sea fish and shellfish study area are deemed to be of low vulnerability, high recoverability and of local to international importance. The sensitivity of the receptor is therefore considered to be low.
- 3.13.2.33 Brown crab and lobster are deemed to be of medium vulnerability, high recoverability and regional importance in the southern North Sea fish and shellfish study area. The sensitivity of the receptor is therefore, considered to be low.

Significance of the effect

- 3.13.2.34 Overall, the sensitivity of fish and shellfish receptors to cumulative increases in SSC and associated sediment deposition, is considered to be low and the magnitude of the cumulative impact is deemed to be minor. The effect will, therefore, be of **minor** adverse significance, which is not significant in EIA terms.
- 3.13.2.35 Due to the small scale of the impact, the large distance between projects considered in the CEA (i.e. primarily located in offshore areas) and SACs/SCIs and the low sensitivity of receptors, effects on migratory fish species (i.e. river lamprey, sea lamprey, allis shad, twaite shad and Atlantic salmon) designated as features of SACs/SCIs within the southern North Sea fish and shellfish study area (see section 3.7.5), are predicted to be of **negligible** significance, which is not significant in EIA terms.
- 3.13.2.36 Conclusions on the effect on the site integrity of European sites within the southern North Sea fish and shellfish study area are beyond the scope of this Environmental Statement. A full account of the screening and appropriate assessment is presented within the Report to Inform Appropriate Assessment (document reference number A5.2).

Tier 2

Magnitude of impact

- 3.13.2.37 The Tier 2 assessment includes Hornsea Three together with application aggregate extraction areas within one tidal excursion, which have been considered in volume 2, chapter 1: Marine Processes.
- 3.13.2.38 The application aggregate extraction area 483 is located 14 km from the Hornsea Three array area and 2 km from the Hornsea Three offshore cable corridor, respectively (see Figure 3.6).

- 3.13.2.39 As discussed in paragraph 3.13.2.27, the concentrations of fines in the overflow from the dredging vessels are anticipated to be relatively low. The spatial extent of the plume will largely be determined by the sediments being extracted and the local hydrodynamic regime: heavier gravel-sized particles will settle rapidly at the discharge point, whilst sand-sized particles typically settle within about 250 m to 500 m, and within 5 km where tidal currents are strong (volume 2, chapter 1: Marine Processes).
- 3.13.2.40 Plume dispersion modelling results for application area 483 showed that the maximum extent of a turbid plume resulting from dredging activity would be 17.0 km (ABPmer, 2013b). Maximum increases in nearseabed concentrations could exceed 600 mg/l near to the dredger for a period of 1 hour, before reducing to approximately 50 to 150 mg/l for the remainder of the dredging period. It is expected that a return to near background concentrations would take approximately four days during spring tides or slightly longer during neap tides. The maximum sedimentation thickness resulting from the dredge plumes is expected to be approximately 1 mm in very close proximity to the dredge location, though the settled material will be transitory with the changing flood/ebb and spring/neap variations in the tidal currents (ABPmer, 2013b). Deposition of dispersed sediment resulting from cable laying activities in Hornsea Three at aggregate dredging areas is considered to be low, as levels of deposition resulting from cable laying is predicted to be approximately 0.06 m within 100 m from the Hornsea Three offshore cable corridor (volume 2, chapter 1: Marine Processes).

Sensitivity of the receptor

- 3.13.2.41 The sensitivity of fish and shellfish VERs to increases in SSC and associated sediment deposition is fully discussed in paragraphs 3.11.1.30 et seq. Fish and most shellfish receptors within the southern North Sea fish and shellfish study area are deemed to be of low vulnerability, high recoverability and of local to international importance. The sensitivity of the receptor is therefore considered to be low.
- 3.13.2.42 Brown crab and lobster are deemed to be of medium vulnerability, high recoverability and regional importance in the southern North Sea fish and shellfish study area. The sensitivity of the receptor is therefore, considered to be low.

Significance of the effect

- 3.13.2.43 Overall, the sensitivity of fish and shellfish receptors to cumulative increases in SSC and associated sediment deposition, is considered to be low and the magnitude of the cumulative impact is deemed to be minor. The effect will, therefore, be of **minor** adverse significance, which is not significant in EIA terms.
- 3.13.2.44 Due to the small scale of the impact, the large distance between projects considered in the CEA (i.e. primarily located in offshore areas) and SACs/SCIs and the low sensitivity of receptors, effects on migratory fish species (i.e. river lamprey, sea lamprey, allis shad, twaite shad and Atlantic salmon) designated as features of SACs/SCIs within the southern North Sea fish and shellfish study area (see section 3.7.5), are predicted to be of **negligible** significance, which is not significant in EIA terms.







3.13.2.45 Conclusions on the effect on the site integrity of European sites within the southern North Sea fish and shellfish study area are beyond the scope of this Environmental Statement. A full account of the screening and appropriate assessment is presented within the Report to Inform Appropriate Assessment (document reference number A5.2).

Tier 3

3.13.2.46 No Tier 3 projects were identified.

Cumulative effect of underwater noise from piling operations at other offshore wind farm sites.

Tier 1

Magnitude of impact

- 3.13.2.47 The greatest risk of cumulative impacts of underwater noise on fish and shellfish species has been identified as being that produced by impact piling during the construction phase at other offshore wind farm sites in the southern North Sea fish and shellfish study area. Injury or mortality of fish from piling noise would not be expected to occur cumulatively due to the small range within which potential injury effects would be expected (i.e. predicted to occur within tens to hundreds of metres of piling activity within each of the offshore wind farm projects) and the large distances between offshore wind farm projects. Cumulative effects of underwater noise are therefore discussed in the context of behavioural effects, particularly on spawning or nursery habitats.
- 3.13.2.48 As discussed in paragraph 3.12.1.3, the CEA has been based on information available in Environmental Statements where available and it is noted that the project parameters guoted in Environmental Statements are often refined during the determination period of the application or post consent. The assessments presented within this assessment are therefore considered to be conservative, with the level of impact on fish and shellfish ecology expected to be reduced from those presented here.

- 3.13.2.49 This CEA has been based on information available in Environmental Statements where available. It is noted however, that the project parameters quoted in Environmental Statements, particularly offshore wind farms, are often refined during the determination period of the application or post consent. Specifically, it is noted that the Applicant for Hornsea Project One has gained consent for an overall maximum number of turbines within Hornsea Project One of 240, as opposed to 332 assumed within this CEA and it is now known that Hornsea Project One 'as built' will consist of 174 turbines (see paragraph 3.12.1.3). Similarly, Hornsea Project Two has gained consent for an overall maximum number of turbines within Hornsea Project Two of 300, as opposed to 360 assumed within this CEA. The assessment for Hornsea Three has been undertaken on the basis of a design envelope for Hornsea Project One of up to 332 turbines as presented in the submission documentation in July 2013 and for Hornsea Project Two of up to 360 turbines as presented in the submission documentation in January 2015. However, as the Secretary of State has awarded Development Consent for a maximum of 240 turbines for Hornsea Project One and 300 turbines for Hornsea Project Two (with further reductions for the "as built" projects), the level of impact on fish and shellfish ecology, e.g. duration of piling activity, will be considerably reduced from those presented here.
- 3.13.2.50 The Tier 1 assessment includes other consented offshore wind farm projects with a CfD in the southern North Sea within a representative 100 km buffer around the Hornsea Three array (see Table 3.23) including the Round 2 offshore wind farm projects Triton Knoll and the Hornsea Project Two Round 3 offshore wind farm project.
- 3.13.2.51 Piling operations will represent intermittent occurrences at these offshore wind farm sites with each individual piling event likely to be similar in duration to those at Hornsea Three. For Hornsea Three the temporal maximum design scenario for piling duration is for jacket foundations with up to four hours per pile (see Table 3.11). For many other offshore wind farm projects monopile foundations have been assumed to represent the maximum design scenario. It should be noted that the cumulative noise assessment has been based on information and assessments, where available, as presented in the respective Environmental Statements (see paragraph 3.12.1.3). Construction timescales, as outlined in Table 3.22, are indicative and subject to change.







- 3.13.2.52 For the purposes of this assessment the full length of the construction periods for all cumulative projects (i.e. 2019 to 2032 or 14 years; see Table 3.22) have been considered for potential cumulative effects due to a lack of data or information regarding piling timescales for these projects. Based on the maximum design scenario for piling duration at Hornsea Three and the maximum design scenarios for piling duration for the other Tier 1 offshore wind farms (see Table 3.25), piling activities will occur over a maximum of 836 days over 14 years, equating to approximately 16% of the 14 year cumulative construction period. This is considered to be highly precautionary, however, since the duration of piling events is likely to be shorter, in most cases, and simultaneous piling operations (between and within offshore wind farm sites) will also result in a reduction in the total piling duration. The construction periods specified for other projects in Table 3.25 are also likely to include the combination of onshore and offshore construction periods and as such projects are likely screened into the Tier 1 assessment that may, in reality, not overlap temporally with the construction period of Hornsea Three.
- 3.13.2.53 The following paragraphs describe the spatial extents of potential behavioural effects on fish and shellfish species, as described in the impact assessments for the Tier 1 offshore wind farms. Each of the impact assessments consider the maximum design scenario for hammer energy and/or the largest pile diameter and therefore result in the greatest propagation ranges. It should be noted, however, that the project specific assessments may have used behavioural response criteria which differ from the approach used for Hornsea Three and from the other projects in the CEA. The project specific assessments were undertaken using the best scientific evidence available at the time that the assessments were drafted. For example, the Triton Knoll assessment used the dB_{ht} approach (RWE, 2012), while Hornsea Project Two used the McCauley et al. (2000) criteria (see paragraph 3.11.1.66) to establish behavioural response ranges for fish species (Smart Wind, 2015). However, as detailed in paragraph 3.11.1.51 et seq., more recent papers on the effects of underwater noise on fish and shellfish species have highlighted the lack of clear evidence to support setting thresholds for impacts on fish and shellfish receptors (Hawkins and Popper, 2016; Popper et al., 2014). These papers have highlighted some of the shortcomings of historic impact assessments, including the use of broad criteria for injury and behavioural effects based on limited studies. As such, it is not appropriate to make direct comparisons between the behavioural response ranges across projects, however the following paragraphs do give an indication of the extents of behavioural responses from fish and shellfish to support this CEA.
- 3.13.2.54 The Triton Knoll assessment predicted (for hammer energies of up to 2,700 kJ and piling durations of up to four hours) that behavioural effects would be expected to maximum distances of 42 km for herring, and 20 km for flatfish species (i.e. lemon sole and sole). No spawning or nursery habitats in the region were predicted to be affected by the elevated noise levels associated with this project (TKOWFL, 2012).

Table 3.25: Cumulative piling durations for Hornsea Three and offshore wind farms within a representative 100 km buffer of Hornsea Three.

Project	Maximum design scenario for piling duration (hours)	Source		
Tier 1 offshore wind farms				
Hornsea Three	7,392	See Table 3.11.		
Triton Knoll	1,152	Maximum piling duration of four hours per foundation, with up to 288 foundations (RWE, 2012).		
Hornsea Project Two	11,522	Piling of a maximum of 1,648 piles for jacket foundations, with up to six hours per pile (Smart Wind, 2015)		
Total Tier 1	20,066	-		
Tier 2 offshore wind farms				
Dogger Bank Creyke Beck A&B	5,400	Maximum piling duration of 18 hours per foundation, with a maximum of 300 foundations (Forewind, 2013).		
Dogger Bank Teesside B (now Sofia offshore wind farm)	4,056	Total piling duration taken from Environmental Statement (Forewind, 2014) based on maximum of 200 turbines.		
Total Tier 2	29,522	-		
Tier 3 offshore wind farms	1	1		
Norfolk Vanguard	762	Maximum piling time as per Vattenfall (2017).		
Total Tier 3	30,284	-		







- 3.13.2.55 The Hornsea Project Two impact assessment (SMart Wind, 2015) assessed two maximum design scenarios for effects of underwater noise: a spatial maximum design scenario including up to 225 monopile foundations with a maximum hammer energy of 3,000 kJ, and a temporal maximum design scenario including piling of up to 120 jacket foundations for 15 MW turbines, with a maximum hammer energy of 1,700 kJ (both scenarios assumed substations and accommodation platforms would be on jacket foundations installed with a maximum hammer energy of 2,300 kJ). The maximum duration for pile driving at Hornsea Project Two is summarised in Table 3.25. The Hornsea Project Two impact assessment predicted behavioural effects (using the noise levels quoted by McCauley et al. (2000); see paragraph 3.11.1.66) to ranges of 13 to 34 km for pelagic fish and 10 to 26 km for demersal fish (assuming the 3,000 kJ hammer energy). The assessment predicted minor adverse effects on fish spawning and nursery habitats in the southern North Sea fish and shellfish study area, with relatively small proportions of these habitats (e.g. sandeel, plaice and whiting) affected during piling operations. No significant effects were predicted on herring spawning, due to the distance between the Hornsea Project Two array area and the main spawning habitat for this population off Flamborough Head. No barrier effects were predicted for migratory fish species and therefore a minor adverse effect was also predicted for these species.
- 3.13.2.56 The cumulative impact of underwater noise on fish and shellfish is predicted to be of regional spatial extent, medium term duration (i.e. cumulatively over approximately fourteen years, see paragraph 3.13.2.52), intermittent and reversible. It is predicted that the impact will affect the receptor directly. The magnitude is therefore, considered to be minor.

Sensitivity of the receptor

- 3.13.2.57 Sensitivities of fish and shellfish receptors to underwater noise are fully detailed in paragraph 3.11.1.51 et seq. Fish injury as a result of piling noise would only be expected in the immediate vicinity of piling operations, and the area within which effects on fish larvae would be expected is similarly small, though it is unclear whether effects on fish larvae would include injury or mortality (paragraph 3.11.1.58). Effects on shellfish species are also predicted to be limited as these species are considered to be less sensitive to noise than fish species or would only be affected at ranges much less than those predicted for fish (paragraph 3.11.1.63).
- 3.13.2.58 Behavioural effects on fish species as a result of piling noise are predicted to be dependent on the nature of the receptors, with larger impact ranges predicted for pelagic fish than for demersal fish species. The predicted behavioural response may be sufficient to result in temporary avoidance of these areas by these species, with some temporary redistribution of fish in the wider area between the affected areas. Between piling events, fish may resume normal behaviour and distribution, as evidenced by work of McCauley et al. (2000) which showed that fish returned to normal behavioural patterns within 14 to 30 minutes after the cessation of seismic airgun firing. However, there are some uncertainties over the response of fish to intermittent piling over a prolonged period of time and the extent that behavioural reactions will cause a negative effect in individuals (Mueller-Blenke et al., 2010).

- 3.13.2.59 As discussed in paragraph 3.11.1.61 et seq., the proportions of fish spawning and nursery habitats predicted to be affected by underwater noise from piling operations are expected to be small, particularly in the context of available spawning and nursery habitats within the southern North Sea fish and shellfish study area (particularly for pelagic spawning species). The spread of behavioural impact ranges predicted for the different Tier 1 offshore wind farms reflects some of the uncertainty associated with behavioural effects criteria (as discussed in paragraph 3.11.1.61), with any behavioural effects also dependent on factors such as type of fish, its sex, age and condition, stressors to which the fish is or has been exposed or the reasons and drivers for the fish being in the area.
- 3.13.2.60 Effects on migratory species are likely to be limited to behavioural effects within the ranges discussed for the Tier 1 offshore wind farm projects above. Shad, being more sensitive to the acoustic pressure component of piling noise, would be expected to be affected according to the ranges presented for herring, while European eel, lamprey species, sea trout, Atlantic salmon and European smelt are likely to be affected to relatively smaller ranges. Due to the distance between the piling operations at these locations and the coast, there is no potential for piling noise to represent a barrier to migratory species for the projects shown in Figure 3.6. The other Round 2 and Round 3 projects included in the cumulative assessment predicted no significant effects on migratory fish species.
- 3.13.2.61 Herring, sprat, cod, whiting, allis and twaite shad and European eel are considered to be of medium vulnerability, high recoverability and of regional to international importance. The sensitivity of these receptors is therefore considered to be medium.
- 3.13.2.62 All other fish and shellfish VERs within the southern North Sea fish and shellfish study area are deemed to be of low vulnerability, high recoverability and of local to international importance. The sensitivity of these receptors is therefore considered to be low.

Significance of the effect

- 3.13.2.63 Overall, the magnitude of the cumulative impact is deemed to be minor and for those fish and shellfish receptors with low sensitivity, the effect will be of **minor** adverse significance, which is not significant in EIA terms. For those species of medium sensitivity, the effect is also predicted to be of minor adverse significance and therefore not significant in EIA terms, for the following reasons:
 - including the possibility of seasonal restrictions on piling operations; and



For herring, although this is a species known to be sensitive to underwater noise, the key spawning habitats for this species are too great a distance from the Hornsea Three array area and offshore cable corridor and Hornsea Project Two to be affected by subsea noise and therefore significant effects are not predicted on this population. It is understood that the Triton Knoll offshore wind farms will be taking appropriate measures to minimise effects on herring spawning during piling operations,

Whiting, sprat and cod spawning and nursery habitats occur over a large area across the wider southern North Sea, including in the vicinity of the projects considered in the CEA, and while behavioural effects may occur as a result of cumulative piling, these are likely to be intermittent





occurrences across a 14 year period with only a limited proportion of spawning and nursery habitats (in the context of the wider habitat availability) affected at any one time. Any such behavioural effects on these species will be temporary and reversible.

- 3.13.2.64 Due to the distance between piling operations and the coast, the low to medium sensitivity of receptors and the absence of barrier effects, effects on migratory fish species (i.e. river lamprey, sea lamprey, allis shad, twaite shad and Atlantic salmon) designated as features of SACs/SCIs within the southern North Sea fish and shellfish study area (see section 3.7.5), are predicted to be of **minor** adverse significance, which is not significant in EIA terms.
- 3.13.2.65 Conclusions on the effect on the site integrity of European sites within the southern North Sea fish and shellfish study area are beyond the scope of this Environmental Statement. A full account of the screening and appropriate assessment is presented within the Report to Inform Appropriate Assessment (document reference number A5.2).

Tier 2

Magnitude of impact

- 3.13.2.66 The Tier 2 assessment includes all Tier 1 projects and consented Round three projects without CfDs in the southern North Sea within a representative 100 km buffer around the Hornsea Three array (see Table 3.23) i.e. Dogger Bank Creyke Beck A and B, and Dogger Bank Teesside B (now Sofia offshore wind farm). As discussed in paragraph 3.13.2.48, the CEA has been based on information available in Environmental Statements, noting that the project parameters quoted in Environmental Statements are often refined during the determination period of the application or post consent. The assessments presented within this assessment are therefore considered to be conservative, with the level of impact on fish and shellfish ecology expected to be reduced from those presented here.
- 3.13.2.67 As detailed in paragraph 3.13.2.51, piling operations will represent intermittent occurrences at these offshore wind farm sites with each individual piling event likely to be similar in duration to those at Hornsea Three. As per the Tier 1 assessment, for the purposes of the Tier 2 assessment, the full length of the construction periods for all cumulative projects (i.e. 2019 to 2032 or 14 years; see Table 3.22) have been considered for potential cumulative effects due to a lack of data or information regarding piling timescales for these projects. Based on the maximum design scenario for piling duration at Tier 1 and Tier 2 offshore wind farm projects (see Table 3.25), piling activities will occur over a maximum of 1,230 days over 14 years, equating to approximately 24% of the 14 year cumulative construction period. This is considered to be highly precautionary, however, since the duration of piling events is likely to be shorter, in most cases, and simultaneous piling operations (between and within offshore wind farm sites) will also result in a reduction in the total piling duration (although potentially an increase in the spatial extent). The construction periods specified for other projects in Table 3.25 are also likely to include the combination of onshore and offshore construction periods and as such projects are likely screened into the Tier 2 assessment that may, in reality, not overlap temporally with the construction period of Hornsea Three.

- species, as described in the impact assessments for the Tier 2 offshore wind farms. Each of the impact assessments consider the maximum design scenario for hammer energy and/or the largest pile diameter and therefore result in the greatest propagation ranges. As discussed in paragraph 3.13.2.53, the project specific assessments used behavioural response criteria which differ from the approach used for Hornsea Three and from the other projects in the CEA. The project specific assessments were undertaken using the best scientific evidence available at the time that the assessments were drafted, although as detailed in paragraph 3.11.1.51 et seq., i.e. the Dogger Bank Creyke Beck and Teesside B assessments both used the McCauley et al. (2000) criteria (see paragraph 3.11.1.66) to establish behavioural response ranges for fish species (Forewind, 2013; Forewind, 2014). More recent papers on the effects of underwater noise on fish and shellfish species have highlighted the lack of clear evidence to support setting thresholds for impacts on fish and shellfish receptors (Hawkins and Popper, 2016; Popper et al., 2014). These papers have highlighted some of the shortcomings of historic impact assessments, including the use of broad criteria for injury and behavioural effects based on limited studies. As such, it is not appropriate to make direct comparisons between the behavioural response ranges across projects, however the following paragraphs do give an indication of the extents of behavioural responses from fish and shellfish to support this CEA.
- 3.13.2.69 The Dogger Bank Crevke Beck assessment (Forewind, 2013) assessed the effects of piling using hammer energies of up to 2,300 kJ for up to 18 hours per jacket foundation. The Creyke Beck assessment predicted behavioural effects to ranges of 9.5 to 20 km for pelagic species and 7.5 to 20 km for demersal species (assuming a 2,300 kJ hammer energy). The assessment predicted minor adverse effects on fish spawning and nursery habitats in the southern North Sea fish and shellfish study area (specifically sandeel and herring spawning and nursery habitats). For herring this was due to the small proportion of historic spawning habitats affected (no effects were predicted in areas of recent spawning activity (e.g. the Banks spawning habitat at Flamborough Head), while noise impacts were also not predicted to significantly overlap with areas characterised by high sandeel abundances. No barrier effects were predicted for migratory fish species and therefore a minor adverse effect was also predicted for these species.



3.13.2.68 The following paragraphs describe the spatial extents of potential behavioural effects on fish and shellfish





- 3.13.2.70 The Dogger Bank Teesside A and Dogger Bank Teesside B (now Sofia offshore wind farm) assessment (Forewind, 2014) assessed a maximum design scenario of piling of jacket foundations using hammer energies of up to 2,300 kJ for up to 18 hours per jacket foundation. This assessment assumed a maximum of 400 turbines across both sites (i.e. 200 turbines in each Dogger Bank Teesside A and Dogger Bank Teesside B (now Sofia offshore wind farm), although due to Dogger Bank Teesside A being outside the representative 100 km buffer from Hornsea Three, the duration presented for this project in Table 3.25 is for the 200 turbines within Dogger Bank Teesside B (now Sofia offshore wind farm) only (i.e. excluding the 200 turbines within Teesside A). The Dogger Bank Teesside assessment predicted behavioural effects in the ranges of 10 to 19.5 km for pelagic species and 7 to 15.5 km for demersal species at the 2,300 kJ hammer energy. The assessment predicted minor adverse effects on fish spawning and nursery habitats in the southern North Sea fish and shellfish study area (specifically sandeel and herring spawning and nursery habitats). For herring this was due to the small proportion of historic spawning habitats affected; no effects were predicted in areas of recent spawning activity (e.g. the Banks spawning habitat at Flamborough Head). Underwater noise from piling was predicted to affect a small area of high density sandeel habitat, with no impacts on the high density areas in the west of the Dogger Bank Zone. No barrier effects were predicted for migratory fish species and therefore a minor adverse effect was also predicted for these species.
- 3.13.2.71 The cumulative impact of underwater noise on fish and shellfish as a result of Tier 2 projects is predicted to be of regional spatial extent, medium term duration (i.e. cumulatively over approximately fourteen years), intermittent and reversible. It is predicted that the impact will affect the receptor directly. The magnitude is therefore, considered to be minor.

Sensitivity of the receptor

- 3.13.2.72 The sensitivities of fish and shellfish receptors to underwater noise are discussed above in paragraph 3.13.2.57 et seq. and in full detail in paragraph 3.11.1.51 et seq. As discussed in paragraph 3.13.2.61, herring, sprat, cod, whiting, allis and twaite shad and European eel are considered to be of medium vulnerability, high recoverability and of regional to international importance. The sensitivity of these receptors is therefore considered to be medium.
- 3.13.2.73 All other fish and shellfish VERs within the southern North Sea fish and shellfish study area are deemed to be of low vulnerability, high recoverability and of local to international importance. The sensitivity of these receptors is therefore considered to be low.

Significance of the effect

- 3.13.2.74 Overall, the magnitude of the cumulative impact from Tier 2 projects is deemed to be minor and for those fish and shellfish receptors with low sensitivity, the effect will be of minor adverse significance, which is not significant in EIA terms. For those species of medium sensitivity, the effect is also predicted to be of minor adverse significance and therefore not significant in EIA terms, for the following reasons:
 - and
 - on these species will be temporary and reversible.
- 3.13.2.75 Due to the distance between piling operations and the coast, the low to medium sensitivity of receptors and the absence of barrier effects, effects of Tier 2 projects on migratory fish species (i.e. river lamprey, sea lamprey, allis shad, twaite shad and Atlantic salmon) designated as features of SACs/SCIs within the southern North Sea fish and shellfish study area (see section 3.7.5), are predicted to be of minor adverse significance, which is not significant in EIA terms.
- 3.13.2.76 Conclusions on the effect on the site integrity of European sites within the southern North Sea fish and shellfish study area are beyond the scope of this Environmental Statement. A full account of the screening and appropriate assessment is presented within the Report to Inform Appropriate Assessment (document reference number A5.2).



For herring, although this is a species known to be sensitive to underwater noise, the key spawning habitats for this species are too great a distance from Tier 1 projects and the Dogger Bank Creyke Beck, and Dogger Bank Teesside A and Dogger Bank Teesside B (now Sofia offshore wind farm);

Whiting, sprat and cod spawning and nursery habitats occur over a large area across the wider southern North Sea, including in the vicinity of the projects considered in the CEA, and while behavioural effects may occur as a result of cumulative piling, these are likely to be intermittent occurrences across a 14 year period with only a limited proportion of spawning and nursery habitats (in the context of the wider habitat availability) affected at any one time. Any such behavioural effects





Tier 3

Magnitude of impact

- 3.13.2.77 The Tier 3 assessment includes all Tier 3 projects and the proposed Norfolk Vanguard offshore wind farm. Information relating to the effects of underwater noise on fish and shellfish receptors comes from the Preliminary Environmental Information Report for the project (Vattenfall, 2017). As per the Tier 1 and 2 assessments, for the purposes of the Tier 3 assessment, the full length of the construction periods for all cumulative projects (i.e. 2019 to 2032 or 14 years; see Table 3.22) have been considered for potential cumulative effects due to a lack of data or information regarding piling timescales for these projects. Based on the maximum design scenario for piling duration at Tier 1, 2 and 3 offshore wind farm projects (see Table 3.25), piling activities will occur over a maximum of 1,261 days over 14 years, equating to approximately 25% of the 14 year cumulative construction period. As discussed for Tier 1 and Tier 2, this is considered to be highly precautionary due to piling events likely being shorter, in most cases, and simultaneous piling operations (between and within offshore wind farm sites) also resulting in a reduction in the total piling duration (although potentially an increase in the spatial extent). The construction periods specified for other projects in Table 3.25 are also likely to include the combination of onshore and offshore construction periods and as such projects are likely screened into the Tier 3 assessment that may, in reality, not overlap temporally with the construction period of Hornsea Three.
- 3.13.2.78 The Norfolk Vanguard PEIR (Vattenfall, 2017) assessed the effects of piling using hammer energies of up to 5,000 kJ to install 129 monopile foundations (i.e. 120 wind turbine generators and five offshore platforms, two met masts and two LiDAR) with piling durations of up to 6 hours per foundation. Effects of TTS were predicted to maximum ranges of up to 31 km from for all fish groups, with behavioural effects occurring within this and potentially across wider area depending on the hearing ability of species considered. The assessment considered that effects on spawning grounds of a number of species, including sole, plaice, lemon sole, mackerel, sea bass, cod, whiting, sprat, elasmobranchs, sandeel, herring and diadromous fish. The assessment predicted minor adverse effects on fish spawning and nursery habitats in the southern North Sea fish and shellfish study area due to the relatively small proportion of spawning habitats in this area that would be affected by intermittent piling activity. This included herring, which are not known to have important spawning habitats in the vicinity of the Norfolk Vanguard project area (Vattenfall, 2017). No barrier effects were predicted for migratory fish species and therefore a minor adverse effect was also predicted for these species (Vattenfall, 2017).
- 3.13.2.79 The cumulative impact of underwater noise on fish and shellfish as a result of Tier 3 projects is predicted to be of regional spatial extent, medium term duration (i.e. cumulatively over approximately fourteen years), intermittent and reversible. It is predicted that the impact will affect the receptor directly. The magnitude is therefore, considered to be minor.

Sensitivity of the receptor

- 3.13.2.80 The sensitivities of fish and shellfish receptors to underwater noise are discussed above in paragraph 3.13.2.57 et seg. and in full detail in paragraph 3.11.1.51 et seg. As discussed in paragraph 3.13.2.61, herring, sprat, cod, whiting, allis and twaite shad and European eel are considered to be of medium vulnerability, high recoverability and of regional to international importance. The sensitivity of these receptors is therefore considered to be medium.
- 3.13.2.81 All other fish and shellfish VERs within the southern North Sea fish and shellfish study area are deemed to be of low vulnerability, high recoverability and of local to international importance. The sensitivity of these receptors is therefore considered to be low.

Significance of the effect

- 3.13.2.82 Overall, the magnitude of the cumulative impact from Tier 3 projects is deemed to be minor and for those fish and shellfish receptors with low sensitivity, the effect will be of minor adverse significance, which is not significant in EIA terms. For those species of medium sensitivity, the effect is also predicted to be of **minor** adverse significance and therefore not significant in EIA terms, for the following reasons:
 - For herring, although this is a species known to be sensitive to underwater noise, the key spawning • project.
 - Whiting, sprat and cod spawning and nursery habitats occur over a large area across the wider on these species will be temporary and reversible.
- 3.13.2.83 Due to the distance between piling operations and the coast, the low to medium sensitivity of receptors and the absence of barrier effects, effects of Tier 3 projects on migratory fish species (i.e. river lamprey, sea lamprey, allis shad, twaite shad and Atlantic salmon) designated as features of SACs/SCIs within the southern North Sea fish and shellfish study area (see section 3.7.5), are predicted to be of minor adverse significance, which is not significant in EIA terms.
- 3.13.2.84 Conclusions on the effect on the site integrity of European sites within the southern North Sea fish and shellfish study area are beyond the scope of this Environmental Statement. A full account of the screening and appropriate assessment is presented within the Report to Inform Appropriate Assessment (document reference number A5.2).



habitats for this species are too great a distance from Tier 1 and 2 projects and the Norfolk Vanguard

southern North Sea, including in the vicinity of the projects considered in the CEA, and while behavioural effects may occur as a result of cumulative piling, these are likely to be intermittent occurrences across a 14 year period with only a limited proportion of spawning and nursery habitats (in the context of the wider habitat availability) affected at any one time. Any such behavioural effects





Operation and maintenance phase 3.13.3

Cumulative long term loss of fish and shellfish habitats from offshore wind farm infrastructure and cables and pipelines.

- Cumulative long term habitat loss is predicted to occur as a result of the presence of Hornsea Three 3.13.3.1 infrastructure, offshore wind farms which are consented or under construction, cables and pipelines and oil and gas decommissioning activities within a representative 50 km buffer of Hornsea Three (see Table 3.23 and Figure 3.6). Long term habitat loss may result from the physical presence of foundations, scour protection and cable/pipeline protection, which are assumed to be in place for the lifetime of the relevant offshore wind, cable or pipeline projects and potentially beyond the lifetime of these projects.
- 3.13.3.2 As discussed in paragraphs 3.12.1.3 and 3.13.2.2, the CEA has been based on information available in Environmental Statements where available and it is noted that the project parameters quoted in Environmental Statements are often refined during the determination period of the application or post consent. The assessments presented within this assessment are therefore considered to be conservative (e.g. particularly with respect to Hornsea Project One and Hornsea Project Two), with the level of impact on fish and shellfish ecology expected to be reduced from those presented here.

Tier 1

Magnitude of impact

- 3.13.3.3 The predicted cumulative long term habitat loss from all Tier 1 projects is presented in Table 3.26. The cumulative long term habitat loss within a 50 km buffer of Hornsea Three is estimated to be 15.44 km² which equates to 0.06% of the total area of subtidal habitat within a representative 50 km buffer of Hornsea Three. Comparable habitats are widely distributed in the southern North Sea fish and shellfish ecology study area (see volume 5, annex 3.1: Fish and Shellfish Technical Report) so this loss is not predicted to diminish regional ecosystem functions.
- The cumulative impact of long term habitat loss is predicted to be of a regional spatial extent, long term 3.13.3.4 duration, continuous and irreversible (during the lifetime of the projects considered). It is predicted that the impact will affect the fish and shellfish receptors directly. The magnitude is therefore considered to be minor.

Table 3.26: Cumulative long term habitat loss for Hornsea Three and other plans/projects in the Tier 1 assessment within a representative 50 km buffer of Hornsea Three.

Project	Total predicted long term habitat loss (km ²)	Source
Tier 1		
Offshore wind farms		
Hornsea Three	4.21	See Table 3.11.
Dudgeon	0.42	Values taken from Environmental Statement (Dudgeon Offshore Wind Limited, 2009, 2009)
Race Bank	0.10	Values taken from Environmental Statement (Centrica Energy, 2009)
Triton Knoll	0.88	Values taken from Environmental Statement (TKOWFL, 2012)
Hornsea Project One	4.23	Values taken from Environmental Statement (SMart Wind, 2013).
Hornsea Project Two	5.45	Values taken from Environmental Statement (SMart Wind, 2015).
Total Offshore Wind Farms	15.29	-
Cables and Pipelines		
PLU3122 and PL3121 Juliet to Pickerill A Gas Pipeline and Umbilical	0.01	Values taken from Environmental Statement (GDF Suez, 2012).
PL3088 - Cygnus to ETS Gas Pipeline	0.01	Values taken from Environmental Statement (GDF Suez, 2011).
Total Cables and Pipelines	0.02	-
Oil and Gas Decommissioning		
VDP1 (Viking CD, DD, ED, GD and HD platforms) / LDP1 (Vampire VO/Valkyrie, Viscount VO and Vulcan VR platforms)	0.049	Value taken from the Habitats Regulations Assessment undertaken for the VDP1 and the LDP1 (BEIS, 2017). All pipelines will remain in situ post decommissioning, but are buried so do not represent long term/permanent habitat loss (Conoco Phillips, 2017a and 2017b)
Audrey A and B platforms and associated pipelines	0.081	2017a and 2017b). Values taken from Centrica (2017).
Total Oil and Gas	0.13	-
Total Tier 1	15.44	-
Tier 2		
Cables and Pipelines		
Viking Link Interconnector	0.14	Assumptions made for the cumulative assessment: cable protection of 6.5 m width for 23% of the 93 km cable within 50 km buffer of Hornsea Three (National Grid Viking Link Ltd., 2017).





Project	Total predicted long term habitat loss (km²)	Source
Total Cables and Pipelines	0.14	-
Total Tier 2	15.58	-

Sensitivity of the receptor

- 3.13.3.5 Sensitivities of fish and shellfish VERs in the southern North Sea fish and shellfish study area to long term habitat loss are discussed in detail in paragraphs 3.11.2.6 et seq. which identifies fish and shellfish receptors which are dependent upon specific sediment or habitat types as being most vulnerable to habitat loss. These include sandeel, Nephrops, brown crab and lobster. As discussed in paragraph 3.13.3.4, cumulative long term habitat loss from Tier 1 projects (i.e. within the representative 50 km buffer from Hornsea Three) is predicted to affect only a small proportion (i.e. 0.06%) of the available habitat within the representative 50 km buffer of Hornsea Three. This number is particularly limited in the context of the known sandeel habitats (e.g. as mapped by Jensen et al., 2010; see Figure 3.22 of volume 5, annex 3.1: Fish and Shellfish Technical Report) and the potential sandeel habitats (i.e. "preferred" sediment types defined by Latto et al., 2013; see Figure 3.23 of volume 5, annex 3.1: Fish and Shellfish Technical Report) in the wider southern North Sea fish and shellfish study area. As with temporary habitat loss, the majority of this habitat loss will occur in low intensity sandeel spawning habitats (as mapped by Ellis et al., 2012, see Figure 3.20 and 3.21 of volume 5, annex 3.1: Fish and Shellfish Technical Report).
- 3.13.3.6 As discussed in paragraph 3.13.2.9, cumulative effects of long term habitat loss on Nephrops are likely to be limited, with this species occurring within the muddy sand sediments of Markham's Hole and the outer Silver Pit and therefore the majority of cumulative effects would be expected to be associated with infrastructure in the Hornsea Three array area and in the vicinity of the Cygnus to ETS Gas pipeline (PL3088). Most of the other Tier 1 projects considered within this CEA (particularly offshore wind farms) largely occur within shallower areas, with sediments characterised by sand and gravel which are unsuitable for this species. Quantification of habitat loss on brown crab and lobster overwintering, spawning and nursery grounds is difficult, due to the lack of accurate mapping of these habitats in the southern North Sea fish and shellfish study area. These habitats are more likely to be affected by habitat loss associated with the more inshore Round 2 offshore wind farm projects, with the majority of habitat loss associated with Round 3 offshore wind farm projects occurring further offshore. In addition, there is potential for positive effects on brown crab and lobster as a result of the introduction of hard substrates into the marine environment (i.e. reef effects; see paragraph 3.13.3.27).

- 3.13.3.7 Most fish and shellfish receptors in the southern North Sea fish and shellfish study area are deemed to be of low vulnerability and of local to international importance within the southern North Sea fish and shellfish study area (recoverability is not applicable for this impact which will occur over the lifetime of the Tier 1 projects). Given the widespread nature of spawning and nursery habitat in the wider southern North Sea fish and shellfish study area, the sensitivity of these receptors is therefore considered to be low.
- Brown crab and European lobster are deemed to be of high vulnerability and of regional importance within 3.13.3.8 the southern North Sea fish and shellfish study area. The sensitivity of these receptors is therefore considered to be medium.
- Sandeel and herring are deemed to be of high vulnerability and of regional importance within the southern 3.13.3.9 North Sea fish and shellfish study area. Due to the specific habitat requirement of these species, the sensitivity of these receptors is therefore considered to be medium (although no effects of long term habitat loss from Hornsea Three are predicted on herring).

Significance of the effect

- 3.13.3.10 Cumulative long term habitat loss will represent a long term and continuous impact throughout the lifetime of the Tier 1 projects. However, only a relatively small proportion of the fish and shellfish habitats in the southern North Sea fish and shellfish study area are likely to be affected. Overall, the cumulative magnitude of the impact was deemed to be minor and therefore for those fish and shellfish receptors which have low sensitivity to this impact, the effect will be of minor adverse significance, which is not significant in EIA terms. For those species with medium sensitivity to this impact, it is also predicted that the effect will be of minor adverse significance and therefore not significant in EIA terms, for the following reasons:
 - For brown crab and lobster, long term habitat loss effects will only occur as a result of Hornsea Three substrates into the marine environment (i.e. reef effects; see paragraph 3.13.3.27);
 - (i.e. PL3088) potentially interacting with these habitats;
 - For herring, there is no potential habitat loss interaction between the key spawning ground in this part of the southern North Sea and Hornsea Three and other projects considered in the CEA; and
 - ٠ the majority of these within low intensity sandeel spawning habitats.



cable protection placement (i.e. a relatively small proportion of the maximum area affected), cumulatively with infrastructure associated with Round 2 wind farm developments, with minimal interaction with the Hornsea Projects One and Two and Hornsea Three array areas. Furthermore, for these species, there is potential for positive effects as a result of the introduction of hard

For Nephrops, their key habitat within the area considered in the CEA are those habitats within Markham's Hole and the outer Silver Pit, with only Hornsea Three and one of the pipeline projects

For sandeel, only a small proportion of sandeel habitats will be affected by the Tier 1 projects, with





- 3.13.3.11 For migratory fish species, due to the small scale of the impact, the low sensitivity and the absence of barrier effects, effects on migratory fish species (i.e. river lamprey, sea lamprey, allis shad, twaite shad and Atlantic salmon) designated as features of SACs/SCIs within the southern North Sea fish and shellfish study area (see section 3.7.5), are predicted to be of **negligible** significance, which is not significant in EIA terms.
- 3.13.3.12 Conclusions on the effect on the site integrity of European sites within the southern North Sea fish and shellfish study area are beyond the scope of this Environmental Statement. A full account of the screening and appropriate assessment is presented within the Report to Inform Appropriate Assessment (document reference number A5.2).

Tier 2

Magnitude of impact

- 3.13.3.13 The Tier 2 assessment includes all Tier 1 projects and the proposed Viking Interconnector (data on long term habitat loss is not available for the other pipeline projects considered in the CEA). The cumulative long term habitat loss from the Viking Link Interconnector is predicted to be 0.14 km² which has been calculated using project description information from the Environmental Statement (i.e. 23% of cable will require cable protection up to 6.5 m in width; National Grid Viking Link Ltd., 2017) and the assumption that this will apply to the 93 km of interconnector cable within the 50 km buffer of Hornsea Three. The total Tier 2 cumulative long term habitat loss is estimated at 15.58 km² (Table 3.26).
- 3.13.3.14 The cumulative impact of long term habitat loss from Tier 2 projects is predicted to be of a regional spatial extent, long term duration, continuous and irreversible (during the lifetime of the projects considered). It is predicted that the impact will affect the fish and shellfish receptors directly. The magnitude is therefore considered to be minor.

Sensitivity of the receptor

- 3.13.3.15 Most fish and shellfish receptors in the southern North Sea fish and shellfish study area are deemed to be of low vulnerability and of local to international importance within the southern North Sea fish and shellfish study area (recoverability is not applicable for this impact which will occur over the lifetime of the Tier 2 projects). Given the widespread nature of spawning and nursery habitat in the wider southern North Sea fish and shellfish study area, the sensitivity of these receptors is therefore considered to be low.
- 3.13.3.16 Brown crab and European lobster are deemed to be of high vulnerability and of regional importance within the southern North Sea fish and shellfish study area. The sensitivity of these receptors is therefore considered to be medium.

3.13.3.17 Sandeel and herring are deemed to be of high vulnerability and of regional importance within the southern North Sea fish and shellfish study area. Due to the specific habitat requirement of these species, the sensitivity of these receptors is therefore considered to be medium (although no effects of long term habitat loss from Hornsea Three are predicted on herring).

Significance of the effect

- 3.13.3.18 Cumulative long term habitat loss will represent a long term and continuous impact throughout the lifetime of the Tier 2 projects. However, only a relatively small proportion of the fish and shellfish habitats in the southern North Sea fish and shellfish study area are likely to be affected. Overall, it is predicted that the cumulative magnitude of the impact was deemed to be minor and therefore for those fish and shellfish receptors which have low sensitivity to this impact, the effect will be of minor adverse significance, which is not significant in EIA terms. For those species with medium sensitivity to this impact, it is also predicted that the effect will be of minor adverse significance and therefore not significant in EIA terms, for the following reasons:
 - substrates into the marine environment (i.e. reef effects; see paragraph 3.13.3.27);
 - (i.e. PL3088) and the Viking interconnector project potentially interacting with these habitats;
 - part of the southern North Sea and Hornsea Three and other projects considered in the CEA; and
 - the majority of these within low intensity sandeel spawning habitats.
- 3.13.3.19 For migratory fish species, due to the small scale of the impact, the low sensitivity and the absence of barrier effects, effects on migratory fish species (i.e. river lamprey, sea lamprey, allis shad, twaite shad and Atlantic salmon) designated as features of SACs/SCIs within the southern North Sea fish and shellfish study area (see section 3.7.5), are predicted to be of **negligible** significance, which is not significant in EIA terms.
- 3.13.3.20 Conclusions on the effect on the site integrity of European sites within the southern North Sea fish and shellfish study area are beyond the scope of this Environmental Statement. A full account of the screening and appropriate assessment is presented within the Report to Inform Appropriate Assessment (document reference number A5.2).



For brown crab and lobster, long term habitat loss effects will only occur as a result of Hornsea Three cable protection placement (i.e. a relatively small proportion of the maximum area affected), cumulatively with infrastructure associated with Round 2 wind farm developments, with minimal interaction with the Hornsea Projects One and Two and Hornsea Three array areas. Furthermore, for these species, there is potential for positive effects as a result of the introduction of hard

For Nephrops, their key habitat within the area considered in the CEA are those habitats within Markham's Hole and the outer Silver Pit, with only Hornsea Three and one of the pipeline projects

For herring, there is no potential habitat loss interaction between the key spawning ground in this For sandeel, only a small proportion of sandeel habitats will be affected by the Tier 2 projects, with





Cumulative introduction of hard substrates from offshore wind farm infrastructure leading to effects on fish and shellfish receptors by creating reef habitat.

- 3.13.3.21 As discussed in paragraphs 3.11.2.28 *et seq.*, the introduction of hard substrate into areas of predominantly soft sediments has the potential to alter fish community composition including potentially acting as fish aggregation devices, thereby resulting in localised redistribution of fish and shellfish populations within offshore wind farms. Cumulative introduction of hard substrates is predicted to occur as a result of the presence of Hornsea Three infrastructure, offshore wind farms which are consented or under construction, cables and pipelines and oil and gas decommissioning activities within a representative 50 km buffer of Hornsea Three (see Table 3.23 and Figure 3.6). Effects may result from the physical presence of foundations, scour protection and cable/pipeline protection.
- 3.13.3.22 As discussed in paragraphs 3.12.1.3 and 3.13.2.2, the CEA has been based on information available in Environmental Statements where available and it is noted that the project parameters quoted in Environmental Statements are often refined during the determination period of the application or post consent. The assessments presented within this assessment are therefore considered to be conservative (e.g. particularly with respect to Hornsea Project One and Hornsea Project Two), with the level of impact on fish and shellfish ecology expected to be reduced from those presented here.

Tier 1

Magnitude of impact

3.13.3.23 It is difficult to accurately quantify the total area of hard substrate that will be introduced within a 50 km buffer of Hornsea Three, particularly since this is not quantified in assessments for some of the other offshore wind farms included within the Tier 1 assessment (see Table 3.22). The extent of habitat creation will depend on the exact foundation size, and scour protection and cable protection requirements which will vary for each site. However, from a review of the relevant Environmental Statements and information acquired from developers' websites, it is estimated that approximately 1,654 turbines may be constructed from all projects included within Tier 1 (Table 3.27). This assessment is considered to be precautionary as the maximum design scenario has assumed the habitat created as a result of the installation of the maximum number of turbines consented for each offshore wind farm project which may, in reality, be greater than the number of turbines actually constructed.

Table 3.27:Cumulative habitat creation for Hornsea Three and offshore wind farms in the Tier 1 assessment within a
representative 50 km buffer of Hornsea Three.

Project	maximum design scenario for number of turbines	Total predicted habitat creation (m ²)	Source	
Tier 1				
Offshore wind farms				
Hornsea Three	300	5,470,308	See Table 3.11.	
Dudgeon	168	1,313,594	168 turbines (consented) x 7,819 m ² (i.e. predicted habitat creation per turbine as per Hornsea Three assumptions as value not specified in Environmental Statement).	
Race Bank	206	1,610,716	206 turbines (consented) x 7,819 m ² (i.e. predicted habitat creation per turbine as per Hornsea Three assumptions as value not specified in Environmental Statement).	
Triton Knoll	288	2,251,875	288 turbines (consented) x 7,819 m ² (i.e. predicted habitat creation per turbine as per Hornsea Three assumptions as value not specified in Environmental Statement).	
Hornsea Project One	332	4,860,136	Values taken from Environmental Statement (SMart Wind, 2013)	
Hornsea Project Two	360	6,239,991	Values taken from Environmental Statement (SMart Wind, 2015)	
Total Offshore Wind Farms	1,654	21,746,620	-	
Cables and pipelines				
PLU3122 and PL3121 Juliet to Pickerill A Gas Pipeline and Umbilical	N/A	114,000	Values taken from Environmental Statement (GDF Suez, 2012).	
PL3088 - Cygnus to ETS Gas Pipeline	N/A	10,000	Values taken from Environmental Statement (GDF Suez, 2011).	
Total cables and pipelines	N/A	124,000	-	





Project	maximum design scenario for number of turbines	Total predicted habitat creation (m ²)	Source
Oil and gas decommiss	sioning		
VDP1 (Viking CD, DD, ED, GD and HD platforms) / LDP1 (Vampire VO/Valkyrie, Viscount VO and Vulcan VR platforms)	N/A	49,000	Value taken from the Habitats Regulations Assessment undertaken for the VDP1 and the LDP1 (BEIS, 2017).
Audrey A and B platforms and associated pipelines	N/A	81,000	Values taken from Centrica (2017).
Total Oil and Gas	N/A	130,000	-
Total Tier 1 habitat creation	N/A	22,000,620	-
Tier 2			
Cables and pipelines			
Viking Link Interconnector	N/A	139,035	Assumptions made for the cumulative assessment: cable protection of 6.5 m width for 23% of the 93 km cable within 50 km buffer of Hornsea Three (National Grid Viking Link Ltd., 2017).
Total Cables and Pipelines	N/A	139,035	-
Total Tier 2 habitat creation	N/A	22,139,655	-

- 3.13.3.24 For the purposes of this assessment, it has been assumed that for all other projects where habitat creation numbers are not specified in the relevant Environmental Statement, that the area of introduced hard substrate per turbine is the same as for the Hornsea Three foundations (i.e. 7,819 m² including scour protection; see Table 3.27). The total for cumulative introduction of hard substrate within a 50 km buffer of Hornsea Three also includes cables and pipelines, where this information was readily available (e.g. from Environmental Statements; see Table 3.27). Where this information was not available, no estimate was made for these cable and pipeline projects. The total cumulative habitat creation is estimated to be approximately 22,000,620 m² for all Tier 1 projects within a 50 km buffer of Hornsea Three. This is considered to be a highly precautionary maximum design scenario as in many cases smaller turbines than those assumed for the Hornsea Three assessment will be installed for the other offshore wind farms, and also fewer turbines may actually be constructed than the number consented. Therefore, although an estimation of substrate introduced as a result of the installation of cable protection for the other offshore wind farms within the Tier 1 assessment has not been included (except for Hornsea Projects One and Hornsea Project Two) due to the difficulty in quantifying these areas, given the precaution included in the assessment these areas are likely to be well within the total cumulative estimate of 22,000,620m². The maximum cumulative introduction of hard substrate equates to less than 0.1% fish and shellfish habitat within the representative 50 km buffer around Hornsea Three.
- 3.13.3.25 The impact will extend over the regional area but will be highly localised within each of the offshore wind farm arrays and cable/pipeline routes, will be of long term duration, continuous and irreversible during the lifetime of the projects. The magnitude of the impact is therefore, considered to be minor.

Sensitivity of the receptor

3.13.3.26 The sensitivity of subtidal receptors will be as described in paragraphs 3.11.2.31 et seq. Naturallyoccurring hard substrate in this part of the southern North Sea fish and shellfish study area is rare and therefore the introduction of a maximum of approximately 22 km² of artificial hard substrate represents a shift in the baseline condition of the pre-construction area. Whether this effect is viewed as positive or negative is debatable and the subject of much research. For example, an increase in the abundance of a commercially important shellfish species (e.g. lobster) resulting from new habitat and shelter may be beneficial to commercial fisheries, although from an ecological perspective this may be perceived as a slight negative impact. Negative effects may also occur if non-indigenous species become established (further discussed in volume 2, chapter 2: Benthic Ecology). There are therefore some uncertainties about which, if any, species may benefit and conversely which species may be adversely affected, e.g. by introduction of non-native species or by increases in species which are normally associated with substrates which are different from the baseline environment (e.g. reef species). Monitoring at existing offshore wind farms have not demonstrated any clearly negative or positive effects and therefore it is assumed that any effects on fish and shellfish populations as a result of the introduction of hard substrates would be limited in extent (see paragraphs 3.11.2.31 et seq.).





- 3.13.3.27 Shellfish receptors in the southern North Sea fish and shellfish study area are deemed to be of medium vulnerability and of local to regional value in the southern North Sea fish and shellfish study area (recoverability is not relevant to this impact). The sensitivity of the receptor is therefore considered to be medium.
- 3.13.3.28 Fish receptors in the southern North Sea fish and shellfish study area are deemed to be of low vulnerability and local to international value in the southern North Sea fish and shellfish study area (recoverability is not relevant to this impact). The sensitivity of the receptors is therefore considered to be low.

Significance of the effect

- 3.13.3.29 There is some uncertainty associated with the likely cumulative effects of introduction of hard substrates into the marine environment on fish and shellfish VERs. Fish populations are unlikely to show noticeable benefits as a result of this impact, though there is evidence that shellfish populations (particularly brown crab and lobster) would benefit from the introduction of hard substrates. Overall, the sensitivity of fish and shellfish receptors is low to medium and the magnitude of the cumulative impact is predicted to be minor. The effect will, therefore, be of **minor** beneficial significance, which is not significant in EIA terms.
- 3.13.3.30 For migratory fish species, due to the small scale of the impact, the low sensitivity and the absence of barrier effects, effects on migratory fish species (i.e. river lamprey, sea lamprey, allis shad, twaite shad and Atlantic salmon) designated as features of SACs/SCIs within the southern North Sea fish and shellfish study area (see section 3.7.5), are predicted to be of **negligible** significance, which is not significant in EIA terms.
- 3.13.3.31 Conclusions on the effect on the site integrity of European sites within the southern North Sea fish and shellfish study area are beyond the scope of this Environmental Statement. A full account of the screening and appropriate assessment is presented within the Report to Inform Appropriate Assessment (document reference number A5.2).

Tier 2

Magnitude of impact

- 3.13.3.32 The Tier 2 assessment includes all Tier 1 projects, the proposed Viking Link Interconnector project and the PL0221_HS D18-A to D15-FA-1 and PL0221_PR D18-A to D15-FA-1 projects (Table 3.27), although data on habitat creations is only available for the Viking Link Interconnector project. The cumulative habitat creation from the Viking Link Interconnector is predicted to be 139,035 m² which has been calculated using the assumptions detailed in paragraph 3.13.3.13. The total Tier 2 cumulative habitat creation is estimated at 22,139,655 m² (Table 3.27).
- 3.13.3.33 The impact will extend over the regional area but will be highly localised within each of the offshore wind farm arrays and cable/pipeline routes, will be of long term duration, continuous and irreversible during the lifetime of the projects. The magnitude of the impact is therefore, considered to be minor.

Sensitivity of the receptor

- 3.13.3.34 The sensitivity of subtidal receptors will be as described in paragraphs 3.11.2.31 et seq. Shellfish receptors in the southern North Sea fish and shellfish study area are deemed to be of medium vulnerability and of local to regional value in the southern North Sea fish and shellfish study area (recoverability is not relevant to this impact). The sensitivity of the receptor is therefore considered to be medium.
- 3.13.3.35 Fish receptors in the southern North Sea fish and shellfish study area are deemed to be of low vulnerability and local to international value in the southern North Sea fish and shellfish study area (recoverability is not relevant to this impact). The sensitivity of the receptors is therefore considered to be low.

Significance of the effect

- 3.13.3.36 Overall, the sensitivity of fish and shellfish receptors is low to medium and the magnitude of the cumulative impact is predicted to be minor. The effect will, therefore, be of minor beneficial significance, which is not significant in EIA terms.
- 3.13.3.37 For migratory fish species, due to the small scale of the impact, the low sensitivity and the absence of barrier effects, effects on migratory fish species (i.e. river lamprey, sea lamprey, allis shad, twaite shad and Atlantic salmon) designated as features of SACs/SCIs within the southern North Sea fish and shellfish study area (see section 3.7.5), are predicted to be of **negligible** significance, which is not significant in EIA terms.
- 3.13.3.38 Conclusions on the effect on the site integrity of European sites within the southern North Sea fish and shellfish study area are beyond the scope of this Environmental Statement. A full account of the screening and appropriate assessment is presented within the Report to Inform Appropriate Assessment (document reference number A5.2).

Cumulative effects of EMF emitted by subsea cables from offshore wind farms and interconnectors leading to effects on fish and shellfish ecology.

- 3.13.3.39 The cumulative assessment considers the effects of EMF emitted by subsea cables from Hornsea Three and other offshore wind farms (either consented or under construction) and other subsea electrical cables within a representative 50 km buffer from Hornsea Three, using the tiered approach outlined in section 3.12.1 (see Table 3.23). These have the potential to have effects on fish and shellfish receptors in the southern North Sea fish and shellfish study area.
- 3.13.3.40 As discussed in paragraphs 3.12.1.3 and 3.13.2.2, the CEA has been based on information available in Environmental Statements where available and it is noted that the project parameters quoted in Environmental Statements are often refined during the determination period of the application or post consent. The assessments presented within this assessment are therefore considered to be conservative (e.g. particularly with respect to Hornsea Project One and Hornsea Project Two), with the level of impact on fish and shellfish ecology expected to be reduced from those presented here.







Tier 1

Magnitude of impact

- 3.13.3.41 EMF, comprising magnetic (B) and induced electrical (iE) fields, have the potential to affect fish and shellfish receptors in the southern North Sea fish and shellfish study area. A variety of design and installation factors have the potential to affect EMF levels in the vicinity of electrical cables, including current flow, distance between cables, cable orientation relative to the earth's magnetic field (DC only), cable insulation, number of conductors, configuration of cable and burial depth as well as whether the subsea cabling systems are AC or DC. It has not been possible to determine the exact specifications of electrical cables for each of the offshore wind farm projects predicted to have a cumulative effect on fish and shellfish receptors, though predictions have been made for the cumulative length of electrical cables associated with the projects outlined in Table 3.28. The maximum length of array and export cables predicted for the Tier 1 assessment within a 50 km buffer of Hornsea Three is 6,131 km (Table 3.28).
- 3.13.3.42 The strength of the magnetic field (and consequently, induced electrical fields) decreases rapidly horizontally and vertically with distance from source (i.e. in the order of 10 m each side of the cable, assuming burial to depths of 1 m; see Table 3.21; Normandeau *et al.*, 2011). As such, any effects of EMF on fish and shellfish receptors are predicted to be extremely limited in extent, only affecting a relatively small proportion of the fish and shellfish habitat available in the southern North Sea.
- 3.13.3.43 The impact is predicted to be of highly localised spatial extent within each of the project boundaries, long term duration (i.e. the lifetime of the offshore wind farm projects), continuous and irreversible (during the lifetime of the offshore wind farm projects). It is predicted that the impact will affect fish and shellfish receptors directly. The magnitude is therefore considered to be minor.

Sensitivity of the receptor

- 3.13.3.44 The effects of EMF on fish and shellfish VERs are discussed in detail in paragraphs 3.11.2.50 *et seq.*, with particular focus on the sensitivity of elasmobranchs, crustaceans and migratory fish species. Any EMF from electrical cabling is likely to dissipate rapidly with distance from the cable, resulting in a localised effect in the order of metres, if any effects occur at all.
- 3.13.3.45 Elasmobranch species are deemed to be of medium vulnerability and local importance in the southern North Sea fish and shellfish study area and therefore are considered to have low sensitivity. Migratory fish species are deemed to be of medium vulnerability and regional to international importance in the southern North Sea fish and shellfish study area and therefore are considered to have low to medium sensitivity, although effects will be largely limited to coastal areas close to the Hornsea Three offshore cable corridor landfall.
- 3.13.3.46 All other fish and shellfish receptors are deemed to be of low vulnerability and are of local to regional importance in the southern North Sea fish and shellfish study area. The sensitivity of these receptors is therefore, considered to be low.

 Table 3.28:
 Cumulative EMF for Hornsea Three and offshore wind farms in the Tier 1 assessment within a representative 50 km buffer of Hornsea Three.

Maximum design scenario array, substation interconnector and export cable length (km)	Source
2,201	See Table 3.11.
240	Values taken from Environmental Statement (Dudgeon Offshore Wind Limited, 2009ng, 2009).
200	Values taken from Environmental Statement (Centrica Energy, 2009).
475	Values taken from Environmental Statement (TKOWFL, 2012).
1,130	Values taken from Environmental Statement (SMart Wind, 2013).
1,885	Values taken from Environmental Statement (SMart Wind, 2015).
6,131	-
186	Total length of interconnector route (assuming two cables (National Grid Viking Link Ltd., 2017) in UK waters within 50 km buffer of Hornsea Three.
	array, substation interconnector and export cable length (km) 2,201 240 200 475 1,130 1,885 6,131

6,317



Total Tier 2





Significance of the effect

- 3.13.3.47 Cumulative effects of EMF as a result of electrical cables from Tier 1 projects will represent a long term and continuous impact throughout the lifetime of the projects. However, effects will be highly localised, affecting a relatively small proportion of the fish and shellfish habitats in the southern North Sea fish and shellfish study area, i.e. within metres of the cables. Overall, the sensitivity of fish and shellfish (other than migratory fish) is considered to be low and the magnitude of the cumulative impact is deemed to be minor. The effect will, therefore, be of **minor** adverse significance, which is not significant in EIA terms.
- 3.13.3.48 For migratory fish species, due to the small scale of the impact, the low to medium sensitivity, the limited extent of the area where potential effects may occur (i.e. shallow waters in vicinity of the landfall) and the absence of barrier effects, effects on migratory fish species (i.e. river lamprey, sea lamprey, allis shad, twaite shad and Atlantic salmon) designated as features of SACs/SCIs within the southern North Sea fish and shellfish study area (see section 1.7.5), are predicted to be of **minor** adverse significance, which is not significant in EIA terms.
- 3.13.3.49 Conclusions on the effect on the site integrity of European sites within the southern North Sea fish and shellfish study area are beyond the scope of this Environmental Statement. A full account of the screening and appropriate assessment is presented within the Report to Inform Appropriate Assessment (document reference number A5.2).

Tier 2

Magnitude of impact

- 3.13.3.50 The Tier 2 assessment includes all Tier 1 projects and the proposed Viking Interconnector. The length of electrical cabling associated with the Viking Interconnector estimated in Table 3.28 was estimated on the length of the route passing within the 50 km buffer of Hornsea Three. Cables associated with this project are to be buried to a suitable depth to reduce effects of EMF on fish and shellfish receptors, or where burial is not possible, suitable cable protection will be employed (e.g. rock protection or concrete mattressing; National Grid Viking Link Ltd., 2017).
- 3.13.3.51 The impact is predicted to be of highly localised spatial extent within each of the project boundaries, long term duration (i.e. the lifetime of the Tier 2 offshore wind farm and interconnector projects), continuous and irreversible (during the lifetime of the projects). It is predicted that the impact will affect fish and shellfish receptors directly. The magnitude is therefore considered to be minor.

Sensitivity of the receptor

- 3.13.3.52 Elasmobranch species are deemed to be of medium vulnerability and local importance in the southern North Sea fish and shellfish study area and therefore are considered to have low sensitivity. Migratory fish species are deemed to be of medium vulnerability and regional to international importance in the southern North Sea fish and shellfish study area and therefore are considered to have low to medium sensitivity, although effects will be largely limited to coastal areas close to the Hornsea Three offshore cable corridor landfall.
- 3.13.3.53 All other fish and shellfish receptors are deemed to be of low vulnerability and are of local to regional importance in the southern North Sea fish and shellfish study area. The sensitivity of these receptors is therefore, considered to be low.

Significance of the effect

- 3.13.3.54 Cumulative effects of EMF as a result of electrical cables from Tier 2 projects will represent a long term and continuous impact throughout the lifetime of the projects. However, effects will be highly localised, affecting a relatively small proportion of the fish and shellfish habitats in the southern North Sea fish and shellfish study area, i.e. within metres of the cables. Overall, the sensitivity of fish and shellfish is considered to be low to medium and the magnitude of the cumulative impact is deemed to be minor. The effect will, therefore, be of minor adverse significance, which is not significant in EIA terms.
- 3.13.3.55 For migratory fish species, due to the small scale of the impact, the low to medium sensitivity, the limited extent of the area where potential effects may occur (i.e. shallow waters in vicinity of the landfall) and the absence of barrier effects, effects on migratory fish species (i.e. river lamprey, sea lamprey, allis shad, twaite shad and Atlantic salmon) designated as features of SACs/SCIs within the southern North Sea fish and shellfish study area (see section 1.7.5), are predicted to be of minor adverse significance, which is not significant in EIA terms.
- 3.13.3.56 Conclusions on the effect on the site integrity of European sites within the southern North Sea fish and shellfish study area are beyond the scope of this Environmental Statement. A full account of the screening and appropriate assessment is presented within the Report to Inform Appropriate Assessment (document reference number A5.2).





Cumulative displacement of fishing pressure as a result of offshore wind farm operation leading to effects on fish and shellfish ecology.

3.13.3.57 There is potential for cumulative adverse and beneficial impacts on fish and shellfish receptors to arise from the displacement of commercial fisheries during the operational phase of Hornsea Three together with the operation of other offshore wind farms (see volume 2, chapter 6: Commercial Fisheries). For the purposes of this Environmental Statement, this additive impact has been assessed within a representative 50 km buffer of Hornsea Three using the tiered approach outlined in section 3.12.1 (see Table 3.23).

Tier 1

Magnitude of impact

- 3.13.3.58 As discussed in paragraphs 3.11.2.85 *et seq.*, fishing activity may be reduced within the Hornsea Three array, with a maximum design scenario for fish and shellfish assumed to include restrictions on fishing activity within 500 m operational safety zones around offshore substations and as a result of logistical and safety reasons arising from the physical presence of the offshore infrastructure. For the purposes of the CIA, similar assumptions regarding safety zones and safety/logistical issues have been made with respect to the other offshore wind farms within the Tier 1 assessment (see Table 3.23). Although as discussed in volume 2, chapter 6: Commercial Fisheries, a co-existence of offshore wind farms and commercial fisheries activities is, on the whole assumed, the extent of exclusion of commercial fisheries from the offshore wind farm sites is likely to be relatively limited, though it is difficult to guantify the cumulative area accurately.
- 3.13.3.59 The potential positive impact of reduced commercial fishing activity on fish and shellfish receptors within offshore wind farms is predicted to be of a local spatial extent (i.e. restricted to a proportion of the area within each wind farm array), long term duration, continuous and irreversible (during the lifetime of the project). It is predicted that the impact will affect fish and shellfish receptors directly and/or indirectly. The magnitude is therefore, considered to be minor.
- 3.13.3.60 Conversely, the displacement of fishing pressure may result in negative effects on fish and shellfish receptors outside the offshore wind farm arrays. The magnitude of such an impact is difficult to quantify, however it is likely that the potential effect will be dispersed over a large area within the southern North Sea fish and shellfish study area, thus meaning that the specific increase in intensity of fishing in any one location is likely to be minimal. The impact is predicted to be of a regional spatial extent, long term duration, continuous and irreversible (during the lifetime of the projects). It is predicted that the impact will affect fish and shellfish receptors directly and/or indirectly. The magnitude is therefore, considered to be minor.

Sensitivity of the receptor

- 3.13.3.61 The sensitivity of fish and shellfish VERs to this impact is discussed in full in paragraphs 3.11.2.90 *et seq.* Fish species with the greatest potential for positive effects include those targeted by commercial fisheries in the area (e.g. plaice, sole, cod, whiting and Nephrops), though non target species also have the potential to be affected. Shellfish receptors may also benefit from a reduction in trawling as some activities such as beam trawling can damage the seabed and its marine life (Byrne Ó Cléirigh et al., 2000; Hart et al., 2004).
- 3.13.3.62 Fish and shellfish receptors are deemed to be of low vulnerability, high recoverability and of local to international importance within the southern North Sea fish and shellfish study area. The sensitivity of these receptors is therefore considered to be low.

Significance of the effect

- 3.13.3.63 There is considerable uncertainty associated with the potential benefits to fish and shellfish populations as a result of the potential reduction of fishing activities within the Tier 1 offshore wind farm projects due to the mobility of most of the receptors identified. Potential benefits are most likely to be realised by species with limited mobility and specific habitat requirement (e.g. sandeel, Nephrops and other crustaceans). Overall, the sensitivity of fish and shellfish receptors to potential reduction in fishing pressure is considered to be low and the magnitude of the cumulative impact is deemed to be minor. The effect will therefore be of **minor** beneficial significance, which is not significant in EIA terms.
- 3.13.3.64 Due to the localised scale of the impact and the low sensitivity of receptors, effects on migratory fish species (i.e. river lamprey, sea lamprey, allis shad, twaite shad and Atlantic salmon) designated as features of SACs/SCIs within the southern North Sea fish and shellfish study area (see section 3.7.5), are predicted to be of **negligible** significance, which is not significant in EIA terms.
- 3.13.3.65 Conclusions on the effect on the site integrity of European sites within the southern North Sea fish and shellfish study area are beyond the scope of this Environmental Statement. A full account of the screening and appropriate assessment is presented within the Report to Inform Appropriate Assessment (document reference number A5.2).







Transboundary effects 3.14

- 3.14.1.1 A screening of transboundary impacts has been carried out and is presented in volume 4, annex 5.4: Transboundary Impacts Screening Note. This screening exercise identified that there was potential for significant transboundary effects for fish and shellfish ecology from Hornsea Three upon the interests of other European Economic Area (EEA) States. These included direct impacts due to underwater noise from piling operations and indirect impacts caused by loss of fish and shellfish habitat or disturbance to habitat due to increased suspended sediments and deposition from the placement/removal of foundations and cables in or on the seabed. These activities have the potential to directly affect Annex II migratory fish species that are listed as features of European Sites in other EEA states, or species that are of commercial importance for fishing fleets of other EEA states.
- 3.14.1.2 Most of the impacts associated with construction, operation and decommissioning of Hornsea Three, including habitat loss or disturbance, will be limited in extent, with most of the impact occurring within the boundaries of Hornsea Three or in the immediate vicinity of the Hornsea Three array area and offshore cable corridor. Effects of increases in SSC are predicted to be limited in extent to a number of kilometres of Hornsea Three and are therefore not predicted to extend into the waters of other EEA states. Due to the wide ranging nature of migratory fish species in the southern North Sea fish and shellfish study area, effects on these species designated as features of SACs/SCIs in the UK and other EEA states, are assessed for each impact assessment. No significant effects (in EIA terms) were predicted on these species; conclusions on the effect on the site integrity of these SACs/SCIs is presented within the Report to Inform Appropriate Assessment (document reference number A5.2). Effects on all other fish and shellfish receptors (including those targeted by commercial fishing fleets from other EEA states) from all impacts, including habitat loss and disturbance and increases in SSC, were predicted to be not significant in EIA terms.
- 3.14.1.3 The only impact with the potential to directly affect fish and shellfish receptors of other EEA states was underwater noise during the construction phase. This assessment is presented in paragraph 3.11.1.44 et seq. Underwater noise levels expected to elicit behavioural responses in certain fish and shellfish, are predicted to extend to several 10s of kilometres beyond Hornsea Three and therefore have the potential to affect fish and shellfish habitats of other EEA states during the construction period. These impacts were predicted to be short term and intermittent, with recovery of fish and shellfish populations to affected areas following completion of all piling activities. Overall, the sensitivity of fish and shellfish receptors to this impact was considered to be low to medium and the magnitude predicted to be minor. The effect was therefore considered to be **minor** adverse significance, which is not significant in EIA terms.

Inter-related effects 3.15

- 3.15.1.1 Inter- relationships are considered to be the impacts and associated effects of different aspects of the proposal on the same receptor. These are considered to be:
 - decommissioning); and
 - effects.
- 3.15.1.2 A description of the likely inter-related effects arising from Hornsea Three on fish and shellfish ecology is provided in volume 2, chapter 12: Inter-Related Effects (Offshore).

Conclusion and summary 3.16

- 3.16.1.1 This chapter presented the results of the EIA for the potential impacts of the Hornsea Project Three on fish and shellfish ecology, covering all impacts Hornsea Three seaward of MHWS during its construction, operation and maintenance, and decommissioning phases. Detailed technical information underpinning the impact assessments presented within this chapter is contained within volume 5, annex 3.1: Fish and Shellfish Ecology Technical Report. For the purposes of this assessment, shellfish is considered a generic term to define molluscs and crustaceans.
- 3.16.1.2 Characterisation of the baseline environment through both survey data from the former Hornsea Zone and a desk-based literature review found the species assemblage of the Hornsea Three fish and shellfish study area to be typical for this region of the southern North Sea fish and shellfish study area. The key characterising fish species consisted of a mix of both pelagic and demersal species; flounder, plaice, dab, common sole, lemon sole, cod, whiting, sprat, herring and sandeel. Many of these species are fished commercially within the southern North Sea fish and shellfish study area, as are shellfish species such as brown crab, European lobster and Nephrops. Many of the characterising fish and shellfish species have important nursery and spawning grounds within and in close proximity to the Hornsea Three fish and shellfish study area. A number of migratory fish species have the potential to occur in the southern North Sea fish and shellfish study area, including seven species listed as features of SACs/SCIs in the UK (i.e. the Humber Estuary SAC) and other EEA states.



Project lifetime effects: Assessment of the scope for effects that occur throughout more than one phase of the project (construction, operational and maintenance, and decommissioning), to interact to potentially create a more significant effect on a receptor than if just assessed in isolation in these three key project stages (e.g. subsea noise effects from piling, operational turbines, vessels and

Receptor led effects: Assessment of the scope for all effects to interact, spatially and temporally, to create inter-related effects on a receptor. As an example, all effects on fish and shellfish, such as direct habitat loss or disturbance, underwater noise, sediment plumes, EMF etc., may interact to produce a different or greater effect on this receptor than when the effects are considered in isolation. Receptor-led effects might be short term, temporary or transient effects, or incorporate longer term





- 3.16.1.3 The impacts on fish and shellfish receptors from all stages of the project were assessed, including impacts from habitat loss, underwater noise, increased SSC and deposition and pollution events, and EMF. Throughout the construction, operation and decommissioning phases, all impacts were found to have either negligible, minor adverse or minor beneficial effects on fish or shellfish receptors within the Hornsea Three fish and shellfish study area (i.e. not significant in EIA terms). Underwater noise from construction activities such as pile driving was not predicted to overlap with key fish spawning habitats within the southern North Sea fish and shellfish study area. No barrier effects were predicted on migratory fish species listed as features of SACs/SCIs in the southern North Sea fish and shellfish study area, including the Humber Estuary SAC.
- 3.16.1.4 The assessment of cumulative impacts from Hornsea Three and other developments and activities, including offshore wind farms and aggregate extraction, concluded that the effects of any cumulative impacts would generally be of minor significance, and not significant in EIA terms. Habitat loss was predicted to affect a relatively small proportion of the habitats in the southern North Sea fish and shellfish study area, with effects predicted to be spatially and temporally limited at any one time, meaning that other habitats within the southern North Sea fish and shellfish study area would remain undisturbed. The cumulative effects of underwater noise and EMF were also considered with regard to construction and operational phases of other offshore wind farms. These impacts may result in temporary displacement of fish populations however these were not predicted to have any significant effects on fish and shellfish populations and no potential for barrier effects to migratory fish species.
- 3.16.1.5 The screening of transboundary impacts identified that there was potential for significant transboundary effects for fish and shellfish ecology from Hornsea Three upon the interests of other European Economic Area (EEA) States, including direct impacts due to underwater noise from piling operations and indirect impacts caused by loss of fish and shellfish habitat or sediment disturbance during construction and consequent effects on fish and shellfish habitat. Following consideration of the relevant impact assessments, these impacts were not predicted to have significant effects on fish and shellfish populations of other EEA States.







Description of impact	Measures adopted as part of the project	Magnitude of impact	Sensitivity of receptor	Significance of effect	Additional measures	Residual effect	Proposed monitoring	
Construction Phase	Construction Phase							
Temporary habitat loss/disturbance from construction operations including foundation installation (e.g. jack-up operations and seabed preparation works) and cable laying operations (including anchor placement) may affect fish ecology	N/A	Minor	Low to medium	Minor adverse (not significant in EIA terms)	None	N/A	None	
Increased SSC and associated sediment deposition as a result of foundation installation, cable installation and seabed preparation resulting in potential effects on fish and shellfish receptors	N/A	Minor	Low to medium	Minor adverse (not significant in EIA terms)	None	N/A	None	
Underwater noise as a result of foundation installation (i.e. piling) and other construction activities (e.g. cable installation) resulting in potential effects on fish and shellfish receptors	N/A	Minor	Low to medium	Minor adverse (not significant in EIA terms)	None	N/A	None	
Accidental pollution events during the construction phase resulting in potential effects on fish and shellfish receptors	PEMMP	Negligible	Low to medium	Negligible (not significant in EIA terms)	None	N/A	None	
Operation Phase								
Long term habitat loss due to presence of turbine foundations and scour/cable protection with potential effects on fish and shellfish ecology	N/A	Minor	Low to medium	Minor adverse (not significant in EIA terms)	None	N/A	None	
Underwater noise as a result of operational turbines and maintenance vessel traffic resulting in potential effects on fish and shellfish receptors	N/A	Negligible	Low to medium	Negligible (not significant in EIA terms)	None	N/A	None	
Introduction of turbine foundations and scour/cable protection (hard substrates and structural complexity) leading to effects on fish and shellfish receptors by creating reef habitat	N/A	Minor	Low to medium	Minor beneficial (not significant in EIA terms)	None	N/A	None	
EMF emitted by array and export cables during the operational phase causing behavioural responses in fish and shellfish receptors	N/A	Minor	Low to medium	Minor adverse (not significant in EIA terms)	None	N/A	None	
Temporary habitat loss and disturbance from maintenance operations (e.g. jack up operations and cable reburial)	N/A	Negligible	Low to medium	Negligible adverse (not significant in EIA terms)	None	N/A	None	
Accidental release of pollutants (e.g. from accidental spillage/leakage) may affect fish and shellfish	PEMMP	Negligible	Low to medium	Negligible (not significant in EIA terms)	None	N/A	None	

Table 3.29: Summary of potential environment effects, mitigation and monitoring.







Description of impact	Measures adopted as part of the project	Magnitude of impact	Sensitivity of receptor	Significance of effect	Additional measures	Residual effect	Proposed monitoring
Potentially reduced fishing pressure within the Hornsea Three array area offering some protection and possible local enhancement within the Hornsea Three array area and potentially increased fishing pressure outside the Hornsea Three array \rea	N/A	Negligible to minor	Not sensitive to low	Negligible to minor beneficial (not significant in EIA terms)	None	N/A	None
Decommissioning Phase	1			1	1		
Temporary habitat loss/disturbance due to decommissioning of turbine foundations and array, substation interconnector and export cables	N/A	Minor	Low to medium	Minor adverse (not significant in EIA terms)	None	N/A	None
Temporary increases in SSC and associated sediment deposition from removal of array and substation interconnector cables, export cables and turbine foundations	N/A	Minor	Low to medium	Minor adverse (not significant in EIA terms)	None	N/A	None
Decommissioning activities producing subsea noise resulting in potential effect on fish and shellfish receptors	N/A	Negligible	Low to medium	Negligible (not significant in EIA terms)	None	N/A	None
Effects on fish and shellfish receptors due to removal of foundations and cable protection leading to loss of hard substrates and structural complexity	N/A	Minor	Low to medium	Minor adverse (not significant in EIA terms)	None	N/A	None
Permanent habitat loss/alteration due to presence of scour/cable protection left <i>in situ</i> post decommissioning with potential effects on fish and shellfish ecology	N/A	Minor	Low to medium	Minor adverse (not significant in EIA terms)	None	N/A	None
Accidental release of pollutants (e.g. from accidental spillage/leakage) may affect fish and shellfish ecology	РЕММР	Negligible	Low to medium	Negligible (not significant in EIA terms)	None	N/A	None







3.17 References

ABP Research (2007) MEPF 04/04: Predictive Modelling- Coupling Physical and Ecological Models: Final Report, MEPF 04/04, R/3482/1, Defra.

ABPmer (2010) Area 506 Dredging Licence Application: Coastal Impact Study. DEME Building Materials Ltd. September 2010, R.1677, 51pp.

ABPmer, (2013b) Application Area 483 and 484 Plume Study. For Emu. Report R.2080

Agnalt, A.L., Kristiansen, T.S. and Jorstad, K.E. (2007) Growth, Reproductive Cycle and Movement of Berried European Lobsters (Homarus gammarus) in a Local Stock off Southwestern Norway. ICES Journal of Marine Sciences 64:288-297.

Alheit J & Hagen E (1997) Long-term climate forcing of European herring and sardine populations. Fisheries Oceanography 6: 130-139.

Alheit J, Pohlmann T, Casini M, Greve W, Hinrichs R, Mathis M, O'Driscoll K, Vorberg R & Wagner C (2012) Climate variability drives anchovies and sardines into the North and Baltic Seas. Progress in Oceanography 96: 128-139.

Allen, J., Boyes, S., Burdon, D., Cutts, N., Hawthorne, E., Hemingway, K., Jarvis, S., Jennings, K., Mander, L., Murby, P., Proctor, N., Thomson, S. and R. Waters. (2003) The Humber Estuary: A Comprehensive Review of its Nature Conservation Interest. English Nature Research Reports Number 547. English Nature, Peterborough, UK.

Amara, R. Mahe, K. LePape, O. Desroy, N. (2004) Growth, feeding and distribution of the solenette Buglossidium Luteum with particular reference to its Habitat Preference. Journal of Sea Research, 51, 211-217.

Andersson, M. H., Berggren, B., Wilhelmsson, D., and Öhman, M. C. (2009) Epibenthic Colonization of Concrete and Steel Pilings in a Cold-Temperate Embayment: A Field Experiment. Helgoland Marine Research, 63, pp. 249–260.

Andersson, M. and Öhman, M. (2010) Fish and sessile assemblages associated with wind-turbine constructions in the Baltic Sea. Marine and Freshwater Research 61, 642-650.

Andersson, M. H. (2011) Offshore Wind Farms - Ecological Effects of Noise and Habitat Alteration on Fish. PhD Thesis, Department of Zoology, Stockholm University. [online] Available at: <u>http://su.diva-portal.org/smash/record.jsf?pid=diva2:391860</u> [Accessed December 2011].

Appleby, J.A. and Scarratt (1989) Physical effects of suspended solids on marine and estuarine fish and shellfish, with special reference to ocean dumping: a literature review. Canadian Technical Report of Fisheries and Aquatic Sciences No. 1681. October 1989.

Baeyens, W., Leermakers, M., Papina, T., Saprykin, N., Brion, N., Noyen, J., De Gieter, M., Elskens, M., Goeyens, L. (2003) Bioconcentration and Biomagnification of Mercury and Methylmercury in North Sea and Scheldt Estuary Fish. Archives of Environmental Contamination and Toxicology 45, 498-508.

Bechmann, R., Larsen, B., Taban, I., Hellgren, L., Møller, P., Sanni, S. (2010) Chronic exposure of adults and embryos of Pandalus borealis to oil causes PAH accumulation, initiation of biomarker responses and an increase in larval mortality. Marine Pollution Bulletin 60, 2087-2098.

Beggs SE, Cardinale M, Gowen RJ & Bartolino V (2013) Linking cod (Gadus morhua) and climate: investigating variability in Irish Sea cod recruitment. Fisheries Oceanography 23: 54-64

BEIS (2016) UK Offshore Energy Strategic Environmental Assessment 3 (OESEA 3). Appendix 1a.4 – Fish and Shellfish. March 2016.

Berge, J. and Brevik, E. (1996) Uptake of metals and persistent organochlorines in crabs (Cancer pagurus) and flounder (Platichthys flesus) from contaminated sediments: mesocosm and field experiments. Marine Pollution Bulletin 33, 46-55.

Bergström, L., Sundqvist, F., Bergström, U. (2013) Effects of an offshore wind farm on temporal and spatial patterns in the demersal fish community. Marine Ecology Progress Series 485, 11pp.

Birklund, J. and Wijsman, J. W. M. (2005) Aggregate Extraction: A Review on the Effects on Ecological Functions. Report Z3297/10 SAWDPIT Fith Framework Project no EVK3-CT-2001-00056. [online] Available at: <u>http://www.fws.gov/filedownloads/ftp_gis/R4/Louisiana_ES/Walther/Dredge%20holes/sandpitecology.pdf</u> [Accessed October 2011].

Bodznick, D. and Northcutt, R.G. (1981) Electroreception in Lampreys: Evidence that the Earliest Vertebrates were Electroreceptive. Science, 212, 465-467.

Bodznick, D. and Preston, D.G. (1983) Physiological Characterization of Electroreceptors in the Lampreys. Ichthyomyzon uniscuspis and Petromyzon marinus. Journal of Comparative Physiology 152, 209-217.

Bohnsack, J. A. (1989) Are High Densities of Fishes at Artificial Reefs the Result of Habitat Limitation or Behavioural Preference? B. Mar. Sci., 44(2), pp. 631-645.

Boles, L.C. and Lohmann, K.J. (2003) True Navigation and Magnetic Maps in Spiny Lobsters. Nature 421: 60-63.

Bolle, L. J., de Jong, C. A. F., Bierman, S., de Hann, D., Huijer, T., Kaptein, D., Lohman, M., Tribuhl, S., van Beek, P., van Damme, C. J. G., van den Berg, F., van der Heul, J., van Keeken, O., Wessels, P. and Winter, E. (2011) Effect of Piling Noise on the Survival of Fish Larvae (Pilot Study). IMARES Report number CO92/11.

Bolle, L. J., de Jong, C. A. F., Bierman, S., van Beek, P., van Keeken, O., Wessels, P., van Damme, C. J. G., Winter, E., de Hann, D. and Dekeling, R. P. A. (2012) Common Sole Larvae Survive High Levels of Pile-Driving Sound in Controlled Exposure Experiments. PLoS ONE, 7(3), pp.e33052 doi:10.1371/journal.pone.0033052.







BOWind (2008) Barrow Offshore Wind Farm Post Construction Monitoring Report. First annual report. 15 January 2008, 60pp.

Brown and May (2009) Sheringham Shoal pre-construction herring spawning survey. 21st September to 8th December 2009. Final Report.

Bucholtz, R.H., Tomkiewicz, J. and Dalskov, J. (2008) Manual to Determine Gonadal Maturity of Herring (Clupea harengus L.). DTU Aqua-report 197-08. Charlottenlund: National Institute of Aquatic Resources.

Bunn, N.A., Fox, C.J. and Webb, T. (2000) A Literature Review of Studies on Fish Egg Mortality: Implications for the Estimation of Spawning Stock Biomass by the Annual Egg Production Method. Cefas Science Series Technical Report No 111, pp 37.

Byrne Ó Cléirigh Ltd, Ecological Consultancy Services Ltd (EcoServe) and School of Ocean and Earth Sciences, University of Southampton (2000) Assessment of Impact of Offshore Wind Energy Structures on the Marine Environment. Prepared for the Marine Institute.

Callaway, R., Alsvag, J., De Boois, I., Cotter, J., Ford, A., Hinz, H., Jennings, S., Kroncke, I., Lancaster, J., Piet, G., Prince, P. and Ehrich, S. (2002) Diversity and Community Structure of Epibenthic Invertebrates and Fish in the North Sea. ICES Journal of Marine Science 59:1199- 1214.

Campbell, A., and Stasko, A. B. (1985) Movements of tagged American lobster, Homarus americanus, off southwestern Nova Scotia. Canadian Journal of Fisheries and Aquatic Sciences, 42: 229–238.

Cefas (Centre for Environment, Fisheries and Aquaculture Science) (2009) Strategic Review of Offshore Wind Farm Monitoring Data Associated with FEPA Licence Conditions. Project ME1117. July 2009.

Centrica Energy (2009) Race Bank Offshore Wind Farm. Environmental Statement, Chapter 6 Biological Environment. 213pp.

Centrica (2017) A-Fields Decommissioning Saturn (Annabel) and Audrey Fields Environmental Impact Assessment. Document ID: CEU-DCM-SNS0096-REP-0009. September 2017.

Chung-Davidson., Y., Bryan, M.B., Teeter, J., Bedore, C.N., and Li, W. (2008) Neuroendocrine and Behavioural Responses to Weak Electric Fields in Adult Sea Lampreys (Petromyzon marinus). Hormones and Behaviour, 54(1), 34-40.

CIEEM (2016) Guidelines for Ecological Impact Assessment in the UK and Ireland. Terrestrial, Freshwater and Coastal. Chartered Institute of Ecology and Environmental Management. Second Edition. January 2016.

Claireaux, G., Désaunay, Y., Akcha, F., Aupérin, B., Bocquené, G., Budzinski, H., Cravedi, J., Davoodi, F., Galois, R., Gilliers, C., Goanvec, C., Guérault, D., Imbert, N., Mazéas, O., Nonnotte, G., Nonnotte, L., Prunet, P., Sébert, P., Vettier, A. (2004) Influence of oil exposure on the physiology and ecology of the common sole Solea solea: Experimental and field approaches. Aquatic Living Resources 17, 335-351.

CMACS (Centre for Marine and coastal studies). (2003) A Baseline Assessment of Electromagnetic fields Generated by Offshore Wind farm Cables. Report No. COWRIE EMF-01-2002, 66. Centre for Marine and Coastal Studies, Birkenhead, UK.

Comeau, M., and Savoie, F. (2002) Movement of American lobster (Homarus americanus) in the southwestern Gulf of St Lawrence. Fishery Bulletin US, 100: 181–192.

Conoco Phillips (2017a) LOGGS Satellites Vulcan UR, Viscount VO, Vampire OD and Associated Infield Pipelines Decommissioning Programme, Final Version. Report Reference COP-SNS-L-XX-X-PM-12-00001. November 2017.

Conoco Phillips (2017b) Viking Satellites DC, DD, ED, GD, HD, Infield Pipelines Decommissioning Programme, Final Version. Report Reference COP-SNS-V-XX-X-PM-12-00001. November 2017.

Coull, K. A., Johnstone, R and Rogers, S. I. (1998) Fishery Sensitivity Maps in British Waters. Published and distributed by UKOOA Ltd.

Crown Estate (2012) The area involved – 14th Annual Report. Marine Aggregate Dredging 2011.

The Crown Estate (2017) The area involved – 19th annual report. Marine Aggregate Extraction 2016. Available from: <u>https://www.thecrownestate.co.uk/media/1097988/bmapa-ce-19th-ann-rep-singles-021117.pdf</u>. [Accessed 12 December 2017].

Danish Energy Agency (2013) Danish Offshore Wind. Key Environmental Issues - a Follow-up. The Environmental Group: The Danish Energy Agency, The Danish Nature Agency, DONG Energy and Vattenfall.

Department for Energy and Climate Change (DECC) (2011c) Offshore Energy Strategic Environmental Assessment: OESEA2 Environmental Report – Future Leasing/Licensing for Offshore Renewable Energy, Offshore Oil and Gas, Hydrocarbon Gas and Carbon Dioxide Storage and Associated Infrastructure. Department for Energy and Climate Change, February 2011. URN 10D/1024.

DECC (2016a) UK Offshore Energy Strategic Environmental Assessment 3 (OESEA3) Appendix 1a.4 Fish and Shellfish.

DECC (2011a) Overarching National Policy Statement for Energy (NPS EN-1). Department of Energy and Climate Change. July 2011. 121pp.

DECC (2011b) National Policy Statement for Renewable Energy Infrastructure (NPS EN-3). Department of Energy and Climate Change. July 2011. 82pp.

DECC (2011c) Overarching National Policy Statement for Electricity Networks Infrastructure (NPS EN-5). Department of Energy and Climate Change. July 2011. 32pp.

Department for Business, Energy and Industrial Strategy (BEIS) (2017) Record of the Habitats Regulations Assessment undertaken under Regulation 5 of the Offshore Petroleum Activities (Conservation of Habitats)







regulations 2001 (As Amended). Viking and LOGGS Phase 1 decommissioning and Strategic Review of proposed further decommissioning at Viking and LOGGS. ConocoPhillips (U.K.) Limited. September 2017.

Desprez, M. (2000) Physical and biological impact of marine aggregate extraction along the French coast of the eastern English Channel: short and long-term post-dredging restoration. ICES Journal of Marine Science 57, 1428-1438.

DTI (2002) An overview of cephalopods relevant to the SEA2 and SEA3 areas. Prepared by the University of Aberdeen. August 2002.

Dudgeon Offshore Wind Limited (2009) Dudgeon Offshore Wind Farm. Environmental Statement, Section 11: Natural fish resource. Prepared by Royal Haskoning on behalf of Dudgeon Offshore Wind Limited. 83pp.

Eggens, M., Bergman, A., Vethaak, D., van der Weiden, M., Celande, M. Boon, JP. (1995) Cytochrome P4501A indices as biomarkers of contaminant exposure: results of a field study with plaice (Pleuronectes platessa) and flounder (Platichthys flesus) from the southern North Sea. Aquatic Toxicology 32, 211-225.

EIFCA (2015) Research Report 2015. Crab and lobster stock assessment. Eastern Inshore Fisheries and Conservation Authority. 42pp.

Ellis, J.R., Milligan, S.P., Readdy, L., Taylor, N. and Brown, M.J. (2012) Spawning and Nursery Grounds of Selected Fish Species in UK Waters. Sci. Ser. Tech. Rep., Cefas Lowestoft, 147: 56 pp.

EMU (2004) Subsea Cable Decommissioning – A Limited Environmental Appraisal. Report commissioned by British Telecommunications plc, Cable and Wireless and AT&T, Report no. 04/J/01/06/0648/0415, available from UKCPC.

EMU (2008a) Barrow Offshore Wind Farm Monopile Ecological Survey. Report No 08/J/1/03/1321/0825. Report prepared on behalf of Narrow Offshore Wind Ltd. December 2008.

EMU (2008b) Kentish Flats Offshore Wind Farm Turbine Foundation Faunal Colonisation Diving Survey. Report No 08/J/1/03/1034/0839. Prepared on behalf of Kentish Flats Ltd. November 2008.

ERM, (2012) Humber Aggregate Dredging Association. Marine Aggregate Regional Environmental Assessment of the Humber and Outer Wash Region May 2012.

ESFJC (2010) Fisheries Mapping Project. East Sea Fisheries Joint Committee. Available at: <u>http://www.eastern-ifca.gov.uk/about/fisheries/fisheries-mapping-project/</u>

Forewind (2013) Dogger Bank Creyke Beck Environmental Statement, Chapter 13: Fish and Shellfish Ecology. Application Reference: 6.13, August 2013, 306pp.

Forewind (2014) Dogger Bank Teesside A & B. Environmental Statement. Chapter 13: Fish and Shellfish Ecology. Application Reference: 6.13. March 2014.

Frederiksen M, Edwards M, Richardson AJ, Halliday NC & Wanless S (2006). From plankton to top predators: bottom-up control of a marine food web across four trophic levels. Journal of Animal Ecology 75: 1259-1268.

GDF Suez (2011) Cygnus Field Development Environmental Statement. DECC Ref: D/4119/2001.

GDF Suez (2012) Juliet Field Development Environmental Statement.

Gill, A. B., Gloyne-Phillips, I., Neal, K. J. and Kimber, J. A. (2005) The Potential Effects of Electromagnetic Fields Generated by Sub-Sea Power Cables Associated with Offshore Wind Farm Developments on Electrically and Magnetically Sensitive Marine Organisms – A Review. COWRIE 1.5 Electromagnetic Fields Review.

Gill, A.B., Huang, Y., Gloyne-Philips, I., Metcalfe, J., Quayle, V., Spencer, J. and Wearmouth, V. (2009) COWRIE 2.0 Electromagnetic Fields (EMF) Phase 2: EMF-Sensitive Fish Response to EM Emissions from Sub-Sea Electricity Cables of the Type used by the Offshore Renewable Energy Industry. COWRIE-EMF-1-06.

Gill, A. B. and Bartlett, M. (2010) Literature Review on the Potential Effects of Electromagnetic Fields and Subsea Noise from Marine Renewable Energy Developments on Atlantic Salmon, Sea Trout and European Eel. Scottish Natural Heritage, Commissioned Report No. 401. (Sutton and Boyd, 2009).

Gill, A.B. and Taylor. H. (2001) The Potential of Electromagnetic Fields Generated by Cabling between Offshore Wind Turbines upon Elasmobranch Fishes. Report for the Countryside Council for Wales (CCW Science report No. 488) 60pp.

Hart, P.J.B., Blyth, R.E., Kaiser, M.J. and Jones, G.E. (2004) Sustainable Exploitation with Minimal Conflict: Is It Possible? In: Who owns the sea? (Who owns the sea workshop proceedings, Tjarno, Sweden, 24 - 27 June 2002), M. Johnson and C. Wheatley eds.

Hawkins, A. (2006) Effects on fish of pile driving, wind turbines, and other sources. J. Acoust. Soc. Am., 119, pp. 3283.

Hawkins, A. (2009) The impact of pile driving upon fish. Proc. Inst. Acoustics, vol.31. pt.1, pp. 72-79.

Hawkins, A. D. and Popper, A. N. (2016) A sound approach to assessing the impact of underwater noise on marine fishes and invertebrates. ICES Journal of Marine Science, 74 (3): 635-651.

Hawkins, A. D., Roberts L., and S. Cheesman (2014a) Responses of free-living coastal pelagic fish to impulsive sounds, J. Acoust. Soc. Am., 135, PP3101-3116

Hawkins, A. D., Pembroke, A. E., and Popper A., N. (2014b) Information gaps in understanding the effects of noise on fishes and invertebrates, Rev. Fish Biol. Fisheries, <u>http://dx.doi.org/10.1007/s11160-014-9369-3</u>, Springer International Publishing.







Heath M.R., Neat F.C., Pinnegar J.K., Reid D.G., Sims D.W. & Wright P.J. (2012) Review of climate change impacts on marine fish and shellfish around the UK and Ireland. Aquatic Conservation: Marine and Freshwater Ecosystems 22: 337-367.

Hirata K (1999). Swimming speeds of some common fish. National Maritime Research Institute (Japan). Data Sourced from Iwai T, Hisada M (1998) Fishes - Illustrated Book of Gakken (in Japanese), Gakken. Accessed 8th March 2017 at http://www.nmri.go.jp/ eng/khirata/fish/general/speed/speede/htm

Holland, G. J., Greenstreet, S. P. R., Gibb, I. M., Fraser, H. M. and Robertson, M. R., (2005) Identifying Sandeel Ammodytes marinus Sediment Habitat Preferences in the Marine Environment. Mar. Ecol. Prog. Ser., 303, pp. 269-282.

Huang, Y. (2005) Electromagnetic Simulations of 135-kV Three phase Submarine Power Cables. Centre for Marine and Coastal Studies, Ltd. Prepared for Sweden Offshore.

Hvidt, C. B., Bech, M., & Klaustrup, M. (2003) Monitoring programme-status report 2003. Fish at the cable trace. Nysted offshore wind farm at Rødsand. Bioconsult.

Inger, R., Attril, M.J., Bearhop, S., Broderick, A.C., Grecian, W.J., Hodgson, D.J., Mills, C., Sheehan, E., Votier, S.C., Witt, M.J., and Godley, B.J. (2009) Marine Renewable Energy: Potential Benefits to Biodiversity? An Urgent Call for Research. Journal of Applied Ecology, 46, 1145-1153.

Jensen, H., Kristensen, P.S., Hoffmann, E. (2004) Sandeels in the wind farm area at Horns Reef. Report to ELSAM, August 2004. Danish Institute for Fisheries Reearch, Charlottenlund.

Jensen, H., Rindorf, A., Wright, P.J. and Mosegaard, H. (2010) Inferring the location and scale of mixing between habitat areas of lesser sandeel through information from the fishery. ICES Journal of Marine Science, 68 (1), p42.

Jessop, R.W., Woo, J.R. and Torrice, L. (2007) Eastern Sea Fisheries Joint Committee Research Report. Eastern Sea Fisheries Joint Committee, 259pp.

Jones, L.A., Coyle, M.D., Evans, D., Gilliland, P.M., and Murray, A.R. (2004) Southern North Sea Marine Natural Area Profile: A Contribution to Regional Planning and Management of the Seas around England. Peterborough: English Nature.

Judd, A. (2012) Guidelines for data acquisition to support marine environmental assessments of offshore renewable energy projects. Cefas contract report: ME5403 – Module 15 submitted to Defra and the MMO.

Krone, R. Gutowa, L. Joschko, TJ. Schröder, A. (2013) Epifauna dynamics at an offshore foundation Implications of future wind power farming in the North Sea. Marine Environmental Research, 85, 1-12.

Lindeboom, H.J., Kouwenhoven, H.J., Bergman, M.J.N., Bouma, S., Brasseur, S., Daan, R., Fijn, R.C. de Haan, D., Dirksen, S., van Hal, R., Hille Ris Lambers, R., ter Hofstede, R., Krijgsveld, K.L., Leopold, M. and Scheidat, M. (2011) Short-term ecological effects of an offshore wind farm in the Dutch coastal zone; a compilation. Environmental Research Letters, 6, 035101, 13pp.

Lindegren M, Diekmann R & Möllmann C (2010) Regime shifts, resilience and recovery of a cod stock. Marine Ecology Progress Series 402: 239-253

Linley, E.A.S., Wilding, T.A., Black, K., Hawkins, A.J.S. and Mangi S. (2007) Review of the Reef Effects of Offshore Wind Farm Structures and their Potential for Enhancement and Mitigation. Report from PML Applications Ltd and the Scottish Association for Marine Science to the Department for Business, Enterprise and Regulatory Reform (BERR), Contract No: RFCA/005/0029P.

Madsen, P. T. (2005) Marine Mammals and Noise: Problems with Root Mean Square Sound Pressure for Transients", J. Acoust. Soc. Am., 117, pp. 3952-3956.

Malme, C. I., Miles, P. R., Miller, G. W., Richardson, W. J., Reseneau, D. G., Thomson, D. H., Greene, C. R. (1989) Analysis and Ranking of the Acoustic Disturbance Potential of Petroleum Industry Activities and Other Sources of Noise in the Environment of Marine Mammals in Alaska, C. R., BBN Report No. 6945 OCS Study MMS 89-0005. Reb. From BBN Labs Inc., Cambridge, MA, for U.S. Minerals Managements Service, Anchorage, AK. NTIS PB90-188673.

Marine Management Organisation (MMO) (2013) Marine conservation zones and marine licensing. April 2013.

Marine Management Organisation (MMO). (2014) East Marine Plans. https://www.gov.uk/government/publications/east-inshore-and-east-offshore-marine-plans. Accessed on 14 March 2017.

McCauley, R. D., Fewtrell, J., Duncan, A. J., Jenner, C., Jenner, M-N., Penrose, J. D., Prince, R. I. T., Adhitya, A., Murdoch, J. and McCabe, K. (2000) Marine Seismic Surveys – A Study of Environmental Implications. Appea Journal, pp. 692-707.

McCully, S.R., Burt, G.J., Silva, J.F. and Ellis, J.R. (2013) Monitoring thornback ray movements and assessing stock levels. Centre for Environment, Fisheries and Aquaculture Science (Lowestoft), Fishery Science Partnership, Programme 35, 33 pp.

National grid Viking Link Ltd. (2017) Viking Link. Volume 2: UK Offshore Environmental Statement. Document No VKL-07-30-J800-007. August 2017.

Neal, K.J. & Wilson, E. (2008) *Cancer pagurus* Edible crab. In Tyler-Walters H. and Hiscock K. (eds) Marine Life Information Network: Biology and Sensitivity Key Information Reviews, [on-line]. Plymouth: Marine Biological Association of the United Kingdom. Available from: <u>http://www.marlin.ac.uk/species/detail/1179</u>.







Net Gain (2011) Final Recommendations, Submission to Natural England & JNCC, Section 7.4 (Site Assessment Document). NG 4, Wash Approach. North Sea Marine Conservation Zones Project. Version 1.1.

Newell, RC. Seiderer, LJ. Hitchcock, DR. (1998) The impact of dredging works in coastal waters: A review of the sensitivity to disturbance and subsequent recovery of biological resources on the sea bed. Oceanography and Marine Biology, 36, 127-178.

Nedwell, J. R., Parvin, S. J., Edwards, B., Workman, R., Brooker, A. G. and Kynoch, J. E. (2007) Measurement and Interpretation of Underwater Noise During Construction and Operation of Wind farms in UK waters, Subacoustech Report No. 544R0738 to COWRIE Ltd. ISBN: 978-0-9554279-5-4.

Normandeau (Normandeau Associates, Inc.), Exponent Inc., T. Tricas, T. and Gill, A. (2011) Effects of EMFs from Undersea Power Cables on Elasmobranchs and Other Marine Species. U.S. Dept. of the Interior, Bureau of Ocean Energy Management, Regulation, and Enforcement, Pacific OCS Region, Camarillo, CA.OCS Study BOEMRE 2011-09. [online] Available at: <u>http://www.gomr.boemre.gov/PI/PDFImages/ESPIS/4/5115.pdf.</u>

Öhman, M.C., Sigray, P. and Westerberg, H. (2007) Offshore Windmills and the Effects of Electromagnetic Fields on Fish. Ambio, 36: 630-633.

OSPAR (2010a) Quality Status Report 2010. OSPAR Commission, London, 176pp.

Palmork, KH. Solbakken, JE. (1979) Accumulation and Metabolism of Phenanthrene in Norway Lobster (Nephrops norvegicus). ICES Marine Environment Quality Committee.

Pearson, W. H., Skalski, J. R. and Malme, C. I. (1992) Effects of Sounds from a Geophysical Survey Device on Behaviour of Captive Rockfish (Sebastes spp.). Can. J. Fish. Aquat. Sci., 49, pp. 1343-1355.

Pena, H., Handegard, N. O., and Ona, E. (2013) Feeding herring schools do not react to seismic air gun surveys. ICES Journal of Marine Science, 70: 1174–1180.

Perez-Dominguez, R. (2008) Fish Pilot Studies in the Humber Estuary, UK. Institute of Estuarine and Coastal Studies (IECS), University of Hull, UK. Report produced as part of the European Interreg IIIB HARBASINS project.

Petersen, JK. Malm, T. (2006) Offshore Windmill Farms: Threats to or possibilities for the marine environment. AMBIO, 35, 75-80.

Phua, C. van den Akker, S. Baretta, M. van Dalfsen, J.(2002) Ecological Effects of Sand Extraction in the North Sea. The North Sea Foundation.

Piatt, JF. Anderson, P. (1996) Response of Common Murres to the Exxon Valdez Oil Spill and Long term changes in the gulf of Alaska Marine Ecosystem. American Fisheries Society Symposium, 18, 17pp.

Popper, A. N. and Hastings, M. C. (2009) The Effects of Anthropogenic Sources of Sound on Fishes. Journal of Fish Biology, 75, pp. 455-489.

Popper, A. N., Hawkins, A. D., Fay, R. R., Mann, D., Bartol, S., Carlson, Th., Coombs, S., Ellison, W. T., Gentry, R., Hal vorsen, M. B., Lokkeborg, S., Rogers, P., Southall, B. L., Zeddies, D. G. and Tavolga, W. N. (2014) ASA S3/SC1.4 TR-2014 Sound Exposure Guidelines for Fishes and Sea Turtles: A Technical Report prepared by ANSI-Accredited Standards Committee S3/SC1 and registered with ANSI. Springer and ASA Press, Cham, Switzerland.

Popper, A. N., Salmon, M. and Horch, K. W. (2001) Acoustic detection and communication by decapod crustaceans. Journal of Comparative Physiology A, 187 (2): 83-89.

Proctor, N., Elliott, M. and Allen, J. (2000) Fish Impingement Assessment: South Humber Bank Power Station 1999-2000. Report to Humber Power Ltd., Report No. Z096-F1-2000.

Proctor, N. and Musk, W. (2001) Fish Impingement Assessment: South Humber Bank Power Station 2000-2001. Report to Humber Power Ltd., Report No. Z109-F-2001.

Roberts, L., Cheesman, S., Elliott, M., and Breithaupt, T. (2016) Sensitivity of Pagurus bernhardus (L.) to substrateborne vibration and anthropogenic noise. Journal of Experimental Marine Biology and Ecology, 474: 185–194.

Rodmell, D.P. and Johnson, M.L. (2003) The Development of Marine Based Wind Energy Generation and Inshore Fisheries in UK Waters: Are They Compatible? In: Who owns the sea?, (Who owns the sea workshop proceedings, Tjarno, Sweden, 24 - 27 June 2002), M. Johnson and C. Wheatley eds.

Rogers, S.I., Millner, R.S. and Mead, T.A. (1998) The Distribution and Abundance of Young Fish on The East and South Coast of England (1981 to 1997). Cefas, Science Series Technical Report No. 108, 133pp.

Rogers, S. and Stocks, R. (2001) North Sea Fish and Fisheries Technical Report TR_003 Strategic Environmental Assessment – SEA2 Cefas and FRS.

Sabatini, M. & Hill, J.M. (2008) *Nephrops norvegicus* Norway lobster. In Tyler-Walters H. and Hiscock K. (eds) Marine Life Information Network: Biology and Sensitivity Key Information Reviews, [on-line]. Plymouth: Marine Biological Association of the United Kingdom. Available from: <u>http://www.marlin.ac.uk/species/detail/1672.</u>

Sand, O., Enger P. S., Karlsen H. E. and Knudesen, F. R. (2001) Detection of Infrasound in Fish and Behavioural Responses to Intense Infrasound in Juvenile Salmonids and European Silver Eels: A Mini Review, Am. Fish Soc. Symp. 26, pp. 183 - 193.

Scira Offshore Energy (2006) Sheringham Shoal offshore wind farm. Environmental Statement. May 2006.

Shell UK Limited (2017) Leman BH Decommissioning Programme. Shell Report Number: LBT-SH-AA-7180-00001-001. Rev A10. 05 April 2017.

Sigray, P. and Andersson, M.H. (2011) Particle Motion Measured at an Operational Wind Turbine in Relation to Hearing Sensitivity in Fish. J. Acoustic Soc. Am., 130(1) pp.200-207.

SMart Wind (2013) Hornsea Project One Environmental Statement.







SMart Wind (2015) Hornsea Project Two Environmental Statement.

Tasker, M. L., Amundin, M., Andre, M., Hawkins, A., Lang, W., and Merck, T. (2010) Marine Strategy Framework Task Group 11 Report and Other Forms of Energy. Underwater noise. Group. doi:10.2788/87079.

Teal, L. (2011) The North Sea fish community; past, present and future. Background document for the 2011 National Nature Outlook.

Tougaard, J. and Henriksen, O. D. (2009) Underwater Noise Form Three Types of Offshore Wind Turbines: Estimation of Impact Zones for Harbor Porpoises and Harbor Seals. J. Acoust. Soc. Am., 125, pp. 3766-3773.

Triton Knoll Offshore Wind Farm Ltd (TKOWFL) (2012) Triton Knoll Offshore Wind Farm Environmental Statement Prepared on behalf of Triton Knoll Offshore Wind Farm Limited. January 2012.

Ueno, S.P., Lovsund, P. and Ober, P.A. (1986) Effect of Time-Varying Magnetic Fields on the Action Potential in Lobster Giant Axon. Medical and Biological Engineering and Computing 24.

van Deurs, M. Grome, T. M. Kaspersen, M. Jensen, H. Stenberg, C. Sørensen, T. K. Støttrup, J. Warnar, T. Mosegaar, H. (2012) Short and Long Term Effects of an Offshore Wind Farm on Three Species of Sandeel and their Sand Habitat. Marine Ecology Progress Series, 458: 169-180.

Vattenfall Wind Power Ltd. (2017) Norfolk Vanguard Offshore Wind Farm Preliminary Environmental Information Report, Volume 1, Chapter 11: Fish and Shellfish Ecology. October 2017.

Wahlberg, M., & Westerberg, H. (2004) Sovjetiske ubåde eller pruttende sild?. Fisk og Hav, 57, 12-21.

Wahlberg, M. and Westerberg, H. (2005) Hearing in Fish and their Reactions to Sounds from Offshore Wind Farms. Mar.Ecol. Prog. Ser., 288, pp. 295 – 309.

Wale, M. A., Simpson, S. D., and Radford, A. N. (2013) Size-dependent physiological responses of shore crabs to single and repeated playback of ship noise. Biology Letters, 9: 20121194.

Walker, P. A., Howlett, G., and Millner, R. (1997) Distribution, movement and stock structure of three ray species in the North Sea and eastern English Channel. – ICES Journal of Marine Science, 54: 797–808.

Westerberg, H., Langenfelt, I., Andersson, I., Wahlberg, M., and Sparrevik, E. (2007) Inverkan på fisk och fiske av SwePol Link - Fiskundersökningar 1999-2006 (in Swedish). Swedish Fisheries Agency.

Westerberg, H. and Langenfelt, I. (2008) Sub-Sea Power Cables and the Migration Behaviour of the European eel. Fisheries Management and Ecology, 15, 369-375.

Westerhagen, H. V (1988) Sublethal Effects of Pollutants on Fish Eggs and Larvae. In: Fish Physiology. Volume 11, Part A, pp 253-234. Academic Press, New York.

Wilhelmsson, D., Malm, T. and Ohman, M.C. (2006a) The Influence of Offshore Wind Power on Demersal Fish. ICES Journal of Marine Science 63, 775-784.

Wilhelmsson, D., Yahya, S.A.S. and Ohman, M.C. (2006b) Effects of high-relief structures on cold temperate fish assemblages: A field experiment. Marine Biology Research, 2006; 2: 136-147.

Wilhelmsson, D., Malm, T., Thompson, R., Tchou, J., Sarantakos, G., McCormick, N., Luitjens, S., Gullström, M., Patterson Edwards, J.K., Amir, O. and Dubi, A. (2010) Greening Blue Energy: Identifying and Managing the Biodiversity Risks and Opportunities of Offshore Renewable Energy. Edited by Gland, Switzerland: IUCN. 102 pp.

Winter H.V., Aarts G. and Van Keeken O.A. (2010) Residence time and behaviour of sole and cod in the Offshore Wind Farm Egmond aan Zee (OWEZ) IMARES, Wageningen YR Report number: C038/10, p 50.

Woodruff, DL. Ward, JA. Schultz, IR. Cullinan, VI. Marshall, KE. (2012) Effects of Electromagnetic Fields on Fish and Invertebrates Task 2.1.3: Effects on Aquatic Organisms Fiscal Year 2011 Progress Report. US Department of Energy.



