

Compensation Measures Areas of Search Offshore nesting A1: Southern North Sea

Hornsea Four Array Area

—— Economic Exclusion Zone Boundary

UK Offshore Windfarms

Compensation Measures Areas of Search

Offshore nesting



Coordinate system: ETRS 1989 UTM Zone 31N Scale@A3: 1:1,200,000

15 30

60 Kilometres

0 5 10 20 Nautical Miles

REV	REMARK	DATE
	First issue	23/07/2021



Compensation Measures Areas of Search Onshore nesting B1: Cayton Bay to Blyth

UK Offshore Windfarms

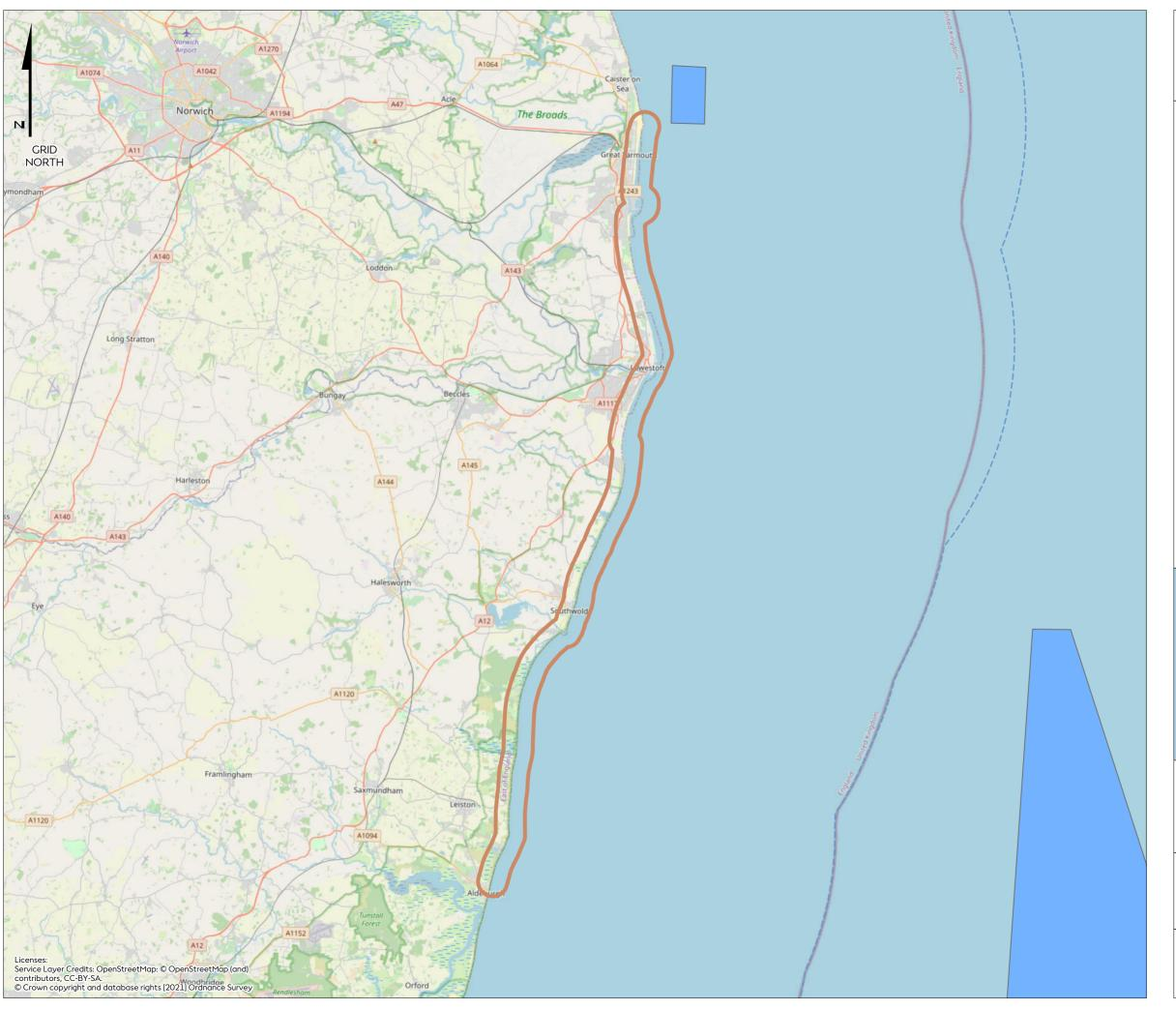
Compensation Measures Areas of Search

Onshore nesting



Coordinate system: ETRS 1989 UTM Zone 31N Scale@A3: 1:500,000

R	EV	REMARK	DATE
		First issue	23/07/2021



Compensation Measures Areas of Search Onshore nesting B2: Suffolk Coast

UK Offshore Windfarms

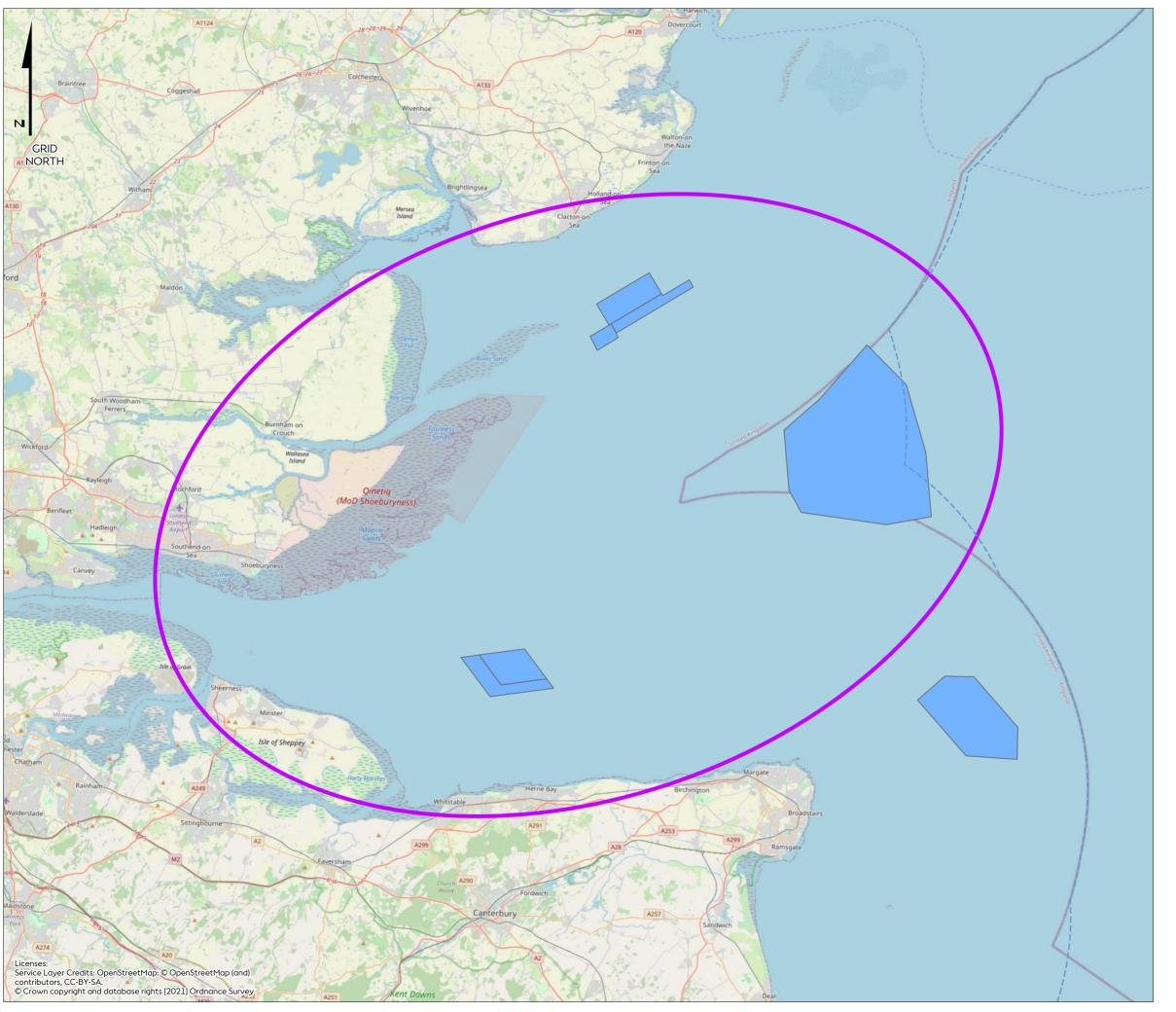
Compensation Measures Areas of Search

Onshore nesting



Coordinate system: ETRS 1989 UTM Zone 31N Scale@A3: 1:250,000

REV	REMARK	DATE
	First issue	23/07/2021



Compensation Measures Areas of Search Bycatch C1: Thames Estuary

UK Offshore Windfarms

Compensation Measures Areas of Search

Bycatch

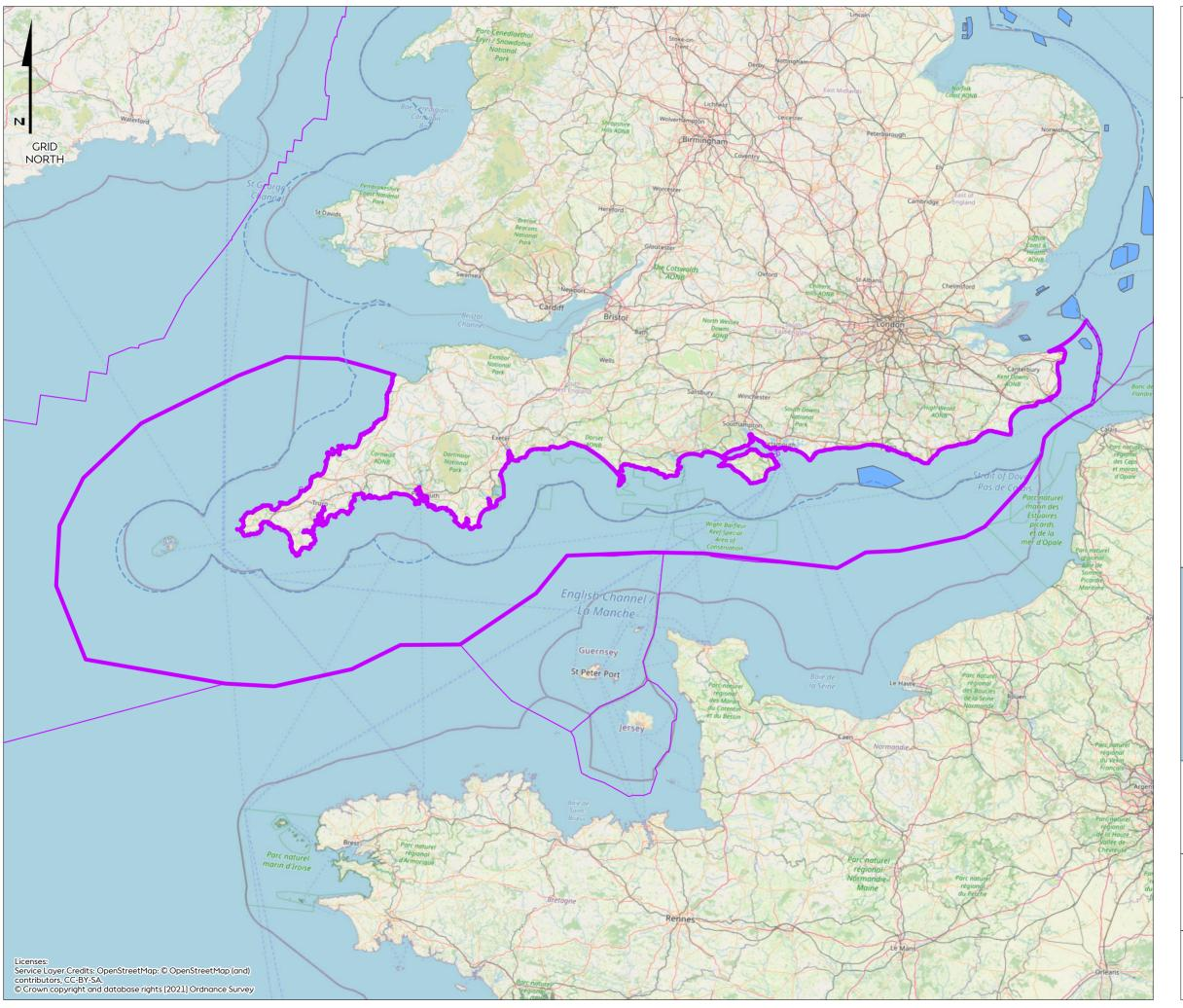


2 4 8 Nautical Miles

REV REMARK DATE

First issue 23/07/2021

11131 13000



Compensation Measures Areas of Search Bycatch

C2: South coast of England: Broadstairs to Plymouth

Economic Exclusion Zone Boundary

UK Offshore Windfarms

Compensation Measures Areas of Search

Bycatch



Coordinate system: ETRS 1989 UTM Zone 31N Scale@A3: 1:2,300,000

REV	REMARK	DATE
	First issue	23/07/2021



Compensation Measures Areas of Search Predator eradication D1: Isles of Scilly

Compensation Measures Areas of Search

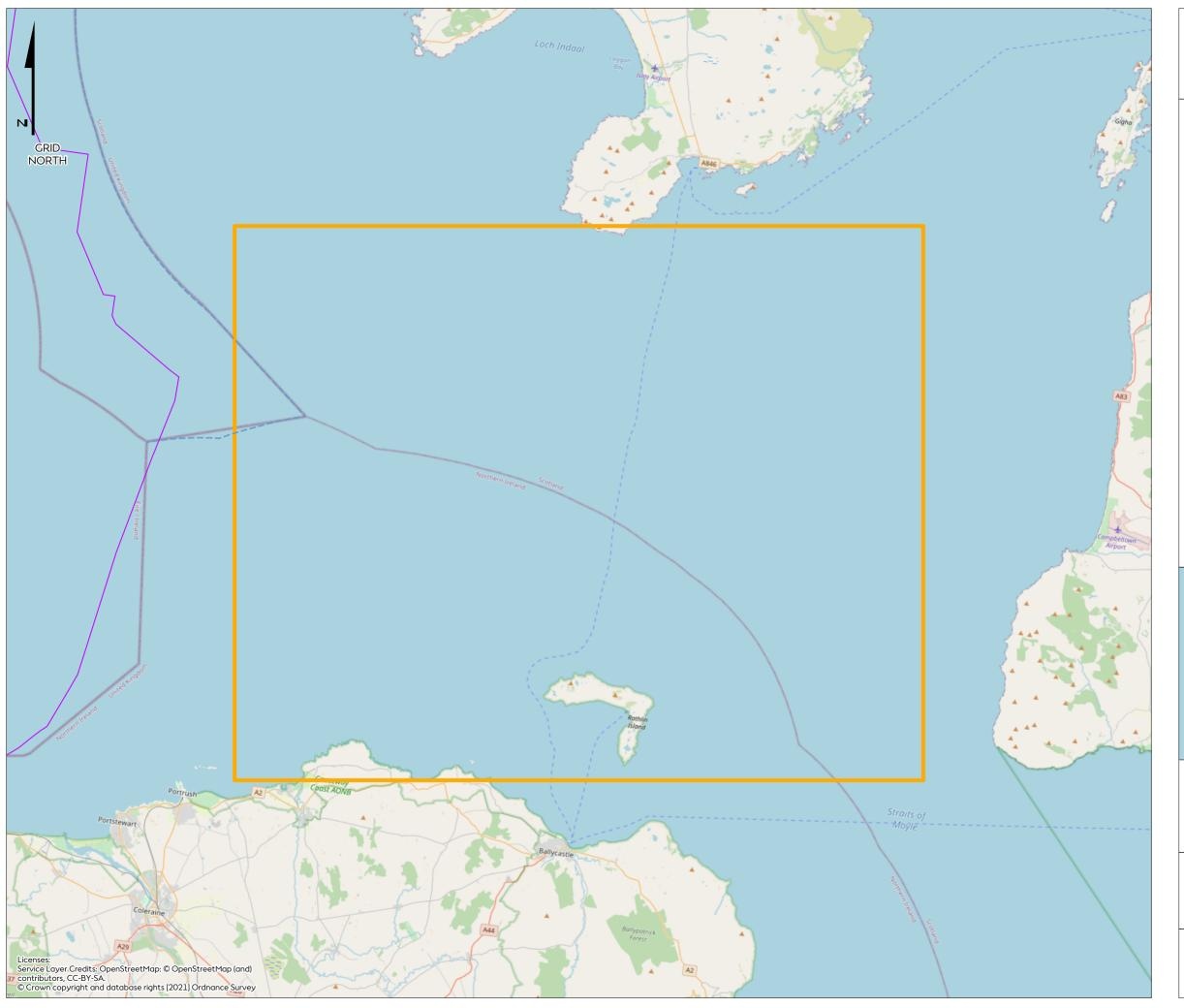
Predator eradication



Coordinate system: ETRS 1989 UTM Zone 31N Scale@A3: 1:300,000

JCu	3cdie@A3. 1.300,000								
0		4		8				16 Kilometres	
	1						-1		
0		2		4				8 Nautical Miles	

REV	REMARK	DATE
	First issue	23/07/2021
		·



Compensation Measures Areas of Search Predator eradication D2: Rathlin Island, Moyle, Northern Ireland

—— Economic Exclusion Zone Boundary

Compensation Measures Areas of Search

Predator eradication



Coordinate system: ETRS 1989 UTM Zone 31N Scale@A3: 1:250,000

3.25 6.5

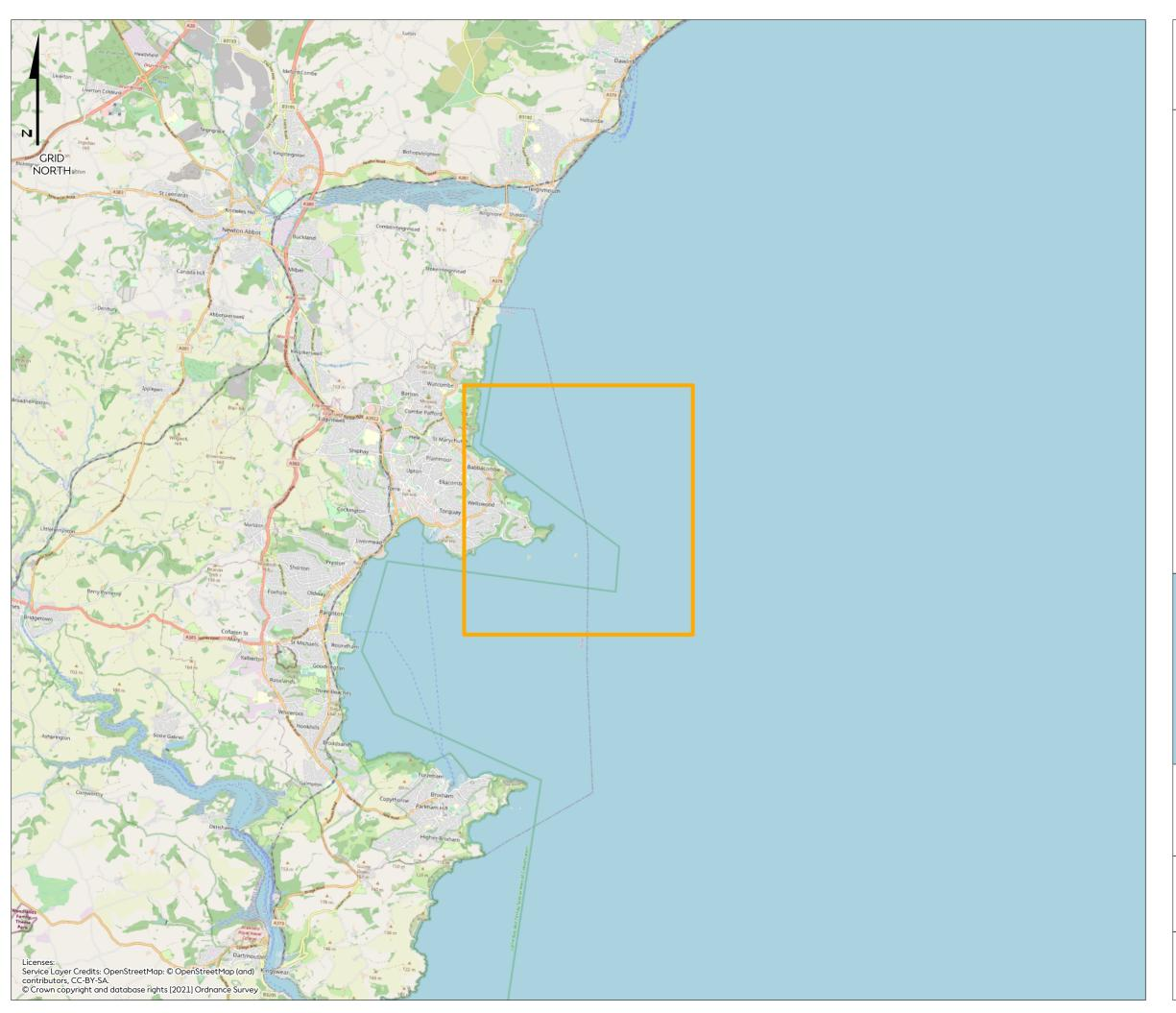
 1.75
 3.5
 7 Nautical Miles

 REMARK
 DATE

 First issue
 23/07/2021

13 Kilometres

First issue 23/07/2021



Compensation Measures Areas of Search Predator eradication D3: Torquay, Devon

Compensation Measures Areas of Search

Predator eradication



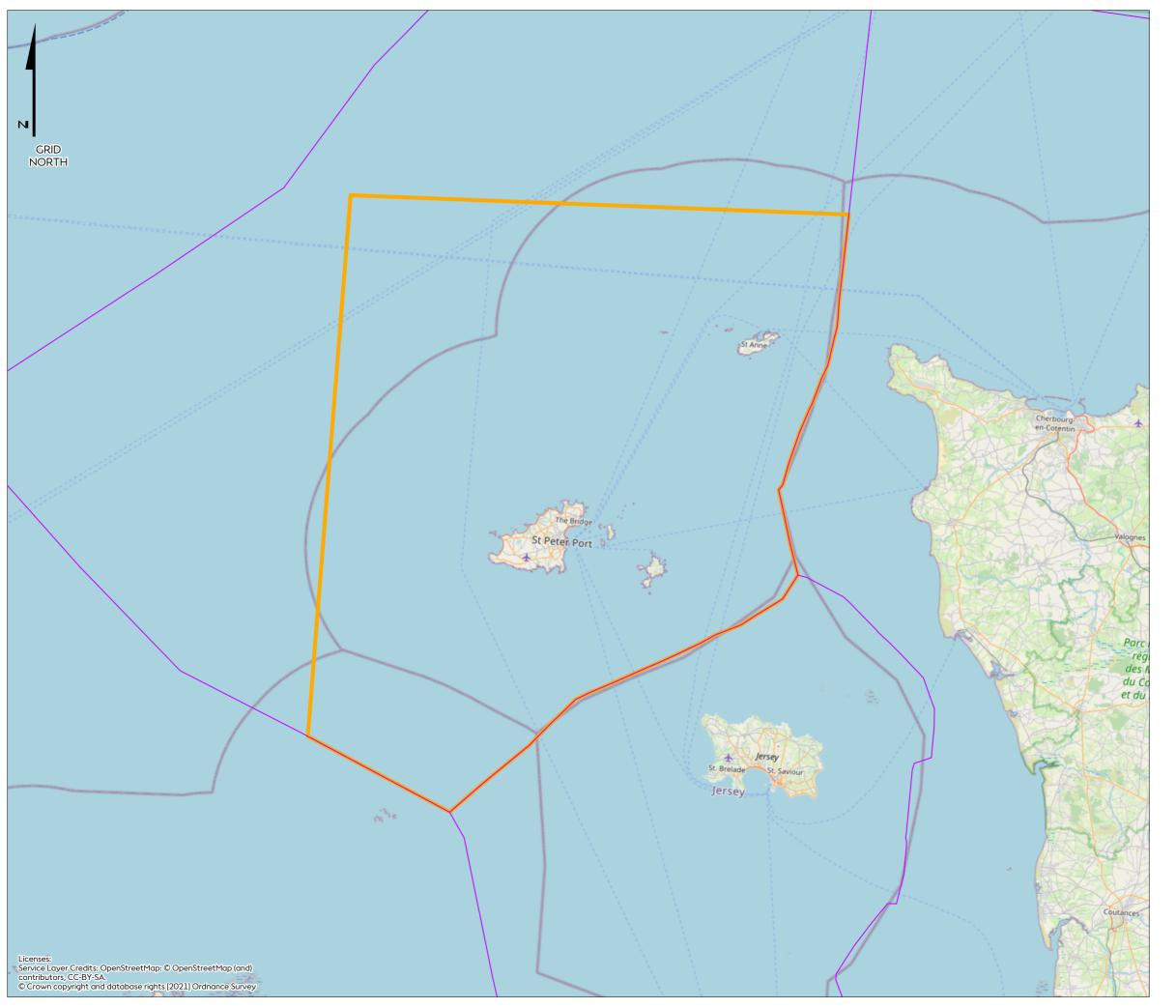
Coordinate system: ETRS 1989 UTM Zone 31N Scale@A3: 1:100,000

1.25

5 Kilometres

0 0.5 1 2 Nautical Miles

REV	REMARK	DATE	
	First issue	23/07/2021	
		·	



Compensation Measures Areas of Search Predator eradication D4: Guernsey and Alderney

—— Economic Exclusion Zone Boundary

Compensation Measures Areas of Search

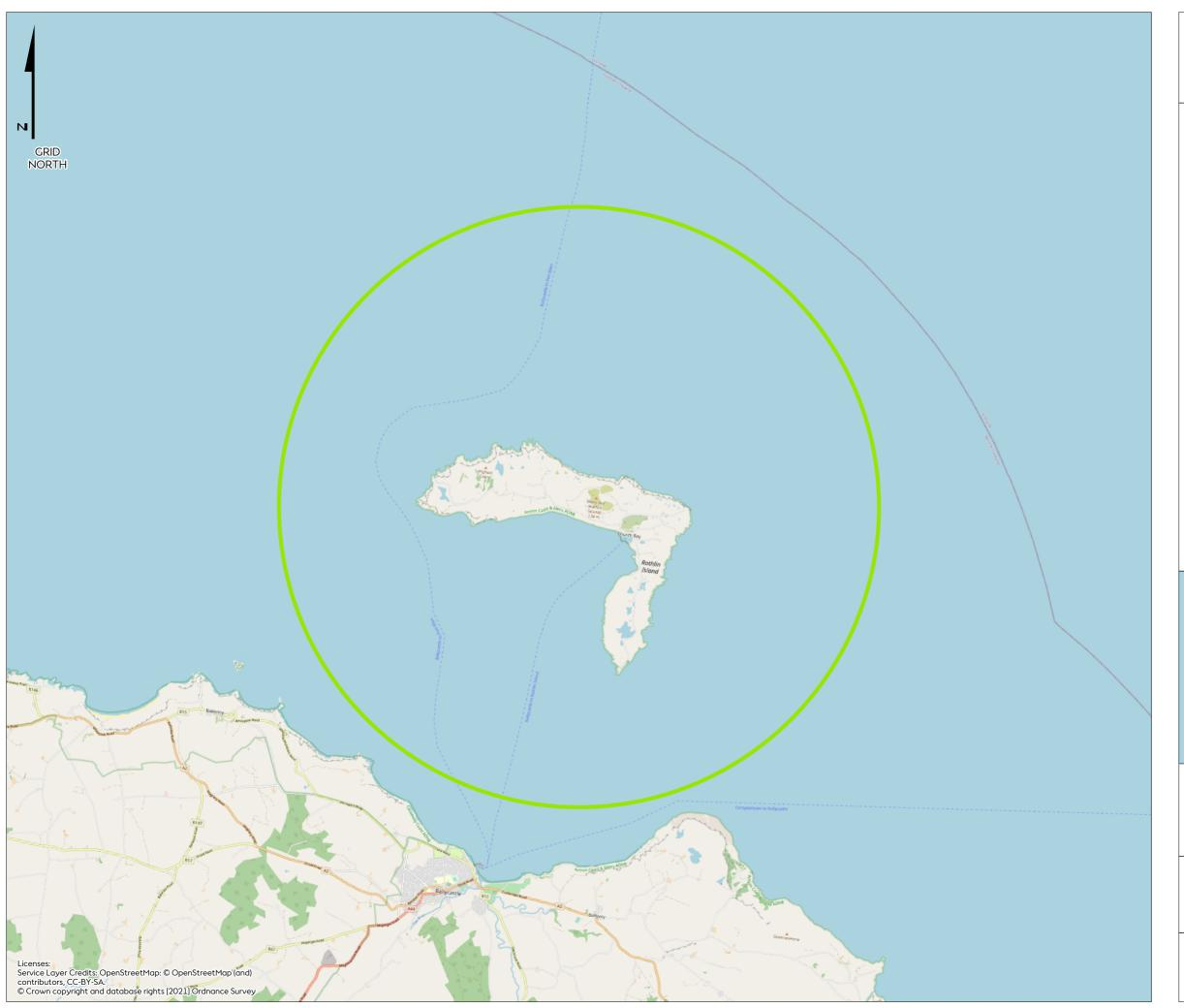
Predator eradication



Coordinate system: ETRS 1989 UTM Zone 31N Scale@A3: 1:500,000

		,			
0	5	10		20 Kilo	metres
L		\perp			
			1 1	ı	\neg
0	3.25	6.5			13 Nautical N

F	REV	REMARK	DATE
		First issue	23/07/2021



Compensation Measures Areas of Search Seagrass E1: Rathlin Island, Moyle, Northern Ireland

Compensation Measures Areas of Search

Seagrass



Coordinate system: ETRS 1989 UTM Zone 31N

Scale@A3: 1:100,000 1.25

2 Nautical Miles 0 0.5 1

Compensation Measures Areas of Search Document no: HOW040491 Created by: XDAOO Checked by: JOHLE Approved by: WATTS



5 Kilometres



Compensation Measures Areas of Search Seagrass E2: Isles of Scilly

Compensation Measures Areas of Search

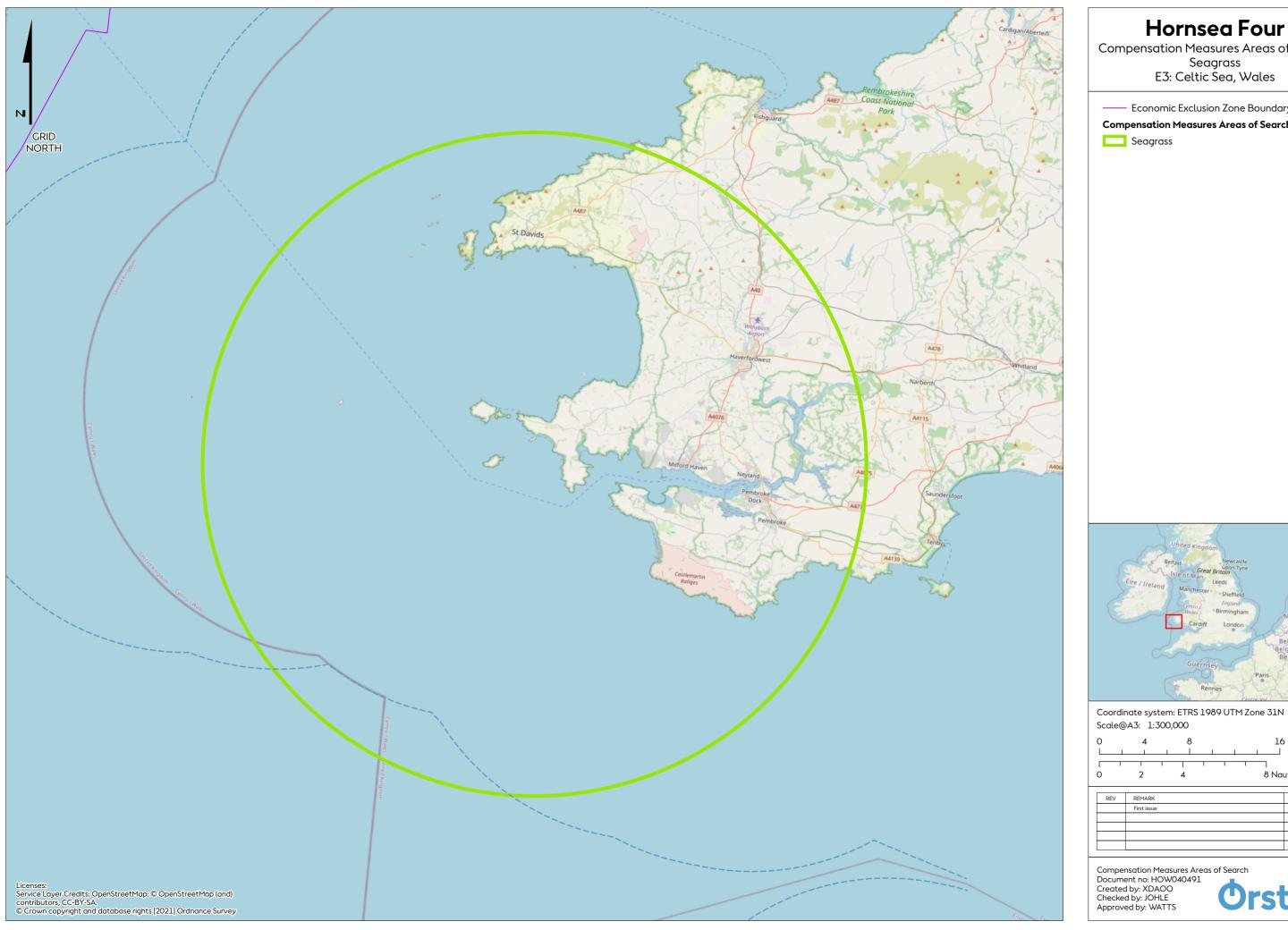
Seagrass



Coordinate system: ETRS 1989 UTM Zone 31N Scale@A3: 1:300.000

Scu	temA3: 1:	300,000	
0	4	8	16 Kilometres
		1	
0	2	4	8 Nautical Miles

REV	REMARK	DATE
	First issue	23/07/2021



Compensation Measures Areas of Search Seagrass E3: Celtic Sea, Wales

— Economic Exclusion Zone Boundary

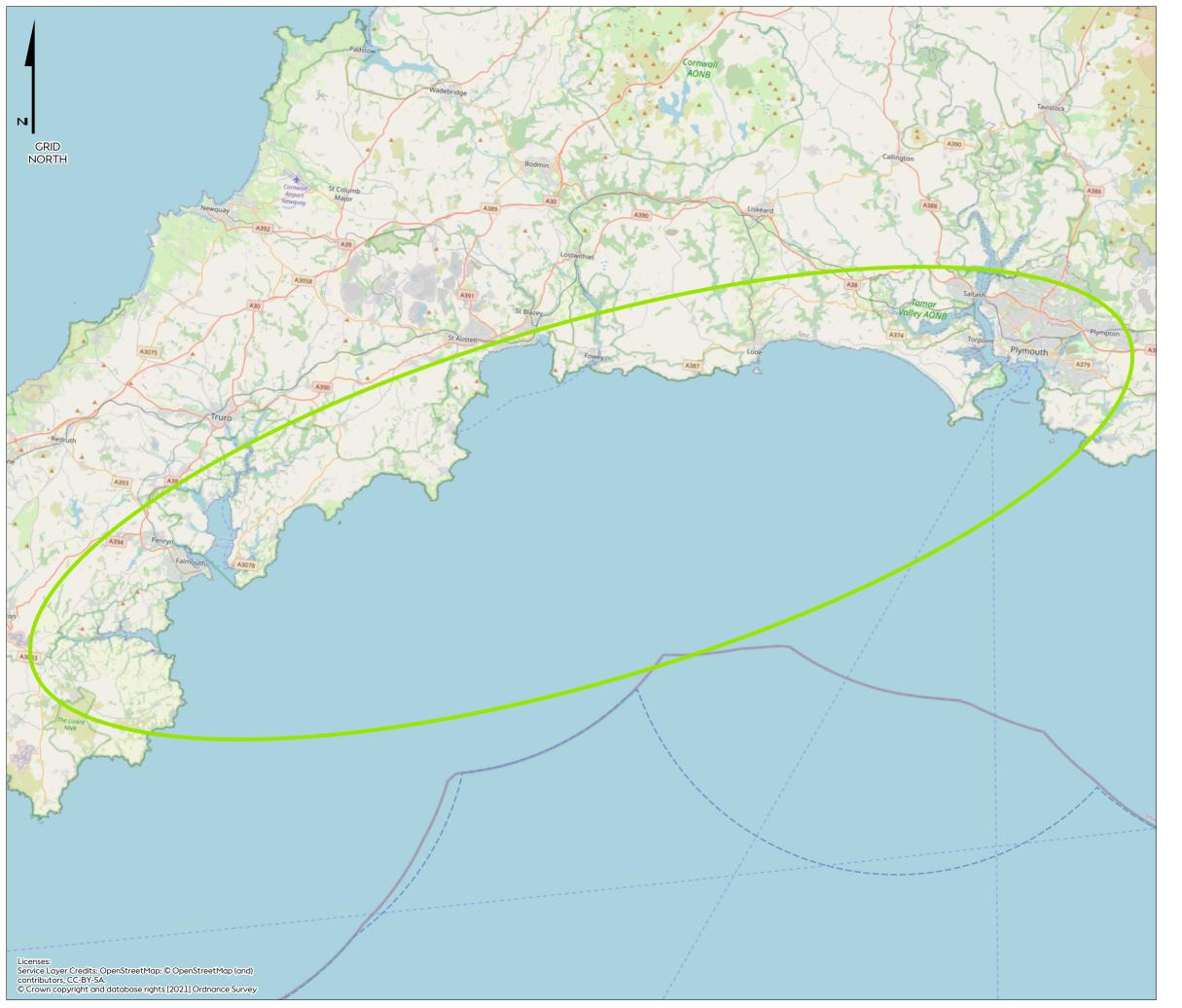
Compensation Measures Areas of Search

Seagrass



Scale@A3: 1:300,000 16 Kilometres

	2	4	6 Nautical Miles	
				Ξ
REV	REMARK		DATE	
	First issue		23/07/2021	_
				Ī



Compensation Measures Areas of Search Seagrass E4: Plymouth Sound to Helford River

Compensation Measures Areas of Search

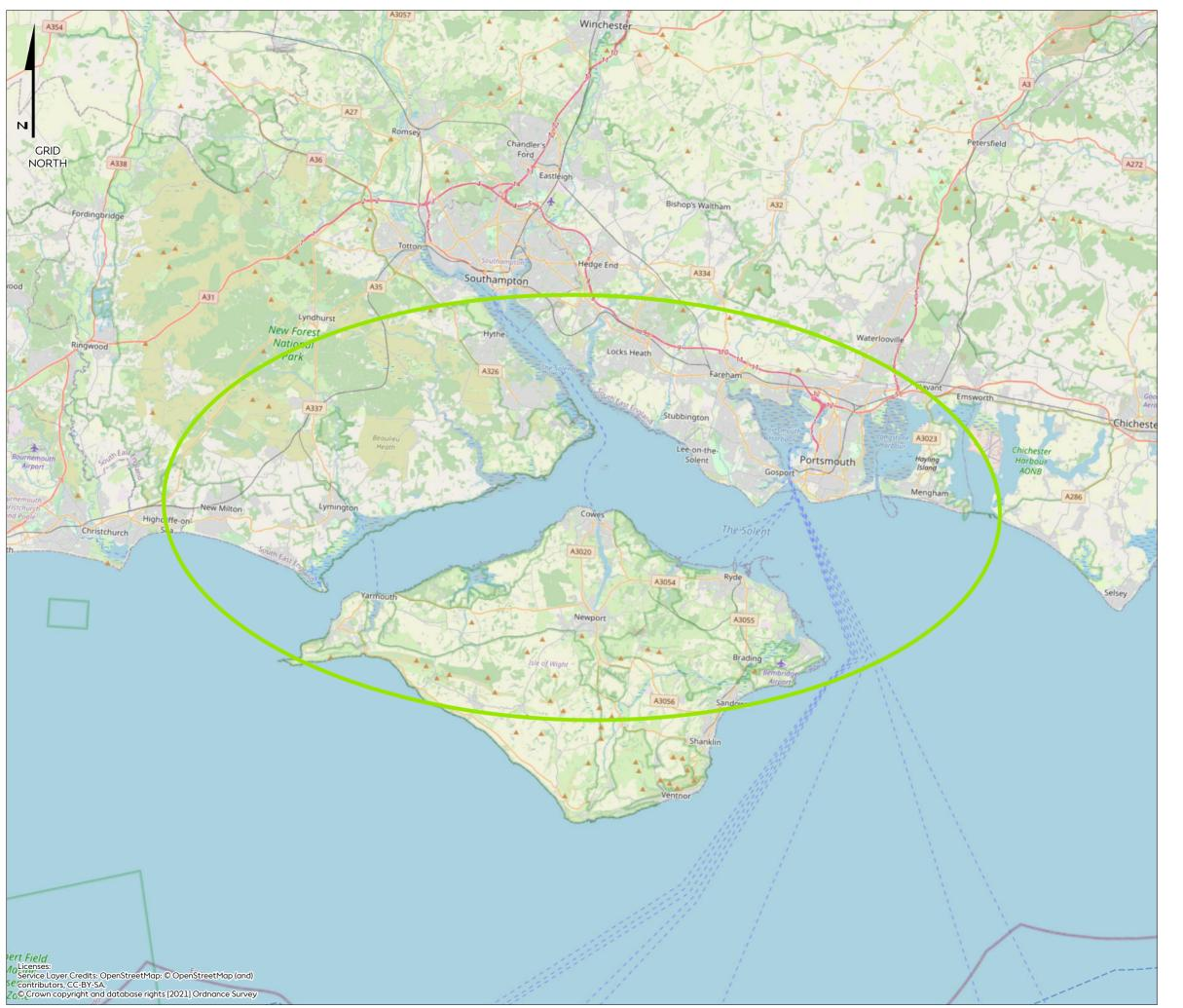
Seagrass



Coordinate system: ETRS 1989 UTM Zone 31N Scale@A3: 1:300,000

JCu	ic w/	·О. Т.	.500,0	500				
0		4		8				16 Kilometres
					1	_	Т	
0		2		4				8 Nautical Miles

REV	REMARK	DATE
	First issue	23/07/2021



Compensation Measures Areas of Search Seagrass E5: The Solent

Compensation Measures Areas of Search

Seagrass



Coordinate system: ETRS 1989 UTM Zone 31N Scale@A3: 1:250,000

		,		
0	3.25	6.5		13 Kilometres
	1 1			
0	1.75	3.5		7 Nautical Miles

REV	REMARK	DATE
	First issue	23/07/2021



Compensation Measures Areas of Search Seagrass E6: Essex Estuaries

UK Offshore Windfarms

Compensation Measures Areas of Search

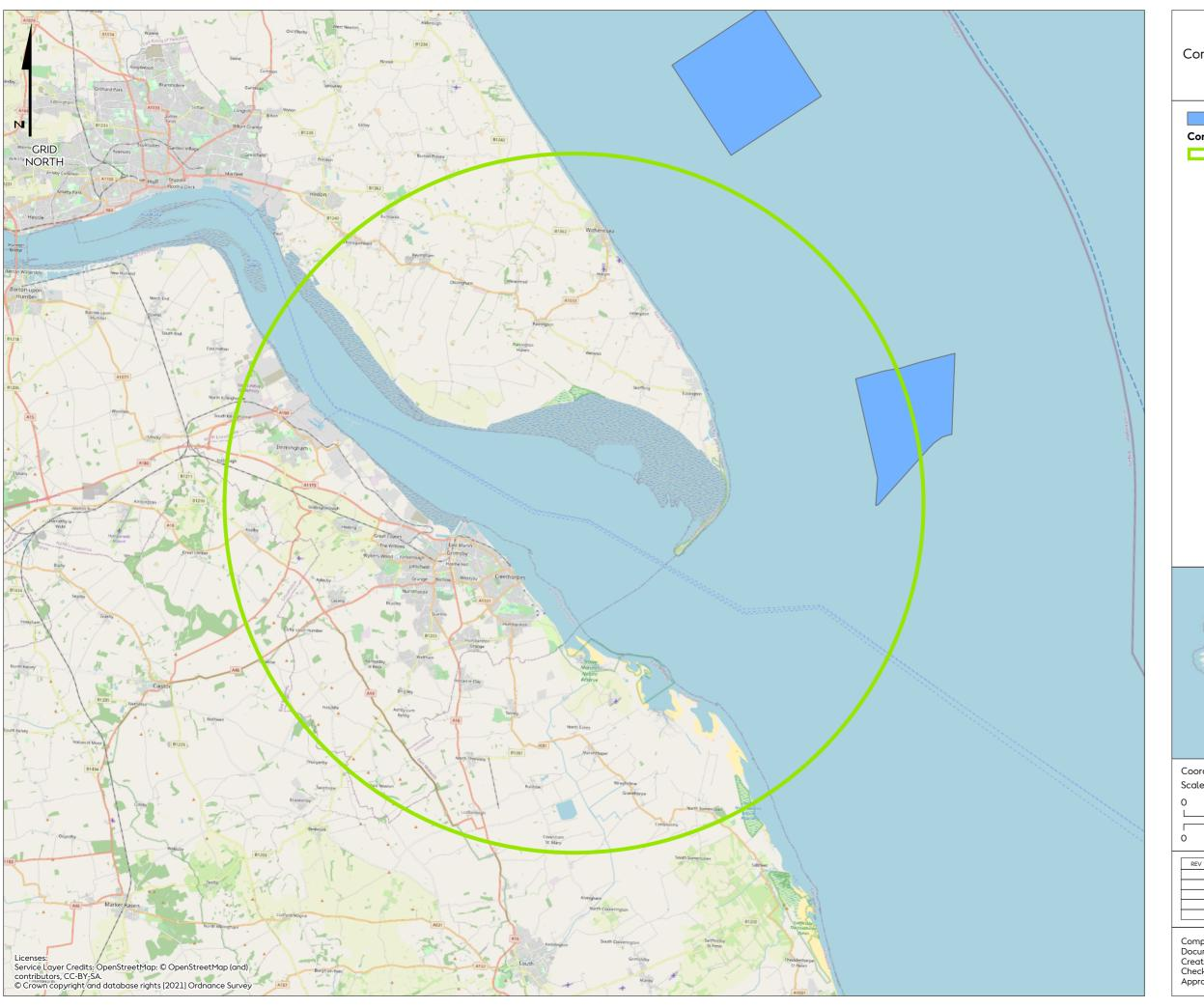
Seagrass



Coordinate system: ETRS 1989 UTM Zone 31N Scale@A3: 1:250,000

Jeu	.e@AJ. 1.250	,,,,,,		
0	3.25	6.5	13 Kilometres	
	1 1 1			
0	1.75	3.5	7 Nautical Miles	s

REV	REMARK	DATE
	First issue	23/07/2021



Compensation Measures Areas of Search Seagrass E7: Humber Estuary

UK Offshore Windfarms

Compensation Measures Areas of Search

Seagrass



Coordinate system: ETRS 1989 UTM Zone 31N Scale@A3: 1:200,000

11 Kilometres 1.25 2.5 5 Nautical Miles

REV	REMARK	DATE
	First issue	23/07/2021