

Project Trinity: Greater Changhua Northwest Offshore Wind Farm in Taiwan

Critical Habitat Assessment

February 2024

Confidential

This page left intentionally blank for pagination.

Mott MacDonald 5F, No.92 Sec 2 Dunhua S. Road Da'an District Taipei City 10668 Taiwan

T +886 (0)2 8978 8978 mottmac.com

Ørsted Wind Power TW Holding A/S, Kraftværksvej 53, DK-7000 Fredericia Denmark, (36 03 57 81)

Project Trinity: Greater Changhua Northwest Offshore Wind Farm in Taiwan

Critical Habitat Assessment

February 2024 Confidential

Issue and Revision Record

Revision	Date	Originator	Checker	Approver	Description
A	20 January 2023	J Kee SC See WX Chai	T Folland Y Corish	B Lim	First draft for Ørsted review
В	15 September 2023	S Toh J Kee	R Bhavsar	B Lim	Final report for Ørsted review
С	8 December 2023	S Toh SC See C Tan WX Chai	R Bhavsar	B Lim	Final report addressing ERM's comments
D	12 January 2024	S Toh SC See C Tan WX Chai	R Bhavsar	B Lim	Revised final report addressing additional ERM comments
E	7 February 2024	S Toh	B Lim	B Lim	Final report for disclosure

Document reference: 428576 | 04 | E |

Information class: Secure

This Report has been prepared solely for use by the party which commissioned it (the 'Client') in connection with the captioned project. It should not be used for any other purpose. No person other than the Client or any party who has expressly agreed terms of reliance with us (the 'Recipient(s)') may rely on the content, information or any views expressed in the Report. This Report is confidential and contains proprietary intellectual property and we accept no duty of care, responsibility or liability to any other recipient of this Report. No representation, warranty or undertaking, express or implied, is made and no responsibility or liability is accepted by us to any party other than the Client or any Recipient(s), as to the accuracy or completeness of the information contained in this Report. For the avoidance of doubt this Report does not in any way purport to include any legal, insurance or financial advice or opinion.

We disclaim all and any liability whether arising in tort, contract or otherwise which we might otherwise have to any party other than the Client or the Recipient(s), in respect of this Report, or any information contained in it. We accept no responsibility for any error or omission in the Report which is due to an error or omission in data, information or statements supplied to us by other parties including the Client (the 'Data'). We have not independently verified the Data or otherwise examined it to determine the accuracy, completeness, sufficiency for any purpose or feasibility for any particular outcome including financial.

Forecasts presented in this document were prepared using the Data and the Report is dependent or based on the Data. Inevitably, some of the assumptions used to develop the forecasts will not be realised and unanticipated events and circumstances may occur. Consequently, we do not guarantee or warrant the conclusions contained in the Report as there are likely to be differences between the forecasts and the actual results and those differences may be material. While we consider that the information and opinions given in this Report are sound all parties must rely on their own skill and judgement when making use of it.

Information and opinions are current only as of the date of the Report and we accept no responsibility for updating such information or opinion. It should, therefore, not be assumed that any such information or opinion continues to be accurate subsequent to the date of the Report. Under no circumstances may this Report or any extract or summary thereof be used in connection with any public or private securities offering including any related memorandum or prospectus for any securities offering or stock exchange listing or announcement.

By acceptance of this Report you agree to be bound by this disclaimer. This disclaimer and any issues, disputes or claims arising out of or in connection with it (whether contractual or non-contractual in nature such as claims in tort, from breach of statute or regulation or otherwise) shall be governed by, and construed in accordance with, the laws of England and Wales to the exclusion of all conflict of laws principles and rules. All disputes or claims arising out of or relating to this disclaimer shall be subject to the exclusive jurisdiction of the English and Welsh courts to which the parties irrevocably submit.

Contents

Exe	ecutive	summa	ry	1		
1	Intro	duction		3		
	1.1	Overvie	eW	3		
	1.2	Aims ar	nd objectives	3		
	1.3		background	4		
	1.4	•	ent structure	8		
2	App	roach ar	nd methodology	9		
	2.1	IFC criti	ical habitat definition and assessment overview	9		
		2.1.1	IFC PS6 critical habitat criteria	10		
	2.2	Critical	habitat assessment methodology	11		
		2.2.1	Ecologically appropriate areas of analysis	12		
		2.2.2	Data sources referenced for CHA	16		
3	Biodiversity baseline					
	3.1	Genera	I biodiversity description	21		
		3.1.1	Ecoregion	21		
		3.1.2	Biodiversity hotspot	22		
	3.2	·				
		3.2.1	Legally protected areas	23 23		
		3.2.2	Internationally recognised areas	28		
	3.3		and modified habitats	29		
	0.0	3.3.1	Habitats within the terrestrial EAAA	31		
		3.3.2	Habitats within the migratory birds EAAA	31		
		3.3.3	Habitats within the marine EAAA	31		
	3.4		nd fauna within the EAAAs	32		
	. .	3.4.1	Terrestrial flora and fauna	32		
		3.4.2	Migratory birds (including seabirds at sea)	32		
		3.4.3	Marine fauna and flora	32		
4	Criti	cal habit	at determination	34		
	4.1	Overvie	eW	34		
	4.2		n 1: Critically endangered and/or endangered species	34		
		4.2.1	Marine fauna and flora	34		
		4.2.2	Migratory birds (including seabirds at sea)	35		
		4.2.3	Terrestrial fauna and flora	37		
	4.3		n 2: Endemic and/or range-restricted species	37		
			• • • • • • • • • • • • • • • • • • • •			

		4.3.1 Marine fauna and flora	38
		4.3.2 Terrestrial fauna and flora	38
	4.4	Criterion 3: Migratory and/or congregatory specie	
		4.4.1 Marine fauna and flora	40
	4.5	4.4.2 Migratory birds (including seabirds at s	,
	4.5	Criterion 4: Highly threatened and/or unique ecos	systems 41 42
	4.6 4.7	Criterion 5: Key evolutionary processes Summary of critical habitat triggers	42
	4.7	Summary of Childar Habitat triggers	42
5	Likel	ly Project impacts and mitigation	44
	5.1	IFC PS6 requirements for developing in critical ha	abitats 44
	5.2	Impact significance definitions	44
	5.3	Assessment of Project impacts on critical habitat	45
		5.3.1 Marine flora and fauna	45
		5.3.2 Migratory birds (including seabirds at s	sea) 53
		5.3.3 Terrestrial fauna and flora	56
	5.4	Highly threatened and/or unique ecosystems	59
	5.5	Key evolutionary processes	59
6	Ecos	system services assessment	60
	6.1	Ecosystems in the Project Area	60
	6.2	Key Project impacts likely to affect ecosystem ser	rvices 60
	6.3	Ecosystem services present in the area	61
7	Reco	ommendations	65
	7.1	On-site restoration	65
	7.2	Offsetting and other forms of compensation	65
	7.3	Biodiversity management and action plans	65
8	Cond	clusion	67
9	References		
Δnn	endice	00	72
, ₁ PP	CHUICE		12
A.	Critical habitat species assessment for criterion 1		1 73
B.	Critical habitat species assessment for criterion 2		
C.	Critical habitat species assessment for criterion 3		3 89

D.	Methodology for defining marine ecologically appropriate area of analysis (EAAA)	99
Tabl	es	
	e 2.1: Quantitative Thresholds for Critical Habitat for Criteria 1, 2, 3 and 4	11
Table	e 2.2: Baseline survey summary	17
Table	e 2.3: Stakeholder and public consultation meetings undertaken for the Project's EIA	18
	e 2.4: Stakeholders consulted during the Project's EIA stages to September 2023	19
	e 2.5: Brief summary of environmental and social concerns raised during stakeholder gement activities from the Project's EIA stage.	20
_	e 3.1: Legally protected areas within 10km of Project	25
	e 3.2: Internationally recognised areas within 10km of Project	28
	e 3.3: Breakdown of land cover area within each EAAA	31
	e 4.1: Criterion 1 Assessment Outcomes for Significant Biodiversity Values in the	3
EAA	, ,	34
Table	e 4.2: C1 determination – Migratory birds (including seabirds at sea)	36
Table	e 4.3: Criterion 2 Assessment Outcomes for Significant Biodiversity Values in the	
EAAA	As	37
	e 4.4: Criterion 3 Assessment Outcomes for Significant Biodiversity Values in the	
EAAA		39
	e 4.5: Number of Black-faced Spoonbill, Saunders's Gull, Kentish Plovers and Oriental s recorded in IBAs within the migratory birds EAAA	41
	e 4.6: Critical Habitat Assessment (Criteria C1 to C3)	42
	e 5.1: Impact significance definitions	44
	5.2: Project impacts and mitigation measures for marine fauna and flora	46
	e 5.3: Impacts and mitigation measures for migratory birds and seabirds at sea	54
	5.4: Impacts and mitigation measures for terrestrial fauna	57
	6.1: Ecosystem services present and likely impacts due to the Project	62
	e 8.1: Residual impact significance for critical habitat features	68
Figu	res	
Figur	e 1.1: Location of Project Trinity	6
-	e 1.2: Proximity of Greater Changhua Offshore Wind Farm Northwest and Greater	_
	nghua Offshore Wind Farm Southeast	7
-	e 2.1: Summary of CHA Approach and Methodology	10
•	e 2.2: Ecologically Appropriate Areas of Analysis (EAAAs) of marine flora and fauna, atory birds (including seabirds at sea) and terrestrial flora and fauna	14
-	e 2.3: Important Bird Areas (IBAs) within the migratory birds (including seabirds at	
,	EAAA	15
-	e 3.1: Legally protected and internationally recognised areas	27
⊢ıgur	e 3.2: Land cover map within the EAAAs	30

Tables – Appendices

Table A.1: Critical habitat species assessment for candidate species for Criterion 1	73
Table B.2: Critical habitat species assessment for candidate species for Criterion 2	87
Table C.3: Critical habitat species assessment for candidate species for Criterion 3	89

Executive summary

The Greater Changhua Offshore Windfarm Northwest Ltd. is a special purpose vehicle established by Ørsted Wind Power TW Holdings A/S (Ørsted) to develop the proposed Project Trinity: Greater Changhua Northwest (NW) Offshore Wind Farm in Taiwan (herein referred to as the "Project"). The Project is located approximately 50km offshore of the area of Xianxi Township, Changhua County, Taiwan.

The Project is located in Taiwan, off the coast of Changhua County. The offshore wind farm area selected was zone #12 of the list of proposed offshore wind farm sites in Taiwan, defined by the Bureau of Energy (BOE). The Project has proposed wind turbine generator (WTG) model with 8-11MW capacity which are planned for the installation of 54 to 74 WTGs, amounting to a maximum total capacity of 598MW. The site of the Project is approximately 117km² and the water depth is approximately between 30m to 45m, with an average depth of 36.8m. The electric power will transmit to offshore with 33kV or 66kV inter-array cable strings and one onshore substation as well as two onshore cable connecting to Taipower substation via Changkong grid connection point.

As part of the transaction process undertaken for obtaining project financing from an Equator Principle Financial Institute (EPFI), the Project potentially needs Equator Principles (EP) compliance. Therefore, Mott MacDonald have been commissioned by Ørsted to undertake the Critical Habitat Assessment (CHA), alongside other environmental and social services.

This report presents a CHA which has been undertaken to determine whether the Project footprint and its relevant ecological appropriate area of analysis (EAAAs) is located in 'critical habitat' as defined by IFC PS6 with elaborations provided in the corresponding guidance note, IFC Guidance Note (GN) 6, updated as of 27 June 2019. The EAAAs established for this CHA are delineated based on the habitats of relevant species/groups.

Integrated Biodiversity Assessment Tool (IBAT) was applied to obtain potential biodiversity-related features (ie species, protected areas and Key Biodiversity Areas) in the EAAAs. Project documentation including the approved environmental impact assessment (EIA) of this Project was reviewed as part of this CHA. Various international and national checklists [eg IUCN Red List of Threatened Species, Taiwan protected species lists (保育類野生動物名錄), Important Bird Areas in Taiwan and Map of Taiwan's Wetlands as well as research papers were also reviewed to inform the critical habitat determination process.

The CHA determined that the Project is located in critical habitat for the following biodiversity values:

- Criterion 1 (C1) (a), (b) and (c): the presence of critically endangered, endangered and vulnerable (global range overlapping with >0.5% of the EAAAs) species, namely:
- Marine flora and fauna: Taiwanese humpback dolphin (Sousa chinensis ssp. Taiwanensis)
 (C1a), Taiwanese Wedgefish (Rhynchobatus immaculatus) (C1a)
- Migratory birds (including seabirds at sea): Black-faced spoonbill (*Platalea minor*) (C1a),
 Saunders's Gull (*Saundersilarus saundersi*) (C1c), Oriental stork (*Ciconia boyciana*) (C1a and C1c), Chinese crested tern (Thalasseus bernsteini) (C1a and C1c)
- Criterion 2 (C2): the presence of restricted-range species:
- Marine flora and fauna: Taiwanese humpback dolphin (Sousa chinensis ssp. Taiwanensis),
 Taiwan picnic seabream (Acanthopagrus taiwanensis),
 Taiwanese Wedgefish (Rhynchobatus immaculatus)

- Criterion 3 (a) and (b): the presence of migratory and congregatory species:
- Migratory birds (including seabirds at sea): Black-faced spoonbill (*Platalea minor*) (C3a),
 Saunders's Gull (*Saundersilarus saundersi*) (C3a), Kentish Plover (*Charadrius alexandrines*)
 (C3a), Oriental stork (*Ciconia boyciana*) (C3a), Chinese crested tern (Thalasseus bernsteini)
 (C3a)
- Criterion 5 (C5): the presence of key evolutionary processes
- EAAA for marine fauna and flora coral reef ecosystems

The Project's offshore and onshore impacts during construction and operation phases, as described in the Project EIA, were assessed against the critical habitat features. Mitigation measures proposed in the Project EIA and Coastal Zone Management Assessment (CZMA) were also evaluated against the critical habitat triggers to determine if adequate measures are established to prevent measurable adverse impacts to the critical habitat triggers and prevent a net reduction in the global and/or national/regional population of any Critically Endangered or Endangered species.

The proposed mitigation measures contained within the Project EIA must be implemented to prevent significant impacts to the biodiversity values for which critical habitat has been designated and the supporting habitat, as well as prevention of a net reduction in the global, national and/or regional population of any Critically Endangered or Endangered species. To address residual impacts that were deemed to be significant, a biodiversity action plan (BAP) containing additional recommendations and further details on the actions required to achieve net gains for critical habitats and species is recommended for the Project.

1 Introduction

1.1 Overview

The Greater Changhua Offshore Windfarm Northwest Ltd. (herein referred to as "Project Company") is a special purpose vehicle established by Ørsted Wind Power TW Holdings A/S (Ørsted) to develop the proposed Project Trinity: Greater Changhua Northwest (NW) Offshore Wind Farm in Taiwan (herein referred to as the "Project"). The Project is located approximately 50km offshore from the coast of Changhua County, Taiwan.

The Project is planned in compliance with the "Offshore Wind Farm Site Application Regulation", stipulated by the Bureau of Energy, Ministry of Economic Affair on 2 July 2015. The regulation gives endorsement to offshore wind energy development for developers to promote nuclear-free homeland by the year of 2025.

In 2022, the National Development Council (NDC) published Taiwan's Pathway to Net-Zero Emissions by 2050. The plan is to decarbonise the electrical sector and targeted 60% renewable energy come 2050. As of 2021, the electricity generation comprised of 81.5% fossil fuels, 9.6% nuclear, 6% renewable energy and 2.9% of other types of energy. By 2025, Taiwan has set an ambitious commitment for their electricity sector to be 20% renewable energy, 30% coal, and 50% gas. The most targeted renewable energy is solar photovoltaic (Solar PV) and wind power.

As part of the transaction process undertaken for obtaining project financing from an Equator Principle Financial Institute (EPFI), the Project potentially needs Equator Principles (EP) compliance. Therefore, Mott MacDonald have been commissioned by Ørsted to undertake the Critical Habitat Assessment (CHA), alongside other environmental and social services.

1.2 Aims and objectives

Taiwan is a highly biodiverse country, and as such there is a high probability that some of the species and ecosystems present in the Project area and its EAAAs here will trigger Critical Habitat, hence the need for this CHA. The Project is located near to the nationally protected and internationally recognised Dadu Estuary Wildlife Refuge and Hanbao Wetlands, which is an internationally recognised Important Bird and Biodiversity Area (IBA) as well as a Key Biodiversity Area (KBA). In addition, the local EIA has identified a number of habitats and species that could trigger Critical Habitat in the relevant ecologically appropriate areas of analysis (EAAAs). This includes globally threatened, restricted range, and migratory species.

The outlined CHA process is defined in IFC PS6 (IFC, 2012) and IFC Guidance Note 6 (GN6) (IFC, 2019). The aim of the CHA is to:

- Determine whether the Project is located in critical habitat
- Assess whether the Project is likely to lead to measurable adverse impacts on those biodiversity values for which the critical habitat was designated and on the ecological processes supporting those biodiversity values

¹ Lau, Hon Chung and Tsai, Steve C. 2022. A decarbonization Roadmap for Taiwan and Its Energy Policy Implications. MDPI

² Retrieved from 110 年發電概況 - 能源統計 - 經濟部能源局(Bureau of Energy, Ministry of Economic Affairs, R.O.C.)全球資訊網 (moeaboe.gov.tw)

 Assess whether the Project is likely to lead to a net reduction in the global and/or national/regional population of any Critically Endangered or Endangered species over a reasonable period of time

The aims of the CHA are achieved by completing the following objectives:

- Defining one or several ecological appropriate areas of analysis (EAAAs) relevant to the biodiversity values regularly occurring the Project footprint and the ecological processes supporting them as identified in the baseline data and published literature
- Undertaking a comparative analysis of the biodiversity values against the critical habitat criteria and thresholds of IFC PS6
- Undertaking a preliminary assessment of the likely impacts of the Project on the critical habitat values
- Reviewing the magnitude, temporal scale and significance of the Projects impacts on the biodiversity values for which critical habitat is designated, identifying those impacts that are likely to result in a measurable adverse impact and a net reduction in the population
- Defining the mitigation strategy for the critical habitat values

The definition of critical habitat and the assessment principles used in this CHA are set out in the following guidance documents:

- IFC Performance Standard 6: Biodiversity Conservation and Sustainable Management of Living Natural Resources (IFC, 2012)
- IFC Guidance Note 6: Biodiversity Conservation and Sustainable Management of Living Natural Resources (IFC, 2019)

The CHA is based upon information received from the client, publicly available data sources (detailed in Section 2.2.2) and the CHA undertaken for the neighbouring development, Greater Changhua Offshore Wind Farm South East (CHW01), also being developed by Ørsted (Mott MacDonald, 2020).

1.3 Project background

The Project is being developed on the 12th Zone of Potential in Changhua County (彰化縣) according to the Offshore Wind Farm Site Application Regulations announced by the Bureau of Energy, Ministry of Economic Affairs (MOEA) on 2 July 2015³. The Project area will be approximately 117km² in size and located approximately 50km offshore from Xianxi Township (線西鄉), Changhua County, on the western coast of Taiwan (see Figure 1.1). The Project will comprise 54 to 74 wind turbine generators (WTGs) each of 8-11MW capacity and on- and offshore electrical substations, amounting to a maximum total capacity of 598MW. The WTGs will be located in water depths approximately 30m to 45m below mean sea water level (MSWL). Other project components include inter-array and export transmission cabling to connect to Taiwan's electrical grid, as well as various operational support vessels and ancillary facilities. The operation period is planned for 20 to 25 years and in line with permit requirements.

The WTGs will be connected to one offshore substation (OSS) via 33kV or 66kV inter-array cable strings and to the Changkong grid connection point owned by Taiwan Power Company (TPC) through two export cables.

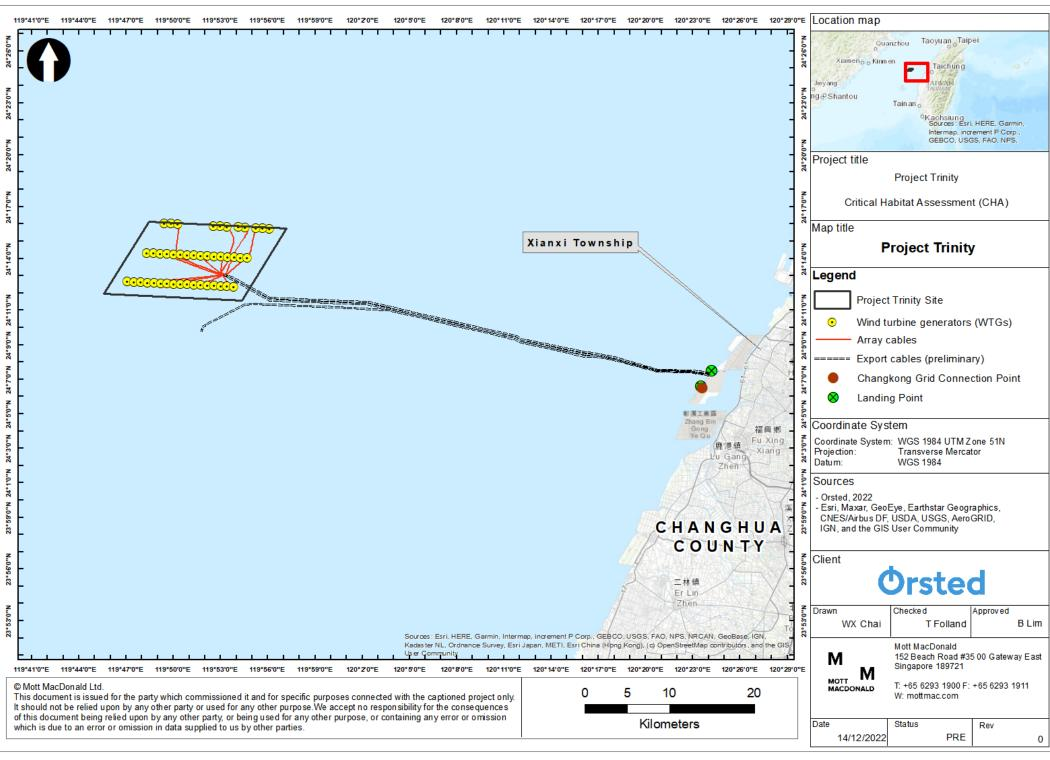
As noted above, the offshore WTG area of the Project (CHW04) is adjacent to the offshore WTG area of Greater Changhua Southeast windfarm (CHW01) which is also being developed by Ørsted. A CHA was developed for CHW01 in 2020 (Mott MacDonald, 2020). Figure 1.2

428576 | 04 | E | | February 2024

³ https://www.moeaboe.gov.tw/ECW/populace/Law/Content.aspx?menu_id=2870

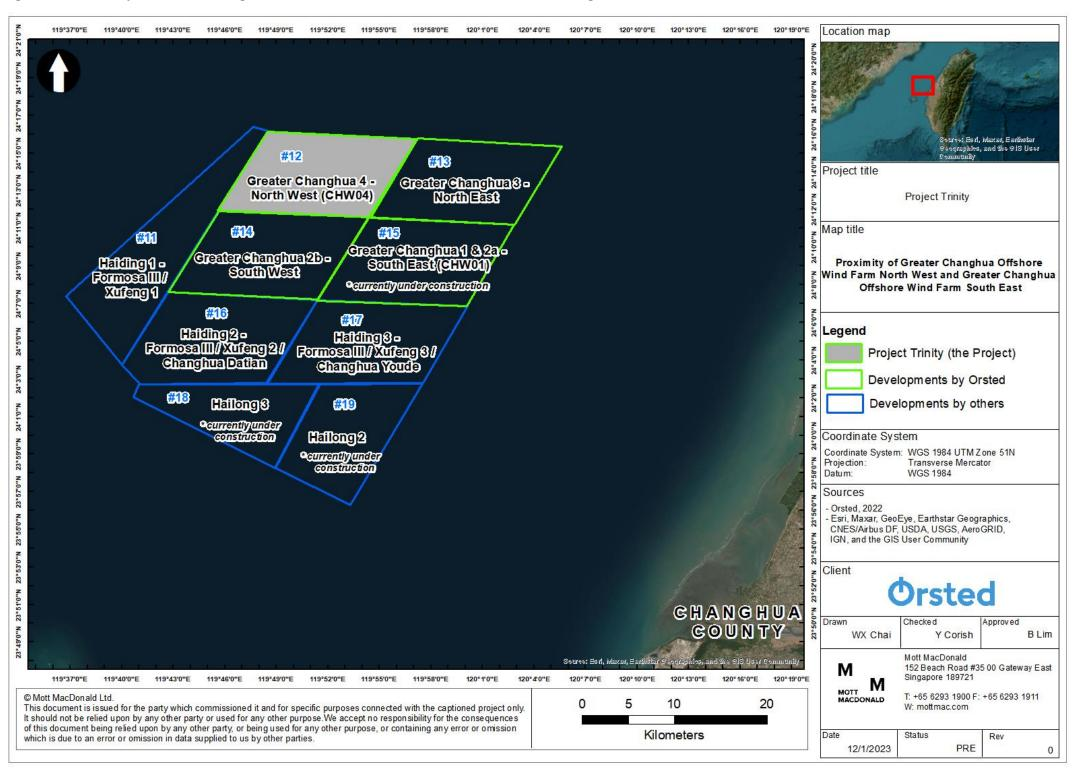
shows the locations of these two sites. CHW04 is serial number #12 on the map, and #15 on the map represents the CHW01 project.

Figure 1.1: Location of Project Trinity



Source: Mott MacDonald, 2022

Figure 1.2: Proximity of Greater Changhua Offshore Wind Farm Northwest and Greater Changhua Offshore Wind Farm Southeast



Source: Mott MacDonald, 2022

The Project components consist of the following:

- Offshore components:
- 54 to 74 units of offshore WTGs, each with a capacity of 8-11MW (depending on the confirmed model), covering an offshore area of approximately 117km²
- 33kV or 66kV inter-array submarine cables to offshore substation (OSS)
- Interlink cables to ensure back-up power supply to the WTGs in case the grid connection is lost for an extended period
 - WTG to WTG interlink: voltage will be either 33kV or 66kV based on voltage transmitted between turbines
 - OSS to OSS interlink: voltage will be either 33kV, 66kV or 220kV
- 220kV offshore export submarine cables connecting the offshore substation to Changkong grid connection landing point
- Offshore substation (OSS) to collect individual array cable strings and transform them to higher voltage before exporting them to shore
- Onshore components:
- Project-dedicated onshore substation (OnSS) which steps down the voltage from 220kV to 161kV
- Onshore cables (total length of up to 8.05km) connecting the following locations:
 - 3.7km from transition joint bay (TJB) to the OnSS
 - 4.35km from OnSS to Changkong grid connection point owned by TPC
- Transition joint bay (TJB) to connect offshore and onshore export cables

The Project has successfully obtained regulatory approval for its EIA report on 10 August 2018.

1.4 Document structure

The CHA is structured as follows:

- Section 1 (ie this section) outlines the aims and objectives of the CHA and Project.
- Section 2 of this document describes the methodology for undertaking this CHA, including
 the definition of the EAAA, the collection of baseline data through desktop study, field
 surveys, and consultation with experts.
- **Section 3** presents a summary of the biodiversity baseline, including internationally recognised and legally protected areas, natural/modified habitats, and flora and fauna species of conservation importance.
- **Section 4** presents the actual assessment of Critical Habitat against the criteria and thresholds in IFC PS6 and GN6.
- **Section 5** provides a high-level assessment of the likely project impacts on the features that meet Critical Habitat thresholds.
- Section 6 provides a high-level assessment of ecosystem services present which are likely affected by the Project.
- Section 7 includes a series of recommendations for mitigation and further studies.

2 Approach and methodology

2.1 IFC critical habitat definition and assessment overview

This CHA follows the methodology in IFC GN6 of June 2019 (IFC, 2019). Critical habitat is defined in Paragraph 16 of IFC Performance Standard 6 (PS6) (IFC, 2012) and Note 53 of IFC GN6 (IFC, 2019) as an area of high biodiversity value that includes at least one or more of the five values specified in Paragraph 16 of PS6 and/or other recognized high biodiversity values. These values are referred to as critical habitat criteria and include:

- Criterion 1 (C1): Habitat of significant importance to Critically Endangered (CR) and/or Endangered (EN) species
- Criterion 2 (C2): Habitat of significant importance to endemic and/or restricted range species
- Criterion 3 (C3): Habitat supporting globally significant concentrations of migratory and/or congregatory species
- Criterion 4 (C4): Highly threatened and/or unique ecosystems
- Criterion 5 (C5): Areas associated with key evolutionary processes

Criteria C1 to C3 apply to the species regularly present within the EAAA, while C4 and C5 apply to the characteristics of the EAAA. Criteria C1-C4 have defined thresholds which enable the determination of critical habitat to be made. Criteria are further explained in Section 2.1.1 below.

A stepwise process based on guidelines provided by IFC GN6 has been followed for this assessment (Figure 2.1). This CHA uses results from a literature review, and previous baseline biodiversity surveys to determine whether the Project is likely to be located within critical habitat.

In accordance with IFC PS6, the determination of critical habitat is based on the IUCN Red List assessment. Taiwan's National Red Lists⁴ (which lists nationally protected flora and fauna species) following IUCN Red List criteria guidance (IUCN, 2012) has been used for context. This will hence be referred to National Red List.

To conduct a CHA, one or several Ecologically Appropriate Area of Analysis (EAAA) (ie the geographic area which is being investigated) must be defined for species with regular occurrence in the Project's area of influence (AoI), or ecosystem, covered by Criteria C1-C4 (see IFC Guidance Note 6, Paragraph GN59). The EAAA is usually larger than the area affected by the Project directly or indirectly and should take into account the distribution of species or ecosystems and the ecological patterns, processes, features, and functions that are necessary for maintaining them. Refer to Section 2.1.1 for the EAAA descriptions for this project.

⁴ 紅皮書名錄 - 特有生物研究保育中心 (tesri.gov.tw)

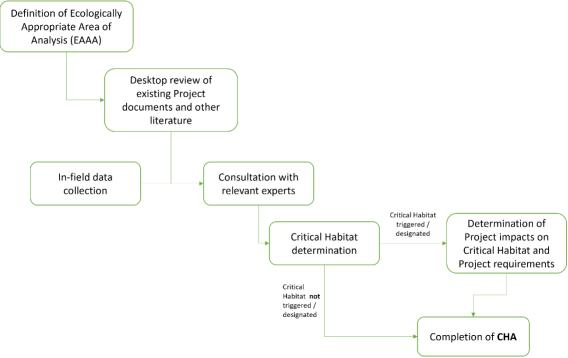


Figure 2.1: Summary of CHA Approach and Methodology

Source: Mott MacDonald, 2022, based on steps outlined in IFC GN6 (IFC, 2019) and applied to this project

This CHA contributes, alongside other relevant documentations, to achieving the Project's aim to deliver the following objectives described in paragraph 17 of IFC PS6 (ie as quoted below).

No project activities can take place in critical habitat unless it can be demonstrated that:

- 1. There are no viable alternatives within the region for the development of the project on modified or natural habitats that are not critical
- The project does not lead to measurable adverse impacts on those biodiversity values for which the critical habitat was designated, and on the ecological processes supporting those biodiversity values
- 3. The project does not lead to a net reduction in the global and/or national/regional population of any Critically Endangered or Endangered species over a reasonable period of time
- A robust, appropriately designed, and long-term biodiversity monitoring and evaluation program is integrated into the project's management program

Where all of the above can be demonstrated, the project's mitigation strategy will be described in a Biodiversity Action Plan (BAP). The BAP will be designed to achieve a biodiversity net gain for those biodiversity values for which the critical habitat was designated. Where biodiversity offsets are proposed as part of the mitigation strategy, it must be assessed and demonstrated that the project's significant residual impacts on biodiversity will be adequately mitigated as discussed in detail in Section 0.

2.1.1 IFC PS6 critical habitat criteria

Criteria C1-C3 apply to the species regularly present within the EAAA, while Criteria C4 and C5 apply to the characteristics of the EAAA. Each criterion has defined thresholds which enable the determination of critical habitat to be made. Numerical thresholds have been defined as per IFC GN6 for the first four critical habitat criteria. The quantitative thresholds for triggering Critical Habitat for criteria C1-C4 are described in Table 2.1.

In accordance with IFC PS6 paragraph 16, footnote 11, the determination of critical habitat will be based on the National Red List assessment for the species listed as critically endangered or endangered in the country. Where no national Red List assessment following IUCN criteria is published, the determination of critical habitat will be based on IUCN Red List assessment.

Table 2.1: Quantitative Thresholds for Critical Habitat for Criteria 1, 2, 3 and 4

Criteria Quantitative thresholds

Criteria		Quantitative thresholds		
Critically Endangered (CR) / Endangered (EN) Species (IUCN, 2012)		 Areas that support globally important concentrations of an IUCN Red-listed EN or CR species (≥0.5% of the global population AND ≥5 reproductive units⁵ of a CR or EN species). 		
		 Areas that support globally important concentrations of an IUCN Red-listed Vulnerable (VU) species, the loss of which would result in the change of the IUCN Red List status to EN or CR and meet the thresholds in GN72(a). 		
		 As appropriate, areas containing important concentrations of a nationally or regionally listed EN or CR species. 		
2.	Endemic/Restricted Range Species ⁶	 Areas that regularly hold ≥10% of the global population size AND ≥ 10 reproductive units of a species 		
3.	Migratory / Congregatory Species	 Areas known to sustain, on a cyclical or otherwise regular basis, ≥ 1% of the global population of a migratory or congregatory species a any point of the species' lifecycle. 		
		 b. Areas that predictably support ≥10% of the global population of a species during periods of environmental stress. 		
4.	Highly Threatened / Unique Ecosystems	 Areas representing ≥5% of the global extent of an ecosystem type meeting the criteria for IUCN status of CR or EN. 		
		 Other areas not yet assessed by the IUCN but determined to be of high priority for conservation by regional or national systematic conservation planning. 		

Source: IFC, 2019

2.2 Critical habitat assessment methodology

The method of determining 'critical habitat' within this CHA is based upon the approach described in IFC PS6 (IFC, 2012) and IFC GN6 (IFC, 2019). The steps undertaken are as follows:

- Define an EAAA based on the distribution of species or ecosystems, and the ecological processes necessary for maintaining them (refer to Section 3 for details)
- Review and summarise the published data including Project specific biodiversity survey
 results, public literature, international data and modelling tools such as the Integrated
 Biodiversity Assessment Tool (IBAT) to establish the biodiversity values with regular
 occurrence within the EAAA (refer to Section 3 for details)
- Assess the biodiversity values within the EAAA against the 'critical habitat criteria' as
 defined in IFC GN6) to identify 'critical habitat' (refer to Section 5 for details)

The minimum number and combination of mature individuals necessary to trigger a successful reproductive event at a site (IFC GN6 2019)

In accordance with IFC GN6 Paragraph 74, restricted range for terrestrial vertebrates and plants are defined as those species that have an EOO less than 50,000km². For marine systems, restricted range species are provisionally being considered those with an extent of occurrence (EOO) of less than 100,000km². For coastal, riverine, and other aquatic species in habitats that do not exceed 200 km width at any point (for example, rivers), restricted range is defined as having a global range of less than or equal to 500 km linear geographic

Assess the residual Project impacts on the biodiversity values for which critical habitat is
designated by considering the mitigation measures that have been proposed as part of the
local EIA and EIS report (ie refer to Section 6 for details).

2.2.1 Ecologically appropriate areas of analysis

The species with regular occurrence in the project's area of influence typically occur within relatively broad landscape and seascape units and fall into several distinct ecological groups. As per IFC GN6 (Paragraph GN59), the EAAAs have been defined taking in consideration the distribution of species or ecosystems (within and sometimes extending beyond the Project's area of influence) and the ecological patterns, processes, features, and functions that are necessary for maintaining them (IFC, 2019).

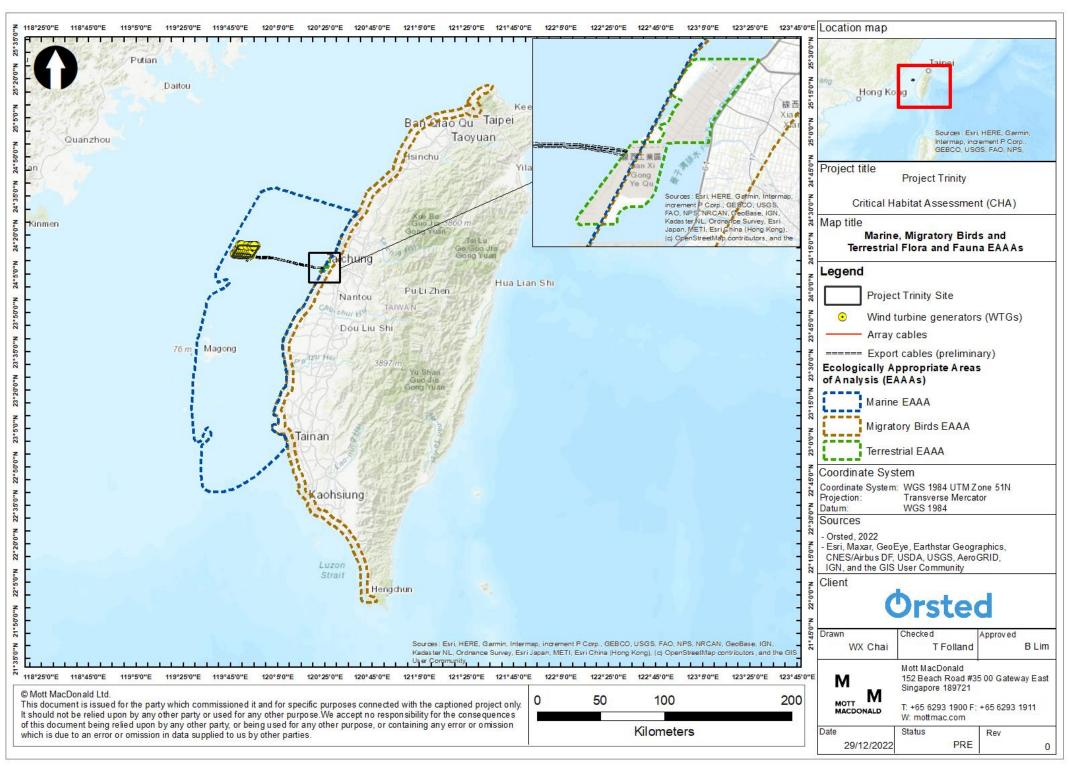
The methodology of the EAAA generation was developed in direct consultation with IFC. The ecological patterns, processes, features, and functions that are necessary for maintaining these groups is however largely limited and are little known in the Project area, particularly in relation to species in the marine environment. A separate EAAA was defined for each of the main ecological groups of species: marine flora and fauna, migratory birds (including seabirds at sea) and terrestrial flora and fauna.

For this CHA three EAAAs, one for each of the main groups of species, are summarised below:

- Marine flora and fauna (Figure 2.2): marine EAAA consists of the south-western marine
 waters of Taiwan, which is considered as a natural habitat. It takes into account data of
 threatened species off the west coast of Taiwan, potential underwater noise impacts
 generated during pilling and the operation phase, and the Marine Ecoregions of the World
 (MEOW) obtained from ArcGIS Hub (The Nature Conservancy, 2019). The methodology for
 defining the marine EAAA is presented in Appendix D.
- Migratory birds, including seabirds at sea (Figure 2.2): Migratory bird EAAA includes the Important Bird Areas (IBAs) in the western coast of Taiwan (Figure 2.3) and the corresponding areas of connectivity between the IBAs. Taiwan is an important wintering ground for the black-faced spoonbill (IUCN Endangered) amongst other significant migratory bird species and majority of the IBAs hold important and/or significant populations. Spoonbills have in recent years also expanded their wintering areas to occupy new habitats. As a conservative approach all IBAs along the western coast of Taiwan have been included and delineated to take into account indirect impacts of the Project to bird populations that transverse across the IBA sites. For further contextual understanding, migratory birds EAAA was generated using IBA boundary data, defined using a 5km inland buffer derived from the western coastline of Taiwan. IBAs of note accordingly intersected this boundary along the coastline. The IBAs within the migratory bird EAAA includes the following IBAs, namely:
- Watzuwei Nature Reserve, Xinbei City (TW002)
- Kuantu, Taipei City (TW003)
- Dapingding and Hsutsuo Harbour, Taoyuan City (TW006)
- Hsinchu City coastal area (TW009)
- Kaomei Wetlands, Taichung City (TW011)
- Dadu Rivermouth Wildlife Refuge (TW013)
- Hanbao Wetlands, Changhua County (TW014)
- Tacheng Wetlands (TW016)
- Aogu Wetlands, Chiavi County (TW021)
- Pohtzi River Estuary, Chiayi County (TW022)
- Budai Wetlands, Chiayi County (TW023)
- Beimen, Tainan City (TW025)

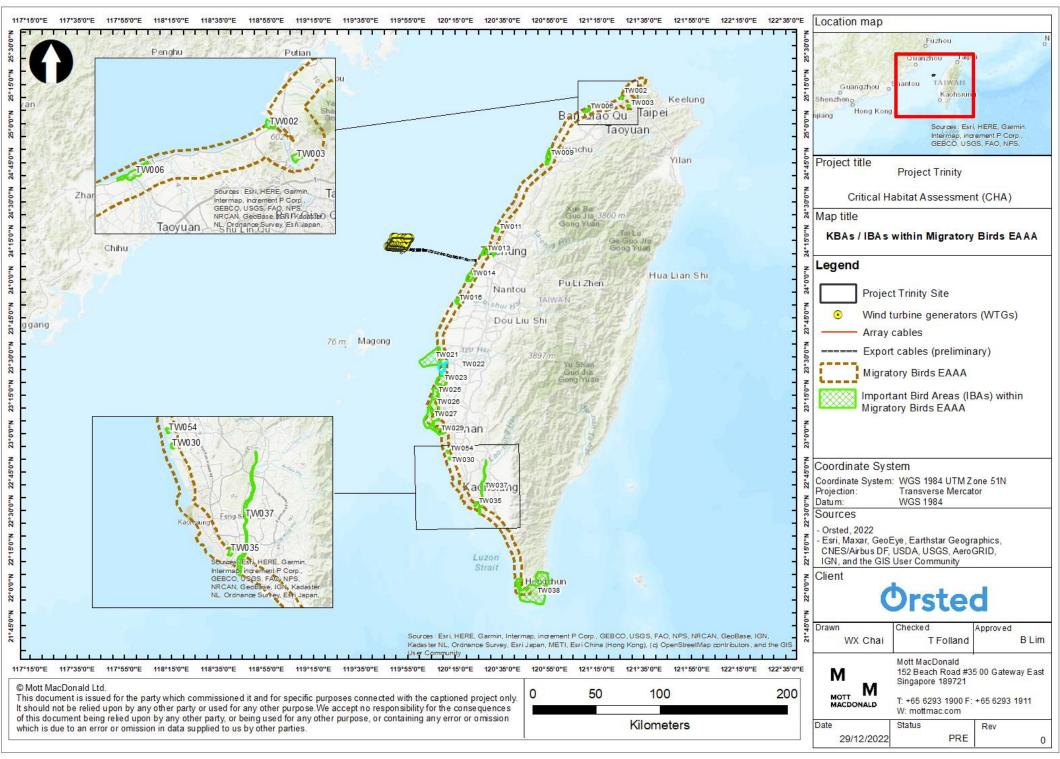
- Chingkunshen, Tainan City (TW026)
- Chiku, Tainan City (TW027)
- Sitsao Wildlife Refuge, Tainan City (TW029)
- Yungan, Kaohsiung City (TW030)
- Kaoping River, Pingtung County (TW037)
- Qieding Wetland, Kaohsiung City (TW054)
- Fengshan Reservoir, Kaoshiung City (TW035)
- Kenting National Park, Manchou City (TW038)
- Terrestrial flora and fauna, including bats and resident terrestrial birds (Figure 2.2): Terrestrial flora and fauna EAAA includes Xianxi area (線西區) and Lunwei area (崙尾區) of Changhua Binhai Industrial Park (彰濱工業區) in the coast of Changhua County of Taiwan. The Changhua Binhai Industrial Park is located on reclaimed land and separated from Xianxi Township (線西鄉) by Qingan water channel (慶安水道) and Xianxi water channel (線西水道). In light of the artificial and recent nature of the landform creation (c. 1995) and the limited connectivity with the natural landform of Taiwan, it was considered that the land area defined above forms a discrete ecologically significant unit of space within the wider landscape. Furthermore, this area is equivalent in scale to areas mapped for practical site-based conservation such as Important Bird and Biodiversity Areas (IBAs). As the terrestrial flora and fauna EAAA is within a reclaimed industrial land, this area is considered as a modified habitat.

Figure 2.2: Ecologically Appropriate Areas of Analysis (EAAAs) of marine flora and fauna, migratory birds (including seabirds at sea) and terrestrial flora and fauna



Source: Mott MacDonald, 2024

Figure 2.3: Important Bird Areas (IBAs) within the migratory birds (including seabirds at sea) EAAA



Source: Mott MacDonald, 2022

2.2.2 Data sources referenced for CHA

2.2.2.1 Overview

This CHA was undertaken with reference to the ecological baseline, consisting of the habitats and species, identified by the Project EIA as well as those in published literature.

The following sources were used to establish the baseline for this CHA:

- Greater Changhua NW Offshore Windfarm environmental impact assessment (EIA) and its appendices (大彰化西北離岸風力發電計畫 環境影響說明書) (Unitech, 2018a)
- Greater Changhua NW Offshore Windfarm EIA addendum and its appendices (大彰化西北離 岸風力發電計畫 環境影響差異分析報告) (Unitech, 2022)
- Greater Changhua SE Offshore Windfarm environmental impact assessment (EIA) and its appendices (大彰化東南離岸風力發電計畫 環境影響說明書) (Unitech, 2018b)

To identify critical habitat within each EAAA, a desk-based review of available information from international and national sources was undertaken. The information sources used in the assessment include those listed below.

- International and national databases
- Integrated Biodiversity Assessment Tool (IBAT) (https://www.ibat-alliance.org/)
- International Union for Conservation of Nature (IUCN) Red List of Threatened Species (http://www.iucnredlist.org)
- BirdLife International Data Zone (http://birdlife.orgxxx
- Biodiversity A-Z org (<u>https://biodiversitya-z.org</u>)
- Catalogue of Life in Taiwan (https://taibnet.sinica.edu.tw/home_eng.php)
- Convention on Biological Diversity (CBD) website (https://www.cbd.int/)
- eBird (<u>https://ebird.org/</u>)
- Fishbase (<u>https://www.fishbase.se</u>)
- The Amphibia Web
- World Wildlife Foundation (WWF) Ecoregions (https://worldwildlife.org)
- Additional information on the legally protected and internationally recognised areas (existing or proposed) within the EAAA has also been collected and reviewed from online sources:
- Important Bird and Biodiversity Areas (IBA) (http://datazone.birdlife.org/home)
- Key Biodiversity Areas (KBA) (www.keybiodiversityareas.org/)
- World Heritage Sites (WHS) (https://whc.unesco.org/en/list/)
- UNESCO Biosphere Reserves (http://whc.unesco.org/en/statesparties/id)
- Published literature on various species
- National Red Lists following IUCN Red List criteria guidance (IUCN, 2012), including Taiwan Red List of Amphibians (Lin *et al.*, 2017), Birds (Lin *et al.*, 2016), Terrestrial Mammals (Cheng *et al.*, 2017), Terrestrial Reptiles (Chen *et al.*, 2017), Vascular Plants (IUCN, 2017) and Freshwater Fishes (Yang *et al.*, 2017)
- Taiwan protected species lists (Forestry Bureau, 2016)
- Important Bird Areas in Taiwan (Second Edition) (Forestry Bureau COA, 2015)
- Map of Taiwan's Wetlands (Ramsar Citizen, 2020)

- Population Ecology and Estuary Habitat Monitoring for Chinese White Dolphin (Sousa chinensis) (Zhuo et al., 2018)
- Status Review Report of the Taiwanese Humpback Dolphin (Sousa chinensis taiwanensis)
 (Whittaker & Young, 2018)
- Progress report of cetacean research and conservation in Taiwan (Chou, 2002)
- Unsustainable human-induced injuries to the Critically Endangered Taiwanese humpback dolphins (Sousa chinensis taiwanensis) (Wang et al., 2017)
- Evidence for year-round occurrence of the eastern Taiwan Strait Indo-Pacific humpback dolphins (Sousa chinensis) in the waters off western Taiwan (Wang & Yang, 2011)
- Tropical and subtropical moist broadleaf forests, Southeastern Asia: Taiwan (Brooks, 2018)

2.2.2.2 Landcover and habitat mapping

Habitat types were determined for the EAAAs using information obtained from Copernicus Global Land Service (CGLS, 2019) and consolidated via ground-truthing during baseline studies carried out by Unitech in 2018 for the Greater Changhua NW Offshore Windfarm EIA (Unitech, 2018a). The EIA also provided information on the habitats found on site and plant species that were observed (see Section 2.2.2.3 for a summary of the field surveys).

2.2.2.3 Field survey methodology summary

Baseline studies were conducted between February 2016 to May 2018 as part of the approved local EIA conducted for the Project. Subsequently, an EIA addendum was prepared, and supplementary baseline surveys were conducted between 2019 to 2021. In addition to the local EIA for this Project, an EIA report of the Greater Changhua SE Offshore Windfarm was produced which included additional baseline studies conducted between February 2016 to July 2017 (Unitech, 2018b)

Surveys conducted as part of the EIA included terrestrial, intertidal and marine biodiversity. The field surveys undertaken are summarised in Table 2.2. These surveys were conducted in accordance with following guidelines by the Executive Yuan, Environmental Protection Agency (EPA):

- Technical Specifications for Animal Ecological Assessment (動物生態評估技術規範)
- Technical Specifications for Plant Ecological Assessment (植物生態評估技術規範)
- Technical Specifications for Marine Ecological Assessment (海洋生態評估技術規範)

Table 2.2: Baseline survey summary

Survey type	Timeframe	Methodology	
Terrestrial			
Habitat and flora	July 2017 Aug 2017 (Wet season)	Site walkover and aerial photography Quadrat sampling in major habitats identified	
Mammals (including bats)	Nov 2017 (Dry season)	Transect survey at dawn and dusk Trapping (ie rodent and Sherman traps) Static bat activity monitoring (AnaBat II Bat Detector)	
Herpetofauna		Visual detection at dawn and dusk Active searching at dawn Opportunistic sightings	
Butterflies and Dragonflies		Visual detection Net capturing	
Birds	_	Point counts at dawn	

Survey type	Timeframe	Methodology
		Transect survey at dusk, sights and calls
		Opportunistic recording between sampling points
Marine		
Birds	March 2016 to December 2017	Visual counts by boat-based transect (marine)
	August 2017 (Summer)	Visual counts at major habitats (intertidal)
	October 2017 (Fall)	Weather and meteorological radar (raptor)
	January 2018 (Winter)	
	April/ May 2018 (Spring)	
Zooplankton	February 2016	NORPAC net and laboratory test
	June 2016	
	August 2016	
Phytoplankton	November 2016	Water sampler and laboratory test
	February 2017	
	July 2017	
Marine fauna and	February – March 2016	Transect sampling in the intertidal zone
flora (excluding	May – June 2016	Quadrat sampling in the intertidal zone
marine mammals)	August 2016	Trawl survey
	November 2016	Fishery resource local catch statistics
	February 2017	NORPAC net (fish eggs and juvenile fish)
	July 2017	
Cetaceans	April 2016 – January 2017	Visual monitoring by boat-based transect
(marine mammals)		

Source: Unitech, 2018a

Details of the baseline survey methods can be found in Section 6.3 of the EIA (Unitech, 2018a) and Section 6.7 to 6.9 of the EIA addendum (Unitech, 2022). Baseline survey data have been supplemented by additional literature review and spatial analysis using IBAT species range data relevant to each EAAA.

2.2.2.4 Stakeholder consultations

A series of stakeholder and public consultations as well as EIA appraisals and reviews were conducted during the preparation and review of the local EIA reports. Details are provided in Table 2.3 and Table 2.4. Ecology and biodiversity were one of the main topics included in these consultations. Specific feedback on marine mammals, migratory birds and seabirds was received from relevant stakeholders including concerns on flight corridors, underwater noise level and monitoring of cetaceans, fishes and birds during construction. These comments were incorporated into the final EIA.

In addition, the Project has continued engagements and consultations in compliance with international standards between 2018 to September 2023, which may be found in Table 5.3 of Project Trinity's SEP. The stakeholders engaged since the EIA stages up until September 2023 are outlined in Table 2.4. A brief summary of the environmental and social concerns raised during these stakeholder engagement activities are provided in Table 2.5. It should also be noted that at this point, the Project is still considerably ahead to the commencement of construction (ie early 2025). More engagement and a wider range of stakeholders will be planned to occur as the Project develops.

Table 2.3: Stakeholder and public consultation meetings undertaken for the Project's EIA

Meeting

Date

Weeting	Date
Online publication of Project information on the Environmental Protection	9 January 2016
Administration (EPA) website for 15 days	

Four meetings/visits with the Changhua Fishermen Association Online publication of project development information and EIA survey aspects on the EPA website for 20 days Public seminar for EIA report at drafting stage Public opinion survey of the Project (750 local community members, 209 fishermen and 67 local leaders)	10 February 2016 – 6 April 2017 21 September – 12 October 2016 21 & 24 October 2016 19 November – 11 December
the EPA website for 20 days Public seminar for EIA report at drafting stage Public opinion survey of the Project (750 local community members, 209 fishermen	2016 21 & 24 October 2016
Public opinion survey of the Project (750 local community members, 209 fishermen	
	19 November – 11 December
and or local leaders)	2016
Online publication of major EIA chapters on the EPA website for 20 days	24 January – 14 February 2017
Opinion Presentation Meeting	20 June 2017
The 1st EIA Review Meeting	30 June 2017
The 2 nd EIA Review Meeting	11 September 2017
The 3 rd EIA Review Meeting	27 November 2017
EPA EIA Vetting Committee Meeting on the Project (327th meeting)	9 February 2018
Eight meetings with the Changhua Fishermen Association	17 July 2018 – 16 October 2018
Review meeting on EIA report deviation comparison	20 November 2018
CZMA Public Hearing	22 May 2019
EP On-site Audit Meeting	29 October 2019
1st EDA Review Meeting	21 October 2021
2nd EDA Review Meeting	22 December 2021
EPA Vetting Committee (414th meeting)	2 March 2022
Pre-construction EIA Public Hearing CHW04	26 September 2022
Pre-CP Application Public Hearing of CHW04	16 December 2022
1st EIA Supervisory Committee Meeting	23 December 2022

Source: Project Company; Unitech 2018a; Unitech, 2022; Orsted, 2023

Table 2.4: Stakeholders consulted during the Project's EIA stages to September 2023

Government authorities	Stakeholders in Changhua County	Non-governmental organizations
 Executive Yuan Environmental Protection Administration Office of Energy and Carbon Reduction Forestry Bureau Fisheries Agency 	 Legislator of Changhua County Changhua County Council Changhua Fishermen's Association Xianxi, Lukang and Fangyuan Township Offices Xianxi, Lukang and Fangyuan Township Township 	 Changhua Environmental Protection Alliance Wild Bird Society of Changhua Wetlands Taiwan Matsu Fish Conservation Union, Taiwan Taiwan Cetacean Society
 Coast Guard Administration Ministry of Economic Affairs Bureau of Energy Industrial Development Bureau Changhua Coastal Park Service Centre Ministry of Transportation and Communications Maritime and Port Bureau 	Representative Councils Village heads and residents in Xianxi, Lukang and Fangyuan Township Community Development Associations Community representatives of Changhua County Show Chwan Memorial Hospital	 Taiwan Environmental Information Association Taiwan Energy & Climate Law Association Wild at Heart Legal Defense Association, Taiwan New Power Party Taiwan Renewable Energy Alliance
Civil Aeronautics Administration Ministry of the Interior Construction and Planning Agency	Changhua Christian Hospital Local academia	 Coastal Ocean Monitoring Center, National Cheng Kung University

Government authorities	Stakeholders in Changhua County	Non-governmental organizations
Ministry of Culture	 National Changhua University of Education (NCUE) 	Industrial Development & Investment Promotion
Bureau of Cultural Heritage	 Da-Yeh University Mingdao University Committee of Changle County (IDIPC) Chinglus Technology University Chunghua Fund fo 	Committee of Changhua
Changhua County Government		, ,
 Environmental Protection Bureau Changhua County 		
Changina County	 Chungchou University of Science and Technology 	 Taiwan Ocean and Environmental
	 Xianxi Elementary School and Junior High School 	Sustainability Law Centre (TOESLC)

Source: Greater Changhua Northwest Offshore Wind Farm Project EIA Report, 2018 and SEP, 2023

Table 2.5: Brief summary of environmental and social concerns raised during stakeholder engagement activities from the Project's EIA stage.

	Stakeholder		
Environmental / Social Concern			
Impact on marine ecology, marine mammals and water quality	Local community members, fisher folk and opinion leaders interviewed in the public opinion survey		
	 Changhua Environmental Protection Union 		
	 Matsu Fish Conservation Union 		
	 Wild at Heart Legal Defense Association 		
Safety and maintenance	Local community members, fishermen and opinion leaders interviewed in the public opinion survey		
Impact on fisheries and fishing production	 Local community members, fishermen and opinion leaders interviewed in the public opinion survey 		
	Xianxi Township office		
Noise and vibration	Local community members, fishermen and opinion leaders interviewed in the public opinion survey		
Impact on fishing boat operation, fisheries activities/area, fishing ground and compensation for fishermen	Fishermen interviewed in the public opinion survey		
Benefits of green energy from wind power generation	Local community members interviewed in the public opinion survey		
Communication with fishermen	Changhua District Fishermen's Association Xianxi Township Office		
Impact of offshore wind turbine on local livelihood, social economic, landscape and recreation, and impact of onshore facilities on traffic, noise, environmental hygiene and handling of dredged materials	Xianxi Township Office		
Impact of transportation, environmental hygiene, noise and interference of electromagnetic waves	Xianxi Township Office		
Bird collision and flight corridor for migratory birds	 Environmental Protection Bureau, Changhua County Changhua Environmental Protection Alliance Matsu Fish Conservation Union Taiwan Environmental Information Association Wild Bird Society of Changhua 		
Underwater cultural heritage	Bureau of Cultural Heritage, Ministry of Culture		
Decommissioning activities of windfarm	Changhua Environmental Protection Alliance		
Impact of Project components and activities with surrounding developments	South Natural Gas Division of CPC Corporation, Taiwan		
	CPC Corporation – Exploration and production division		

Source: Section 6.5.5-3, Table 6.5.5-1 and Appendix 17 of the Project EIA Report, 2018 and Table 5.4 of the Project SEP, 2023

3 Biodiversity baseline

3.1 General biodiversity description

3.1.1 Ecoregion

The World Wildlife Fund (WWF) has published the Terrestrial Ecoregions of the World (TEOW) as a biogeographic regionalization of the Earth's terrestrial biodiversity ecoregions (WWF, 2012). Ecoregions are defined as relatively large units of land or water containing a distinct assemblage of natural ecological communities sharing a large majority of species, dynamics, and environmental conditions.

Two WWF ecoregions overlap with the EAAAs, as follows:

- Taiwan subtropical evergreen forests (eco-code IM0172); and
- South Taiwan monsoon rain forests (eco-code IM0171)

The South Taiwan monsoon rain forests also overlap with some of the onshore Project components. Both ecoregions are described in the below sub-sections.

3.1.1.1 Taiwan subtropical evergreen forests (IM0172)

The Taiwan subtropical evergreen forests ecoregion represents most of the forests of Taiwan, except for the southernmost section that is covered by the South Taiwan monsoon rain forests ecoregion. A north-south mountain range runs along the length of the island, with about 200 peaks over 3000m in height.

Taiwan is on the boundary between the Holarctic and Paleotropical floristic kingdoms and include floristic elements of both. The broadleaf forests can be divided into vegetation zones based on elevation:

- the Ficus-Machilus zone in the lower elevations dominated by *Machilus japonica*, *Ficus irisana* and *Ficus benjamina*;
- the Machilus-Castanopsis zone dominated by *Castanopsis cuspidata*, *Cyclobalanopsis longinux* and *Beilschmiedia erythrophloia*; and
- the lower and upper Cyclobalanopsis zones dominated by *Castanopsis cuspidata*, *Cyclobalanopsis longinux* and *Trochodendron aralioides*.
- Above 3000 m the forests are mixed broadleaf, dominated by *Alnus formosana*, species of Acer, and *Tsuga chinensis*. The highest elevations have pure stands of conifer forests with *Tsuga chinensis*, species of Picea (spruce) and Abies (fir).

The larger fauna has been extirpated from the island, including predators such as the clouded leopard, and the Eurasian otter. The Asiatic black bear is extremely rare. The Sika deer, Taiwan's largest ungulate, was once extirpated, but has now been reintroduced into the wild through a species recovery programme. Other species of conservation importance include smaller predators such as the leopard cat, gem-faced palm civet, crab-eating mongoose, Formosan ferret badger, Siberian weasel, and yellow-throated marten and larger herbivores and omnivores such as the Sambar deer, Formosan serow, Reeves' muntjac, Formosan macaque, and Chinese pangolin. Several of Taiwan's restricted-range bird species overwinter here, including the Japanese night-heron, Nordmann's greenshank, and spoon-billed sandpiper.

About 68% of the forests in this ecoregion remain, and 20% of the ecoregion is protected, mostly along the central mountains. Most of the lowland forests have been cleared for

agriculture and industry, while the remaining forest cover estimates likely includes monoculture plantations of non-native species (Wikramanayake, One Earth, n.d.).

3.1.1.2 South Taiwan Monsoon Rain Forests (IM0171)

The South Taiwan Monsoon Rain Forests ecoregion covers the low elevation forests in the southern-most part of the island. The topography of the island is comprised of granitic mountains that rise steeply on the eastern slope from a deep oceanic trench to nearly 3,952 m in elevation at the summit of Mount Yushan, while the western and northern sides slope gently into coastal plains that extend to the south.

The forest vegetation is very similar to the coastal forests of southeastern mainland China. Common tree species include *Illicium arborescens*, *Ilex cochinchinensis*, *Castanopsis cuspidate*, *Daphniphyllum glaucescens*, *Microtropis japonica*, and *Lasianthus obliquinervis*. The montane forests in the more seasonally variable climate include evergreen tree species such as *Ficus microcarpa*, *Cryptocarya chinensis*, and *Schefflera octophylla*, as well as some deciduous species such as *Bombax malabaricum* and *Albizia procera*.

Fauna on the island is largely similar to the species described in the Taiwan subtropical evergreen forests subsection above, including the lack of large predators, presence of smaller carnivores, large mammals and several of Taiwan's restricted-range bird species. In addition, two giant flying squirrels – the red and white giant flying squirrel and the Indian giant flying squirrel – live in sympatry in these forests, while the rare black-faced spoonbill and endemic Styan's bulbul are also easily spotted here.

Although close to 70% of the forests in this ecoregion still remain, only a small area is formally protected. The remaining forest cover estimates also likely include monoculture plantations of non-native species. In the meantime, growing industrialisation and urbanisation are taking a toll on Taiwan's natural forests. Even the Kenting National Park is threatened by anthropogenic activities (Wikramanayake, One Earth, n.d.)

3.1.2 Biodiversity hotspot

Biodiversity hotspots are defined as regions that have at least 1500 endemic plant species and/or with 30% or less of its original natural vegetation remaining (Conservation International, n.d.). They are important areas that are used to establish priorities in conservation.

There presently exist 36 defined hotspots around the world (CEPF, n.d.). The Project components (and in fact the whole island of Taiwan) are not located within any of these hotspots. A hotspot analysis study done by Wu *et al.* (2013) showed that the mountainous regions of Taiwan fulfilled various hotspot criteria from a local conservation perspective, including total species richness, endemic species richness, threatened species richness and other conservation-dependent species richness, as they hold most of Taiwan's avian biodiversity. However, these are not located within the Project footprint or EAAAs.

3.2 Legally protected and internationally recognised areas within 10km of the Project

The following subsections detail legally protected and internationally recognised areas within 10km of the Project.

3.2.1 Legally protected areas

3.2.1.1 Overview

Legally protected areas in Taiwan are categorised into the following:

- Taiwanese Humpback Dolphin Major Wildlife Habitat (MWH) (中華白海豚野生動物重要棲息)⁷
- Important wetlands (重要濕地)⁸
- National parks (國家公園及國家自然公園)⁹
- Major wildlife habitats (野生動物重要棲息環境)¹⁰
- Wildlife refuges (野生動物保護區)¹¹
- Nature reserves (自然保留區)12
- Forest reserves (自然保護區)¹³
- Coastal natural protected areas (台灣沿海自然保護區)14
- Exclusive fishery rights (專用漁業權)¹⁵
- Fixed net fishing rights (定置網漁業)¹⁶
- Artificial reef areas (人工魚礁) 17
- Protection reefs (保護礁)¹⁸
- KBAs and IBAs

Formally gazetted with effect from 1 September 2020, as follows: https://gazette.nat.gov.tw/egFront/e_detail.do?metaid=118079

⁸ Presently 60 wetlands of which 2 are of international level. List of wetlands: https://wetland-tw.tcd.gov.tw/tw/index.php

⁹ Presently 10 sites, as follows: https://conservation.forest.gov.tw/nationalpark

¹⁰ Presently 39 locations, as follows: https://conservation.forest.gov.tw/wildlife_habitats

¹¹ Presently 21 locations, as follows: https://conservation.forest.gov.tw/protectarea

¹² Presently 22 locations, as follows: https://conservation.forest.gov.tw/reserve

¹³ Presently 6 locations, as follows: https://conservation.forest.gov.tw/nature_protect

¹⁴ Split into nature conservation zones and normal conservation zones. It is forbidden to change existing ecological characteristics and natural landscape in nature conservation zones. More information: https://www.cpami.gov.tw/最新消息/業務新訊/18327-「臺灣沿海地區自然環境保護計畫」專區.html

¹⁵ Zones with designated exclusive rights to be used by fishery associations, who will need to be compensated for use of these areas. More information: https://www.fa.gov.tw/view.php?theme=web_structure&id=108

¹⁶ Zones which are licensed to individual fishermen. Licensees will have to be compensated if their respectively fishing area is affected. More information: http://140.121.160.124/fi/images/5 075.pdf

¹⁷ Areas established to protect and conserve fisheries resources. Presently 62 protection reefs: https://www.fa.gov.tw/view.php?theme=Info_on_AF_and_PF&subtheme=&id=2

¹⁸ Man-made structures dropped into the seabed to help recruit and encourage coral reef and fishery resources. Presently 89 artificial reef zones: https://www.fa.gov.tw/view.php?theme=Info on AF and PF&subtheme=&id=1

Page 24 of 101

The Project footprint has avoided most of the above legally protected areas. However, the export cable (ie connecting the WTG area to the landing point) of the Project is located within the Taiwanese Humpback Dolphin MWH (ie for a length of approximately 4km). The Project's export cables, landing point and Changkong grid connection point are not within the Dadu Estuary Important Wetland / Dadu Rivermouth Wildlife Refuge, though it is noted that they are within 10km in proximity. This is summarised in Table 3.1 below, and the locations of each are shown in Figure 3.1. Further details of each legally protected area are also provided in the following subsections.

Table 3.1: Legally protected areas within 10km of Project

Site name	Distance from the Project	Description	Competent authority	Relevant regulations and agencies	Exclusion for offshore wind farm development
Taiwanese Humpback Dolphin Major Wildlife Habitat (MWH)	0km (overlaps with export cables)	 Taiwanese humpback dolphin is listed as Critically Endangered internationally¹⁹ and Endangered nationally²⁰ MWH has been formally gazetted with effect from 1 September 2020⁷ Covers approximately 695km² north and south of the Project footprint 	Ocean Affairs Council (OAC)	Regulation: Wildlife Conservation Act Relevant agencies: Local governments Fisheries Agency, Council of Agriculture	 WTGs are prohibited within the MWH, although cables are allowed Underwater noise from offshore piling, most notably for WTG foundations, is recognised to affect the dolphins Due to the potential underwater noise propagation, the WTG area should be at a minimum 2km away – being more than 20km away is ideal
Dadu Estuary Important Wetland / Dadu Rivermouth Wildlife Refuge	Approximately 4km north of the export cables of the Project	 Covers approximately 27km², largest waterbird habitat in Central Taiwan Over 200 bird species, including 22 protected species, have been recorded (Ramsar Citizen, 2019) Designated as Wetland of National Importance, Wildlife Refuge, Major Wildlife Habitat, IBA and KBA 	Construction and Planning Agency, Ministry of the Interior	Regulation: Wetland Conservation Act Wildlife Conservation Act Relevant agencies: Local governments Forestry Bureau, Council of Agriculture	 Wetlands are riverine, coastal or terrestrial. The offshore WTG will not be located within these areas directly. The presence (and its level of designation – eg international, national) of wetland sites is an indicator of the likely abundance and protected status of bird species presented There is no straightforward general definition on appropriate distance or placement for windfarms relative to wetlands. It is broadly taken that the further the distance the better, as this reduces likely impact

Source: IBAT, 2022

¹⁹ IUCN Red list. https://www.iucnredlist.org/species/133710/122515524

Ocean Affairs Council Notice, Schedule of Protected Marine Species (June 2020), https://gazette.nat.gov.tw/egFront/e_detail.do?metaid=115080

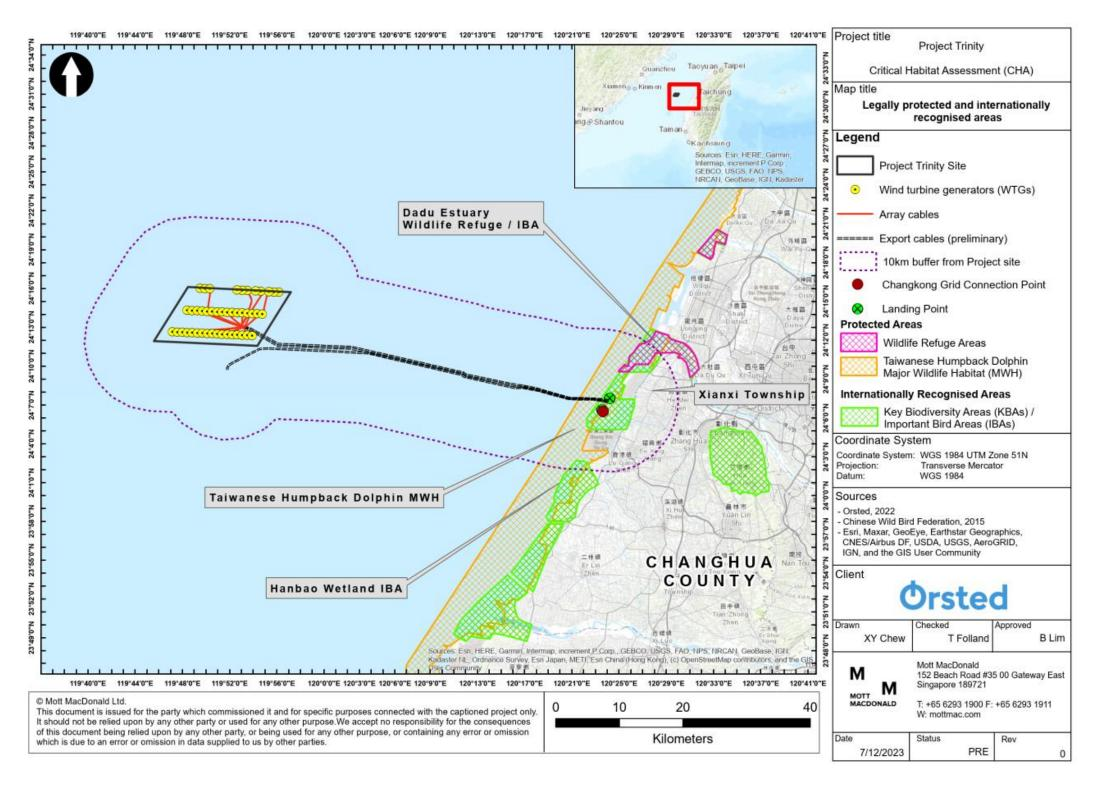
3.2.1.2 Taiwanese Humpback Dolphin Major Wildlife Habitat (MWH)

The Taiwanese Humpback Dolphin MWH was first proposed on 21 April 2014 and was formally gazetted by the Ocean Affairs Council with effect from 1 September 2020 (The Executive Yuan Gazette Online, 2020). It was identified that Taiwanese Humpback Dolphin (*Sousa chinensis ssp. taiwanensis*), an Endangered species (ie under category I) in Taiwan and considered Critically Endangered under the IUCN Red List of Threatened Species, exists in the Eastern Taiwan Strait (ETS) (Reeves *et al.*, 2008). The Taiwanese Humpback Dolphin inhabits a narrow strip of waters of the western coast of Taiwan, between Miaoli County and Jiangjun fishing port of southern Taiwan. The species distribution comprises shallow coastal waters at depths up to 30m, between 2 and 2.5km from the coast (Wang *et al.*, 2017). The range of the Taiwanese Humpback Dolphin is situated outside of the Project's wind farm array but overlaps the export cable route as well as potential construction and operational vessel routes.

3.2.1.3 Dadu Estuary Important Wetland / Dadu Rivermouth Wildlife Refuge (大肚溪口野生動物保護區)

The Dadu Estuary Important Wetland / Dadu Rivermouth Wildlife Refuge is located between Taichung City and Changhua County. The location is designated as a Wetland of National Importance, Major Wildlife Habitat, IBA and KBA. It has an area of around 27km² and is the largest waterbird habitat in central Taiwan. A variety of habitats are present, including marine waters, intertidal zone, river, swamp, sand bar, reclaimed land, agricultural land and fish farms. The rich abundance of benthic organisms in diverse habitats attracts thousands of migratory birds in winter for roosting. More than 200 bird species comprising 70% water birds and 30% terrestrial birds have been recorded, including 22 protected species. The area is designated as an IBA and KBA due to the presence of significant populations of globally threatened species (Black-faced spoonbill and Saunders' gull) and significant congregations of Saunders' Gull (Ramsar Citizen, 2019).

Figure 3.1: Legally protected and internationally recognised areas



Source: Mott MacDonald, 2023

3.2.2 Internationally recognised areas

The IFC GN6 exclusively defines internationally recognised areas as UNESCO Natural and Mixed WHS, UNESCO Man and the Biosphere (MAB) Reserves, Key Biodiversity Areas (KBAs), and wetlands designated under the Convention on Wetlands of International Importance ie the Ramsar Convention (IFC, 2019).

KBAs are defined as sites that contribute significantly to the global persistence of biodiversity, in terrestrial, freshwater and marine ecosystems that meet one or more of 11 KBA criteria set out by IUCN (IUCN, 2016). KBAs include IBAs, Important Plant Areas (IPAs) and Alliance for Zero Extinction (AZE) sites.

The Project footprint has avoided most of the above internationally recognised areas. However, the Project is located within 10km of the Dadu Rivermouth Wildlife Refuge / IBA, as well as the Hanbao Wetlands IBA. This is summarised in Table 3.2 below, and the locations of each are shown in Figure 3.1. Further details of each legally protected area are also provided in the following subsections.

Table 3.2: Internationally recognised areas within 10km of Project

Site name	Designation	Distance from the Project	Significant Biodiversity Values
Dadu Rivermouth Wildlife Refuge / IBA	Wetland of National Importance, Wildlife Refuge, Major Wildlife Habitat, IBA and KBA	Approximately 4km north of the export cables of the Project	 Covers approximately 27km², largest waterbird habitat in Central Taiwan Over 200 bird species, including 22
			protected species, have been recorded (Ramsar Citizen, 2019)
			 Designated as Wetland of National Importance, Wildlife Refuge, Major Wildlife Habitat, IBA and KBA
Hanbao Wetlands IBA	IBA / KBA	Approximately 9km south of the export cables of the Project	 Covers approximately 24km², serves as gathering spot for migratory birds
			 Many different types of habitats creating excellent bird roosting environments (Key Biodiversity Areas, 2023)

Source: Mott MacDonald, 2022

3.2.2.1 Dadu Rivermouth Wildlife Refuge / IBA (大肚溪口野生動物保護區)

The Dadu Rivermouth Wildlife Refuge is located between Taichung City and Changhua County of Taiwan. The location is designated as a Wetland of National Importance, Major Wildlife Habitat, IBA and KBA. It has an area of around 27km^2 and is the largest waterbird habitat in central Taiwan. A variety of habitats are present, including marine waters, intertidal zone, river, swamp, sand bar, reclaimed land, agricultural land and fish farms. The rich abundance of benthic organisms in diverse habitats attracts thousands of migratory birds in winter for roosting. More than 200 bird species comprised of 70% water birds and 30% terrestrial birds have been recorded, including 22 protected species (Ramsar Citizen, 2019). The area is designated as an

IBA and KBA due to the presence of significant populations of globally threatened species (Black-faced Spoonbill and Saunders's Gull) and significant congregations of Saunders's Gull.

This has also been covered in Section 3.2.1.3 above as Dadu Estuary Important Wetland / Dadu Rivermouth Wildlife Refuge.

3.2.2.2 Hanbao Wetlands IBA (漢寶濕地)

The Hanbao Wetlands falls under the administration of Fangyuan Village, Changhua County, and has a total area of approximately 24km2. This site qualifies as a Key Biodiversity Area of international significance that meets the thresholds for at least one criterion described in the Global Standard for the Identification of KBAs (IUCN, 2016). It is bounded by the edge of the Taiwan Strait to the north-west, the Dadu River Estuary to the north, and the Zhuoshui River Estuary to the south, so this site sits at the middle of the sensitive coastal wetlands on Taiwan's west coast. It is also a gathering spot for migrating birds on their way north and south. The Hanbao wetlands hosts a myriad of habitats creating excellent bird roosting environments including model aquaculture farms, fish ponds, beaches, marshes, paddy fields, dry land, grassy scrub, wind-protection forests, rivers, and the sea. Economic activities in the Hanbao area consist mostly of oyster culture, fisheries, and agriculture; within the levee, the lands are under low-level development, including numerous fishponds and paddy fields (Key Biodiversity Areas, 2023). This area has been identified as an IBA based on the presence of significant populations of Black-faced Spoonbill Platalea minor (IUCN Endangered) and significant congregations of Saunders's gull Saundersilarus saundersi (IUCN Vulnerable and National Red List Critically Endangered).

3.3 Natural and modified habitats

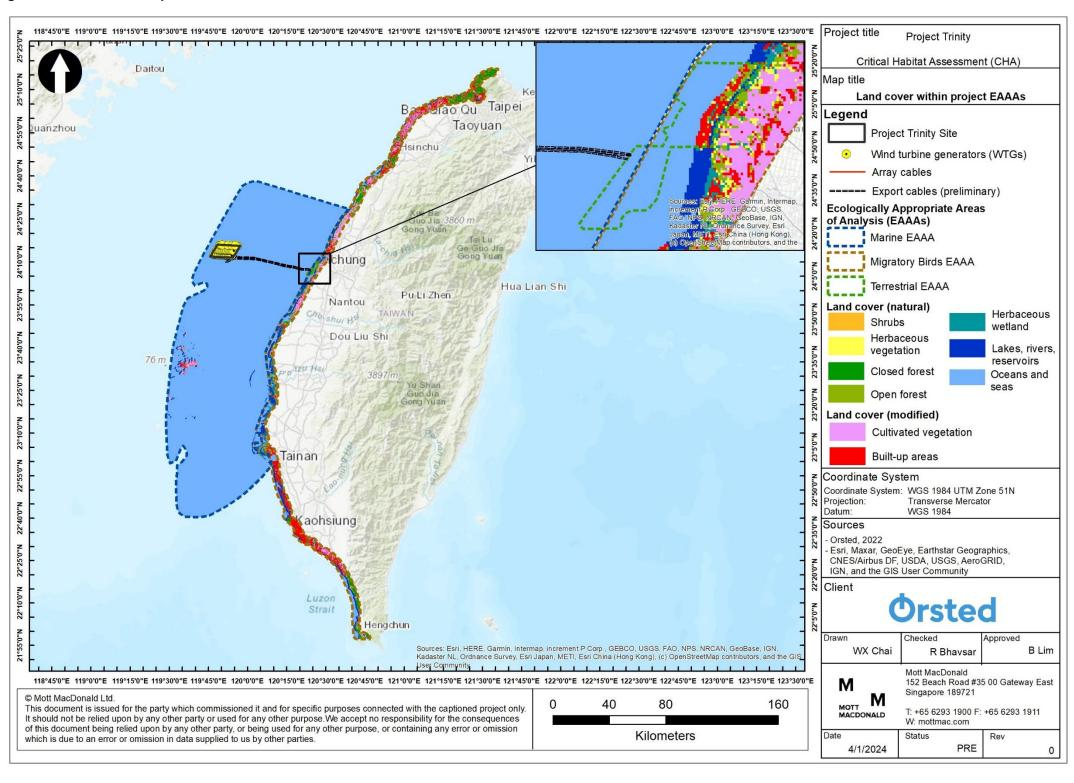
The habitats present in the EAAAs are described in the following sections using Copernicus Global Land Service (CGLS, 2019) and consolidated via ground truthing, literature and survey data from the Greater Changhua NW Offshore Windfarm EIA. Habitats found within the EAAAs have also been further categorised into modified or natural habitat as per IFC PS6 where:

- Modified habitats are areas that may contain a large proportion of plant and/or animal species of non-native origin, and/or where human activity has substantially modified an area's primary ecological functions and species composition. Modified habitats may include areas managed for agriculture, forest plantations, reclaimed coastal zones and reclaimed wetlands.
- Natural habitats are areas composed of viable assemblages of plant and/or animal species
 of largely native origin, and/or where human activity has not essentially modified an area's
 primary ecological functions and species composition.

Figure 3.2 below shows the delineation of the natural and modified habitats within the three EAAAs. As based on the land cover types in the Copernicus Global Land Service (100m global resolution), natural habitats include shrubs, herbaceous vegetation, closed forest, open forest, herbaceous wetland, lakes, rivers, reservoirs, oceans, and seas. Modified habitats include cultivated vegetation and built-up areas.

Table 3.3 provides a quantified breakdown of land cover area within each EAAA, while further descriptions of the dominant habitats are presented in Sections 3.3.1 to 3.3.3. It is noted that the entire terrestrial and coastal EAAA has not been ground truthed.

Figure 3.2: Land cover map within the EAAAs



Source: Mott MacDonald, 2023

Table 3.3: Breakdown of land cover area within each EAAA

Land cover type	Coverage within Marine EAAA (km²)	Percentage coverage of Marine EAAA (%)	Coverage within Migratory Birds EAAA (km²)	Percentage coverage of Migratory Birds EAAA (%)	Coverage within Terrestrial EAAA (km²)	Percentage coverage of Terrestrial EAAA (%)
Natural habitat						
Shrubs	0.54	0.0	5.46	0.2	0.03	0.2
Herbaceous vegetation	1.73	0.0	26.12	1.1	0.17	1.1
Closed forest	2.54	0.0	258.4	10.9	0	0.0
Open forest	12.82	0.1	248.83	10.5	0.61	3.7
Herbaceous wetland	12.15	0.1	153.30	6.5	0.20	1.3
Lakes, rivers, reservoirs	77.56	0.6	320.95	13.6	0.41	2.5
Oceans and seas	13,215.22	98.8	448.24	19.0	13.92	82.5
Modified habitat						
Cultivated vegetation	34.3	0.3	358.56	15.1	0.04	0.2
Built-up areas	18.97	0.1	543.38	23.0	1.44	8.4

Source: CGLS, 2019

3.3.1 Habitats within the terrestrial EAAA

The terrestrial flora and fauna EAAA is fully located in Changhua Binhai industrial park, which is a reclaimed land separated from Xianxi Township by Qingan water channel and Xianxi water channel. According to CGLS (2019), the EAAA consists of 90.4% natural habitat and 9.6% modified habitat. The dominant natural habitats within this area include oceans and seas (82.5% of EAAA) and open forest (3.7%), while dominant modified habitat is built-up areas (8.4%). As the terrestrial flora and fauna EAAA is within a reclaimed industrial land, this area is considered as modified habitat overall as per IFC PS6 categorisation (Table 3.3).

3.3.2 Habitats within the migratory birds EAAA

The migratory bird EAAA is located within the western coast of Taiwan. According to CGLS (2019), the EAAA consists of 61.9% natural habitat and 38.1% modified habitat. The dominant natural habitats within this area include oceans and seas (19.0% of EAAA), lakes, rivers and reservoirs (13.6%) and closed forest (10.9%), while dominant modified habitat is built-up areas (23.0%). The migratory bird EAAA is occupied by both natural water habitats and modified built areas (Table 3.3).

3.3.3 Habitats within the marine EAAA

The marine EAAA is situated in the south-western marine waters of Taiwan. According to CGLS (2019), the EAAA consists of 99.6% natural habitat and 0.4% modified habitat. The dominant natural habitat within this area is oceans and seas (98.8% of EAAA), while dominant modified habitat is cultivated vegetation (0.3%) (Table 3.3).

3.4 Flora and fauna within the EAAAs

Species that are likely to be regularly occurring within the Project's EAAA were identified from the sources listed in Section 2.2.2, including data taken from the EIA report baseline²¹. Further details regarding the locations and abundance of species encountered can be found in Section 6.3 of the EIA baseline chapter (Unitech, 2018a). The section below highlights the number of species identified through primary and secondary data collection in the EAAA and their IUCN conservation status.

3.4.1 Terrestrial flora and fauna

The EIA report baseline identified approximately up to 48 species of terrestrial birds, 22 species of terrestrial mammals (including 9 species of bats), three species of reptiles, three species of amphibians, ten species of butterflies, five species of dragonflies and 112 species of plants. In addition to the Project's baseline surveys it was considered that a total of 347 species of terrestrial flora and fauna were likely to be present within the EAAA. Terrestrial flora and fauna within the EAAA are assigned to the following IUCN conservation status categories:

• Critically Endangered: 1

Endangered: 4Vulnerable: 7

Near Threatened: 6Least Concern: 325Data Deficient: 4

3.4.2 Migratory birds (including seabirds at sea)

A total of 58 species were recorded during baseline surveys for the EIA and EIS report including two globally EN species ie Far Eastern Curlew (*Calidris tenuirostris*, also nationally EN) and Black-faced Spoonbill (*Platalea minor*). Given the wide-ranging behaviour of migratory birds and seabirds at sea, it was considered that 18 internationally threatened (ie CR, EN and VU) species and a total of 232 species were likely to be present within the migratory bird EAAA. Migratory birds and seabirds at sea within the EAAA are assigned to the following IUCN conservation status categories:

• Critically Endangered: 2

Endangered: 4Vulnerable: 12

Near Threatened: 15Least Concern: 199

3.4.3 Marine fauna and flora

A total of 129 species were recorded during baseline surveys for the EIA report. During the Project's marine mammal surveys conducted between April 2016 and March 2017, five groups of the globally Near Threatened Indo-Pacific Bottlenose Dolphin (*Tursiops aduncus*), consisting of three to six individuals in each group were recorded within the Project boundary. Given the relatively broad seascape and the wide-ranging behaviour of many marine species it was considered that 3299 species of marine fauna and flora were likely to be present within the EAAA. Marine flora and fauna within the EAAA are assigned to the following IUCN conservation status categories:

²¹ Note that numbers from the EIA baseline is based on the survey season with the highest number and does not include numbers from the Lunwei District Supplementary Survey and EIA addendum.

• Critically Endangered: 20

Endangered: 63Vulnerable: 178

Near Threatened: 175Least Concern: 2544Data Deficient: 249

4 Critical habitat determination

4.1 Overview

Species were screened against the relevant criteria in Section 2.1.1 to determine if they are considered to be significant biodiversity values that may cause critical habitat requirements to be applied. Species that met the criteria were further assessed in this chapter against the thresholds specified in Section 2.1.1. The results of the assessment against C4 and C5 are also presented in this chapter. A summary of biodiversity values that meet critical habitat thresholds is presented in Section 4.7. The results of the full critical habitat species assessment is presented in Appendix A, Table A.1 to Table C.3.

4.2 Criterion 1: Critically endangered and/or endangered species

A total of 331 species were found to be listed as Critically Endangered, Endangered on the IUCN Red List or National Red List, or Vulnerable on the IUCN Red List that occupies more than 0.5% of global population within the EAAA. This consists of 23 plants, 1 fungi, four crabs, 103 marine invertebrates, one hagfish, 139 fish, nine amphibians, eight reptiles, 29 birds, seven terrestrial mammals, and seven marine mammals. Of these, six species (one marine mammal, four birds, and one fish) trigger Critical Habitat Criterion 1. These species are presented in Table 4.1 below.

Table 4.1: Criterion 1 Assessment Outcomes for Significant Biodiversity Values in the EAAAs

Scientific Name	Common Name	IUCN Status	Relevant EAAA
Sousa chinensis ssp. Taiwanensis	Taiwanese Humpback Dolphin	CR	Marine EAAA
Rhynchobatus immaculatus	Taiwanese Wedgefish	CR	Marine EAAA
Platalea minor	Black-faced Spoonbill	EN	Migratory bird EAAA
Saundersilarus saundersi	Saunders's Gull	VU	Migratory bird EAAA
Ciconia boyciana	Oriental Stork	EN	Migratory bird EAAA
Thalasseus bernsteini	Chinese Crested Tern	CR	Migratory bird EAAA

Source: Mott MacDonald, 2024

4.2.1 Marine fauna and flora

It is determined that critical habitat is triggered under C1(a) for two marine species (Table 4.1). The first species is the Taiwanese Humpback Dolphin (*Sousa chinensis ssp. taiwanesis*) which is Critically Endangered and has over 0.5% of its global population within the EAAA. Taiwanese Humpback Dolphin (*Sousa chinensis ssp. taiwanesis*) is listed as Critically Endangered under the IUCN Red List and was recognised by Taiwan's Coast Guard Administration, Executive Yuan via public notice No. 10800000721, dated 9 January 2019, as a Category I Endangered species (ie the most critical species). The population of the subspecies is considered to be 37–44 mature individuals (IUCN, 2022) and its known range is largely within the EAAA. The population in the EAAA therefore exceeds the threshold for C1(a) in respect of the Taiwanese Humpback Dolphin.

The second species is the Taiwanese Wedgefish (*Rhynchobatus immaculatus*) which is also Critically Endangered. It is a poorly known shark-like ray with a restricted distribution around northern Taiwan in the Northwest Pacific. There is a high level of fisheries resource use and increasing fishing pressure across the range of wedgefishes, and as a result, targeted and

incidental fishing effort is placing significant pressure on the wedgefish species in the Indo-West Pacific. While there is no specific population data available, its known range has a significant 15% overlap with the marine EAAA. Given these conditions, the Taiwanese wedgefish is likely to trigger C1(a).

4.2.2 Migratory birds (including seabirds at sea)

The coastal plain of Taiwan is an important area for migratory wetland birds. The wetland areas that support these species are almost entirely located within the coastal plain. Taking into account the mobility of migratory wetland birds, these wetlands are considered to be interconnected. Due to this connectivity, the EAAA encompasses the entire western coast of Taiwan including the IBAs and connectivity between them.

A list of migratory and seabird species with ranges that overlap with the EAAA was produced using IBAT data. As the National Red List of Taiwan follows global IUCN assessment criteria, the National Red List criteria in addition to the IUCN Red List was applied to the species and used for assessment against C1 thresholds. As a precautionary approach, where threat status between National Red List and the IUCN Red List differs for a species, a precautionary approach was undertaken and the higher threat status was used. Among the nationally and/or globally Critically Endangered and Endangered species likely to be present within the EAAA, two bird species, ie Saunders's Gull (Saundersilarus saundersi) and Black-faced Spoonbill (Platalea minor), have over 0.5% overlap between the species range and the EAAA. A third species, ie Oriental Stork (Ciconia boyciana) has had significant numbers of this species recorded within the EAAA in 2023 (Table 4.2).

Saunders's Gull is listed as Vulnerable under the IUCN Red List and Critically Endangered under the National Red List. It is also listed in Appendix I of the Convention on the Conservation of Migratory Species of Wild Animals (CMS), which means it is a threatened migratory species. This species is found in Taiwan, China, Hong Kong, Macao, Korea, Japan, Vietnam and Russia. Its natural habitats are saltmarsh habitats and estuarine tidal flats (IUCN, 2023a). However, this species was not recorded during the baseline surveys of the EIA and EIS report.

Black-faced Spoonbill is listed as Endangered under the IUCN Red List, and Near Threatened under the National Red List. It is also listed in Appendix I of the CMS. This species currently breeds only on a few small rocky islands off the west coast of North Korea, with four wintering sites at Macau, Hong Kong, Taiwan and Vietnam, as well as other places where they have been observed in migration. In the 2023 global census, the black-faced spoonbill population was recorded at 6603 individuals, of which 4228 were recorded in Taiwan, accounting for 64% of the population worldwide. 60 individuals of Black-faced Spoonbill were recorded during the baseline surveys of the EIA report. This exceeds the threshold for Criterion 1a (ie. \geq 0.5% of the global population AND \geq 5 reproductive units of a CR or EN species), where 0.5% of the global population is equivalent to approximately 31 individuals.

Oriental stork is listed as Endangered under both the IUCN Red List and National Red List. It is also listed in Appendix I of the CMS. It is an IBA trigger species (A1) for Tacheng Wetlands IBA (also known as Zhuoshui River Estuary Wetland IBA), whereby the site is known or thought regularly to hold significant numbers of Oriental Storks. In recent years, the Oriental Stork has been recorded regularly, numbering approximately 1-2 individuals at the Tacheng Wetland IBA. According to eBird, there was a sighting of 13 individuals at the Zhuoshui River estuary (within the migratory bird EAAA) in 2023. Considering that the number of mature individuals globally are estimated to be 1000-2499 individuals, it is likely to result in the migratory bird EAAA supporting a globally important concentration of this species. Thus, this meets critical habitat thresholds under C1(a) (ie 0.5% of the global population) and C1(c) (ie areas containing important concentrations of a nationally or regionally listed CR/EN species).

The Chinese Crested Tern is listed as Critically Endangered under the IUCN Red List and National Red List. The global population of the Chinese Crested Tern is approximately 30 to 49 mature individuals. The IUCN does not present the Chinese crested tern global range. However, according to eBird, the species has been spotted several times in 2023 just south of Chiayi county (within the migratory bird EAAA), numbering between 1-2 individuals each time (eBird, 2024b). As this already constitutes >1% of the global population given its small population size (ie approximately 30 to 49 mature individuals), this species meets critical habitat thresholds under C1(a) and C1(c) (ie. 0.5% of the global population and areas containing important concentrations of a nationally or regionally listed CR/EN species).

The Black-faced Spoonbill, Saunders's Gull and Oriental Stork are designating species for 16 IBAs within the migratory birds (including seabirds at sea) EAAA, including:

- Kuantu (TW003) ^a
- Hsinchu City Coastal Area (TW009) ^a
- Gaomei Wetland (TW011) ^a
- Dadu River Estuary Wetland (TW013) a, b
- Hanbao Wetlands (TW014) a
- Tacheng Wetlands (TW016) a, b
- Aogu Wetlands (TW021) a, b
- Pohtzi River Estuary (TW022)^a
- Budai Wetland (TW023) a, b
- Beimen (TW025) a, b
- Chingkunshen (TW026) a, b
- Chiku (TW027) a, b
- Sitsao Wildlife Refuge (TW029) a, b
- Yungan (TW030) a, b
- Kaoping River (TW037) ^a
- Qieding Wetland (TW054) a, b

The Chinese Crested Tern is not a designating species for any IBAs within the migratory birds (including seabirds at sea) EAAA.

Therefore, critical habitat is triggered within the IBAs for the following species within the migratory bird EAAA (Figure 2.3) under the following criteria:

- Black-faced Spoonbill: C1(a)
- Saunders's Gull: C1(c)
- Oriental Stork: C1(a) and C1(c)
- Chinese Crested Tern: C1(a) and C1(c)

Table 4.2: C1 determination - Migratory birds (including seabirds at sea)

Scientific name	Common name	National Red List	Percentage of global range overlap with the migratory bird EAAA
Saundersilarus saundersi	Saunders's Gull	Critically Endangered	0.70%

^a Sites which are partially designated as IBAs due to the presence of significant numbers of Saunders's Gull and/or Black-faced Spoonbill and/or Oriental Stork

^b Sites which are partially designated as IBAs as they are known or thought to hold, on a regular basis, >1% of the biogeographic population of Saunders's Gull and/or Black-faced Spoonbill and/or Oriental Stork

Scientific name	Common name	National Red List	Percentage of global range overlap with the migratory bird EAAA
		(Note: IUCN global status – Vulnerable)	
Platalea minor	Black-faced Spoonbill	Near Threatened (Note: IUCN global status – Endangered)	0.84%
Ciconia boyciana	Oriental Stork	Endangered (Note: IUCN global status – Endangered)	0.05%
Thalasseus bernsteini	Chinese Crested Tern	Critically Endangered (Note: IUCN global status – Critically Endangered)	<0.01%

Source: Mott MacDonald, 2024

4.2.3 Terrestrial fauna and flora

A total of 27 species are listed as CR or EN or VU by National Red List and IUCN Red List. This would potentially trigger C1 as the threshold is that the terrestrial EAAA contains important concentrations of a nationally listed CR or EN or VU species. However, there are no exceedance of global population of more than 0.5%, so it is unlikely that the EAAA presents a large enough area of suitable habitat to exceed the threshold for regularly holding >0.5% of the global population AND >5% reproductive units of a CR or EN species. Thus, the terrestrial species, which are either widespread or upland habitat specialists, do not exceed the criterion threshold (Refer to Appendix A, Table A.1 for the full assessment).

4.3 **Criterion 2: Endemic and/or range-restricted species**

Common Name

Spatial information from IBAT and the IUCN was used to estimate the total geographical range of species. A total of 37 marine species and 11 terrestrial species (total 48 species) were assessed against the relevant C2 thresholds to determine if they may cause critical habitat requirements to be applied. The majority of the species were screened out based on the extent of occurrence (EOO) or area of occurrence (AOO) which covers the whole or the majority of Taiwan's main island for terrestrial species and is not confined within the coastal waters of Taiwan for marine species (Refer to Appendix B, Table B.2 for the full assessment). Of these, three species (one marine mammal and two fish) trigger Critical Habitat Criterion 2. These species are presented in Table 4.3 below.

Table 4.3: Criterion 2 Assessment Outcomes for Significant Biodiversity Values in the **EAAAs IUCN Status**

Relevant EAAA

Justification for

				Critical Habitat Determination (EOO/ AOO)
Sousa chinensis ssp. taiwanesis	Taiwanese Humpback Dolphin	CR	Marine EAAA	750km²
Acanthopagrus taiwanensis	Taiwan Picnic Seabream	DD	Marine EAAA	40,288km ²
Rhynchobatus immaculatus	Taiwanese Wedgefish	CR	Marine EAAA	7839km ²

Source: Mott MacDonald, 2024

Scientific Name

4.3.1 Marine fauna and flora

Using the species distribution information from IBAT, geographical ranges of two marine fauna species (including one cetacean and one fish) are found to be within the threshold of 100,000km² that defines a range-restricted species. The EAAA is considered to regularly hold ≥10% of the global population size and ≥10 reproductive units for each of the listed species.

As mentioned in Section 4.2.1, Taiwanese Humpback Dolphin (*Sousa chinensis ssp. taiwanesis*) is IUCN Critically Endangered and listed as a Category I Endangered species. This subspecies is only known from the coastal waters of western Taiwan and its known range is largely within the EAAA (IUCN, 2022).

The marine fish, ie Taiwan Picnic Seabream (*Acanthopagrus taiwanensis*), is listed as Data Deficient in the IUCN Red List. It is a demersal fish (Froese & Pauly, 2019) while there is no information on the depth range of the species. The known geographic ranges are restricted to the Taiwan waters and the whole EAAA overlaps with their geographic ranges. Taiwan Picnic Seabream was not collected during the EIA baseline surveys, however it was recorded in the Greater Changhua SE EIA.

Another marine fish, ie Taiwanese Wedgefish (*Rhynchobatus immaculatus*), is listed as Critically Endangered in the IUCN Red List. It is a poorly known shark-like ray with a restricted distribution around northern Taiwan in the Northwest Pacific. There is a high level of fisheries resource use and increasing fishing pressure across the range of wedgefishes, and as a result, targeted and incidental fishing effort is placing significant pressure on the wedgefish species in the Indo-West Pacific. While there is no specific population data available, its known range has a significant 15% overlap with the marine EAAA.

Critical habitat is therefore triggered under C2 for the AOO of the species listed above (Table 4.3.)

4.3.2 Terrestrial fauna and flora

A total of 14 species of terrestrial fauna and flora species likely to be present within the EAAA that are considered to be 'range-restricted', in accordance with the definition presented in IFC PS6 (ie have an EOO <50,000km²). All species identified are largely confined to the island of Taiwan which has an area of approximately 36,000km². The EAAA for terrestrial flora and fauna (shown in Figure 2.2) is 16.5km² and largely modified habitat (industrial park). Therefore, it is unlikely that the EAAA presents a large enough area of suitable habitat for the species listed below to exceed the threshold for regularly holding $\geq 10\%$ of the global population size AND \geq 10 reproductive units of a species. No terrestrial species trigger critical habitat under C2.

4.4 Criterion 3: Migratory and/or congregatory species

A total of 398 species in the EAAAs were screened in as having the potential to qualify as critical habitat triggers under Criterion 3 as they are migratory or congregatory species. The screened in species includes 236 birds, 129 marine fish species, two shark species, five insects, 17 crabs, one marine invertebrate, four marine mammals (cetaceans), and four marine turtles. None of the EAAAs are known to sustain 1% of the global population for the majority of the species, except for three species of birds that caused critical habitat requirements to be applied (Table 4.4) (Refer to Appendix C, Table C.3 for the full assessment).

Table 4.4: Criterion 3 Assessment Outcomes for Significant Biodiversity Values in the EAAAs

Scientific Name	Common Name	IUCN Status	Relevant EAAA	Justification for Critical Habitat Determination
Platalea minor	Black-faced Spoonbill	Endangered	Migratory bird EAAA	64% global population are found in Taiwan ²² of which 0.84% of global population are found within the EAAA. The Black-faced Spoonbill is a trigger species for 11 IBAs within the EAAA. It is therefore likely that more than 1% of the population occurs within the EAAA.
Saundersilarus saundersi	Saunders's Gull	Vulnerable	Migratory bird EAAA	The population estimate of Saunders's Gull in Taiwan is 700 individuals (Cao, Barter, & Wang, 2008), whereas the global population is 14,400 birds. The Saunders's Gull is a trigger species for 8 IBAs within the EAAA. It is therefore likely that more than 1% of the population occurs within the EAAA
Charadrius alexandrinus	Kentish Plover	Least Concern	Migratory bird EAAA	The Kentish Plover is an IBA qualifying species for multiple IBAs within the migratory bird EAAA. This includes the Pohtzi River Estuary IBA, Hsinchu City Coastal Area IBA, Kaomei Wetlands IBA, Dadu Rivermouth Wildlife Refuge IBA, Hanbao Wetlands IBA, Tacheng Wetlands IBA, Aogu Wetlands IBA, Budai Wetlands IBA, Chiku IBA, Sitsao Wildlife Refuge IBA, Yungan IBA and Qieding Wetland IBA. In addition, the Kentish Plover was observed during bird surveys conducted to inform the EIA. In 2014, 5752 Kentish Plovers were observed in Hanbao Wetlands and 1520 Kentish Plovers were observed in Dadu Rivermouth Wildlife Refuge (also known as Dadu River Estuary Wetland). Considering that the global population of Kentish Plovers is 100,000-499,999 mature individuals, it is likely that >1% of global population of Kentish Plovers could be present within this area. Therefore, this species is triggered under C3.
Ciconia boyciana	Oriental Stork	Endangered	Migratory bird EAAA	According to eBird, there was a sighting of 13 individuals at the Zhuoshui River estuary (within the migratory bird EAAA) in 2023. Considering that the number of mature individuals globally are estimated to be 1000-2499 individuals, it is likely that >1% of the global population of oriental storks could be present within this area. This species is therefore triggered under C3.
Thalasseus bernsteini	Chinese Crested Tern	Critically Endangered	Migratory bird EAAA	There is no overlap between the Chinese Crested tern global range with the migratory bird EAAA. However, according to eBird, the species has been spotted several times in 2023 just south of Chiayi county (within the migratory

²² 2023 International Black-Faced Spoonbill Census

Scientific Name	Common Name	Common Name IUCN F Status E		Justification for Critical Habitat Determination
				bird EAAA), numbering between 1-2 individuals each time. As this already constitutes >1% of the global population (30-49 individuals), this species triggers critical habitat under C3.

Source: Mott MacDonald, 2024

4.4.1 Marine fauna and flora

A total of 125 marine fishes, two shark species, 17 crabs, one marine invertebrate, three marine mammals (cetaceans), and four marine turtles are likely to be present in the EAAA and considered to be migratory. Using IBAT spatial data, none of the species listed are found to have at least 1% of their global population within the EAAA at certain stages of their lifecycle.

4.4.2 Migratory birds (including seabirds at sea)

Taking a precautionary approach using spatial data (IBAT, 2022), the percentage overlaps of the global ranges of bird species identified within the EAAA and the EAAA were calculated as follows:

Black-faced Spoonbill: 0.84%

Saunders's Gull: 0.70%Kentish Plover: 0.01%Oriental Stork: 0.05%

Chinese Crested Tern: <0.01% (Table 4.4).

The black-faced spoonbill is listed as Endangered under the IUCN Red List and Near Threatened under the National Red List. It is also listed in Appendix I of the Convention on the Conservation of Migratory Species of Wild Animals (CMS), indicating that it is a threatened migratory species. This species is found in eastern Asia including Taiwan. It feeds on intertidal mudflats and rests at a variety of sites (such as trees, man-made structures, shallow water) around the feeding areas (IUCN, 2023b). According to the 2023 International Black-Faced Spoonbill Census, the global population was recorded at 6603 individuals. This species was recorded along the coast during the baseline surveys of the EIA report.

Saunders's Gull is listed as Vulnerable under the IUCN Red List and Critically Endangered under the National Red List. It is also listed in Appendix I of the Convention on the Conservation of Migratory Species of Wild Animals (CMS), which means it is a threatened migratory species. This species is found in Taiwan, China, Hong Kong, Macao, Korea, Japan, Vietnam and Russia. Its natural habitats are saltmarsh habitats and estuarine tidal flats (IUCN, 2023a). Although this species was not recorded during the baseline surveys of the EIA, it would be appropriate to undertake a precautionary approach considering this species' conservation significance.

The Kentish Plover is listed as Least Concern under the IUCN Red List. Although the global range of the Kentish Plover overlaps with the EAAA by only 0.01%, count surveys conducted in qualifying IBAs of the Kentish Plover show that the area is known to sustain significant concentrations of the global population (Table 4.5). Considering that the global population of Kentish Plovers is 100,000-499,999 mature individuals, it is likely that >1% of global population of Kentish Plovers could be present within this area. In addition, this species was recorded along the coast during the baseline surveys of the EIA report.

The Oriental Stork is listed as Endangered under the IUCN Red List. Although the global range of the Oriental Stork overlaps with the EAAA by only 0.05%, in recent years, the Oriental Stork has been recorded regularly, numbering approximately 1-2 individuals at the Tacheng Wetland

IBA. According to eBird, there was a sighting of 13 individuals at the Zhuoshui River estuary (within the migratory bird EAAA) in 2023 (eBird, 2024a). Considering that the number of mature individuals globally are estimated to be 1000-2499 individuals, it is likely that >1% of the global population of oriental storks could be present within this area.

The Chinese Crested Tern is listed as Critically Endangered under the IUCN Red List. There is no overlap between the Chinese Crested tern global range with the migratory bird EAAA. However, according to eBird, the species has been spotted several times in 2023 just south of Chiayi county (within the migratory bird EAAA), numbering between 1-2 individuals each time (eBird, 2024b). As this already constitutes >1% of the global population given its small population number, this species triggers critical habitat under C3.

Table 4.5: Number of Black-faced Spoonbill, Saunders's Gull, Kentish Plovers and Oriental Storks recorded in IBAs within the migratory birds EAAA

IBAs within migratory birds EAAA	Number of Black-faced Spoonbill	Number of Saunders's Gull	Number of Kentish Plovers	Number of Oriental Storks
Watzuwei Nature Reserve	0	0	0	0
Kuantu	5°	0	0	1*
Dapingding and Hsutsuo Harbour	0	0	0	0
Hsinchu City Coastal Area	15 ^a	2*	750 ^b	0
Kaomei Wetlands	17ª	100 a	2250*	0
Dadu Rivermouth Wildlife Refuge	4 a	3 ^{a, b}	1520ª	0
Hanbao Wetlands	0	20 ^{a, b}	5752 ^b	0
Tacheng Wetlands	0	40 ^{a, b}	5071 b	2ª
Aogu Wetlands	134 ^{a, b}	3 ^a	2000 b	0
Pohtzi River Estuary	0	12 ª	5182*	0
Budai Wetlands	121 ^a	10 ^a	120 b	0
Beimen	228 ^a	2 ^{a, b}	0	0
Chingkunshen	174 ^{a, b}	0	0	0
Chiku	197 ^{a, b}	0	1850 b	0
Sitsao Wildlife Refuge	349 ^{a, b}	0	20000 b	0
Yungan	131 ^{a, b}	0	204 b	0
Kaoping River	18 ^a	0	0	0
Qieding Wetland	285 ^{a, b}	0	398 ^b	0
Fengshan Reservoir	0	0	0	0
Kenting National Park	0	0	0	0

Note: Maximum counts in 2001 - 2014

*Potential IBA trigger species

Source: Important Bird Areas in Taiwan (Second Edition)

4.5 Criterion 4: Highly threatened and/or unique ecosystems

The IUCN Red List of Ecosystems (RLE) categories and criteria are a global standard for how the status of ecosystems is assessed. It is applicable at local, national, regional and global levels, and determines whether ecosystems are Vulnerable, Endangered, or Critically Endangered. This is measured by assessing losses in area, degradation or other major changes

^a Sites which are partially designated as IBAs due to the presence of significant numbers of Saunders's Gull and/or Black-faced Spoonbill and/or Oriental Stork.

^b Sites which are partially designated as IBAs as they are known or thought to hold, on a regular basis, >1% of the biogeographic population of Saunders's Gull and/or Black-faced Spoonbill and/or Oriental Stork.

such as land conversion. There are no IUCN Red List assessed ecosystems in Taiwan²³ and no national level assessments have been conducted using IUCN criteria. The thresholds for C4 cannot therefore be applied to the EAAAs.

4.6 Criterion 5: Key evolutionary processes

Critical habitat can be triggered through the qualitative identification of areas associated with key evolutionary processes. Various project documents and published literature reviewed as part of the assessment presented above highlighted that the marine flora and fauna EAAA (Section 3) is part of the Kuroshio Triangle, the coral ecosystems influenced by an ocean current from the tropical Philippines, subtropical Taiwan and Okinawa, and the high latitudinal coral communities off Shikoku Island, Japan (Chen & Shashank, 2009). Taiwan is a steppingstone situated in the midway corridor of the Kuroshio Triangle and provides connectivity between distant coral ecosystems. There is limited evidence as to the overall importance of Taiwanese reefs in terms of gene flow and climate change adaptation and further research is needed (Chen & Shashank, 2009). On a precautionary approach it is considered that the marine flora and fauna EAAA triggers the thresholds of C5.

4.7 Summary of critical habitat triggers

Critical habitat has been identified for the following criteria within the Terrestrial EAAA, Marine EAAA and the Migratory bird EAAA. Based on the application of the thresholds for C1 to C3, the species listed in Table 4.6 on the basis of regular occurrence.

- C1: Critically Endangered and/or Endangered species
- C2: Endemic and/or restricted range species
- C3: Concentrations of migratory and congregatory species

There is no IUCN Red List assessed ecosystems in Taiwan and no national assessment using IUCN criteria to support the determination of critical habitat in relation to C4 (highly threatened and/or unique ecosystems).

The EAAA for marine flora and fauna can be defined as a critical habitat based on the presence of key evolutionary processes (C5).

Table 4.6: Critical Habitat Assessment (Criteria C1 to C3)

Scientific Name	Common Name	IUCN Status	C1	C2	C3	
Marine fauna and	l fauna					
Sousa chinensis ssp. taiwanesis	Taiwanese Humpback Dolphin	CR	✓	√	-	
Acanthopagrus taiwanensis	Taiwan Picnic Seabream	DD	-	✓	-	
Rhynchobatus immaculatus	Taiwanese Wedgefish	CR	√	✓	-	
Migratory birds						
Platalea minor	Black-faced Spoonbill	EN	√	-	✓	
Saundersilarus saundersi	Saunders's Gull	VU	√	-	✓	
Charadrius alexandrinus	Kentish Plover	LC	-	-	✓	

²³ https://assessments.iucnrle.org/

428576 | 04 | E | | February 2024

-

Scientific Name	Common Name	IUCN Status	C1	C2	C3
Marine fauna and	l fauna				
Ciconia boyciana	Oriental Stork	EN	✓	-	√
Thalasseus bernsteini	Chinese Crested Tern	CR	✓	-	✓

Source: Mott MacDonald, 2023

5 Likely Project impacts and mitigation

5.1 IFC PS6 requirements for developing in critical habitats

According to IFC PS6 2012, in areas of critical habitat, project activities may be implemented provided that all of the following requirements are demonstrated:

- "No other viable alternatives within the region exist for development of the project on modified or natural habitats that are not critical.
- The project does not lead to measurable adverse impacts on those biodiversity values for which the critical habitat was designated, and on the ecological processes supporting those biodiversity values
- The project does not lead to a net reduction in the global and/or national/regional population of any Critically Endangered or Endangered species over a reasonable period of time; and
- A robust, appropriately designed, and long-term biodiversity monitoring and evaluation program is integrated into the client's management program."

Where it can be demonstrated that the requirements defined above can be met by the project company, "the project's mitigation strategy will be described in a Biodiversity Action Plan and will be designed to achieve net gains of those biodiversity values for which the critical habitat was designated".

5.2 Impact significance definitions

With reference to the aforementioned Project requirements, the following subsections build on the biodiversity impact assessment which was conducted as part of the local EIA with a focus on the Project impacts on those biodiversity values for which the critical habitat was designated (see Section 4). Mitigation and monitoring measures proposed as part of the local EIA and Coastal Zone Management Assessment (CZMA) had been approved by the EPA, are in line with good international industry practice (GIIP) and are common across projects of similar nature across the globe, hence are deemed reasonably adequate. Mitigation and monitoring measures are evaluated in order to determine the residual Project impacts in the following section.

The definitions of impact significance used in this assessment are aligned with the requirements of IFC PS6 (Table 5.1)

Table 5.1: Impact significance definitions

Definition of impact significance
 A measurable adverse impact on those biodiversity values for which the critical habitat was designated and on the ecological processes supporting those biodiversity values.
 A net reduction in the global and/or national/regional population of any Critically Endangered or Endangered species over a reasonable period of time
 No measurable impact on those biodiversity values for which the critical habitat was designated, and on the ecological processes supporting those biodiversity values
No adverse impact on those biodiversity values for which the critical habitat was designated, and on the ecological processes supporting those biodiversity values

Source: Mott MacDonald, 2023

5.3 Assessment of Project impacts on critical habitat

The impact of the Project from construction and operation is considered below in relation to the biodiversity values for which critical habitat has been designated. Decommissioning is considered to be the reverse process of construction where the magnitude of the impacts is similar. In the assessment below, the impacts of construction are considered to be the same for decommissioning.

The ecological mitigation for this project is included in the local EIA, environmental survey report and Coastal Zone Management Assessment (CZMA). Although the Project is unlikely to have significant or measurable impacts on the species that trigger Critical Habitat (see Section 4), mitigation is still required to comply with IFC PS6 and to follow good international industry practice (GIIP).

The Project will implement the mitigation hierarchy (avoid, minimise, restore and offset) as part of the EIA and associated plans. It is likely that standard and tested measures can be identified and implemented to achieve no net loss for Natural Habitat and net gain for Critical Habitat (as required under IFC PS6).

5.3.1 Marine flora and fauna

The Project impacts on the marine fauna and flora for which critical habitat was designated (ie two species; Taiwan Picnic Seabream, Taiwanese Humpback Dolphin and Taiwanese wedgefish), as well as the residual impacts after consideration of the proposed mitigation measures, are summarised in Table 5.2 below.

Most residual impacts of the Project on the marine fauna and flora (especially marine mammals) for which critical habitat was designated are deemed adverse not significant. The Project will need to describe in full its marine mammal mitigation strategy in a BAP. This strategy will be designed to achieve net gains of those biodiversity values for which the critical habitat was designated.

Table 5.2: Project impacts and mitigation measures for marine fauna and flora

Project impact	Impact duration	Impact significance	Mitigation and monitoring measures	Residual impact significance
Construction phase				
Habitat loss Footprint of WTGs foundations underwater will result in the loss of benthic habitats.	Permanent	Adverse not significant The construction of offshore WTGs and submarine cables will avoid reefs and take up a small footprint offshore	None proposed	Adverse not significant The total Project's seabed footprint is approximately 0.0003% (0.37km²) of the marine environment available within the EAAA.
Habitat change and loss	Temporary	Adverse significant	Project design	Adverse not significant
Laying and burying of submarine cables will result in loss of habitat within the nearshore environment,	Approximately 4km of the submarine cable will overlap with the MWH.	 Scour protection stone (海底防掏刷保護工塊石) used to protect the foundation of the WTG will result in a beneficial reef effect 	Mitigation measures are proposed to avoid intertidal habitats and minimise the total and cumulative	
which is within the proposed Taiwanese Humpback Dolphin MWH		 The submarine cable route from the WTG to landfall will take the shortest distance feasible. 	subtidal habitat footprint and recovery time. The total area affected is not considered to be a	
		 The Project footprint avoids the Protected Reef Areas, Artificial Reef Areas, and Marine Protected Areas (including Fisheries Resources Conservation Areas). 	significant proportion of the total habitat available.	
			Construction method/procedures	
			 Sequential laying of submarine cables will be conducted in sections to allow time for the marine environment to return to its original stage before commencing with each new section. 	
			 Use of HDD for cable laying in the intertidal area to minimise impact to the natural coast. 	
			Construction monitoring	
			Intertidal surveys will be conducted once every season.	
Underwater noise	Temporary	Adverse significant	Construction method/procedures	Adverse not significant
Offshore trenching, dredging, filling and piling activities and the use of construction vessels would generate underwater noise and sound pressure which can impact			 A "stop work" warning zone of 750m and pre-warning zone of 750-1500m radius from pile will be established and maintained during pile driving, with the deployment of at least three qualified Taiwan cetacean observers (TCOs) (including at least one member from local ecological group) 	"Jacket" piling and noise reduction mitigation techniques are expected to reduce piling sound pressure level to SEL 160dB at 750m from the piling location.

Project impact	Impact duration	Impact significance	Mitigation and monitoring measures	Residual impact significance
marine fauna (especially marine mammals) in the following ways:			on board conducting visual searches at four different directions of the warning zone and pre-warning zone.	Measures are also in place to monitor underwater noise levels
Temporary/ permanent hearing loss Behavioural change / reactions, eg temporary loss of feeding / breeding habitats resulting in habitat displacement Interference with communication between individuals due to masking effects (ie in terms of audibility and frequency).			 Continuous acoustic and visual cetacean monitoring will be conducted during piling to monitor cetacean activity as well as monitor sound exposure levels to ensure sound levels do not exceed 160dB [(dB) re. 1µPa2s]4. A stop work notice will be implemented when marine mammals enter the warning zone (ie 750m radius from piling location). Pile driving works will only recommence 30 minutes after ensuring no cetacean activity within the warning zone. No start of new piling activity during the period of 1 hour before sunset until before sunrise. All record of pile driving works must be with date and time, and the recording must remain for at least five years. "Jacket" piling and noise reduction mitigation techniques will be used during piling works to minimise underwater noise. Soft start (ramp-up) piling method for at least 30 minutes will be used. Offshore construction activities will be coordinated between the windfarms of the Project Company to ensure pile driving of only one WTG will be conducted at any one time. 	so that adaptive management strategies can be employed if required.
			 Construction monitoring Four underwater microphones will be deployed 750m away from each WTG piling location during piling works to monitor any cetacean presence. 	
			 Cetacean monitoring will be conducted as boat survey with at least 20 times per year to monitor the cetacean activity and understand the impact significance. 	
			 Fish and benthos surveys will be conducted once every season to understand the impact significance. 	
Vessel strikes	Temporary	Adverse significant	Construction method/procedures	Adverse not significant
Use of construction vessels may increase potential collision risks				Limitation of vessel speeds to 6 knots, proper design of navigation

Project impact	Impact duration	Impact significance	Mitigation and monitoring measures	Residual impact significance
with marine mammals leading to injury or death. In addition, marine species which are unable to swim, or crawl would be less able to escape collision from vessels, increasing risks of injury or death.			 Vessel speeds will be limited to a maximum of 6 knots within 1.5km from the proposed Taiwanese Humpback Dolphin MWH. Construction vessels will avoid entering the Dolphin hot spots during their peak activity periods. The navigation route will be designed to avoid sensitive areas. Construction monitoring Four monitoring stations will be set up 750m away from each WTG pilling location during pilling works to monitor marine mammal activity as well as sound exposure levels. 	routes and minimising transit routes are expected to reduce the risk of collisions with marine mammals. Measures are also in place to monitor the presence of marine mammals during construction
Decreased water quality Piling works and laying of submarine cables will result in an increase of suspended solids, and as such increased turbidity levels in the water column. This will adversely affect water quality, thereby indirectly impacting the marine organisms. However, concentration of the suspended solids will not be high, and suspension will be of a short duration.	Temporary	Adverse not significant As presented in the local EIA, baseline levels of suspended solids (SS) for marine water quality were found to range from 2.9 to 10.3mg/L. Piling works and laying of submarine cables are conservatively estimated to increase suspended solid (SS) levels by 3.3mg/L and 4.0mg/L at 500m from the construction area respectively for approximately 14 days	 Construction method/procedures Sequential laying of submarine cables will be conducted in sections to allow time for the marine environment to return to its original stage before commencing with each new section. Silt screens will be deployed around the intertidal area during the laying of submarine cables to minimize the spread of suspended sediments while preventing the access of marine organisms into the construction boundary. Offshore construction activities will be coordinated between the windfarms of the Project Company to ensure no concurrent piling driving of adjacent WTGs will be conducted. Wastewater and excavated material will not be discharged to the intertidal zone. Wastewater will be collected on-site and disposed of by a licensed third-party water waste disposal company. Construction monitoring Environmental monitoring of sea water quality will be carried out during offshore works (ie WTG foundation, and submarine cable laying). At least 12 monitoring stations around the Project's offshore WTG footprint will be set up quarterly. 	Adverse not significant Increase in turbidity levels are expected to be minimized with the implementation of good practice construction procedures In any event, increased suspended sediment levels are likely to fall within natural variations due to waves and tides for shallow water sites (Cooper et al., 2008).

Project impact	Impact duration	Impact significance	Mitigation and monitoring measures	Residual impact significance
			 One underwater photography (at location prescribed in the local EIA) will be conducted once before construction and after each completion of pile driving during construction. 	
Physical processes from the	Temporary	Adverse not	Construction monitoring	Adverse not significant
presence of new structures The presence of new subsurface structures may affect local water movements which may in turn influence sediment transport and behaviour of some aquatic species.		significant While water currents may play a significant role in the dispersal of pelagic marine larvae (Wolanski & Kingsford, 2014) the direct impact on larger marine mammals are expected to be insignificant.	 Four underwater microphones will be deployed 750m way from each WTG piling location during piling works to monitor any cetacean presence. Four monitoring stations will be set up 750m away from each WTG pilling location during piling works to monitor marine mammal activity as well as sound exposure levels. One underwater photography (at location prescribed in the local EIA) will be conducted once before construction and after each completion of pile driving during construction. 	Measures are in place to monitor marine mammal activity during construction so that adaptive management strategies can be employed if required.
Accidental pollution events/	Temporary	Adverse significant	Construction method/procedures	Adverse not significant
contaminant release Pollutants may be unintentionally released into the environment as a result accidents or natural disasters. Operation phase			 Wastewater and excavated material will not be discharged to the intertidal zone. Wastewater will be collected on-site and disposed of licensed third-party water waste disposal company. Silt screens which will be deployed around the intertidal area duringlaying of submarine cables to minimize the spread of suspended sediments may also help to control the spread of other pollutants in the event of an accidental release. An emergency preparedness and response plan (EPRP) with overall procedure outline, communication channels and general team structure will be developed to guide the Project Company in the event of an emergency (eg vessel collision, fires and natural disasters). Construction monitoring Environmental monitoring of sea water quality will be carried out during offshore works (ie WTG foundation, and submarine cable laying). 	The EPRP will have to be developed with Project specific details. Emergency preparedness drills will have to be conducted to ensure that the Project team is trained to reactin the event of an emergency. Equipment to handle accidental pollution events (eg spill response kit) will also need to be provided as part of the EPRP.

Project impact	Impact duration	Impact significance	Mitigation and monitoring measures	Residual impact significance
Underwater noise Operational wind turbines will generate a constant, low, basal level of underwater noise which may affect the behaviour of marine fauna.	Permanent	Adverse not significant	Operational monitoring Two underwater microphones will be deployed quarterly. 20 visual survey trips will be conducted each year to monitor the cetacean activity and understand the impact significance. Fish and benthos surveys will be conducted once every season to understand the impact significance.	Adverse not significant Measures are in place to monitor any potential underwater noise impacts to marine fauna and enable adaptive management strategies if required.
Vessel strikes Use of maintenance vessels may increase potential collision risks with marine mammals leading to injury or death. In addition, marine species which are unable to swim, or crawl would be less able to escape collision from vessels, increasing risks of injury or death.	Temporary	Adverse not significant	No specific measures on reducing vessel collision with marine mammals have been proposed. In order to reduce the impact, it is recommended that project vessels will be sourced and based from the nearest port to minimize transit routes.	Adverse not significant If recommendations for mitigation are applied, then the impact would be considered not significant.
Electromagnetic field (EMF) Electric currents in the inter-array submarine cables and submarine cables connecting the WTGs to the cable landing point may induce electromagnetic fields, influencing the behaviour of marine ecology.	Permanent	Adverse not significant	Operational monitoring 20 visual survey trips will be conducted each year to monitor the cetacean activity and understand the impact significance.	Adverse not significant There have been no conclusive assessments to date to show that EMF affects marine fishes, and it is unlikely that EMF would affect larger marine mammals. Measures are in place to monitor marine mammal activity during operation so that adaptive management strategies can be employed if required.
Barrier effect The presence of marine structure may initiate avoidance behaviour and result in marine mammals having to swim around the WTG area.	Permanent	Adverse not significant The Project's offshore WTG footprints have been located at least 30km outside the proposed Taiwanese Humpback Dolphin	None proposed	Adverse not significant The total footprint of the WTG bases is approximately 0.0003% of the marine environment available within the EAAA

Project impact	Impact duration	Impact significance	Mitigation and monitoring measures	Residual impact significance
		MWH. The added distance that marine mammals have to swim around the wind farm array and adjacent projects is relatively small compared to the total distance travelled by marine mammals.		
Accidental pollution events/	Permanent	Adverse not	No specific measures have been proposed.	No adverse impact
contaminant release		significant	It is recommended that:	Impacts to sea water quality is
Pollutants may be unintentionally released into the environment as a result accidents or natural disasters.			 Waste generated (if any) will not be discharged to the sea. Waste will be collected on-site and disposed of by a licensed third-party water waste disposal company. 	envisaged to be minor or negligible during operations of a offshore wind farm due to the nature of the development.
				The EPRP will have to be updated with Project specific details (eg names of the EPRP team), and emergency preparedness drills will have to be conducted to ensure that the Project team is trained to react in the event of an emergency. Equipment to handle accidental pollution events (eg spill response kit) will also need to be provided as part of the EPRP.
Reef effect	Permanent	No adverse impact	Operational monitoring	No adverse impact
The presence of turbine foundations and rock armour in marine waters will result in the development of a reef community. This includes an increase of reef-dwelling fishes surrounding the Project.		The effects of the development artificial reefs is not considered likely to have a significant adverse effect because the development would represent a positive contribution to	Underwater photography will be conducted at two WTGs once per season for three years to observe fish cluster effect at the bottom of the WTGs.	The development of artificial reefs is considered to represent a positive contribution to biodiversity and ecosystem function.

Project impact	Impact duration	Impact significance	Mitigation and monitoring measures	Residual impact significance
		biodiversity and ecosystem function		

Source: CZMA, 2019; Local EIA, 2018; Mott MacDonald, 2023

5.3.2 Migratory birds (including seabirds at sea)

Critical habitat is designated for five migratory birds and seabirds at sea (ie Black-faced Spoonbill, Saunders's Gull, Kentish Plover, Oriental Stork and Chinese Crested Tern) are likely to be present within the EAAA and the Project's area of influence.

Project impacts to these migratory birds, prior to and after the implementation of the proposed mitigation measures, are summarised in Table 5.3 below.

All of the residual impacts of the Project on the migratory birds and seabirds at sea for which critical habitat was designated are considered as adverse not significant. As described above, the project design itself will implement various WTG design considerations to minimize the risk of bird collisions.

Table 5.3: Impacts and mitigation measures for migratory birds and seabirds at sea

²⁴ Based on a worst case scenario from the bird collision modelling which assumes an individual WTG capacity of 8.0MW and 98% avoidance rate of birds.

Project impact	Impact duration	Impact significance	Mitigation and monitoring measures	Residual impact significance
			 Surveillance devices (ie thermal imaging, acoustic microphone, radar) will be installed within the windfarm to allow continuous monitoring of bird activities. 	
			 Radar survey will be conducted to monitor bird migratory flightpaths. 	
			 Visual surveys will be conducted monthly between March and November and once between December and February throughout operation in the vicinity of Project's offshore WTG footprint 	
Barrier effect	Permanent	Adverse not	Project design	Adverse not significant
The presence of WTG may initiate avoidance behaviour and result in birds having to fly around the array area.	fly around the wind array and adjacen projects is relative small compared to total distance flow	The added distance to fly around the wind farm	 WTG placement will be designed to ensure sufficient distance between WTGs to allow for birds flying through the Project's offshore WTG footprint. 	Project design and monitoring are in place to minimise avoidance behaviour and the distance
		array and adjacent projects is relatively small compared to the total distance flown by	 Eight "flight corridor" of at least 2 km wide within the Project's offshore WTG footprint and nearby offshore WTG footprint from other projects will be set aside for birds passing through. 	required for birds to fly around the array area.
		migratory birds and seabirds at sea. Night	Operation phase monitoring	
	conducted a baseline stu the EIA sug there would	radar surveys were conducted as part of the baseline studies, and	 Surveillance devices (ie thermal imaging, acoustic microphone, radar) will be installed within the windfarm to allow continuous monitoring of bird activities. 	
		the EIA suggested that there would be minimal	 Radar survey will be conducted to monitor bird migratory flightpaths. 	
		impact to the flight path of migratory birds	 Visual surveys will be conducted monthly between March and November and once between December and February throughout operation in the vicinity of Project's offshore WTG footprint 	

Source: CZMA, 2019; Local EIA, 2018; Mott MacDonald, 2023

5.3.3 Terrestrial fauna and flora

A total of 18 species were found to be restricted-range but do not trigger thresholds of criterion C2 (as discussed in Section 4.3.2).

Project impacts to terrestrial fauna and flora, including the residual impacts after consideration of the proposed mitigation measures, are summarised in Table 5.4 below.

Impact to reptile and amphibian during construction phase may be significantly minimised with the implementation of the proposed measures described below. Additional measures such as clear demarcation of work areas and progressive construction works are also recommended to reduce disturbance to species.

Similar to reptiles and amphibians, vegetation clearance during the construction phase is expected to have a temporary impact on all terrestrial animals. The movement of construction vehicles may also cause disturbance to animals in the vicinity. No significant impacts on terrestrial fauna and flora is expected during the operational phase of the Project. Mitigation measures proposed for the reptiles and amphibians are also applicable to the mammals, ie demarcation of work areas, progressive construction works, use of low-noise construction machinery, training of Project staff and contractors on prohibition of capture, disturb or abuse of wildlife. Project impacts to bats are likely to be limited to impacts related to the removal of trees that are potential roost sites. Impacts can be avoided and minimised through the implementation of the aforementioned mitigation measures. It is expected that invertebrate density diminishes with distance from the land and at approximately 50km from the coast, it is not anticipated that the Project will have a significant collision impact on foraging bats. There is limited evidence of bats foraging at sea and these are limited to bats on migration rather than from central place foragers (Bach, et al., 2022; Ahlen, Baagoe, & Bach, 2009). It is therefore expected that the Project will not have a significant impact on bats in coastal or marine waters.

Onshore activities of the Project may have limited impact considering that the onshore components of the Project is located on a reclaimed land that is largely separated from the main island of Taiwan where most terrestrial bird species are not likely to occur as a result of poor connectivity with preferred habitat (temperate forests, bamboo forests and dense shrubland/grassland).

Vegetation clearance during the construction phase is expected to have a temporary impact on all terrestrial animals. The movement of construction vehicles may also cause disturbance to animals in the vicinity. No significant impacts on terrestrial animals is expected during the operational phase of the Project. Mitigations measures proposed for the reptiles and amphibians are also applicable to terrestrial birds, ie demarcation of work areas, progressive construction works, use of low-noise construction machinery, training of Project staff and contractors on prohibition of capture, disturb or abuse of wildlife.

Table 5.4: Impacts and mitigation measures for terrestrial fauna

Project impact	Impact duration	Impact significance	Mitigation and monitoring measures	Residual impact significance
Construction phase				
Habitat loss and disturbance Some vegetation clearance is expected during the construction of onshore Project components (ie land cables and sub-station)	Permanent	Adverse not significant The total length of the land cable is estimated at maximum 8km. The substation is planned to have a footprint of 23,800m ² .	Project design Before the construction of substation and cables, comprehensive planning and control on land are needed to avoid extensive vegetation removal works. Construction method/procedures Low-noise construction machinery will be used to reduce disturbances to wildlife. Training will be conducted for Project staff and contractors on habitats and enforcement of no poaching of wildlife.	No adverse impact Project components will avoid unnecessary clearance of vegetation to minimize potential impacts to terrestrial fauna. Measures are also in place to reduce disturbances to terrestrial fauna
Accidental pollution events/	Temporary	Adverse not significant	Construction method/procedures	No adverse impact
Pollutants may be accidentally released into the environment as a result of accidents or natural disasters.		Accidental release of pollutants has the potential to affect the terrestrial habitat and may be difficult to remediate depending on the extent of pollution.	 Wastewater and excavated material will not be discharged to the environment. Wastewater will be collected on-site and disposed of by a licensed third-party water waste disposal company. An emergency preparedness and response plan (EPRP) with overall procedure outline, communication channels and general team structure is in place to guide the Project Company in the event of an emergency (eg fires and natural disasters). Construction monitoring Environmental monitoring of sea water quality will be carried out during offshore works (ie WTG foundation, and submarine cable laying) 	 Monitoring is in place to identify potential pollution/contaminant release The EPRP will have to be updated with Project specific details (eg names of the EPRF team), and emergency preparedness drills will have to be conducted to ensure that the Project team is trained to react in the event of an emergency. Equipment to handle accidental pollution events (eg spill response kit) will also need to be provided as part of the EPRP.
Road traffic collisions Use of construction vehicles may result in collisions with terrestrial fauna and lead to injury or death	Temporary	Adverse not significant Construction vehicle fleet is estimated to have a traffic flow of 265PCU (one-way) per hour. The local EIA	Monitoring Monitoring will be conducted quarterly throughout construction around the terrestrial electrical distribution system (ie substations, land cables and their surroundings).	No adverse impact Limitation of vehicle speeds is expecte to reduce the risk of collisions with terrestrial fauna. Measures are also on place to monitor the presence of terrestrial

Project impact	Impact duration	Impact significance	Mitigation and monitoring measures	Residual impact significance
		assessed that there wil be minimal impacts to terrestrial animals in terms of roadkill.		fauna during construction and avoid any collisions.
Operation phase				
Road traffic collisions Use of maintenance vehicles may result in collisions with terrestrial fauna and lead to injury or death.	Temporary	Adverse not significant The number of vehicles required for operation maintenance is not expected to be significant	None proposed.	No adverse impact As described under construction phase, limitation of vehicle speeds expected to reduce the risk of collisions with terrestrial fauna.
Accidental pollution events/contaminant release Pollutatns may be accidentally released into the environment as a result of accidents or natural disasters.	Permanent	Adverse not significant Impact to terrestrial environment is envisaged to be minor or negligible during operations of a offshore wind farm due to the nature of the development.	 Operation method/procedures Waste generated (if any) will not be discharged to the environment. Wastewater will be collected on-site and disposed of by a licensed third-party water waste disposal company. An emergency preparedness and response plan (EPRP) with overall procedure outline, communication channels and general team structure is in place to guide the Project Company in the event of an emergency (eg fires and natural disasters). 	No adverse Impact The EPRP will have to be updated with Project specific details (eg names og the EPRP team), and emergency preparedness drills will have to be conducted to ensure that the Project team is trained to react in the event of an emergency. Equipment to handle accidental pollution events (eg spill response kit) will also need to be provided as part of the EPRP.

5.4 Highly threatened and/or unique ecosystems

It is considered that the EAAAs are not critical habitat for highly threatened and/or unique ecosystems.

5.5 Key evolutionary processes

It was identified that the marine flora and fauna EAAA is critical habitat for key evolutionary processes in relation to coral reef ecosystems. The mitigation presented in Section 5.3.1 includes the relevant mitigation measures to avoid and minimize adverse impacts on coral reefs. Given the large spatial scale at which the ocean current operates within the Kuroshio Triangle it is not expected that the Project will influence the movement of genes or impede climate change adaption because the Project will not interfere with the main Kuroshio current located off the Pacific east coast of Taiwan and will likely have little measurable influence on the Kuroshio Branch current moving through the Taiwan Strait.

6 Ecosystem services assessment

IFC PS 6 defines ecosystem services as "the benefits that people, including businesses, obtain from ecosystems", which accords with the definition provided by the Millennium Ecosystem Assessment (MEA). While there is no single system for categorising ecosystem services, the MEA framework is widely accepted and as acknowledged in IFC PS 6 (paragraph 2), provides a useful starting point.

The MEA identifies four broad categories of ecosystem services as follows:

- Provisioning services are the goods or products obtained from ecosystems, such as food, timber, medicines, fibre, and freshwater
- Regulating services are the benefits obtained from an ecosystem's control of natural processes, such as climate regulation, disease control, erosion prevention, water flow regulation, and protection from natural hazards
- Cultural services are the nonmaterial benefits obtained from ecosystems, such as recreation, spiritual values, and aesthetic enjoyment
- Supporting services are the natural processes such as soil formation, nutrient cycling and primary productivity that maintain other ecosystem services

6.1 Ecosystems in the Project Area

As described in the EIA, the affected terrestrial area of the project was originally an intertidal zone mud flat, however, since 1970, this has been reclaimed and transformed into the Changhua Binhai Industrial Park (Unitech, 2018a). Within the EIA terrestrial study area, no natural forest or secondary forest was found. Some natural grass was found on the sandhills near Xianxi Dumpling Corner. Man-made coastal forest was planted along the coast, however, most have been damaged by the wind. Some roadside vegetation was also identified but were mostly composed of weeds. The area is pre-dominantly occupied by man-made structures, and hence, considered a modified habitat. The affected marine area of the project is open water habitat which is considered a natural habitat. Section 3.3 above describes the habitats that are found within the terrestrial, migratory birds and marine EAAA.

6.2 Key Project impacts likely to affect ecosystem services

The construction of offshore components such as the wind turbine foundations and transmission lines are likely to affect the existing marine habitats present, and in turn drive ecosystem change. This has the potential to lead to direct and indirect impacts on ecosystem services for communities reliant on marine resources.

The major potential impacts from the construction of the offshore components include:

- Waterborne acoustic disturbances and vibrations from underwater construction activities such as piling works
- Increased sediment dispersal from the underwater construction works including the laying and burying of the transmission cable
- Increased shipping traffic for the transportation of materials and construction labour
- Limitations on access to fisheries due to the Project exclusion boundaries set up around working areas

During the operational phase, Project activities are likely to introduce new drivers of ecosystem change in addition to ongoing impacts from drivers that have been brought about during the

construction phase as described above. The major potential impacts from the operation of the wind farm include:

- Waterborne acoustic disturbances and vibrations from operation of the turbines
- Underwater electromagnetic fields from the underwater transmission cables
- Limitations on access to vessels (ie fisher folks) as established around the operating turbines
- Bird collision with wind turbine blades
- New biodiversity habitat creation/gain from wind turbine bases

6.3 Ecosystem services present in the area

Based on the existing ecosystems present in the area and the key impacts identified above, a list of ecosystem services that are present within the Project area has been identified in Table 6.1 below. The importance of the ecosystem services to the local communities are highlighted and the likely impact of the Project on each ecosystem services are described. Mitigation measures were identified where possible; however, most impacts have been addressed through mitigation measures from other plans, especially those related to biodiversity, hydrology and communities and references to those plans have been added into Table 6.1 below where relevant.

Table 6.1: Ecosystem services present and likely impacts due to the Project Service Phase Importance of the ecosystem services and likely impact to the Impact summary Mitigation measures ecosystem services due to the Project **Provisioning services** Food: Fisheries catch Construction Fishing is a livelihood activity for locals within the Changhua County. The fishing The Project is expected to result in Refer to relevant assessment and ground under the Changhua County Exclusive Fishing Right does not overlap temporary loss of the marine open water mitigation measures in the cumulative with the offshore windfarm site of this Project. The area of the Changhua habitat. However, as this is considered a impact assessment and livelihood Northern Common Corridor for submarine cable installation overlaps with the short-term loss it is unlikely to significant restoration plan exclusive designated fishing rights area (ie of Changhua Fishermen residual impact the provisioning of this Association), but this will only be limited to short periods within the construction ecosystem service. phase during the construction of cable trenches and laying of submarine cables. The impact is considered short term and localised as the construction activities will be conducted in sections (ie no more than 200m) and the area will be reinstated. Increased marine traffic, underwater noise from pile driving and increased in sediment dispersal may cause disturbance to fish habitats and subsequent displacement of fish and interference with spawning activities, which may result in shift of productive fishing grounds and affect the livelihood of fishermen in the short term. Operation During the operation phase of the Project, loss in fisheries resources or fish No adverse impact on marine open ground is not expected as the WTG locations have avoided the Exclusive water habitat is identified during the Fishing Right area, Protected Reef Areas and Artificial Reed Areas. The WTGs operation phase of the Project and is are located at an estimated 50km from shore, which is outside the operating therefore unlikely to significantly impact range of the fishing vessels registered with Changhua Fishermen Association. the provisioning of this ecosystem Where there are fishing vessels that could possibly operate at such offshore service. distance (ie approximately 50km from coast), this would imply that the vessel would have correspondingly a very large operating range. The area of the fishing exclusion zone established around the operating WTGs would thus become a very minimal portion of the vessel's range. The foundations of the WTGs can serve the function as artificial reefs, providing substratum for colonisation of marine fauna. Regulating services Regulation of local, Construction Coastal forest and seabeds can act as sources of carbon storage which can The Project is expected to only result in Refer to mitigation measures in the EIA regional and/or global reduce the amount of atmospheric carbon. The laying of submarine cables temporary disturbance to coastal forest climate requires construction of cable trenches in seabeds which may release stored and wetland habitat and is therefore carbon in the process. Laying of the cable on land to the grid may cause unlikely to significantly impact the accidental damage to coastal vegetation which can also release stored carbon. regulating service of this ecosystem. However, a common corridor for submarine cable installation has been

Service	Phase	Importance of the ecosystem services and likely impact to the ecosystem services due to the Project	Impact summary	Mitigation measures
		identified which can minimise disturbance and carbon release. The proposed alignment of the onshore cables is not expected to remove large amount of coastal vegetation, and any removal is likely to be accidental. Affected areas will also be reinstated.		
Regulation of natural hazards	Construction	Coastal forest can provide protection of the coasts against natural hazards, protecting communities from severe wind, storms and floods. However, it is expected that there will be minimal loss of coastal forest due to the laying of the cable on land to the grid. Affected areas will also be reinstated.	The Project is expected to only result in temporary disturbance to coastal forest and is therefore unlikely to significantly impact the regulating service of this ecosystem.	Refer to mitigation measures in the EIA
Cultural services				
Aesthetic enjoyment	Construction/ operation	Construction machinery/ WTG structure will obstruct the natural landscape view along the coast of Changhua County, which the communities use for aesthetic purposes such as viewing sunsets/sunrise and enjoying the sea breeze and waves. Construction machinery are temporary and will be demobilised once construction is completed. Positioning of machinery and storage of construction materials need to take into consideration the impact on landscape and will be neatly placed. As assessed by the EIA, during the operation stage, the WTGs are far from the coast (ie approximately 50km) for the human eye to see and is of very limited visibility even during good weather.	The Project is expected to only result in temporary disturbance to the natural landscape during construction and has no significant adverse impact on landscape during operation. Hence, it is unlikely to significantly impact the cultural service that are provided by this area.	EIA.
Recreational value	Construction/ operation	The Project site is located near to the Dadu Wildlife Sanctuary which is used especially during peak migratory season for birds watching. As mentioned above, the windfarm are of limited visibility from the coast. The construction/operation of the windfarm is unlikely to result in any significant changes to the recreational value (ie bird watching) in the wildlife sanctuary.	No adverse impact on the wildlife sanctuary is identified during the operation phase of the Project and is therefore unlikely to significantly impact the cultural services that are provided by this area.	Not applicable.
Supporting services		Supporting services are services that are necessary for the production of other e primary productivity. These have not been assessed separately as they have been support.		

Page 64 of 101

Based on the assessment above, no adverse significant impact on ecosystem services have been observed. As such, mitigation measures from existing plans are deemed as sufficient to mitigate the impacts on ecosystem services due to the Project. While there are no significant impacts that have been identified, the Project should aim to avoid causing adverse impacts to ecosystem services throughout the Project duration.

7 Recommendations

7.1 On-site restoration

Habitats affected temporarily by construction should be restored to their status before the Project, as much as possible. If appropriate, plans or measures for habitat removal and restoration should be produced, before the start of construction. These plans or measures will set out the minimum requirements in relation to the clearance and restoration of natural habitats (if any). Subsequently, these measures will form part of Construction Environmental and Social Management Plan (CESMP). The plan may include the following practices, as required:

- Manage vegetation removal within the project footprint
- · Restore on-site temporary habitat loss

7.2 Offsetting and other forms of compensation

Biodiversity offset will be required to ensure overall net gain of Critical Habitat and no net loss for Natural Habitat, in line with IFC PS6. The guidance published by the Business and Biodiversity Offsets Programme (http://bbop.forest-trends.org/pages/guidelines) will be used to guide the biodiversity offset design steps.

There are various forms of biodiversity offset possible such as habitat compensation, stopping biodiversity degradation and loss in designated sites and 'like-for-like or better' habitat basis. However, the applicability, practicality and feasible of these options will have to be appropriate for a specific development and its associated biodiversity values. Additional conservation measures are also considered, and these can include provision of support to the conservation of biodiversity in the local area, or biodiversity awareness raising programme for the local population. It is recognised that these measures are very difficult to quantify to prove the no net loss or net gain. Offsetting recommendations are not presented in this report, instead, a project-specific Biodiversity Action Plan (BAP) containing offset options and additional conservation actions has been produced to show how the Project will achieve no net loss of natural habitats and net gain for critical habitat features.

7.3 Biodiversity management and action plans

Given that the Project is located in Critical Habitat (see Section 4), and irrespective of project impacts, a project-specific BAP has been developed. The aim of the BAP is to demonstrate net gain in Critical Habitats and no net loss in Natural Habitat, as required by IFC PS6.

It is advised that the BAP includes both onsite mitigation during construction and long-term conservation actions during project operation. The BAP uses the mitigation hierarchy and includes objectives, targets and indicators, responsibilities, programme, reporting and monitoring requirements. The scope of the BAP is commensurate with the biodiversity risks and impacts of the Project, as described in this CH.

The BAP is prepared using international guidance and good practice (IPIECA, 2005; IFC, 2019). The BAP includes the following aspects:

- Rationale and scope of the BAP: provide justification and state the aim and objectives of the BAP.
- Legal, regulatory, permitting and third-party requirements: summary of international biodiversity and nature conservation conventions and policies that apply to the Project and

which have been signed by Taiwan; relevant national legislation and policy; permitting requirements; ESMS requirements; lenders' requirements etc.

- Biodiversity baseline: provide updated summary of the biodiversity baseline in the Project area of influence.
- Current biodiversity threats and project impacts: summarise the current external threats sensitive habitats and species of conservation importance.
- Biodiversity priorities: include the species and ecosystems that trigger Critical Habitat, together with other species threatened globally/nationally, protected nationally, endemic/restricted range etc.
- BAP actions: identify and describe conservation actions for the BAP priorities to ensure the systematic implementation of the mitigation hierarchy; include targets, indicators, timescale and responsibilities for each action.
- BAP implementation: include a clear programme and responsibilities for the BAP implementation together with any training requirements.
- Monitoring, evaluation and improvement: include provisions for the objectives, actions and targets to be periodically reviewed; periodic inspection/monitoring of the biodiversity mitigation and monitoring during all project phases; actions to be taken (and by whom) if inspection/monitoring results show that the practices do not meet applicable requirements.
- Reporting, communication and verification of BAP performance: to verify the outcomes and progress of the BAP implementation, internal and external reporting should be specified.

The BAP actions provides detailed information on the measures listed in Section 6.1 above, as a minimum. The actions is grouped by the steps of the mitigation hierarchy. The BAP is considered the most up-to-date project design, ESMS documents and implementation. Stakeholder consultation is an integral component in the formulation of a BAP. It is essential to engage with stakeholders to gather opinions on the biodiversity baseline, project impacts, conservation priorities and implementation of actions.

A Biodiversity Monitoring and Evaluation Programme (BMEP), comprising a long-term biodiversity monitoring and evaluation programme as required under Paragraph 17 of IFC PS6, is also incorporated within the BAP or prepared separately. The BAP aims to be completed two months before the start of construction.

8 Conclusion

The CHA determined that the Project is located in critical habitat for the following biodiversity values:

- Criterion 1 (C1) (a), (b) and (c): the presence of critically endangered, endangered and vulnerable (a global range overlapping with >0.1% of the EAAAs) species, namely:
- Taiwanese Humpback Dolphin (Sousa chinensis ssp. taiwanensis) (C1a)
- Black-faced Spoonbill (Platalea minor) (C1a)
- Oriental Stork (Ciconia boyciana) (C1a and C1c)
- Chinese Crested Tern (Thalasseus bernsteini) (C1a and C1c)
- Taiwanese Wedgefish (Rhynchobatus immaculatus) (C1a)
- Saunders's Gull (Saundersilarus saundersi) (C1c)
- Criterion 2 (C2): the presence of restricted-range species, namely:
- Taiwan Picnic Seabream (Acanthopagrus taiwanensis)
- Taiwanese Humpback Dolphin (Sousa chinensis ssp. taiwanensis)
- Taiwanese Wedgefish (Rhynchobatus immaculatus)
- Criterion 3 (C3) (a) and (b): the presence of migratory and congregatory species:
- Black-faced Spoonbill (*Platalea minor*) (C3a)
- Saunders's Gull (Saundersilarus saundersi) (C3a)
- Kentish Plover (Charadrius alexandrines) (C3a)
- Oriental Stork (Ciconia boyciana) (C3a)
- Chinese Crested Tern (Thalasseus bernsteini) (C3a)
- Criterion 5 (C5): the presence of key evolutionary processes
- EAAA for marine fauna and flora

Therefore, as relevant to this Project, the biodiversity values triggering Critical Habitat are:

- Marine species:
- Taiwanese Humpback Dolphin (Sousa chinensis ssp. taiwanensis)
- Taiwan Picnic Seabream (Acanthopagrus taiwanensis)
- Taiwanese Wedgefish (Rhynchobatus immaculatus)
- Migratory birds:
- Black-faced Spoonbill (Platalea minor)
- Saunders's Gull (Saundersilarus saundersi)
- Kentish Plover (Charadrius alexandrines)
- Oriental Stork (Ciconia boyciana)
- Chinese Crested Tern (Thalasseus bernsteini)
- EAAA for marine fauna and flora

The proposed mitigation measures contained within the EIA must be implemented to avoid and minimize significant impacts to the biodiversity values for which critical habitat was designated and the supporting habitat, as well as avoidance of a net reduction in the global and/or national population of any Critically Endangered or Endangered species.

The residual project impact significance for the species groups that triggered critical habitat (ie marine fauna and migratory birds (including seabirds at sea) are summarized in Table 8.1. To address residual impacts on critical habitat features, a BAP containing additional recommendations (ie. offset options and additional conservation actions) and further details on the actions required to achieve net gains for critical habitats and species is recommended for the Project.

Table 8.1: Residual impact significance for critical habitat features

Project impact	Residual impact significance
Marine fauna	
Construction phase	
Habitat loss	Adverse not significant
Underwater noise	Adverse not significant
Vessel strikes	Adverse not significant
Decreased water quality	Adverse not significant
Physical processes from the presence of new structure	Adverse not significant
Accidental pollution events/ contaminant release	Adverse not significant
Operation phase	
Underwater noise	Adverse not significant
Vessel strikes	Adverse not significant
Electromagnetic field (EMF)	Adverse not significant
Accidental pollution events/ contaminant release	No adverse impact
Barrier effect	Adverse not significant
Reef effect	No adverse impact
Migratory birds and seabirds at sea	
Construction phase	
Habitat loss, disturbance and displacement from cable laying	Adverse not significant
Operation phase	
Collision with wind turbine blades	Adverse significant
Barrier effect	Adverse not significant

Source: Mott MacDonald, 2023

9 References

- Ahlen, I., Baagoe, H., & Bach, L. (2009). Behavior of Scandinavian Bats during Migration and Foraging at Sea. *Journal of Mammalogy*, 1318–1323.
- Bach, P., Voigt, C., Göttsche, M., Bach, L., Brust, V., Hill, R., . . . Seebens-Hoyer, A. (2022). Offshore and coastline migration of radio-tagged Nathusius' pipistrelles. *Conservation Science and Practice*.
- Brooks, D. (2018). *Tropical and subtropical moist broadleaf forests*. Retrieved from orld Wildlife Fund (WWF), Central South America: Bolivia and Argentina: https://www.worldwildlife.org/ecoregions/nt0165
- Cao, L., Barter, M., & Wang, X. (2008). Saunders's Gull: a new population estimate. *Bird Conservation International*, 301–306.
- CEPF. (n.d.). *Critical Ecosystem Partnership Fund.* Retrieved from EXPLORE THE BIODIVERSITY HOTSPOTS: https://www.cepf.net/node/1996
- CGLS. (2019). Copernicus Global Land Service. Retrieved from Copernicus Global Land Service.
- Chen, C. A., & Shashank, K. (2009). Taiwan as a connective stepping-stone in the Kuroshio traiangle and the conservation of coral ecosystems under the impacts of climate change. *Kuroshio Science*, 15-22.
- Chen, Y., Lin, T., Lin, R., & Yang, C. (2017). *The Red Lists of Terrestrial Reptiles of Taiwan.*Taiwan Endemic Species Research Institute.
- Cheng, H., Changchien, L., Lin, R., Yang, C., & Chang, S. (2017). *The Red List of Terrestrial Mammals of Taiwan.* Taiwan Endemic Species Research Institute.
- Chou, L. (2002). Progress report of cetacean research and conservation in Taiwan. *Fisheries Science*, 248-251.
- Conservation International. (n.d.). *Biodiversity Hotspots*. Retrieved from WHY ARE BIODIVERSITY HOTSPOTS IMPORTANT?: https://www.conservation.org/priorities/biodiversity-hotspots#:~:text=What%20are%20biodiversity%20hotspots%3F&text=To%20qualify%2 0as%20a%20biodiversity,in%20other%20words%2C%20is%20irreplaceable.
- eBird. (2024). Chinese Crested Tern. Retrieved from eBird: https://ebird.org/species/chcter2/TW
- eBird. (2024). Oriental Stork. Retrieved from eBird: https://ebird.org/species/oristo1/TW
- Forestry Bureau. (2016). Taiwan Protected Species List.
- Forestry Bureau COA. (2015). Important Bird Areas in Taiwan.
- Froese, R., & Pauly, D. (2019, December). Retrieved from World Wide Web electronic publication.: www.fishbase.org
- IFC. (2012, January 1). Retrieved from Performance Standard 6: Biodiversity Conservation and Sustainable Management of Living Natural Resources: https://zeroextinction.org/wp-content/uploads/2018/05/Performance-Standard-6 English 2012.pdf

- IFC. (2019, June 27). Retrieved from International Finance Corporation's Guidance Note 6: Biodiversity Conservation and Sustainable Management of Living Natural Resources: https://www.ifc.org/wps/wcm/connect/5e0f3c0c-0aa4-4290-a0f8-4490b61de245/GN6_English_June-27-2019.pdf?MOD=AJPERES&CVID=nL622je
- IUCN. (2012). *IUCN Red List categories and criteria, version 3.1, second edition.* Gland and Cambridge.
- IUCN. (2016, March 23). IUCN. Retrieved from A Global Standard for the Identification of Key Biodiversity Areas - Version 1.0: https://portals.iucn.org/library/sites/library/files/documents/2016-048.pdf
- IUCN. (2017). *The Red List of Vascular Plants of Taiwan*. Taiwan Endemic Species Research Institute.
- IUCN. (2022). *IUCN Red List*. Retrieved from Taiwanese Humpback Dolphin: https://www.iucnredlist.org/species/133710/122515524
- IUCN. (2023). *IUCN Red List*. Retrieved from Saunders's Gull: https://www.iucnredlist.org/species/22694436/132551327
- IUCN. (2023). *IUCN Red List*. Retrieved from Black-faced Spoonbill: https://www.iucnredlist.org/species/22697568/119347801
- Key Biodiversity Areas. (2023). *Key Biodiversity Areas*. Retrieved from Hanbao Wetlands, Taiwan, China: https://www.keybiodiversityareas.org/site/factsheet/14282
- Key Biodiversity Areas. (2023). *Key Biodiversity Areas*. Retrieved from KBA Criteria: https://www.keybiodiversityareas.org/working-with-kbas/proposing-updating/criteria
- Lin, C., Yang, C., & Lin, R. (2017). *The Red List of Amphibians of Taiwan*. Taiwan Endemic Species Research Institute.
- Lin, R., Lu, Y., Tseng, T., & Chen, W. (2016). *The Red List of Birds of Taiwan.* Taiwan Endemic Species Research Institute.
- Mott MacDonald. (2020). Project Mercury: 605.2MW Greater Changhua Southeast (SE) Offshore Wind Farm in Taiwan Critical Habitat Assessment.
- Orsted. (2023). Stakeholder Engagement Plan (SEP) Project Trinity.
- Ramsar Citizen. (2019, April 18). *Map of Taiwan's Wetlands*. Retrieved from Dadu Estuary Important Wetland: https://wetland-tw.tcd.gov.tw/en/MajorWetlandContent.php?ID=24&secureChk=c1715940520ebf338e6 01c3dec1e9ddb
- Ramsar Citizen. (2020). *Map of Taiwan's Wetlands*. Retrieved from Taiwan's Wetland Ramsar Citizen: https://wetland-tw.tcd.gov.tw/en/GuideMap.php
- Reeves, R. R., Dalebout, M. L., Jefferson, T. A., Karczmarski, L., Laidre, K., O'Corry-Growe, G., & Smith, B. D. (2008). Sousa chinensis (eastern Taiwan Strait subpopulation). *IUCN* 2009 Red List of Threatened Species.
- The Executive Yuan Gazette Online. (2020, August 31). The Executive Yuan Gazette Online.

 Retrieved from OCEAN AFFAIRS COUNCIL Notice is hereby given, for the promulgation of "Major Wildlife Habitat of Indo-Pacific Humpback Dolphins" (promulgation shall become effective from 1st, September 2020): https://gazette.nat.gov.tw/egFront/e_detail.do?metaid=118079

- The Nature Conservancy. (2019, September 12). *Marine Ecoregions Of the World (MEOW)*. Retrieved from ArcGIS Hub: https://hub.arcgis.com/datasets/TNC::marine-ecoregions-of-the-world-meow/explore
- Unitech. (2018a). Greater Changhua Northwest Offshore Wind Power Project Environmental Impact Statement.
- Unitech. (2018b). Greater Changhua Southeast Offshore Wind Power Project Environmental Impact Statement.
- Unitech. (2022). Greater Changhua Northwest Offshore Wind Power Project Environmental Impact Assessment Addendum.
- Wang, J., & Yang, S. (2011). Evidence for year-round occurrence of the eastern Taiwan Strait Indo-Pacific humpback dolphins (Sousa chinensis) in the waters of western Taiwan. *Marine mammal science*, 652-658.
- Wang, J., Riehl, K. N., Yang, S., & Araujo-Wang, C. (2017). Unsustainable human-induced injuries to the Critically Endangered Taiwanese humpback dolphins (Sousa chinensis taiwanensis). *Marine Pollution Bulletin*, 167-174.
- Whittaker, K., & Young, C. N. (2018). Status Review Report of the Taiwanese Humpback Dolphin Sousa chinensis taiwanensis.
- Wikramanayake, E. (n.d.). *One Earth.* Retrieved from Taiwan Subtropical Evergreen Forests: oneearth.org/ecoregions/taiwan-subtropical-evergreen-forests/
- Wikramanayake, E. (n.d.). *One Earth.* Retrieved from South Taiwan Monsoon Rainforests: https://www.oneearth.org/ecoregions/south-taiwan-monsoon-rainforests/
- Wolanski, E., & Kingsford, M. J. (2014). Oceanographic and behavioural assumptions in models of the fate of coral and coral reef fish larvae. *J R Soc Interface*, 98.
- Wu, T., Walther, B., Chen, Y., Lin, R., & Lee, P. (2013). Hotspot analysis of Taiwanese breeding birds to determine gaps in the protected area network. *Zoological Studies*, 1-15.
- WWF. (2012, August 1). Retrieved from Terrestrial Ecoregions of the World: https://www.worldwildlife.org/publications/terrestrial-ecoregions-of-the-world
- Yang, C., Tseng, T., Lin, R., Tzeng, C., & Liao, T. (2017). *The Red List of Freshwater Fishes of Taiwan*. Taiwan Endemic Species Research Institute.
- Zhuo, L., Ding, J., Lin, X., & Sun, J. (2018). Population Ecology and Estuary Habitat Monitoring for Chinese White Dolphin (Sousa chinensis).

Appendices

A.	Critical habitat species assessment for criterion 1	73
B.	Critical habitat species assessment for criterion 2	87
C.	Critical habitat species assessment for criterion 3	89
D.	Methodology for defining marine ecologically appropriate area of analysis (EAAA)	99

A. Critical habitat species assessment for criterion 1

Table A.1: Critical habitat species assessment for candidate species for Criterion 1

N/A Euonymus japonicus N/A Garcinia subelliptica Actinopterygii Acipenser sinensis Actinopterygii Anguilla japonica Actinopterygii Argyrosomus japonicus Dusky Meagre Actinopterygii Bahaba taipingensis CR Taiwan Red List Trinity DA EN Taiwan
Actinopterygii
Actinopterygii sinensis Sturgeon CR IBAT Actinopterygii Sinensis Sturgeon CR IBAT Actinopterygii Albula glossodonta Bonefish VU IBAT Actinopterygii Anguilla japonica Japanese Eel EN CR IBAT Actinopterygii Argyrosomus japonicus Dusky Meagre EN IBAT Actinopterygii Bahaba taipingensis Chinese Bahaba CR IBAT Actinopterygii Bolbometopon Green Humphead VII IBAT
Actinopterygii glossodonta Bonefish VU IBAT Actinopterygii Anguilla japonica Japanese Eel EN CR IBAT Actinopterygii Argyrosomus japonicus Dusky Meagre EN IBAT Actinopterygii Bahaba taipingensis Chinese Bahaba CR IBAT Actinopterygii Bolbometopon Green Humphead VII IBAT
Actinopterygii japonica Japanese Eei EN CR IBAT Actinopterygii Argyrosomus japonicus Dusky Meagre EN IBAT Actinopterygii Bahaba taipingensis Chinese Bahaba CR IBAT Actinopterygii Bolbometopon Humphead VII IBAT
Actinopterygii japonicus Dusky Meagre EN IBAT Actinopterygii Bahaba taipingensis Chinese Bahaba CR IBAT Actinopterygii Bolbometopon Green Humphead VII IBAT
Actinopterygii taipingensis Chinese Banaba CR IBAT Bolloometopon Humphead VII IBAT
Actinoptervoii Bolbometopon Humphead VII IBAT
muricatum Parrotfish
Osbeck's Actinopterygii Coilia mystus Grenadier EN IBAT Anchovy
Japanese Actinopterygii Coilia nasus Grenadier EN IBAT Anchovy
Actinopterygii Epinephelus Hong Kong EN IBAT
Actinopterygii Epinephelus Longtooth bruneus Grouper VU IBAT
Actinopterygii Epinephelus Camouflage VU IBAT
Actinopterygii Eviota aquila Dark Dwarfgoby EN IBAT
Actinopterygii Evynnis cardinalis Threadfin Porgy EN IBAT
Actinopterygii Hippocampus Thorny VU IBAT
Actinopterygii Hippocampus kelloggi Great Seahorse VU IBAT
Actinopterygii Hippocampus Hedgehog VU IBAT
Actinopterygii Hippocampus Three-spot VU IBAT
Actinopterygii Istiophorus platypterus Sailfish VU IBAT
Actinopterygii Larimichthys Large Yellow CR IBAT
Actinopterygii Makaira nigricans Blue Marlin VU IBAT

Class	Scientific name	Common name	IUCN status	National Red List Status	Source
Actinopterygii	Metzia formosae		LC	EN	IBAT
Actinopterygii	Mola mola	Ocean Sunfish	VU		IBAT
Actinopterygii	Nemipterus virgatus	Golden Threadfin Bream	VU		IBAT
Actinopterygii	Oxymonacanthu s longirostris	Harlequin Filefish	VU		IBAT
Actinopterygii	Platichthys bicoloratus	Stone Flounder	VU		IBAT
Actinopterygii	Plectropomus areolatus	Squaretail Coralgrouper	VU		IBAT
Actinopterygii	Sillago parvisquamis	Small-scale Sillago	EN		IBAT
Actinopterygii	Takifugu chinensis	Chinese Puffer	CR		IBAT
Actinopterygii	Thunnus obesus	Bigeye Tuna	VU		IBAT
Amphibia	Babina okinavana	Ryukyu Brown Frog	EN	CR	IBAT
Amphibia	Hylarana taipehensis	Taipei Frog	LC	EN	IBAT
Amphibia	Hynobius arisanensis	Arisan Hynobiid	EN	VU	IBAT
Amphibia	Hynobius formosanus	Taiwan Salamander	EN	EN	IBAT
Amphibia	Hynobius fucus	Taiwan Lesser Salamander	NT	EN	IBAT
Amphibia	Hynobius glacialis	Nanhu Salamander	CR	CR	IBAT
Amphibia	Hynobius sonani	Taichu Salamander	EN	EN	IBAT
Amphibia	Zhangixalus arvalis	Farmland Green Treefrog	EN	EN	IBAT
Amphibia	Zhangixalus aurantiventris	Orange-bellied Treefrog	EN	EN	IBAT
Anthozoa	Acanthastrea hemprichii		VU		IBAT
Anthozoa	Acropora aculeus		VU		IBAT
Anthozoa	Acropora acuminata		VU		IBAT
Anthozoa	Acropora anthocercis		VU		IBAT
Anthozoa	Acropora dendrum		VU		IBAT
Anthozoa	Acropora donei		VU		IBAT
Anthozoa	Acropora echinata		VU		IBAT
Anthozoa	Acropora horrida		VU		IBAT
Anthozoa	Acropora kirstyae		VU		IBAT
Anthozoa	Acropora listeri		VU		IBAT

Class	Scientific name	Common name	IUCN status	National Red List Status	Source
Anthozoa	Acropora microclados		VU		IBAT
Anthozoa	Acropora palmerae		VU		IBAT
Anthozoa	Acropora paniculata		VU		IBAT
Anthozoa	Acropora papillare		VU		IBAT
Anthozoa	Acropora polystoma		VU		IBAT
Anthozoa	Acropora solitaryensis		VU		IBAT
Anthozoa	Acropora striata		VU		IBAT
Anthozoa	Acropora tenella		VU		IBAT
Anthozoa	Acropora vaughani		VU		IBAT
Anthozoa	Acropora verweyi		VU		IBAT
Anthozoa	Acropora willisae		VU		IBAT
Anthozoa	Alveopora allingi		VU		IBAT
Anthozoa	Alveopora excelsa		EN		IBAT
Anthozoa	Alveopora fenestrata		VU		IBAT
Anthozoa	Alveopora marionensis		VU		IBAT
Anthozoa	Alveopora verrilliana		VU		IBAT
Anthozoa	Anacropora matthaii		VU		IBAT
Anthozoa	Anacropora puertogalerae		VU		IBAT
Anthozoa	Anacropora reticulata		VU		IBAT
Anthozoa	Anacropora spinosa		EN		IBAT
Anthozoa	Astreopora cucullata		VU		IBAT
Anthozoa	Astreopora incrustans		VU		IBAT
Anthozoa	Australogyra zelli		VU		IBAT
Anthozoa	Catalaphyllia jardinei	Elegance Coral	VU		IBAT
Anthozoa	Caulastraea echinulata		VU		IBAT
Anthozoa	Cycloseris curvata		VU		IBAT

Class	Scientific name	Common name	IUCN status	National Red List Status	Source
Anthozoa	Cyphastrea agassizi		VU		IBAT
Anthozoa	Cyphastrea ocellina	Ocellated Brain Coral	VU		IBAT
Anthozoa	Duncanopsammi a peltata		VU		IBAT
Anthozoa	Euphyllia cristata		VU		IBAT
Anthozoa	Fimbriaphyllia ancora		VU		IBAT
Anthozoa	Galaxea astreata		VU		IBAT
Anthozoa	Goniopora burgosi		VU		IBAT
Anthozoa	Goniopora polyformis		VU		IBAT
Anthozoa	Heliopora coerulea	Blue Coral	VU		IBAT
Anthozoa	Homophyllia bowerbanki		VU		IBAT
Anthozoa	Hydnophora bonsai		EN		IBAT
Anthozoa	Isopora brueggemanni		VU		IBAT
Anthozoa	Isopora cuneata		VU		IBAT
Anthozoa	Leptoria irregularis		VU		IBAT
Anthozoa	Leptoseris incrustans		VU		IBAT
Anthozoa	Leptoseris yabei		VU		IBAT
Anthozoa	Lobophyllia diminuta	Lobed Cactus Coral	VU		IBAT
Anthozoa	Lobophyllia flabelliformis		VU		IBAT
Anthozoa	Lobophyllia ishigakiensis		VU		IBAT
Anthozoa	Micromussa multipunctata		VU		IBAT
Anthozoa	Montipora altasepta		VU		IBAT
Anthozoa	Montipora angulata		VU		IBAT
Anthozoa	Montipora australiensis		VU		IBAT
Anthozoa	Montipora cactus		VU		IBAT
Anthozoa	Montipora caliculata		VU		IBAT
Anthozoa	Montipora cebuensis		VU		IBAT

Class	Scientific name	Common name	IUCN status	National Red List Status	Source
Anthozoa	Montipora crassituberculat a		VU		IBAT
Anthozoa	Montipora friabilis		VU		IBAT
Anthozoa	Montipora gaimardi		VU		IBAT
Anthozoa	Montipora mactanensis		VU		IBAT
Anthozoa	Montipora malampaya		VU		IBAT
Anthozoa	Montipora samarensis		VU		IBAT
Anthozoa	Montipora turtlensis		VU		IBAT
Anthozoa	Montipora vietnamensis		VU		IBAT
Anthozoa	Moseleya latistellata		VU		IBAT
Anthozoa	Pachyseris rugosa		VU		IBAT
Anthozoa	Paramontastrae a salebrosa		VU		IBAT
Anthozoa	Pavona bipartita		VU		IBAT
Anthozoa	Pavona cactus		VU		IBAT
Anthozoa	Pavona danai		VU		IBAT
Anthozoa	Pavona decussata	Cactus Coral	VU		IBAT
Anthozoa	Montipora cactus		VU		IBAT
Anthozoa	Montipora caliculata		VU		IBAT
Anthozoa	Montipora cebuensis		VU		IBAT
Anthozoa	Montipora crassituberculat a		VU		IBAT
Anthozoa	Montipora friabilis		VU		IBAT
Anthozoa	Montipora gaimardi		VU		IBAT
Anthozoa	Montipora mactanensis		VU		IBAT
Anthozoa	Montipora malampaya		VU		IBAT
Anthozoa	Montipora samarensis		VU		IBAT
Anthozoa	Montipora turtlensis		VU		IBAT
Anthozoa	Montipora vietnamensis		VU		IBAT
					

Class	Scientific name	Common name	IUCN status	National Red List Status	Source
Anthozoa	Moseleya latistellata		VU		IBAT
Anthozoa	Pachyseris rugosa		VU		IBAT
Anthozoa	Paramontastrae a salebrosa		VU		IBAT
Anthozoa	Pavona bipartita		VU		IBAT
Anthozoa	Pavona cactus		VU		IBAT
Anthozoa	Pavona danai		VU		IBAT
Anthozoa	Pavona decussata	Cactus Coral	VU		IBAT
Anthozoa	Pavona venosa		VU		IBAT
Anthozoa	Pectinia alcicornis		VU		IBAT
Anthozoa	Pectinia lactuca	Lettuce Coral	VU		IBAT
Anthozoa	Physogyra lichtensteini		VU		IBAT
Anthozoa	Platygyra yaeyamaensis		VU		IBAT
Anthozoa	Pleuractis taiwanensis		VU		IBAT
Anthozoa	Porites aranetai		VU		IBAT
Anthozoa	Porites attenuata	Hump Coral	VU		IBAT
Anthozoa	Porites cocosensis		VU		IBAT
Anthozoa	Porites cumulatus		VU		IBAT
Anthozoa	Porites eridani		EN		IBAT
Anthozoa	Porites horizontalata		VU		IBAT
Anthozoa	Porites napopora		VU		IBAT
Anthozoa	Porites nigrescens		VU		IBAT
Anthozoa	Porites silimaniana		VU		IBAT
Anthozoa	Stylocoeniella cocosensis		VU		IBAT
Anthozoa	Turbinaria bifrons		VU		IBAT
Anthozoa	Turbinaria mesenterina		VU		IBAT
Anthozoa	Turbinaria patula		VU		IBAT
Anthozoa	Turbinaria reniformis		VU		IBAT
Anthozoa	Turbinaria stellulata		VU		IBAT

Aves Calidris Sharp-tailed Sandpiper VU for Project Mercury / Yunlin, IBAT Aves Calidris Sandpiper CR CR IBAT, Taiwan Red List Aves Ciconia Doyciana Oriental Stork EN EN IBAT Aves Clanga clanga Greater Spotted Eagle VU IBAT Aves Egretta eulophotes Chinese Egret VU VU IBAT Aves Emberiza Yellow-breasted Bunting CR EN IBAT Aves Garrulax Taiwan Hwamei NT EN IBAT Aves Gorsachius Japanese Night- VU IBAT Aves Ketupa flavipes Tawny Fish-owl LC EN IBAT Aves Mergus Scaly-sided Merganser EN IBAT Aves Nisaetus Mountain Hawk- NT EN IBAT Aves Nisaetus madagascariens is Mumenius Passer Curlew Aves Passer cinnamomeus Aves Phasianus Common LC CR IBAT Aves Phoebastria albatrus Aves Phoebastria Short-tailed Alves Phoebastria ijimae Warbler Wurder Platalea minor Aves Pitta nympha Fairy Pitta VU EN IBAT Aves Pitta nympha Fairy Pitta VU EN IBAT Aves Platalea minor Black-faced Spoonbill EN IBAT	Class	Scientific name	Common name	IUCN status	National Red List Status	Source
Aves javanicus Javan Myna VU IBAT Aves Anser cygnoid Swan Goose VU IBAT Aves Aquila heliaca Eastern Imperial Eagle VU IBAT Aves Aythya baeri Baer's Pochard CR CR IBAT Aves Aythya ferina Common Pochard VU IBAT Aves Cacatua alba White Cockatoo EN IBAT Aves Calidris Sharp-tailed of Project Mercury / Yunlin, IBAT Aves Calidris Spoon-billed for Project Mercury / Yunlin, IBAT Aves Calidris Spoon-billed Sandpiper CR CR IBAT, Taiwan Red List Aves Ciconia boyciana Oriental Stork EN EN IBAT Aves Clanga clanga Greater Spotted Eagle VU IBAT Aves Egretta eulophotes Chinese Egret VU VU IBAT Aves Ernberiza aureola Bunting CR EN IBAT Aves Garrulax taewanus	Aves		Crested Myna	LC	EN	·
Aves Aquila heliaca Eastern Imperial Eagle Aves Aythya baeri Baer's Pochard CR CR IBAT Aves Aythya ferina Common Pochard VU IBAT Aves Cacatua alba White Cockatoo EN IBAT Aves Calidris Sharp-tailed acuminata Sandpiper VU BaAT (Aves Dipartal) Aves Calidris Spoon-billed Sandpiper CR CR IBAT (Aves Dipartal) Aves Calidris Spoon-billed Sandpiper CR CR IBAT (Aves Dipartal) Aves Cilconia Docciana Oriental Stork EN EN IBAT Aves Cilanga clanga Greater Spotted Eagle VU IBAT Aves Egretta eulophotes Chinese Egret VU VU IBAT Aves Emberiza Yellow-breasted CR EN IBAT Aves Garrachius Japanese Night- heron VU IBAT Aves Gorsachius Japanese Night- heron IBAT Aves Ketupa flavipes Tawny Fish-owl LC EN IBAT Aves Mergus Scaly-sided EN IBAT Aves Merganatus Mountain Hawk- agle EN IBAT Aves Phasianus Common LC CR IBAT Aves Phoebastria Short-tailed Albatross VU IBAT Aves Phasianus Common UV VU IBAT Aves Phasianus Common LC CR IBAT Aves Phasianus CRACHARACHARACHARACHARACHARACHARACHARAC	Aves		Javan Myna	VU		IBAT
Aves Aythya baeri Baer's Pochard CR CR IBAT Aves Aythya ferina Common Pochard VU IBAT Aves Cacatua alba White Cockatoo EN IBAT Aves Calidris Sharp-tailed acuminata Sandpiper VU BaAT (IBAT) Aves Calidris Spoon-billed Sandpiper CR CR IBAT, Taiwan Red List Aves Cicoria Oriental Stork EN IBAT Aves Cilanga clanga Greater Spotted Eagle VU VI IBAT Aves Egretta eulophotes Chinese Egret VU VI IBAT Aves Emberiza Yellow-breasted CR EN IBAT Aves Garralax taewanus Taiwan Hwamei NT EN IBAT Aves Gorsachius Japanese Nightheron Aves Ketupa flavipes Tawny Fish-owl LC EN IBAT Aves Mergus Scaly-sided EN Merganser Russet Sparrow LC EN IBAT Aves Mergus Russet Sparrow LC EN IBAT Aves Passer cinnamomeus Common Curlew Enter Sport-IBAT Aves Phasianus Common LC CR IBAT Aves Phoebastria Short-tailed Albatross VU IBAT Aves Phasianus Common LC CR IBAT Aves Phoebastria Short-tailed Albatross VU IBAT Aves Philoscopus Ijima's Leaf-warbler VU VU IBAT Aves Phalaea minor Black-faced Spoonbill EN IBAT	Aves	Anser cygnoid	Swan Goose	VU		IBAT
Aves Aythya ferina Common Pochard VU IBAT Aves Cacatua alba White Cockatoo EN IBAT Aves Calidris Sharp-tailed acuminata Sandpiper VU Sandpiper VU Sandpiper Refore Project Mercury / Yunlin, IBAT Aves Calidris Spoon-billed Sandpiper CR CR IBAT, Taiwan Red List Aves Ciconia Oriental Stork EN EN IBAT Aves Clanga clanga Greater Spotted Eagle VU IBAT Aves Egretta eulophotes Chinese Egret VU VU IBAT Aves Garrulax Taiwan Hwamei NT EN IBAT Aves Gorsachius Japanese Night-teron VU IBAT Aves Ketupa flavipes Tawny Fish-owl LC EN IBAT Aves Mergus Scaly-sided EN IBAT Aves Mergus Scaly-sided EN IBAT Aves Mergus Scaly-sided EN IBAT Aves Nisaetus Mountain Hawk-aagle EN IBAT Aves Nisaetus Mountain Hawk-aagle EN IBAT Aves Passer Curlew EN IBAT Aves Passer Curlew EN IBAT Aves Phasianus Common LC CR IBAT Aves Phasianus Common LC CR IBAT Aves Phoebastria Short-tailed albatrus Aves Ijimae Warbler VU VU IBAT Aves Phylloscopus Ijima's Leaf-warbler VU IBAT Aves Pitta nympha Fairy Pitta VU EN IBAT Aves Pitta nympha Fairy Pitta VU EN IBAT	Aves	Aquila heliaca	•	VU		IBAT
Aves Cacatua alba White Cockatoo EN IBAT Aves Calidris Sharp-tailed acuminata Sandpiper VU Baseline surveys for Project Mercury / Yunlin, IBAT Aves Calidris Sharp-tailed Sandpiper CR CR IBAT, Taiwan Red List Aves Ciconia Oriental Stork EN EN IBAT Aves Clanga clanga Greater Spotted Eagle VU IBAT Aves Egretta eulophotes Chinese Egret VU VU IBAT Aves Garrulax Taiwan Hwamei NT EN IBAT Aves Gorsachius goisagi berton Mercyaniser EN IBAT Aves Ketupa flavipes Tawny Fish-owl LC EN IBAT Aves Merguns Scaly-sided Bunting IBAT Aves Merguns Scaly-sided EN IBAT Aves Merguns Scaly-sided EN IBAT Aves Nisaetus Mountain Hawk- eagle EN IBAT Aves Numenius Far Eastern Curlew EN IBAT Aves Passer cinnamomeus Russet Sparrow LC EN IBAT Aves Phasianus Common LC CR IBAT Aves Phasianus Common LC CR IBAT Aves Phasianus Albatross VU VU IBAT Aves Phylloscopus Ijima's Leaf- VU VU IBAT Aves Pitta nympha Fairy Pitta VU EN IBAT Aves Pitta nympha Fairy Pitta VU EN IBAT	Aves	Aythya baeri	Baer's Pochard	CR	CR	IBAT
Aves Calidris Sharp-tailed acuminata Sandpiper VU Bat Mercury / Yunlin, IBAT Aves Calidris Spoon-billed CR CR IBAT, Taiwan Red List Aves Ciconia Doyciana Oriental Stork EN EN IBAT Aves Clanga clanga Greater Spotted Eagle VU IBAT Aves Egretta eulophotes Chinese Egret VU VU IBAT Aves Emberiza Yellow-breasted CR EN IBAT Aves Garrulax tatewanus Japanese Night- Neron Wergus Squamatus Merganser EN IBAT Aves Mergus Scaly-sided EN IBAT Aves Passer cinnamomeus Far Eastern Curlew EN IBAT Aves Phasianus Common LC EN IBAT Aves Phasianus Common LC CR IBAT Aves Phoebastria Albatross VU VU IBAT Aves Phylloscopus ijimas Leaf-warbler VU VU IBAT Aves Pitta nympha Fairy Pitta VU EN IBAT	Aves	Aythya ferina		VU		IBAT
Aves Calidris Sharp-tailed Sandpiper VU for Project Mercury / Yunlin, IBAT Aves Calidris Sandpiper CR CR IBAT, Taiwan Red List Aves Ciconia Doyciana Oriental Stork EN EN IBAT Aves Clanga clanga Greater Spotted Eagle VU IBAT Aves Egretta eulophotes Chinese Egret VU VU IBAT Aves Emberiza Yellow-breasted Bunting CR EN IBAT Aves Garrulax Taiwan Hwamei NT EN IBAT Aves Gorsachius Japanese Night- VU IBAT Aves Ketupa flavipes Tawny Fish-owl LC EN IBAT Aves Mergus Scaly-sided Merganser EN IBAT Aves Nisaetus Mountain Hawk- NT EN IBAT Aves Nisaetus madagascariens is Mumenius Passer Curlew Aves Passer cinnamomeus Aves Phasianus Common LC CR IBAT Aves Phoebastria albatrus Aves Phoebastria Short-tailed Alves Phoebastria ijimae Warbler Wurder Platalea minor Aves Pitta nympha Fairy Pitta VU EN IBAT Aves Pitta nympha Fairy Pitta VU EN IBAT Aves Platalea minor Black-faced Spoonbill EN IBAT	Aves	Cacatua alba	White Cockatoo	EN		IBAT
Aves	Aves		•	VU		Mercury / Yunlin,
Aves Clanga clanga Greater Spotted Eagle VU	Aves		•	CR	CR	•
Aves Egretta eulophotes Chinese Egret VU VU IBAT Aves Emberiza Yellow-breasted Bunting CR EN IBAT Aves Garrulax Taiwan Hwamei NT EN IBAT Aves Gorsachius Japanese Nightheron VU IBAT Aves Ketupa flavipes Tawny Fish-owl LC EN IBAT Aves Mergus Scaly-sided EN IBAT Aves Nisaetus Mountain Hawknipalensis eagle Far Eastern Curlew EN IBAT Aves Phasianus Common LC EN IBAT Aves Phoebastria albatrus Albatross Aves Platalea minor Black-faced Spoonbill	Aves		Oriental Stork	EN	EN	IBAT
Aves eulophotes Chinese Egret VU VU IBAT Aves Emberiza aureola Bunting CR EN IBAT Aves Garrulax taewanus Taiwan Hwamei NT EN IBAT Aves Gorsachius Japanese Nightheron VU IBAT Aves Ketupa flavipes Tawny Fish-owl LC EN IBAT Aves Mergus Scaly-sided EN IBAT Aves Mergus Merganser EN IBAT Aves Nisaetus Mountain Hawknipalensis eagle EN IBAT Aves Numenius Madagascariens is Aves Passer Cinnamomeus Russet Sparrow LC EN IBAT Aves Phasianus Common LC CR IBAT Aves Phoebastria albatrus Albatross VU IBAT Aves Phylloscopus ijimae Warbler VU VU IBAT Aves Pitta nympha Fairy Pitta VU EN IBAT Aves Platalea minor Black-faced Spoonbill Aves Platalea minor Black-faced Spoonbill	Aves	Clanga clanga		VU		IBAT
Aves aureola Bunting CR EN IBAT Aves Garrulax taewanus Taiwan Hwamei NT EN IBAT Aves Gorsachius goisagi Japanese Nightheron VU IBAT Aves Ketupa flavipes Tawny Fish-owl LC EN IBAT Aves Mergus Scaly-sided EN IBAT Aves Nisaetus Merganser EN IBAT Aves Nisaetus Mountain Hawkenjanser EN IBAT Aves Numenius Far Eastern Curlew EN IBAT Aves Passer cinnamomeus Russet Sparrow LC EN IBAT Aves Phasianus Common LC CR IBAT Aves Phoebastria albatrus Albatross VU IBAT Aves Phylloscopus ijimae Warbler VU VU IBAT Aves Pitta nympha Fairy Pitta VU EN IBAT Aves Platalea minor Black-faced Spoonbill	Aves	-	Chinese Egret	VU	VU	IBAT
Aves taewanus Taiwan Hwamei NT EN IBAT Aves Gorsachius goisagi heron VU IBAT Aves Ketupa flavipes Tawny Fish-owl LC EN IBAT Aves Mergus Scaly-sided EN IBAT Aves Nisaetus Mountain Hawk- eagle Numenius madagascariens is Far Eastern Curlew EN IBAT Aves Phasianus Common LC EN IBAT Aves Phoebastria albatrus Aves Phylloscopus ijimae Wardler VU VU IBAT Aves Platalea minor Black-faced Spoonbill Aves Platalea minor Black-faced Spoonbill Aves Platalea minor Black-faced Spoonbill	Aves			CR	EN	IBAT
Aves	Aves		Taiwan Hwamei	NT	EN	IBAT
Aves	Aves			VU		IBAT
Aves squamatus Merganser EN IBAT Aves Nisaetus Mountain Hawk- eagle NT EN IBAT Aves Numenius Far Eastern Curlew EN IBAT Aves Passer cinnamomeus Russet Sparrow LC EN IBAT Aves Phasianus Common LC CR IBAT Aves Phoebastria albatrus Albatross VU IBAT Aves Phylloscopus ijimae warbler Warbler VU VU IBAT Aves Pitta nympha Fairy Pitta VU EN IBAT Aves Platalea minor Black-faced Spoonbill	Aves	Ketupa flavipes	Tawny Fish-owl	LC	EN	IBAT
Aves nipalensis eagle NT EN IBAT Numenius madagascariens is Aves Passer cinnamomeus Common LC EN IBAT Aves Phoebastria albatrus Albatross VU IBAT Aves Phylloscopus ijima'e Warbler VU VU IBAT Aves Pitta nympha Fairy Pitta VU EN IBAT Aves Platalea minor Black-faced Spoonbill	Aves	-		EN		IBAT
Aves madagascariens is Aves Passer cinnamomeus Aves Phasianus Common LC CR IBAT Aves Phoebastria albatrus Albatross Aves Phylloscopus ijima's Leafwarbler Aves Pitta nympha Fairy Pitta VU EN IBAT Aves Platalea minor Black-faced Spoonbill EN IBAT	Aves			NT	EN	IBAT
Aves cinnamomeus Aves Common Colchicus Aves Phasianus Common Colchicus Aves Phoebastria Albatross Aves Phylloscopus Ijima's Leafwarbler Aves Pitta nympha Fairy Pitta Aves Platalea minor Black-faced Spoonbill EN IBAT	Aves	madagascariens		EN		IBAT
Aves colchicus Pheasant LC CR IBAT Aves Phoebastria albatrus Albatross VU IBAT Aves Phylloscopus ijima's Leafwarbler VU VU IBAT Aves Pitta nympha Fairy Pitta VU EN IBAT Aves Platalea minor Black-faced Spoonbill EN IBAT	Aves		Russet Sparrow	LC	EN	IBAT
Aves albatrus Albatross VU IBAT Aves Phylloscopus Ijima's Leafwarbler VU VU IBAT Aves Pitta nympha Fairy Pitta VU EN IBAT Aves Platalea minor Black-faced Spoonbill EN IBAT	Aves			LC	CR	IBAT
Aves ijimae warbler vo vo IBAT Aves Pitta nympha Fairy Pitta VU EN IBAT Aves Platalea minor Black-faced Spoonbill EN IBAT	Aves			VU		IBAT
Aves Platalea minor Black-faced EN IBAT	Aves		•	VU	VU	IBAT
Aves Platalea minor Spoonbill EN IBAT	Aves	Pitta nympha	Fairy Pitta	VU	EN	IBAT
Coundarailarua	Aves	Platalea minor		EN		IBAT
Aves Saundersiarus Saunders's Gull VU CR IBAT	Aves	Saundersilarus saundersi	Saunders's Gull	VU	CR	IBAT

Aves Synoicus chinensis Asian Blue Quail LC EN IBAT Aves Thalasseus bernsteini Chinese Crested Term CR CR IBAT Aves Turnix sylvaticus Common Buttonquail LC CR IBAT Aves Tyto longimembris Eastern Grass- owl LC EN IBAT Chondrichthyes Aetobatus ocellatus Ray Spotted Eagle vocallatus Ray VU IBAT Chondrichthyes Aetomylaeus nichofti Mottled Eagle Ray EN IBAT Chondrichthyes Aetomylaeus nichofti Banded Eagle Ray VU IBAT Chondrichthyes Aetomylaeus nichofti Pelagic EN IBAT Chondrichthyes Alopias pelagicus Pelagic EN IBAT Chondrichthyes Alopias pelagicus Pelagic VU IBAT Chondrichthyes Alopias vulpinus Common Thresher VU IBAT Chondrichthyes Anoxypristis cuspidata Narrow Sawfish EN IBAT Chondrichthyes
Aves bernsteini Tem CR CR IBAT Aves Turnix sylvaticus Common Buttonquail LC CR IBAT Aves Tyto longimembris owl Delationquail LC Eastern Grass- owl IBAT Chondrichthyes Aetobatus ocellatus Ray VU IBAT Chondrichthyes Aetomylaeus maculatus Ray Banded Eagle Ray VU IBAT Chondrichthyes Aetomylaeus Aetomylaeus Pelagic Ray EN IBAT Chondrichthyes Aetomylaeus Pelagic Ray Delagicus Thresher EN IBAT Chondrichthyes Alopias Pelagic Thresher VU IBAT Chondrichthyes Alopias vulpinus Thresher VU IBAT Chondrichthyes Alopias vulpinus Thresher VU IBAT Chondrichthyes Bathytoshia lata Brown Stingray VU IBAT Chondrichthyes Bathytoshia lata Brown Stingray VU IBAT Chondrichthyes Carcharhinus albimarginatus Silvertip Shark VU IBAT Chondrichthyes Carcharhinus brachyurus Copper Shark VU IBAT Chondrichthyes Carcharhinus brachyurus Silky Shark VU IBAT Chondrichthyes Carcharhinus Silky Shark VU IBAT
Aves Turnix sylvaticus Buttonquail LC CR IBAT Aves Tyto Eastern Grass- owl IBAT Chondrichthyes Ocellatus Ray VU IBAT Chondrichthyes Aetomylaeus Mottled Eagle Ray Ray EN IBAT Chondrichthyes Aetomylaeus Banded Eagle Ray EN IBAT Chondrichthyes Aetomylaeus Ray EN IBAT Chondrichthyes Aetomylaeus Pelagic Ray EN IBAT Chondrichthyes Aetomylaeus Pelagic Ray EN IBAT Chondrichthyes Aetomylaeus Pelagic Ray EN IBAT Chondrichthyes Alopias Pelagic Thresher EN IBAT Chondrichthyes Alopias Superciliosus Bigeye Thresher VU IBAT Chondrichthyes Alopias vulpinus Thresher VU IBAT Chondrichthyes Anoxypristis Cuspidata Narrow Sawfish EN IBAT Chondrichthyes Bathytoshia lata Brown Stingray VU IBAT Chondrichthyes Benthobatis Taiwanese Blind Silvertip Shark VU IBAT Chondrichthyes Carcharhinus albimarginatus Chondrichthyes Carcharhinus Energina Silvertip Shark VU IBAT Chondrichthyes Carcharhinus Spinner Shark VU IBAT
Aves longimembris owl LC EN IBAT Chondrichthyes Aetobatus ocellatus Ray Mottled Eagle Ray Chondrichthyes Aetomylaeus Mottled Eagle Ray Chondrichthyes Aetomylaeus Ray Chondrichthyes Aetomylaeus Banded Eagle Ray Chondrichthyes Aetomylaeus Ornate Eagle Ray Chondrichthyes Alopias Pelagic EN IBAT Chondrichthyes Alopias Pelagic EN IBAT Chondrichthyes Alopias Superciliosus Bigeye Thresher VU IBAT Chondrichthyes Alopias vulpinus Common Thresher Chondrichthyes Anoxypristis Common Thresher Chondrichthyes Bathytoshia lata Brown Stingray VU IBAT Chondrichthyes Benthobatis yangi Electric Ray Chondrichthyes Carcharhinus albimarginatus Chondrichthyes Carcharhinus Brachyurus Chondrichthyes Carcharhinus brachyurus Chondrichthyes Carcharhinus Silky Shark VU IBAT
Chondrichthyes ocellatus Ray VU IBAT Chondrichthyes Aetomylaeus maculatus Ray Nottled Eagle Ray Pu IBAT Chondrichthyes Aetomylaeus nichofii Ray Pelagic Pelagicus Thresher Pelagicus Pelagicus Thresher Pu IBAT Chondrichthyes Alopias Pelagicus Thresher Pu IBAT Chondrichthyes Alopias pelagicus Thresher Pu VU IBAT Chondrichthyes Alopias vulpinus Common Thresher VU IBAT Chondrichthyes Bathytoshia lata Brown Stingray VU IBAT Chondrichthyes Benthobatis yangi Electric Ray Pu IBAT Chondrichthyes Carcharhinus albimarginatus Purposition Silvertip Shark VU IBAT Chondrichthyes Carcharhinus brevipinna Spinner Shark VU IBAT Chondrichthyes Carcharhinus falciformis Silky Shark VU IBAT Chondrichthyes Carcharhinus falciformis Pondicherry CR IBAT Chondrichthyes Carcharhinus falciformis Pondicherry CR IBAT
Chondrichthyes
Chondrichthyes nichofii Ray VU IBAT Chondrichthyes Aetomylaeus vespertilio Ray EN IBAT Chondrichthyes Alopias Pelagic Thresher EN IBAT Chondrichthyes Alopias superciliosus Bigeye Thresher VU IBAT Chondrichthyes Alopias vulpinus Common Thresher VU IBAT Chondrichthyes Anoxypristis cuspidata Narrow Sawfish EN IBAT Chondrichthyes Bathytoshia lata Brown Stingray VU IBAT Chondrichthyes Benthobatis Taiwanese Blind Electric Ray VU IBAT Chondrichthyes Carcharhinus albimarginatus Chondrichthyes Carcharhinus Grey Reef Shark VU IBAT Chondrichthyes Carcharhinus amblyrhynchos Grey Reef Shark VU IBAT Chondrichthyes Carcharhinus Spinner Shark VU IBAT
Chondrichthyes vespertilio Ray EN IBAT Chondrichthyes Alopias pelagicus Thresher EN IBAT Chondrichthyes Alopias superciliosus Bigeye Thresher VU IBAT Chondrichthyes Alopias vulpinus Common Thresher VU IBAT Chondrichthyes Anoxypristis cuspidata Narrow Sawfish EN IBAT Chondrichthyes Bathytoshia lata Brown Stingray VU IBAT Chondrichthyes Benthobatis yangi Electric Ray VU IBAT Chondrichthyes Carcharhinus albimarginatus Silvertip Shark VU IBAT Chondrichthyes Carcharhinus amblyrhynchos Grey Reef Shark EN IBAT Chondrichthyes Carcharhinus brachyurus Copper Shark VU IBAT Chondrichthyes Carcharhinus Spinner Shark VU IBAT Chondrichthyes Carcharhinus Spinner Shark VU IBAT Chondrichthyes Carcharhinus brevipinna Spinner Shark VU IBAT Chondrichthyes Carcharhinus falciformis Silky Shark VU IBAT
Chondrichthyes
Chondrichthyes Superciliosus Sigeye Inresner VU IBAT Chondrichthyes Alopias vulpinus Common Thresher VU IBAT Chondrichthyes Anoxypristis cuspidata Brown Stingray VU IBAT Chondrichthyes Bathytoshia lata Brown Stingray VU IBAT Chondrichthyes Benthobatis yangi Electric Ray VU IBAT Chondrichthyes Carcharhinus albimarginatus Silvertip Shark VU IBAT Chondrichthyes Carcharhinus amblyrhynchos Grey Reef Shark EN IBAT Chondrichthyes Carcharhinus brachyurus Copper Shark VU IBAT Chondrichthyes Carcharhinus brevipinna Spinner Shark VU IBAT Chondrichthyes Carcharhinus falciformis Silky Shark VU IBAT Chondrichthyes Carcharhinus Fondicherry CR IBAT
Chondrichthyes Alopias vulpinus Thresher VU IBAT Chondrichthyes Cuspidata Narrow Sawfish EN IBAT Chondrichthyes Bathytoshia lata Brown Stingray VU IBAT Chondrichthyes Benthobatis Taiwanese Blind Electric Ray VU IBAT Chondrichthyes Carcharhinus albimarginatus Silvertip Shark VU IBAT Chondrichthyes Carcharhinus amblyrhynchos Grey Reef Shark EN IBAT Chondrichthyes Carcharhinus brachyurus Copper Shark VU IBAT Chondrichthyes Carcharhinus brevipinna Spinner Shark VU IBAT Chondrichthyes Carcharhinus brevipinna Spinner Shark VU IBAT Chondrichthyes Carcharhinus falciformis Silky Shark VU IBAT Chondrichthyes Carcharhinus Pondicherry CR IBAT
Chondrichthyes Carcharhinus brachyurus Chondrichthyes Carcharhinus brevipinna Chondrichthyes Carcharhinus falciformis Chondrichthyes Carcharhinus falciformis Chondrichthyes Carcharhinus Silky Shark Chondrichthyes Carcharhinus Silky Shark Chondrichthyes Carcharhinus Silky Shark Chondrichthyes Carcharhinus Silky Shark VU IBAT Chondrichthyes Carcharhinus Silky Shark VU IBAT Chondrichthyes Carcharhinus Pondicherry CR IBAT
Chondrichthyes Benthobatis yangi Electric Ray VU IBAT Chondrichthyes Carcharhinus albimarginatus Silvertip Shark VU IBAT Chondrichthyes Carcharhinus amblyrhynchos Grey Reef Shark EN IBAT Chondrichthyes Carcharhinus brachyurus Copper Shark VU IBAT Chondrichthyes Carcharhinus brevipinna Spinner Shark VU IBAT Chondrichthyes Carcharhinus brevipinna Silky Shark VU IBAT Chondrichthyes Carcharhinus Fondicherry CR IBAT
Chondrichthyes
Chondrichthyes albimarginatus Chondrichthyes Carcharhinus amblyrhynchos Chondrichthyes Carcharhinus brachyurus Chondrichthyes Carcharhinus brevipinna Chondrichthyes Carcharhinus brevipinna Chondrichthyes Carcharhinus falciformis Chondrichthyes Carcharhinus Pondicherry Chondrichthyes Carcharhinus
Chondrichthyes
Chondrichthyes brachyurus Copper Shark VU IBAT Chondrichthyes Carcharhinus brevipinna Spinner Shark VU IBAT Chondrichthyes Carcharhinus falciformis Silky Shark VU IBAT Chondrichthyes Carcharhinus Pondicherry CR IBAT
Chondrichthyes brevipinna Spinner Shark VU IBAT Chondrichthyes Carcharhinus falciformis Silky Shark VU IBAT Chondrichthyes Carcharhinus Pondicherry CR IBAT
Chondrichthyes falciformis Silky Shark VU IBAT Chondrichthyes Carcharhinus Pondicherry CR IBAT
Chondrichtnyes CR IBAT
Chondrichthyes Carcharhinus leucas Bull Shark VU IBAT
Chondrichthyes Carcharhinus limbatus Blacktip Shark VU IBAT
Chondrichthyes Carcharhinus Oceanic CR IBAT Whitetip Shark
Chondrichthyes Carcharhinus Blacktip Reef VU IBAT
Chondrichthyes Carcharhinus obscurus Dusky Shark EN IBAT
Chondrichthyes Carcharhinus plumbeus Sandbar Shark EN IBAT

Class	Scientific name	Common name	IUCN status	National Red List Status	Source
Chondrichthyes	Carcharhinus tjutjot	Indonesian Whaler Shark	VU		IBAT
Chondrichthyes	Carcharias taurus	Sand Tiger Shark	CR		IBAT
Chondrichthyes	Carcharodon carcharias	White Shark	VU		IBAT
Chondrichthyes	Centrophorus atromarginatus	Dwarf Gulper Shark	CR		IBAT
Chondrichthyes	Centrophorus granulosus	Gulper Shark	EN		IBAT
Chondrichthyes	Centrophorus isodon	Blackfin Gulper Shark	EN		IBAT
Chondrichthyes	Centrophorus moluccensis	Endeavour Dogfish	VU		IBAT
Chondrichthyes	Centrophorus squamosus	Leafscale Gulper Shark	EN		IBAT
Chondrichthyes	Centrophorus uyato	Little Gulper Shark	EN		IBAT
Chondrichthyes	Cephaloscyllium fasciatum	Reticulated Swellshark	CR		IBAT
Chondrichthyes	Cephaloscyllium sarawakensis	Sarawak Pygmy Swell Shark	CR		IBAT
Chondrichthyes	Cetorhinus maximus	Basking Shark	EN		IBAT
Chondrichthyes	Chaenogaleus macrostoma	Hooktooth Shark	VU		IBAT
Chondrichthyes	Chimaera phantasma	Silver Chimaera	VU		IBAT
Chondrichthyes	Cirrhoscyllium formosanum	Taiwan Saddled Carpetshark	VU		IBAT
Chondrichthyes	Dipturus chinensis	Polkadot Skate	VU		IBAT
Chondrichthyes	Eusphyra blochii	Winghead Shark	EN		IBAT
Chondrichthyes	Glaucostegus typus	Giant Guitarfish	CR		IBAT
Chondrichthyes	Gymnura japonica	Japanese Butterfly Ray	VU		IBAT
Chondrichthyes	Gymnura poecilura	Longtail Butterfly Ray	VU		IBAT
Chondrichthyes	Gymnura zonura	Zonetail Butterfly Ray	EN		IBAT
Chondrichthyes	Halaelurus buergeri	Blackspotted Catshark	EN		IBAT
Chondrichthyes	Hemigaleus microstoma	Sickelfin Weasel Shark	VU		IBAT
Chondrichthyes	Hemipristis elongata	Snaggletooth Shark	VU		IBAT
Chondrichthyes	Hemitriakis complicofasciata	Ocellate Topeshark	VU		IBAT
Chondrichthyes	Hemitriakis japanica	Japanese Topeshark	EN		IBAT

Chondrichthyes Hemitrygon bennetti Bennetts VU IBAT Chondrichthyes Hemitrygon Brawarrae Blackfish Stingray VU IBAT Chondrichthyes Hemitrygon Shineriss Stingray EN IBAT Chondrichthyes Hemitrygon Shineriss Stingray EN IBAT Chondrichthyes Hemitrygon Shineriss Stingray VU IBAT Chondrichthyes Hemitrygon Maleria Minipary EN IBAT Chondrichthyes Isurus paucus Longfin Mako EN IBAT Chondrichthyes Isurus paucus Longfin Mako EN IBAT Chondrichthyes Macubabatis Minispotted Whipray EN IBAT Chondrichthyes Macubabatis Macubabatis Minispotted Whipray EN IBAT Chondrichthyes Mobula alfredi Reef Manta Ray VU IBAT Chondrichthyes Mobula birostris Ray EN IBAT Chondrichthyes Mobula birostris Ray EN IBAT Chondrichthyes Mobula thurstoni Ray <t< th=""><th>Class</th><th>Scientific name</th><th>Common name</th><th>IUCN status</th><th>National Red List Status</th><th>Source</th></t<>	Class	Scientific name	Common name	IUCN status	National Red List Status	Source
Chondrichthyes navarrage Stingray VU	Chondrichthyes			VU		IBAT
Chondrichthyes Sinensis Stingray EN	Chondrichthyes			VU		IBAT
Chondrichthyes leoparda Whipray VU IBAT Chondrichthyes Isurus Shortfin Mako EN IBAT Chondrichthyes Isurus paucus Longfin Mako EN IBAT Chondrichthyes Isurus paucus Longfin Mako EN IBAT Chondrichthyes Lamiopsis Borneo Broadfin EN IBAT Chondrichthyes Maculabatis yerrardi Whipray EN IBAT Chondrichthyes Maculabatis Sharpnose macurus Whipray EN IBAT Chondrichthyes Mobula alfredi Reef Manta Ray VU IBAT Chondrichthyes Mobula birostris Ray Chondrichthyes Mobula birostris Ray Chondrichthyes Mobula Pergocodoo Pygmy Devil EN IBAT Chondrichthyes Mobula mobular Ray Chondrichthyes Mobula mobular Ray Chondrichthyes Mobula birostris Ray Chondrichthyes Mobula mobular Ray Chondrichthyes Mobula thurstoni Ray Chondrichthyes Mobula thurstoni Ray Chondrichthyes Mustelus griseus Smooth-hound EN IBAT Chondrichthyes Mustelus griseus Smooth-hound EN IBAT Chondrichthyes Narcine Shortlip Numbfish VU IBAT Chondrichthyes Narcine Smallspot Numbfish VU IBAT Chondrichthyes Narcine Smallspot Numbfish VU IBAT Chondrichthyes Narcine Smallspot Ray Chondrichthyes Narke dipterygia Spottail Sleeper Ray Chondrichthyes Narke dipterygia Ray Chondrichthyes Narke dipterygia Ray Chondrichthyes Narke dipterygia Spottail Sleeper Ray Chondrichthyes Narke dipterygia Spottail Sleeper Ray Chondrichthyes Narke dipterygia Spottail Sleeper Ray Chondrichthyes Narke dipterygia Ray Chondrichthyes Narke dipterygia Spottail Sleeper Ray Chondrichthyes Narke dipterygia Sevengill Shark	Chondrichthyes			EN		IBAT
Chondrichthyes oxyrinchus Shortlin Mako EN IBAT Chondrichthyes Isurus paucus Longfin Mako EN IBAT Chondrichthyes Isurus paucus Longfin Mako EN IBAT Chondrichthyes Borneo Broadfin Shark EN IBAT Chondrichthyes Maculabatis gerrardi Whipray EN IBAT Chondrichthyes Maculabatis macurus Whipray EN IBAT Chondrichthyes Mobula alfredi Reef Manta Ray VU IBAT Chondrichthyes Mobula birostris Ray Chondrichthyes Mobula birostris Ray Chondrichthyes Mobula birostris Ray Chondrichthyes Mobula mobular Ray Chondrichthyes Mobula thurstoni Ray Chondrichthyes Mustelus griseus Spotless Smooth-hound EN IBAT Chondrichthyes Mustelus griseus Smooth-hound EN IBAT Chondrichthyes Mustelus Grouph EN IBAT Chondrichthyes Mustelus Grouph EN IBAT Chondrichthyes Mustelus Griseus Smooth-hound EN IBAT Chondrichthyes Narcine Inigula Chinese Numbfish Vu IBAT Chondrichthyes Narcine Imigula Chinese Numbfish Vu IBAT Chondrichthyes Narke dipterygia Spotlail Sleeper Ray Chondrichthyes Narke dipterygia Spotlail Sleeper Ray Chondrichthyes Narke dipterygia Spotlail Sleeper Ray Chondrichthyes Narke dipterygia Shark Chondrichthyes Narke iaponica Sharptoth acutidens Chondrichthyes Regaprion Sharptoth Lemon Shark Chondrichthyes Odonlaspis Smalltooth Sand VI IBAT Chondrichthyes Odonlaspis Smalltooth Sand VII IBAT	Chondrichthyes			VU		IBAT
Chondrichthyes Lamiopsis tephrodes Shark Whitespotted gerardi Whipray EN IBAT Chondrichthyes Maculabatis garardi Whipray EN IBAT Chondrichthyes Maculabatis macrura Whipray EN IBAT Chondrichthyes Mobula alfredi Reef Manta Ray VU IBAT Chondrichthyes Mobula birostris Ray EN IBAT Chondrichthyes Mobula birostris Ray EN IBAT Chondrichthyes Mobula mobular Ray EN IBAT Chondrichthyes Mobula turistoni Ray EN IBAT Chondrichthyes Mobula turistoni Ray EN IBAT Chondrichthyes Mustelus griseus Spottess Smooth-hound EN IBAT Chondrichthyes Mustelus Starspotted manazo Smooth-hound EN IBAT Chondrichthyes Narcine brevilabiata Numbfish VU IBAT Chondrichthyes Narcine maculata Numbfish VU IBAT Chondrichthyes Narcine Facilitate Spottes Smallspot Numbfish VU IBAT Chondrichthyes Narcine Spottali Sleeper Ray VU IBAT Chondrichthyes Narcine Shark VU IBAT Chondrichthyes Negaprion Sharptooth Lemon Shark VU IBAT Chondrichthyes Negaprion Sharptooth Scepedianus Sevengill Shark VU IBAT	Chondrichthyes		Shortfin Mako	EN		IBAT
Chondrichthyes tephrodes Shark EN IBAT Chondrichthyes Maculabatis gerardi Whitespotted gerardi Whipray EN IBAT Chondrichthyes Maculabatis Sharpnose Whipray EN IBAT Chondrichthyes Mobula alfredi Reef Manta Ray VU IBAT Chondrichthyes Mobula birostris Ray Chondrichthyes Mobula birostris Ray Chondrichthyes Mobula birostris Ray Chondrichthyes Mobula birostris Ray Chondrichthyes Mobula mobular Pygmy Devil EN IBAT Chondrichthyes Mobula mobular Ray Chondrichthyes Mobula mobular Ray Chondrichthyes Mobula Bentlin Devil Ray Chondrichthyes Mobula thurstoni Ray Chondrichthyes Mobula thurstoni Ray Chondrichthyes Mustelus griseus Spottess Smooth-hound EN IBAT Chondrichthyes Mustelus griseus Smooth-hound EN IBAT Chondrichthyes Marcine Shortlip Numbfish VU IBAT Chondrichthyes Narcine Ingula Numbfish VU IBAT Chondrichthyes Narcine Imgula Numbfish VU IBAT Chondrichthyes Narcine Imgula Numbfish VU IBAT Chondrichthyes Narcine Smallspot Numbfish VU IBAT Chondrichthyes Narcine Shortlip Shortli Sleeper Ray Chondrichthyes Narke dipterygia Japanese Sleeper Ray Chondrichthyes Narke dipterygia Shark VU IBAT Chondrichthyes Negaprion Shark VU IBAT Chondrichthyes Negaprion Shark VU IBAT Chondrichthyes Notorynchus Ecepedianus Sevengill Shark VU IBAT Chondrichthyes Odontaspis Smalltooth Sand VIII IBAT	Chondrichthyes	Isurus paucus	Longfin Mako	EN		IBAT
Chondrichthyes gerrardi Whipray EN IBAT Chondrichthyes Maculabatis macrura Whipray EN IBAT Chondrichthyes Mobula altredi Reef Manta Ray VU IBAT Chondrichthyes Mobula birostris Coeanic Manta Ray Fundicional Prygmy Devil Ray Chondrichthyes Mobula mobular Ray EN IBAT Chondrichthyes Mobula thurstoni Ray EN IBAT Chondrichthyes Mustelus griseus Spotles Smooth-hound EN IBAT Chondrichthyes Marcine Shortlip Numbfish VU IBAT Chondrichthyes Narcine Ingula Chinese Numbfish VU IBAT Chondrichthyes Narcine Ingula Numbfish VU IBAT Chondrichthyes Narcine Smallspot Numbfish VU IBAT Chondrichthyes Narcine Spotlai Sleeper Ray VU IBAT Chondrichthyes Narke dipterygia Japanese Sleeper Ray Chondrichthyes Narke japonica Shartloth EN IBAT Chondrichthyes Neparion Shartloth EN IBAT Chondrichthyes Reparion Shartloth EN IBAT Chondrichthyes Reparion Sharptooth Lemon Shark Chondrichthyes Cepedianus Sevengill Shark Chondrichthyes Codonaspis Smalltooth Sand VIII IBAT	Chondrichthyes			EN		IBAT
Chondrichthyes	Chondrichthyes		•	EN		IBAT
Chondrichthyes	Chondrichthyes			EN		IBAT
Chondrichthyes	Chondrichthyes	Mobula alfredi	Reef Manta Ray	VU		IBAT
Chondrichthyes	Chondrichthyes	Mobula birostris		EN		IBAT
Chondrichthyes Mobula mobular Ray EN IBAT Chondrichthyes Mobula tarapacana Ray EN IBAT Chondrichthyes Mobula thurstoni Ray EN IBAT Chondrichthyes Mustelus griseus Smooth-hound EN IBAT Chondrichthyes Mustelus griseus Smooth-hound EN IBAT Chondrichthyes Mustelus Griseus Smooth-hound EN IBAT Chondrichthyes Mustelus Starspotted EN IBAT Chondrichthyes Direvilabiata Numbfish VU IBAT Chondrichthyes Narcine Iingula Chinese Numbfish VU IBAT Chondrichthyes Narcine Smallspot Numbfish VU IBAT Chondrichthyes Narke dipterygia Ray VU IBAT Chondrichthyes Narke dipterygia Spottail Sleeper Ray Chondrichthyes Narke japonica Sleeper Ray VU IBAT Chondrichthyes Narke japonica Shark VU IBAT Chondrichthyes Nepaprion Shark EN IBAT Chondrichthyes Negaprion acutidens Lemon Shark EN IBAT Chondrichthyes Notorynchus Sevengill Shark VU IBAT Chondrichthyes Odontaspis Smalltooth Sand VII IBAT	Chondrichthyes		Pygmy Devil	EN		IBAT
Chondrichthyes tarapacana Ray EN IBAT Chondrichthyes Mobula thurstoni Ray EN IBAT Chondrichthyes Mustelus griseus Spotless Smooth-hound EN IBAT Chondrichthyes Mustelus Mustelus Starspotted Smooth-hound EN IBAT Chondrichthyes Narcine Shortlip Numbfish VU IBAT Chondrichthyes Narcine lingula Chinese Numbfish VU IBAT Chondrichthyes Narcine Mustelus Mumbfish VU IBAT Chondrichthyes Narcine Ingula Spotlatial Sleeper Ray Chondrichthyes Narke dipterygia Spottail Sleeper Ray Chondrichthyes Narke japonica Sleeper Ray Chondrichthyes Nebrius Ferrugineus Shark VU IBAT Chondrichthyes Negaprion acutidens Sharptooth Lemon Shark EN IBAT Chondrichthyes Notorynchus cepedianus Sevengill Shark VU IBAT Chondrichthyes Odontaspis Smalltooth Sand VIII IBAT	Chondrichthyes	Mobula mobular	•	EN		IBAT
Chondrichthyes	Chondrichthyes			EN		IBAT
Chondrichthyes	Chondrichthyes	Mobula thurstoni		EN		IBAT
Chondrichthyes	Chondrichthyes	Mustelus griseus	•	EN		IBAT
Chondrichthyes brevilabiata Numbfish VU IBAT Chondrichthyes Narcine lingula Chinese Numbfish VU IBAT Chondrichthyes Narcine maculata Numbfish VU IBAT Chondrichthyes Narke dipterygia Spottail Sleeper Ray VU IBAT Chondrichthyes Narke japonica Japanese Sleeper Ray Chondrichthyes Nebrius Tawny Nurse Shark VU IBAT Chondrichthyes Negaprion acutidens Lemon Shark EN IBAT Chondrichthyes Notorynchus cepedianus Sevengill Shark VU IBAT Chondrichthyes Odontaspis Smalltooth Sand VII IBAT	Chondrichthyes		•	EN		IBAT
Chondrichthyes Narcine Ingula Numbfish VU IBAT Chondrichthyes Narcine Smallspot Numbfish VU IBAT Chondrichthyes Narke dipterygia Spottail Sleeper Ray VU IBAT Chondrichthyes Narke japonica Japanese Sleeper Ray VU IBAT Chondrichthyes Nebrius Tawny Nurse Shark VU IBAT Chondrichthyes Negaprion Shark EN IBAT Chondrichthyes Notorynchus cepedianus Sevengill Shark VU IBAT Chondrichthyes Odontaspis Smalltooth Sand VII IBAT	Chondrichthyes		•	VU		IBAT
Chondrichthyes Marke dipterygia Spottail Sleeper Ray VU IBAT Chondrichthyes Narke japonica Japanese Sleeper Ray VU IBAT Chondrichthyes Nebrius Ferrugineus Shark VU IBAT Chondrichthyes Negaprion acutidens Lemon Shark EN IBAT Chondrichthyes Notorynchus cepedianus Sevengill Shark VU IBAT Chondrichthyes Odontaspis Smalltooth Sand VII IBAT	Chondrichthyes	Narcine lingula		VU		IBAT
Chondrichthyes Narke dipterygia Ray Chondrichthyes Narke japonica Sleeper Ray VU IBAT Chondrichthyes Nebrius ferrugineus Shark VU IBAT Chondrichthyes Negaprion acutidens Chondrichthyes Notorynchus cepedianus Sevengill Shark VU IBAT Chondrichthyes Odontaspis Smalltooth Sand VII IBAT	Chondrichthyes		•	VU		IBAT
Chondrichthyes Narke Japonica Sleeper Ray VU IBAT Chondrichthyes Nebrius ferrugineus Shark Shark VU IBAT Chondrichthyes Negaprion acutidens Lemon Shark EN IBAT Chondrichthyes Notorynchus cepedianus Sevengill Shark VU IBAT Chondrichthyes Odontaspis Smalltooth Sand VII IBAT	Chondrichthyes	Narke dipterygia		VU		IBAT
Chondrichthyes	Chondrichthyes	Narke japonica		VU		IBAT
Chondrichthyes acutidens Lemon Shark Chondrichthyes Sevengill Shark Chondrichthyes Odontaspis Smalltooth Sand VII IBAT	Chondrichthyes			VU		IBAT
Chondrichthyes Cepedianus Sevengill Shark VU IBAT Chondrichthyes Odontaspis Smalltooth Sand VII IBAT	Chondrichthyes			EN		IBAT
Chondrichthyes	Chondrichthyes	•		VU		IBAT
	Chondrichthyes	•		VU		IBAT

Class	Scientific name	Common name	IUCN status	National Red List Status	Source
Chondrichthyes	Okamejei acutispina	Sharpspine Skate	VU		IBAT
Chondrichthyes	Okamejei boesemani	Boeseman's Skate	VU		IBAT
Chondrichthyes	Okamejei hollandi	Yellow Spotted Skate	VU		IBAT
Chondrichthyes	Paragaleus tengi	Straight-tooth Weasel Shark	EN		IBAT
Chondrichthyes	Platyrhina sinensis	Chinese Fanray	EN		IBAT
Chondrichthyes	Platyrhina tangi	Yellow-spotted Fanray	VU		IBAT
Chondrichthyes	Pristis zijsron	Green Sawfish	CR		IBAT
Chondrichthyes	Proscyllium habereri	Graceful Catshark	VU		IBAT
Chondrichthyes	Rhina ancylostoma	Bowmouth Guitarfish	CR		IBAT
Chondrichthyes	Rhincodon typus	Whale Shark	EN		IBAT
Chondrichthyes	Rhinobatos hynnicephalus	Ringed Guitarfish	EN		IBAT
Chondrichthyes	Rhinobatos schlegelii	Brown Guitarfish	CR		IBAT
Chondrichthyes	Rhinoptera javanica	Javanese Cownose Ray	EN		IBAT
Chondrichthyes	Rhinoptera jayakari	Oman Cownose Ray	EN		IBAT
Chondrichthyes	Rhizoprionodon acutus	Milk Shark	VU		IBAT
Chondrichthyes	Rhynchobatus australiae	Bottlenose Wedgefish	CR		IBAT
Chondrichthyes	Rhynchobatus djiddensis	Whitespotted Wedgefish	CR		IBAT
Chondrichthyes	Rhynchobatus immaculatus	Taiwanese Wedgefish	CR		IBAT
Chondrichthyes	Rhynchobatus laevis	Smoothnose Wedgefish	CR		IBAT
Chondrichthyes	Sphyrna lewini	Scalloped Hammerhead	CR		IBAT
Chondrichthyes	Sphyrna mokarran	Great Hammerhead	CR		IBAT
Chondrichthyes	Sphyrna zygaena	Smooth Hammerhead	VU		IBAT
Chondrichthyes	Squalus brevirostris	Japanese Shortnose Spurdog	EN		IBAT
Chondrichthyes	Squalus formosus	Taiwan Spurdog	EN		IBAT
Chondrichthyes	Squalus japonicus	Japanese Spurdog	EN		IBAT
Chondrichthyes	Squalus montalbani	Philippine Spurdog	VU		IBAT

Class	Scientific name	Common name	IUCN status	National Red List Status	Source
Chondrichthyes	Squatina formosa	Taiwan Angelshark	EN		IBAT
Chondrichthyes	Squatina japonica	Japanese Angelshark	CR		IBAT
Chondrichthyes	Squatina nebulosa	Clouded Angelshark	EN		IBAT
Chondrichthyes	Squatina tergocellatoides	Ocellated Angelshark	EN		IBAT
Chondrichthyes	Stegostoma tigrinum	Zebra Shark	EN		IBAT
Chondrichthyes	Taeniurops meyeni	Blotched Fantail Ray	VU		IBAT
Chondrichthyes	Telatrygon zugei	Pale-edge Sharpnose Ray	VU		IBAT
Chondrichthyes	Triaenodon obesus	Whitetip Reef Shark	VU		IBAT
Chondrichthyes	Triakis scyllium	Banded Houndshark	EN		IBAT
Chondrichthyes	Urolophus aurantiacus	Oriental Stingaree	VU		IBAT
Holothuroidea	Actinopyga miliaris	Harry Blackfish	VU		IBAT
Holothuroidea	Holothuria scabra	Golden Sandfish	EN		IBAT
Holothuroidea	Thelenota ananas	Pineapple Sea Cucumber	EN		IBAT
Hydrozoa	Millepora foveolata	Fire Coral	VU		IBAT
Hydrozoa	Millepora tuberosa		EN		IBAT
Lecanoromycetes	Gymnoderma insulare		EN		IBAT
Liliopsida	Paris polyphylla	Love Apple	VU		IBAT
Liliopsida	Trillium tschonoskii	Tschonoskii's Wakerobin	EN		IBAT
Magnoliopsida	Albizia retusa		LC	EN	IBAT, Taiwan Red List
Magnoliopsida	Cinnamomum austrosinense		LC	EN	IBAT
Magnoliopsida	Coldenia procumbens		LC	EN	IBAT
Magnoliopsida	Colubrina asiatica		LC	EN	IBAT
Magnoliopsida	Euryale ferox	Prickly Water Lily	LC	CR	IBAT
Magnoliopsida	Heritiera littoralis		LC	EN	IBAT
Magnoliopsida	Hydrolea zeylanica		LC	EN	IBAT
Magnoliopsida	Limnophila sessiliflora		LC	EN	IBAT

Magnoliopsida Lithocarpus formosanus formosanus CR CR IBAT Magnoliopsida Lithocarpus formosanus LC CR IBAT Magnoliopsida Magnolis kachirachirai kachirachirai kachirachirai EN EN IBAT Magnoliopsida Neolitsea villosa LC CR IBAT Magnoliopsida Perrocarpus indicus Burmese Rosewood EN IBAT Magnoliopsida Quercus aliena LC CR IBAT Magnoliopsida Traespesia populinea Portia Tree LC EN IBAT Malacostraca Geothelphusa yangminishan Yangmingshan EN IBAT IBAT Malacostraca Somanisthelph usa taiwanensis Sei Whale EN IBAT IBAT Mammalia Baleenoptera phosalenoptera physalus Sei Whale<	Class	Scientific name	Common name	IUCN status	National Red List Status	Source
Magnoliopsida Magnoliopsida kachirachirai LC EN IBAT EN IBAT Magnoliopsida Olax imbricata LC EN IBAT LC EN IBAT Magnoliopsida Piterocarpus Indicus Rosewood EN IBAT IBAT Magnoliopsida Piterocarpus Indicus Rosewood EN IBAT IBAT Magnoliopsida Thespesia populnea Portia Tree LC EN IBAT, Trinity DA IBAT Crab EN IBAT, Trinity DA IBAT Malacostraca Geothelphusa yangminshan Crab Crab EN IBAT Finisa Sea River Crab IBAT Malacostraca Nanhaipotamon formosanum Crab Crab EN UC Crab IBAT IBAT Malacostraca Somanniathelph Taiwan Waist Crab EN IBAT IBAT Mammalia Balaenoptera Dorealis Darealis Darealis Sei Whale EN IBAT Mammalia Balaenoptera physalus Pinysalus Piny	Magnoliopsida			CR	CR	IBAT
Magnoliopsida kachirachirai EN EN IBAT Magnoliopsida Noolitsea villosa LC CR IBAT Magnoliopsida Pierocarpus indicus Burmese Rosewood EN IBAT Magnoliopsida Pierocarpus indicus Burmese Rosewood EN IBAT Magnoliopsida Quercus ailena LC CR IBAT Magnoliopsida Thespesia populnea Portia Tree LC EN IBAT, Trinity DA Magnoliopsida Geothelphusa Yangminshan Crab EN IBAT, Trinity DA Malacostraca Romaniathelph sagminshan Crab EN IBAT Malacostraca Somanniathelph crab sa taiwanensis EN IBAT Malacostraca Somanniathelph crab sa taiwanensis EN IBAT Mammalia Balaenoptera borealis Sei Whale EN IBAT Mammalia Balaenoptera decelea Blue Whale EN IBAT Mammalia Manis Chinese CR VU IBAT Mammalia	Magnoliopsida	Litsea garciae		LC	CR	IBAT
Magnoliopsida Olax imbricata LC EN IBAT Magnoliopsida Pierocarpus indicus Burmese Rosewood EN IBAT Magnoliopsida Quercus aliena LC CR IBAT Magnoliopsida Thespesia populnea Portia Tree LC EN IBAT Malacostraca Geothelphusa yangminshan Yangmingshan Crab EN IBAT Malacostraca Nanhaipotamon formosanum Taiwan's South China Sea River Crab VU IBAT Malacostraca Somanniathelph usa taiwanensis Sei Whale EN IBAT Mammalia Balaenoptera borealis Sei Whale EN IBAT Mammalia Balaenoptera musculus Blue Whale EN IBAT Mammalia Balaenoptera physalus Fin Whale VU IBAT Mammalia Lutra lutra Eurasian Otter NT CR IBAT Mammalia Neophocaena silaeorierialis Finless Porpoise EN IBAT Mammalia Neophocaena phocaena phocaena phocaena phocaena phocaen	Magnoliopsida	•		EN	EN	IBAT
Magnoliopsida Pierocarpus indicus Burmese Rosewood EN IBAT Magnoliopsida Quercus aliena LC CR IBAT Magnoliopsida Thespesia populnea Portia Tree LC EN IBAT, Trinity DA Malacostraca Geothelphusa yangminshan Yangmingshan EN IBAT Malacostraca Nanhaipotamon formosanum Taiwan's South China Sea River Crab VU IBAT Malacostraca Somanniathelph usa taiwanensis Taiwan's South China Sea River Crab VU IBAT Mammalia Balaenoptera borealis Sei Whale EN IBAT Mammalia Balaenoptera borealis Bilue Whale EN IBAT Mammalia Balaenoptera physalus Fin Whale VU IBAT Mammalia Lutra lutra Eurasian Otter NT CR IBAT Mammalia Neophocaena physalus Finless Porpoise EN IBAT Mammalia Neophocaena phocaena phocaen	Magnoliopsida	Neolitsea villosa		LC	CR	IBAT
Magnoliopsida indicus Rosewood EN IBAT Magnoliopsida Quercus aliena LC CR IBAT Magnoliopsida Thespesia populnea Portia Tree LC EN IBAT, Trinity DA Malacostraca Geothelphusa yangminshan yangminshan formosanum Yangmingshan Crab EN IBAT Malacostraca Somanniathelph usa taiwanensis Taiwan's South China Sea River Crab VU IBAT Mammalia Balaenoptera 	Magnoliopsida	Olax imbricata		LC	EN	IBAT
Magnoliopsida Thespesia populnea Portia Tree LC EN IBAT, Trinity DA Malacostraca Geothelphusa yangminshan crab yu U IBAT IBAT Mammalia Balaenoptera musculus balaenoptera musculus balaenoptera musculus balaenoptera physalus physalus pentadactyla physalus crab yangminshan daminshan crab yangminshan crab yu IBAT VU IBAT Mammalia Lutra lutra Eurasian Otter NT CR IBAT IBAT Mammalia Manis Pentadactyla Pangolin Crab yangminshan yangminshan dasaeorientalis pentadactyla Pangolin Pangolin Pangolin Pangolin yangminshan yangminsh	Magnoliopsida	,		EN		IBAT
Magnoliopsida populnea Portia free LC EN IBAT, Timity DA Malacostraca Geothelphusa yangminshan formosanum Yangmingshan Crab EN IBAT Malacostraca Nanhaipotamon formosanum Taiwan's South Chia Sea River Crab VU IBAT Malacostraca Somanniathelph usa taiwanensis Taiwan Waist Crab EN IBAT Mammalia Balaenoptera borealis Blue Whale EN IBAT Mammalia Balaenoptera musculus Blue Whale EN IBAT Mammalia Balaenoptera physalus Fin Whale VU IBAT Mammalia Lutra lutra Eurasian Otter NT CR IBAT Mammalia Manis Dentadactyla Chinese CR VU IBAT Mammalia Neophocaena aliacorientalis Narrow-ridged Finless Porpoise EN IBAT Mammalia Neophocaena phocaenoides Princes Porpoise VU IBAT Mammalia Physeter macrocephalus Sperm Whale VU IBAT Mammalia Pteropus dasymalus Ryukyu Flying <td>Magnoliopsida</td> <td>Quercus aliena</td> <td></td> <td>LC</td> <td>CR</td> <td>IBAT</td>	Magnoliopsida	Quercus aliena		LC	CR	IBAT
Malacostraca yangminshan Crab EN IBAT Malacostraca Nanhaipotamon formosanum Taiwan's South China Sea River Crab VU IBAT Malacostraca Somanniathelph usa taiwanensis Taiwan Waist Crab EN IBAT Mammalia Balaenoptera borealis Sei Whale EN IBAT Mammalia Balaenoptera musculus Blue Whale EN IBAT Mammalia Balaenoptera musculus Fin Whale VU IBAT Mammalia Lutra lutra Eurasian Otter NT CR IBAT Mammalia Lutra lutra Eurasian Otter NT CR IBAT Mammalia Neophocaena asiaeorientalis Narrow-ridged Finless Porpoise EN IBAT Mammalia Neophocaena phocaena phocaenoides Finless Porpoise EN IBAT Mammalia Physeter macrocephalus Sperm Whale VU IBAT Mammalia Prionailurus bengalensis Leopard Cat LC EN IBAT Mammalia Prioragiurus Mainland Leopard Cat LC EN IBAT Mammalia<	Magnoliopsida	•	Portia Tree	LC	EN	IBAT, Trinity DA
Malacostraca Nanhapotamon formosanum formosanum China Sea River Crab VU IBAT Malacostraca Somanniathelph usa taiwanensis usa taiwanensis va taiwanensis va taiwanensis va tordalis EN IBAT Mammalia Balaenoptera borealis Sei Whale EN IBAT Mammalia Balaenoptera musculus Blue Whale EN IBAT Mammalia Balaenoptera physalus Fin Whale VU IBAT Mammalia Lutra lutra Eurasian Otter NT CR IBAT Mammalia Manis pentadactyla Chinese pentadactyla CR VU IBAT Mammalia Neophocaena asiaeorientalis Narrow-ridged Finless Porpoise EN IBAT Mammalia Neophocaena phocaenoides Indo-Pacific Finless Porpoise VU IBAT Mammalia Physeter macrocephalus Mainland Leopard Cat LC EN IBAT Mammalia Prionailurus bengalensis Leopard Cat LC EN IBAT Mammalia Pirsepus dasymallus Fox VU CR IBAT Mammalia Rusa unicolor Sambar VU CR IBAT Mammalia Prionailurus penalis Humpback penalis CR IBAT Mammal	Malacostraca	,		EN		IBAT
Malacostraca usa taiwanensis Crab EN IBAT Mammalia Balaenoptera borealis Sei Whale EN IBAT Mammalia Balaenoptera musculus Blue Whale EN IBAT Mammalia Balaenoptera physalus Fin Whale VU IBAT Mammalia Lutra lutra Eurasian Otter NT CR IBAT Mammalia Manis Chinese CR VU IBAT Mammalia Neophocaena asiaeorientalis Finless Porpoise EN IBAT Mammalia Neophocaena phocaenoides Indo-Pacific Finless Porpoise VU IBAT Mammalia Physeter macrocephalus Sperm Whale VU IBAT Mammalia Prionailurus Mainland Leopard Cat LC EN IBAT Mammalia Pieropus dasymallus Ryukyu Flying VU CR IBAT Mammalia Rusa unicolor Sambar VU IBAT Mammalia Rusa unicolor Sambar VU IBAT Mammalia Vespertilio Asiantic Black Bear VU EN IBAT Mammalia Vespertilio Asian LC EN IBAT Merostomata Tachyple	Malacostraca	•	China Sea River	VU		IBAT
Mammalia borealis Sel Whale EN IBAT Mammalia Balaenoptera musculus Blue Whale EN IBAT Mammalia Balaenoptera physalus Fin Whale VU IBAT Mammalia Lutra lutra Eurasian Otter NT CR IBAT Mammalia Manis pentadactyla Chinese Pangolin CR VU IBAT Mammalia Neophocaena asiaeorientalis Narrow-ridged Finless Porpoise EN IBAT Mammalia Neophocaena phocaenoides Indo-Pacific Finless Porpoise VU IBAT Mammalia Physeter macrocephalus Sperm Whale VU IBAT Mammalia Prionailurus bengalensis Mainland Leopard Cat LC EN IBAT Mammalia Preropus dasymalus Ryukyu Flying Fox VU CR IBAT Mammalia Rusa unicolor Sambar VU CR IBAT Mammalia Vasa chinensis sp. Taiwanese CR IBAT Mammalia Ursus thibetanus Asiatic Black Bear VU EN IBAT Mammalia Vespertilio sinensis Particolored Bat LC EN IBAT Merostomata Tachypleus tridentatus Tri-spin	Malacostraca	•		EN		IBAT
Mammalia musculus Bile vinale EN IBAT Mammalia Balaenoptera physalus Fin Whale VU IBAT Mammalia Lutra lutra Eurasian Otter NT CR IBAT Mammalia Manis pentadactyla Chinese Pangolin CR VU IBAT Mammalia Neophocaena asiaeorientalis Narrow-ridged En IBAT IBAT Mammalia Neophocaena phocaenoides Finless Porpoise VU IBAT Mammalia Physeter macrocephalus Sperm Whale VU IBAT Mammalia Prionailurus hongalensis Leopard Cat LC EN IBAT Mammalia Perropus dasymallus Ryukyu Flying VU CR IBAT Mammalia Rusa unicolor Sambar VU CR IBAT Mammalia Sousa chinensis sp. Taiwanese CR IBAT Mammalia Ursus thibetanus Asiatic Black Bear VU EN IBAT Mammalia Vespertilio sinensis Particolored Bat LC EN IBAT Merostomata Tachypleus tridentatus Tri-spine Horseshoe Crab EN IBAT	Mammalia	•	Sei Whale	EN		IBAT
Mammalia physalus Fin Vinale VU IBAT Mammalia Lutra lutra Eurasian Otter NT CR IBAT Mammalia Manis pentadactyla Chinese Pangolin CR VU IBAT Mammalia Neophocaena asiaeorientalis Narrow-ridged Finless Porpoise EN IBAT Mammalia Neophocaena phocaenoides Indo-Pacific Finless Porpoise VU IBAT Mammalia Physeter macrocephalus Sperm Whale VU IBAT Mammalia Prionailurus bengalensis Mainland Leopard Cat LC EN IBAT Mammalia Pteropus qasymallus Ryukyu Flying Fox VU CR IBAT Mammalia Rusa unicolor Sambar VU IBAT Mammalia Sousa chinensis sp. Taiwanese CR IBAT Mammalia Ursus thibetanus Asiatic Black Bear VU EN IBAT Mammalia Vespertilio sinensis Asian Particolored Bat LC EN IBAT Merostomata Tachypleus tridentatus Tri-spine Horseshoe Crab EN IBAT	Mammalia	•	Blue Whale	EN		IBAT
Mammalia Manis pentadactyla Chinese Pangolin CR VU IBAT Mammalia Neophocaena asiaeorientalis Narrow-ridged Finless Porpoise EN IBAT Mammalia Neophocaena phocaenoides Indo-Pacific Finless Porpoise VU IBAT Mammalia Physeter macrocephalus Sperm Whale VU IBAT Mammalia Prionailurus bengalensis Mainland Leopard Cat LC EN IBAT Mammalia Pteropus dasymallus Ryukyu Flying Fox VU CR IBAT Mammalia Rusa unicolor Sambar VU IBAT Mammalia Sousa chinensis sp. Humpback CR CR IBAT Mammalia Ursus thibetanus Asiatic Black Bear VU EN IBAT Mammalia Vespertilio sinensis Asian Particolored Bat LC EN IBAT Merostomata Tachypleus tridentatus Tri-spine Horseshoe Crab EN IBAT	Mammalia	•	Fin Whale	VU		IBAT
Mammalia pentadactyla Pangolin CR VU IBAT Mammalia Neophocaena asiaeorientalis Narrow-ridged Finless Porpoise EN IBAT Mammalia Neophocaena phocaenoides Indo-Pacific Finless Porpoise VU IBAT Mammalia Physeter macrocephalus Sperm Whale VU IBAT Mammalia Prionailurus bengalensis Mainland Leopard Cat LC EN IBAT Mammalia Pteropus dasymallus Ryukyu Flying Fox VU CR IBAT Mammalia Rusa unicolor Sambar VU IBAT Mammalia Sousa chinensis sp. Taiwanese Humpback Taiwanensis CR IBAT Mammalia Ursus thibetanus Asiatic Black Bear VU EN IBAT Mammalia Vespertilio sinensis Asian Particolored Bat LC EN IBAT Merostomata Tachypleus tridentatus Tri-spine Horseshoe Crab EN IBAT	Mammalia	Lutra lutra	Eurasian Otter	NT	CR	IBAT
Mammalia asiaeorientalis Finless Porpoise EN IBAT Mammalia Neophocaena phocaenoides Finless Porpoise VU IBAT Mammalia Physeter macrocephalus Sperm Whale VU IBAT Mammalia Prionailurus bengalensis Mainland Leopard Cat LC EN IBAT Mammalia Pteropus dasymallus Ryukyu Flying Fox VU CR IBAT Mammalia Rusa unicolor Sambar VU IBAT Mammalia Sousa chinensis sp. Humpback Sp. Humpback Dolphin CR IBAT Mammalia Ursus thibetanus Asiatic Black Bear VU EN IBAT Mammalia Vespertilio sinensis Asian Particolored Bat LC EN IBAT Merostomata Tachypleus tridentatus Tri-spine Horseshoe Crab EN IBAT Myxini Eptatretus EN IBAT	Mammalia			CR	VU	IBAT
Mammaliaphocaenoides phocaenoidesFinless PorpoiseVUIBATMammaliaPhyseter macrocephalusSperm WhaleVUIBATMammaliaPrionailurus bengalensisMainland Leopard CatLCENIBATMammaliaPteropus dasymallusRyukyu Flying FoxVUCRIBATMammaliaRusa unicolorSambarVUIBATMammaliaSousa chinensis ssp. Humpback TaiwanensisTaiwanese DolphinIBATMammaliaUrsus thibetanusAsiatic Black BearVUENIBATMammaliaVespertilio sinensisAsian Particolored BatLCENIBATMerostomataTachypleus tridentatusTri-spine Horseshoe CrabENIBATMyxiniEptatretusFNIBAT	Mammalia			EN		IBAT
MammaliaPrionailurus bengalensisMainland Leopard CatLCENIBATMammaliaPteropus dasymallusRyukyu Flying FoxVUCRIBATMammaliaRusa unicolorSambarVUIBATMammaliaSousa chinensis ssp. Humpback TaiwanensisTaiwanese Humpback DolphinCRIBATMammaliaUrsus thibetanusAsiatic Black BearVUENIBATMammaliaVespertilio sinensisAsian Particolored BatLCENIBATMerostomataTachypleus tridentatusTri-spine Horseshoe CrabENIBAT	Mammalia	•		VU		IBAT
MammaliabengalensisLeopard CatLCENIBATMammaliaPteropus dasymallusRyukyu Flying FoxVUCRIBATMammaliaRusa unicolorSambarVUIBATMammaliaSousa chinensis ssp. Humpback DolphinCRIBATMammaliaUrsus thibetanusAsiatic Black BearVUENIBATMammaliaVespertilio sinensisAsian Particolored BatLCENIBATMerostomataTachypleus tridentatusTri-spine Horseshoe CrabENIBATMyxiniEptatretusENIBAT	Mammalia		Sperm Whale	VU		IBAT
Mammalia dasymallus Fox VU CR IBAT Mammalia Rusa unicolor Sambar VU IBAT Mammalia Sousa chinensis ssp. Humpback Ssp. Taiwanesis Dolphin CR IBAT Mammalia Ursus thibetanus Bear VU EN IBAT Mammalia Vespertilio sinensis Asian Particolored Bat LC EN IBAT Merostomata Tachypleus tridentatus Tri-spine Horseshoe Crab EN IBAT Myxini Eptatretus EN IBAT	Mammalia			LC	EN	IBAT
Mammalia Sousa chinensis ssp. Humpback Ssp. Humpback Dolphin CR IBAT Mammalia Ursus thibetanus Bear Asiatic Black Bear VU EN IBAT Mammalia Vespertilio sinensis Asian Particolored Bat LC EN IBAT Merostomata Tachypleus tridentatus Tri-spine Horseshoe Crab EN IBAT Myxini Eptatretus EN IBAT	Mammalia			VU	CR	IBAT
Mammalia ssp. Taiwanensis Humpback Dolphin CR IBAT Mammalia Ursus thibetanus Asiatic Black Bear VU EN IBAT Mammalia Vespertilio sinensis Asian Particolored Bat LC EN IBAT Merostomata Tachypleus tridentatus Tri-spine Horseshoe Crab EN IBAT Myxini Eptatretus EN IBAT	Mammalia	Rusa unicolor	Sambar	VU		IBAT
Mammalia Vespertilio sinensis Asian Particolored Bat VC EN IBAT Merostomata Tachypleus tridentatus Tri-spine Horseshoe Crab EN IBAT Myxini Eptatretus FN IBAT	Mammalia	ssp.	Humpback	CR		IBAT
Merostomata Sinensis Particolored Bat Fin BAT Merostomata Tachypleus tridentatus Horseshoe Crab Fin BAT Myxini Eptatretus Fin BAT BAT BAT	Mammalia	Ursus thibetanus		VU	EN	IBAT
Myxini Eptatretus Horseshoe Crab EN IBAT	Mammalia			LC	EN	IBAT
MIXINI ' FIN IBAT	Merostomata			EN		IBAT
	Myxini	•		EN		IBAT

Class	Scientific name	Common name	IUCN status	National Red List Status	Source
Pinopsida	Podocarpus costalis		EN	CR	IBAT
Polypodiopsida	Salvinia natans	Floating Fern	LC	CR	IBAT
Reptilia	Caretta caretta	Loggerhead Turtle	VU		IBAT
Reptilia	Dermochelys coriacea	Leatherback Turtle	VU		IBAT
Reptilia	Eretmochelys imbricata	Hawksbill Turtle	CR		IBAT
Reptilia	Hebius miyajimae	Maki's Keelback	VU	EN	IBAT
Reptilia	Lepidochelys olivacea	Olive Ridley Turtle	VU		IBAT
Reptilia	Mauremys mutica	Yellow Pond Turtle	CR		IBAT
Reptilia	Mauremys sinensis	Chinese Stripe- necked Turtle	CR		IBAT
Reptilia	Myrrophis chinensis	Chinese Mud Snake	LC	EN	IBAT

Chinensis Snake

Note: CR = Critically Endangered, EN = Endangered, VU = Vulnerable, NT = Near Threatened, LC = Least Concern, DD = Data Deficient Source: Mott MacDonald, 2023; IBAT, 2023; IUCN; 2023

B. Critical habitat species assessment for criterion 2

 Table B.2: Critical habitat species assessment for candidate species for Criterion 2

Class	Scientific name	Common name	Restricted range	Source
Actinopterygii	Acanthopagrus taiwanensis	Taiwan Picnic Seabream	Yes	Baseline surveys for Project Mercury / Yunlin, IBAT
Actinopterygii	Bothus assimilis		Yes	IBAT
Actinopterygii	Cirrhimuraena yuanding		Yes	IBAT
Actinopterygii	Cirricaecula macdowelli		Yes	IBAT
Actinopterygii	Engyprosopon parvipectorale		Yes	IBAT
Actinopterygii	Brachysomophis longipinnis		Yes	IBAT
Actinopterygii	Callechelys kuro		Yes	IBAT
Actinopterygii	Myripristis formosa		Yes	IBAT
Actinopterygii	Oligolepis formosanus		Yes	IBAT
Actinopterygii	Pseudorhombus ctenosquamis		Yes	IBAT
Actinopterygii	Cirrimaxilla formosa	Taiwanese Barbel Moray	Yes	IBAT
Actinopterygii	Conger macrocephalus		Yes	IBAT
Actinopterygii	Gymnothorax shaoi		Yes	IBAT
Actinopterygii	Muraenichthys hattae		Yes	IBAT
Actinopterygii	Ophichthus brevicaudatus		Yes	IBAT
Actinopterygii	Ophichthus retrodorsalis		Yes	IBAT
Actinopterygii	Scolecenchelys fuscapenis	Black Tailed Worm Eel	Yes	IBAT
Actinopterygii	Symphurus leucochilus		Yes	IBAT
Actinopterygii	Symphurus longirostris	Long-snout Tonguefish	Yes	IBAT
Amphibia	Buergeria choui	Yaeyama Kajika Frog	Yes	
Chrondrichthyes	Etmopterus splendidus	Splendid Lanternshark	Yes	IBAT
Chrondrichthyes	Cirrhoscyllium formosanum	Taiwan Saddled Carpetshark	Yes	IBAT
Chrondrichthyes	Hemitriakis complicofasciata	Ocellate Topeshark	Yes	IBAT
Chrondrichthyes	Hemitrygon bennetti	Bennett's Stingray	Yes	IBAT
Chrondrichthyes	Rhynchobatus immaculatus	Taiwanese Wedgefish	Yes	IBAT
Chrondrichthyes	Squatina formosa	Taiwan Angelshark	Yes	IBAT
Insecta	Acrida formosana	Taiwan Cone-headed Grasshopper	Yes	IBAT
Malacostraca	Metanephrops formosanus	Formosa Lobster	Yes	IBAT
Mammalia	Anourosorex yamashinai	Taiwanese Mole Shrew	Yes	IBAT
Mammalia	Apodemus semotus	Taiwan Field Mouse	Yes	IBAT
Mammalia	Arielulus torquatus	Necklace Sprite	Yes	IBAT
Mammalia	Macaca cyclopis	Formosan Rock Macaque	Yes	IBAT
Mammalia	Murina puta	Taiwanese Tube-nosed Bat	Yes	IBAT
Mammalia	Niviventer coninga	Spiny Taiwan Niviventer	Yes	IBAT
Mammalia	Sousa chinensis ssp. Taiwanensis	Taiwanese Humpback Dolphin	Yes	IBAT
Myxini	Eptatretus cheni		Yes	IBAT
Myxini	Eptatretus chinensis		Yes	IBAT
Myxini	Eptatretus fernholmi		Yes	IBAT
Myxini	Eptatretus nelsoni		Yes	IBAT
Myxini	Eptatretus sheni		Yes	IBAT

Class	Scientific name	Common name	Restricted range	Source
Myxini	Eptatretus taiwanae		Yes	IBAT
Myxini	Eptatretus wisneri		Yes	IBAT
Myxini	Eptatretus yangi		Yes	IBAT
Myxini	Myxine formosana		Yes	IBAT
Myxini	Myxine kuoi		Yes	IBAT
Reptilia	Scincella formosensis	Van Denburgh's Ground Skink	Yes	IBAT
Reptilia	Takydromus formosanus	Formosa Grass Lizard	Yes	IBAT
Reptilia	Takydromus sauteri	Koshun Grass Lizard	Yes	IBAT

Source: Mott MacDonald, 2023; IBAT, 2023; IUCN, 2023

C. Critical habitat species assessment for criterion 3

Table C.3: Critical habitat species assessment for candidate species for Criterion 3

Actinopterygii Acemtrogobius caminus Tropical Sand Goby Full migrant IBAT Actinopterygii Applica bezonensis Pullippine Mottled Eel Full migrant IBAT Actinopterygii Angulle bezonensis Philippine Mottled Eel Full migrant IBAT Actinopterygii Angulle bezonensis Philippine Mottled Eel Full migrant IBAT Actinopterygii Angulle bezonensis Philippine Mottled Eel Full migrant IBAT Actinopterygii Angulle migrant Half-macked Harbert Cardinalthia Full migrant IBAT Actinopterygii Angune migrandeaus Half-macked Harbert Cardinalthia Full migrant IBAT Actinopterygii Angune migrantia Bhart IBAT Actinopterygii Angune migrantia Bhart IBAT Actinopterygii Angune migrantia Bhart IBAT Actinopterygii Angune bezonensi Barrowa IBAT Actinopterygii Angune Barrowa IBAT Actinopterygii Barrowa IBA	Class	Scientific name	Common name	Migratory pattern	n Source
Actinopterygii Alepisarura ferox Long Snouled Lancetfish Full migrant IBAT Actinopterygii Angulia biochor Shortin Eel Full migrant IBAT Actinopterygii Angulia hizonarus Philippine Mottled Eel Full migrant IBAT Actinopterygii Angulia hizonarus Philippine Mottled Eel Full migrant IBAT Actinopterygii Angulia hizonarus Harlanded Cardinaffish Full migrant Trinity EIA, IBAT Actinopterygii Apogna semilineatus Harlanded Cardinaffish Full migrant IBAT Actinopterygii Apogna semilineatus Harlanded Harlanded Harlanded Harlanded Shirenside Full migrant IBAT Actinopterygii Aberinoranus isourousus Hardyhead Shivenside Full migrant IBAT Actinopterygii Angulia biochor Shortin Eel Full migrant IBAT Actinopterygii Angulia biochor Philippine Mottled Eel Full migrant IBAT Actinopterygii Angulia biochor Philippine Mottled Eel Full migrant IBAT Actinopterygii Angulia biochor Shortin Eel Full migrant IBAT Actinopterygii Angulia biochor Philippine Mottled Eel Full migrant IBAT Actinopterygii Angulia biochor Philippine Mottled Eel Full migrant IBAT Actinopterygii Angulia biochor Philippine Mottled Eel Full migrant IBAT Actinopterygii Angulia biochor Philippine Mottled Eel Full migrant IBAT Actinopterygii Angulia biochor Philippine Mottled Eel Full migrant IBAT Actinopterygii Angulia biochor Philippine Mottled Eel Full migrant IBAT Actinopterygii Angulia biochor Philippine Mottled Eel Full migrant IBAT Actinopterygii Angulia biochor Philippine Mottled Eel Full migrant IBAT Actinopterygii Angulia biochor Philippine Mottled Eel Full migrant IBAT Actinopterygii Angulia biochor Philippine Mottled Eel Full migrant IBAT Actinopterygii Angulia biochor Philippine Mottled Eel Full migrant IBAT Actinopterygii Angulia biochor Philippine Mottled Eel Full migrant IBAT Actinopterygii Angulia biochor Philippine Mottled Eel Full migrant IBAT Actinopterygii Angulia biochor Philippine Mottled Eel Full migrant IBAT Actinopterygii Angulia biochor Philippine Ph	Actinopterygii	Acanthocybium solandri	Wahoo	Full migrant	Baseline surveys for Project Mercury / Yunlin, IBAT, IBAT
Actinopterygii Anguilla bicolor Shortin Eel Full migrant IBAT Actinopterygii Anguilla bicolor Shortin Eel Full migrant IBAT Actinopterygii Anguilla purconass Philippine Mottled Eel Full migrant IBAT Actinopterygii Apogen sentifinatus Half-ineed Cardinaltiish Full migrant IBAT Actinopterygii Agryanpeleous herrigmmus Half-need Hatchethish Full migrant IBAT Actinopterygii Agryanpeleous herrigmmus Half-need Hatchethish Full migrant IBAT Actinopterygii Agryanpeleous herrigmmus Half-need Biverside Full migrant IBAT Actinopterygii Acentropobius carninus Topical Sand Goby Full migrant IBAT Actinopterygii Agentinopterygii Agribanus ferox Long Snouted Lancetlish Full migrant IBAT Actinopterygii Agribanus ferox Long Snouted Lancetlish Full migrant IBAT Actinopterygii Anguilla bizonensis Philippine Mottled Eel Full migrant IBAT Actinopterygii Anguilla bizonensis Philippine Mottled Eel Full migrant IBAT Actinopterygii Anguilla bizonensis Philippine Mottled Eel Full migrant IBAT Actinopterygii Anguilla bizonensis Halfineed Cardinaltish Full migrant IBAT Actinopterygii Anguilla pizonensis Caunosus Halfineed Cardinaltish Full migrant IBAT Actinopterygii Anguilla pizonensis Porticus Philippineed Parcetlish Full migrant IBAT Actinopterygii Bursha gyrinoides Green Humphead Parcetlish Full migrant IBAT Actinopterygii Bursha gyrinoides Green Humphead Parcetlish Full migrant IBAT Actinopterygii Bursha gyrinoides Green Humphead Parcetlish Fu	Actinopterygii	Acentrogobius caninus	Tropical Sand Goby	Full migrant	IBAT
Actinopterygi Anguilla luzonensis Philippine Mottled Eel Full migrant IBAT Actinopterygi Anguilla marmonata Hall-inacd Cardinaffah Full migrant IBAT Actinopterygi Anguilla marmonata Hall-inacd Cardinaffah Full migrant IBAT Actinopterygi Antherinomona facunosus Hardyhead Silvenside Full migrant IBAT Actinopterygi Anguilla buzonensis Philippine Mottled Eel Full migrant IBAT Actinopterygi Anguilla buzonensis Philippine Mottled Eel Full migrant IBAT Actinopterygi Anguilla buzonensis Philippine Mottled Eel Full migrant IBAT Actinopterygi Anguilla buzonensis Philippine Mottled Eel Full migrant IBAT Actinopterygi Anguilla buzonensis Philippine Mottled Eel Full migrant IBAT Actinopterygi Anguilla buzonensis Philippine Mottled Eel Full migrant IBAT Actinopterygi Anguilla buzonensis Philippine Mottled Eel Full migrant IBAT Actinopterygi Anguilla buzonensis Philippine Mottled Eel Full migrant IBAT Actinopterygi Anguilla buzonensis Philippine Mottled Eel Full migrant IBAT Actinopterygi Anguilla paramonata Matter Buzonensis Pull migrant IBAT Actinopterygi Auxis rochei Bullet Tuna Full migrant IBAT Actinopterygi Auxis rochei Bullet Tuna Full migrant IBAT Actinopterygi Auxis rochei Bullet Tuna Full migrant IBAT Actinopterygi Auxis thezard Frigate Tuna Full migrant IBAT Actinopterygi Auxis thezard Frigate Tuna Full migrant IBAT Actinopterygi Busis busis Conservation Mottled Eel Full migrant IBAT Actinopterygi Busis busis Conservation Mottled Eel Full migrant IBAT Actinopterygi Busis busis Conservation Mottled Eel Full migrant IBAT Actinopterygi Busis busis Conservation Mottled Eel Full migrant IBAT Actinopterygi Busis busis Conservation Pull migrant IBAT Actinopterygi Busis busis Conservation Pull migrant IBAT Actinopterygi Busis and pointers Ambourt P	Actinopterygii	Alepisaurus ferox	Long Snouted Lancetfish	Full migrant	IBAT
Actinopterygii Anguilla marmorata Marbied Eel Full migrant Triniy ElA, IBAT Actinopterygii Apogon serailineatus Half-ined Cardinaffish Full migrant IBAT Actinopterygii Arbaninomorus lucunosus Hardyhead Silverside Full migrant IBAT Actinopterygii Anguilla bloolor Shortfin Eel Full migrant IBAT Actinopterygii Anguilla tuzoreansis Philippine Mottled Eel Full migrant IBAT Actinopterygii Anguilla tuzoreansis Philippine Mottled Eel Full migrant IBAT Actinopterygii Apogon serailimotus Half-inade Cardinalifah Full migrant IBAT Actinopterygii Apogon serailimotus Half-inade Cardinalifah Full migrant IBAT Actinopterygii Autoreansis Philippine Mottled Eel Full migrant IBAT Actinopterygii Autoreansis Ipanicus Dusky Meagre Full migrant IBAT Actinopterygii Autoreansis Ipanicus Dusky Meagre Full migrant IBAT Actinopterygii Autoreansis Ipanicus Dusky Meagre Full migrant IBAT Actinopterygii Bathysobius Macuse Berome Fillippine Philippine IBAT Actinopterygii Bathysobius Macuse Berome Fillippine Philippine IBAT Actinopterygii Bathysobius Macuse Berome Fillippine Philippine IBAT Actinopterygii Bathysobius Macuse Berome Philippine IBAT Actinopterygii Bathysobius Macuse Berome Philippine IBAT Actinopterygii Bathysobius Macuse Berome Philippine IBAT Actinopterygii Bostrychus Beromes Philippine IBAT Actinopterygii Bostrychus Beromes Philip	Actinopterygii	Anguilla bicolor	Shortfin Eel	Full migrant	IBAT
Actinopterygi Apogon semilineatus Half-lined Cardinaffsh Full migrant Trinity EIA, IBAT Actinopterygi Apogon semilineatus Half-lined Cardinaffsh Full migrant IBAT Actinopterygi Acentrogobius canirus Tropical Sand Goby Full migrant IBAT Actinopterygi Acentrogobius canirus Tropical Sand Goby Full migrant IBAT Actinopterygi Apullia bizotor Actinopterygi Apullia bizotor Actinopterygi Apullia bizotor Shortin Eel Full migrant IBAT Actinopterygi Angulilia Dizotoris Actinopterygi Angulilia Dizotoris Actinopterygi Angulilia Dizotoris Actinopterygi Angulilia Auzonaris Actinopterygi Angulilia Marconaris Actinopterygi Angulilia Auzonaris Actinopterygi Angulilia Auzonaris Actinopterygi Angulilia Auzonaris Actinopterygi Angulia Auzonaris Actinopterygi Angulia Auzonaris Actinopterygi Angunia Auzonaris	Actinopterygii	Anguilla luzonensis	Philippine Mottled Eel	Full migrant	IBAT
Actinopterygii Argyrepelecus hernigymnus Half-naked Hatchelfish Full migrant IBAT Actinopterygii Acentrogobius canimus Tropical Sand Goby Full migrant IBAT Actinopterygii Alegiseurus Ferox Long Snoured Lancerlish Full migrant IBAT Actinopterygii Angulia bicolor Shortlin Eel Full migrant IBAT Actinopterygii Apogon semilineatus Half-lined Cardinalfish Full migrant IBAT Actinopterygii Apogon semilineatus Half-lined Silverside Full migrant IBAT Actinopterygii Autherinonorus facurosus Hardyhead Silverside Full migrant IBAT Actinopterygii Angunica Japanese Eel Full migrant IBAT Actinopterygii Angunica Japanese Eel Full migrant IBAT Actinopterygii Autis inpromis Japanese Eel Full migrant IBAT Actinopterygii Autis inpromis Japanese Eel Full migrant IBAT Actinopterygii Autis thacard Frigate Tuna Full migrant IBAT Actinopterygii Auxis thacard Frigate Tuna Full migrant IBAT Actinopterygii Avanus grammapomus Brown Frillin Full migrant IBAT Actinopterygii Bathygobius tusuus Brown Frillin Full migrant IBAT Actinopterygii Bobomelopon muricatum Green Humphead Parrotiish Full migrant IBAT Actinopterygii Bobomelopon muricatum Green Humphead Parrotiish Full migrant IBAT Actinopterygii Busis sminass Four-eyed Siepeer Full migrant IBAT Actinopterygii Busis sminass Four-eyed Siepeer Full migrant IBAT Actinopterygii Busis sminass Four-eyed Siepeen Full migrant IBAT Actinopterygii Busis sminass Four-eyed Siepeen Full migrant IBAT Actinopterygii Busis sminass Four-eyed Siepeen Full migrant IBAT Actinopterygii Busis sminass Full Full migrant IBAT Actinopterygii Busis sminass Full Full migrant IBAT Actinopterygi	Actinopterygii	Anguilla marmorata	Marbled Eel	Full migrant	IBAT
Actinoptergiji Athennomons facunosus Hardyhead Silverside Full migrant IBAT Actinoptergiji Acentropôbius carinus Tropical Sand Goby Full migrant IBAT Actinoptergiji Alepisaurus ferox Long Snouted Lancetish Full migrant IBAT Actinoptergiji Anguilla bicolor Shortfin Eel Full migrant IBAT Actinoptergiji Anguilla bicolor Shortfin Eel Full migrant IBAT Actinoptergiji Anguilla bicolor Shortfin Eel Full migrant IBAT Actinoptergiji Anguilla mamorata Marbied Eel Full migrant IBAT Actinoptergiji Anguilla mamorata Marbied Eel Full migrant IBAT Actinoptergiji Anguilla mamorata Half-lined Cardinalfish Full migrant IBAT Actinoptergiji Anguilla mamorata Half-lined Cardinalfish Full migrant IBAT Actinoptergiji Angunpeliscus hemigymnus Half-naked Hatcheffish Full migrant IBAT Actinoptergiji Ankis rochel Bullet Tuna Full migrant IBAT Actinoptergiji Ankis rochel Bullet Tuna Full migrant IBAT Actinoptergiji Anguilla japonica Japanese Eel Full migrant IBAT Actinoptergiji Anguilla japonica Dusky Meagre Full migrant IBAT Actinoptergiji Avasus grammepomus Dusky Meagre Full migrant IBAT Actinoptergiji Avasus grammepomus Full migrant IBAT Actinoptergiji Avasus grammepomus Full migrant IBAT Actinoptergiji Beritopsema pterotum Skinnycheek Lanterfilsh Full migrant IBAT Actinoptergiji Beritopsema pterotum Skinnycheek Lanterfilsh Full migrant IBAT Actinoptergiji Boltometopon muricatum Green Humphead Parrottish Full migrant IBAT Actinoptergiji Boltometopon muricatum Green Humphead Parrottish Full migrant IBAT Actinoptergiji Boltometopon muricatum Green Humphead Parrottish Full migrant IBAT Actinoptergiji Bultis bultis Crimson-tipped Güdgeon Full migrant IBAT Actinoptergiji Crianal geschua Davis Scaleless Worm Goby Full migrant IBAT Actinoptergiji Crimand pachua Davis Scaleless Worm Goby Full migrant IBAT Actinoptergiji Crimand pachua Da	Actinopterygii	Apogon semilineatus	Half-lined Cardinalfish	Full migrant	Trinity EIA, IBAT
Actinopterygii Acentrogobius caninus Tropical Sand Goby Full migrant IBAT Actinopterygii Alegisaurus ferox Long Snouted Lancetish Full migrant IBAT Actinopterygii Anguilla bizolor Shortfin Eel Full migrant IBAT Actinopterygii Anguilla bizolors Shortfin Eel Full migrant IBAT Actinopterygii Anguilla bizonensis Philippine Mottled Eel Full migrant IBAT Actinopterygii Anguilla marmorata Marbied Eel Full migrant IBAT Actinopterygii Apogon semilineatus Half-Inaded Cardinallish Full migrant Trinity EIA, IBAT Actinopterygii Apogone semilineatus Half-Inaded Hatchetish Full migrant IBAT Actinopterygii Angropelecus hemigymnus Half-Naked Hatchetish Full migrant IBAT Actinopterygii Angropelecus hemigymnus Half-Naked Hatchetish Full migrant IBAT Actinopterygii Angropelecus hemigymnus Half-Naked Hatchetish Full migrant IBAT Actinopterygii Angropelecus hemigymnus Ibarrosusus Hardyhead Silverside Full migrant IBAT Actinopterygii Angropelecus hemigymnus Japanese Eel Full migrant IBAT Actinopterygii Angropelecus japonicus Dusky Meagre Full migrant IBAT Actinopterygii Auxis thezard Frigate Tuna Full migrant IBAT Actinopterygii Auxis thezard Frigate Tuna Full migrant IBAT Actinopterygii Collie mystus Osbeek's Grenadier Anchovy Full migrant IBAT Actinopterygii Bathypobius insensis Brown Frillfin Full migrant IBAT Actinopterygii Benthosema pterotum Skinnycheek Lanternfish Full migrant IBAT Actinopterygii Benthosema pterotum Skinnycheek Lanternfish Full migrant IBAT Actinopterygii Bushaka gyrinoides Green-backed Gudgeon Full migrant IBAT Actinopterygii Bushaka gyrinoides Green-backed Gudgeon Full migrant IBAT Actinopterygii Bushaka gyrinoides Green-backed Gudgeon Full migrant IBAT Actinopterygii Collie nasus Japanese Grenadier Anchovy Full migrant IBAT Actinopterygii Collie nasus Japanese Grenadier Anchovy Full migrant IBAT Actinopterygii Collie nasus Japanese Grenadier Anchovy Full migrant IBAT Actinopterygii Collie nasus Japanese Grenadier Anchovy Full migrant IBAT Actinopterygii Collie nasus Japanese Grenadier Anchovy Full migrant I	Actinopterygii	Argyropelecus hemigymnus	Half-naked Hatchetfish	Full migrant	IBAT
Actinopterygii Alepisaurus farox Long Snouted Lancetfish Full migrant IBAT Actinopterygii Anguilla luzonensis Philippine Mottled Eel Full migrant IBAT Actinopterygii Anguilla luzonensis Philippine Mottled Eel Full migrant IBAT Actinopterygii Anguilla luzonensis Philippine Mottled Eel Full migrant IBAT Actinopterygii Anguilla mamorata Marbed Eel Full migrant IBAT Actinopterygii Anguilla mamorata Half-naked Hatchetfish Full migrant IBAT Actinopterygii Argyropelecus hemigymnus Half-naked Hatchetfish Full migrant IBAT Actinopterygii Ausis rochel Bullet Tuna Full migrant IBAT Actinopterygii Anguilla japonica Japanese Eel Full migrant IBAT Actinopterygii Argyrosomus japonicus Dusky Meagre Full migrant IBAT Actinopterygii Ausis thazard Fingate Tuna Full migrant IBAT Actinopterygii Ausis thazard Fingate Tuna Full migrant IBAT Actinopterygii Avavous grammepomus Senedier Anchovy Full migrant IBAT Actinopterygii Avavous grammepomus Full migrant IBAT Actinopterygii Bullet Succus Brown Friillin Full migrant IBAT Actinopterygii Bullet Succus Green Humphead Parrottish Full migrant IBAT Actinopterygii Bullet Succus Green Humphead Parrottish Full migrant IBAT Actinopterygii Bullet Succus Japanese Greender Anchovy Full migrant IBAT Actinopterygii Bullet Succus Japanese Greender Anchovy Full migrant IBAT Actinopterygii Collien nasus Japanese Greender Anchovy Full migrant IBAT Actinopterygii Collien sasus Japanese Greender Anchovy Full migrant IBAT Actinopterygii Caecula pterygera Finny Snake-eel Full migrant IBAT Actinopterygii Caecula pterygera Finny Snake-eel Full migrant IBAT Actinopterygii Caecula pterygera Finny Snake-eel Full migrant IBAT Actinopterygii Chanodichtiys erytropterus Rediin Culter Full migrant IBAT Actinopt	Actinopterygii	Atherinomorus lacunosus	Hardyhead Silverside	Full migrant	IBAT
Actinopterygii Anguilla bicolor Shortfin Eel Full migrant IBAT Actinopterygii Anguilla hizonensis Philippine Mottled Eel Full migrant IBAT Actinopterygii Anguilla marmorata Marbied Eel Full migrant IBAT Actinopterygii Anguilla marmorata Marbied Eel Full migrant IBAT Actinopterygii Angyropelecus hemigymnus Half-naked Hatchetrish Full migrant IBAT Actinopterygii Angyropelecus hemigymnus Half-naked Hatchetrish Full migrant IBAT Actinopterygii Anberinomora Iacunosus Hardyhead Silverside Full migrant IBAT Actinopterygii Anusis rochei Bullet Tuna Full migrant IBAT Actinopterygii Angurisoomus japonicus Japanese Eel Full migrant IBAT Actinopterygii Angurisoomus japonicus Dusky Meagre Full migrant IBAT Actinopterygii Angurosomus Full migrant IBAT Actinopterygii Barthyoobius fuscus Brown Frillfin Full migrant IBAT Actinopterygii Barthyoobius fuscus Brown Frillfin Full migrant IBAT Actinopterygii Barthyoobius fuscus Brown Frillfin Full migrant IBAT Actinopterygii Barthosoma pterotum Skinnycheek Lanternfish Full migrant IBAT Actinopterygii Bobtometopon muricatum Green Humphead Parrottish Full migrant IBAT Actinopterygii Busks ayrinoides Green-backed Gudgeon Full migrant IBAT Actinopterygii Busks ayrinoides Green-backed Gudgeon Full migrant IBAT Actinopterygii Busks amboinensis Anbon Gudgeon Full migrant IBAT Actinopterygii Colien assus Japanese Greander Anchony Full migrant IBAT Actinopterygii Colien assus Japanese Greander Anchony Full migrant IBAT Actinopterygii Colien assaeltii Hasselt's Flap-headed Goby Full migrant IBAT Actinopterygii Colien assaeltii Hasselt's Flap-headed Goby Full migrant IBAT Actinopterygii Colanodichtys eythropterus Rediin Culter Full migrant IBAT Actinopterygii Colanodichtys eythropterus Rediin Culter Full migrant IBAT	Actinopterygii	Acentrogobius caninus	Tropical Sand Goby	Full migrant	IBAT
Actinopterygii Anguilla luzonensis Philippine Mottled Eel Full migrant IBAT Actinopterygii Anguilla marmorata Marbled Eel Full migrant IBAT Actinopterygii Anguilla marmorata Marbled Eel Full migrant IBAT Actinopterygii Anguilla marmorata Half-ined Cardinalfish Full migrant Trinnity EIA, IBAT Actinopterygii Atteninomorus lacunosus Hardyhead Silverside Full migrant IBAT Actinopterygii Auxis rochei Bullet Tuna Full migrant IBAT Actinopterygii Auxis rochei Bullet Tuna Full migrant IBAT Actinopterygii Auxis rochei Bullet Tuna Full migrant IBAT Actinopterygii Auxis marmorus Bezunosus Dusky Meagre Full migrant IBAT Actinopterygii Auxis thazard Frigate Tuna Full migrant IBAT Actinopterygii Auxis thazard Frigate Tuna Full migrant IBAT Actinopterygii Auxis susus Brown Frillin Full migrant IBAT Actinopterygii Avaous grammepomus Full migrant IBAT Actinopterygii Bathyobius fuscus Brown Frillin Full migrant IBAT Actinopterygii Bathyobius fuscus Brown Frillin Full migrant IBAT Actinopterygii Bolbometopon muricatum Skinnycheek Lanternfish Full migrant IBAT Actinopterygii Bolbometopon muricatum Skinnycheek Lanternfish Full migrant IBAT Actinopterygii Bullet Skinnensis Four-eyed Sleeper Full migrant IBAT Actinopterygii Bullet Skinnensis Four-eyed Sleeper Full migrant IBAT Actinopterygii Bullet Skinnensis Four-eyed Sleeper Full migrant IBAT Actinopterygii Bullet Skinnensis Ambon Gudgeon Full migrant IBAT Actinopterygii Collie nasus Japanese Grenadler Anchovy Full migrant IBAT Actinopterygii Collie nasus Japanese Grenadler Anchovy Full migrant IBAT Actinopterygii Collie nasus Japanese Grenadler Anchovy Full migrant IBAT Actinopterygii Caecula pterygera Finny Snake-eel Full migrant IBAT Actinopterygii C	Actinopterygii	Alepisaurus ferox	Long Snouted Lancetfish	Full migrant	IBAT
Actinopterygii Anguilla marmorata Marbled Eel Full migrant IBAT Actinopterygii Apogon semilimeatus Half-Ined Cardinalfish Full migrant Trinity EIA, IBAT Actinopterygii Argyropelecus hemigymus Half-naked Hatchetfish Full migrant IBAT Actinopterygii Auxis rochei Bullet Tuna Full migrant IBAT Actinopterygii Anguilla japonica Japanese Eel Full migrant IBAT Actinopterygii Anguilla japonica Japanese Eel Full migrant IBAT Actinopterygii Argyrosomus japonicus Dusky Meagre Full migrant IBAT Actinopterygii Auxis thazard Frigate Tuna Full migrant IBAT Actinopterygii Auxis thazard Frigate Tuna Full migrant IBAT Actinopterygii Collia mystus Osbeck's Grenadier Anchovy Full migrant IBAT Actinopterygii Bathyophius fuscus Brown Frillfin Full migrant IBAT Actinopterygii Bathyophius fuscus Brown Frillfin Full migrant IBAT Actinopterygii Bolbometopon muricatum Green Humphead Parroffish Full migrant IBAT Actinopterygii Bolbometopon muricatum Green Humphead Parroffish Full migrant IBAT Actinopterygii Bunaka gyrinoides Green-backed Gudgeon Full migrant IBAT Actinopterygii Collia nasus Japanese Grenadier Anchovy Full migrant IBAT Actinopterygii Collia nasus Japanese Grenadier Anchovy Full migrant IBAT Actinopterygii Collia nasus Japanese Grenadier Anchovy Full migrant IBAT Actinopterygii Collia nasus Japanese Grenadier Anchovy Full migrant IBAT Actinopterygii Collia nasus Japanese Grenadier Anchovy Full migrant IBAT Actinopterygii Caecula pterygera Finny Snake-eel Full migrant IBAT Actinopterygii Collia nasus Japanese Grenadier Anchovy Full migrant IBAT Actinopterygii Canacolichitys erythropterus Redific Culter Full migrant IBAT Actinopterygii Chanoadichitys erythropterus Redific Culter Full migrant IBAT	Actinopterygii	Anguilla bicolor	Shortfin Eel	Full migrant	IBAT
Actinopterygii Apgropelecus hemigymnus Half-lined Cardinalfish Full migrant Trinity EIA, IBAT Actinopterygii Argyropelecus hemigymnus Half-naked Hatcheffish Full migrant IBAT Actinopterygii Auxis rochei Bullet Tuna Full migrant IBAT Actinopterygii Angulle japonica Japanese Eel Full migrant IBAT Actinopterygii Argyrosomus japonicus Dusky Meagre Full migrant IBAT Actinopterygii Argyrosomus japonicus Dusky Meagre Full migrant IBAT Actinopterygii Avxis thazard Frigate Tuna Full migrant IBAT Actinopterygii Avxis thazard Frigate Tuna Full migrant IBAT Actinopterygii Avxis thazard Frigate Tuna Full migrant IBAT Actinopterygii Baltygobius fuscus Brown Frillfin Full migrant IBAT Actinopterygii Baltygobius fuscus Green Humphead Parrotfish Full migrant IBAT Actinopterygii Baltygobius fuscus Four-eyed Sleeper Full migrant IBAT Actinopterygii Baltya gyrinoides Green-backed Gudgeon Full migrant IBAT Actinopterygii Bults amboinensis Ambon Gudgeon Full migrant IBAT Actinopterygii Bults amboinensis Ambon Gudgeon Full migrant IBAT Actinopterygii Bults buts Crimson-tipped Gudgeon Full migrant IBAT Actinopterygii Collia nasus Japanese Grenadier Anchovy Full migrant IBAT Actinopterygii Caecula pterygera Finny Snake-eel Full migrant IBAT Actinopterygii Caragobius urolepis Scaleless Worm Goby Full migrant IBAT Actinopterygii Channa gaehua Dwaf Snakehead Full migrant IBAT Actinopterygii Channa gaehua Dwaf Snakehead Full migrant IBAT Actinopterygii Channa peronuta Propositionus Rediin Culter Full migrant IBAT Actinopterygii Channa peronua Propositionus Rediin Culter Full migrant IBAT	Actinopterygii	Anguilla luzonensis	Philippine Mottled Eel	Full migrant	IBAT
Actinopterygii Argyropelecus hemigymnus Half-naked Hatchetlish Full migrant IBAT Actinopterygii Atherinomorus lacunosus Hardyhead Silverside Full migrant IBAT Actinopterygii Ausis rochei Bullet Tuna Full migrant IBAT Actinopterygii Anguilla japonica Japanese Eel Full migrant IBAT Actinopterygii Argyrosomus japonicus Dusky Meagre Full migrant IBAT Actinopterygii Ausis thazard Frigate Tuna Full migrant IBAT Actinopterygii Avasus grammepomus Osbeck's Grenadier Anchovy Full migrant IBAT Actinopterygii Barbygobius fuscus Brown Frillfin Full migrant IBAT Actinopterygii Barbygobius fuscus Brown Frillfin Full migrant IBAT Actinopterygii Barbhosema pterotum Skinnycheek Lanternlish Full migrant IBAT Actinopterygii Boshometopon muricatum Green Humphead Parrotlish Full migrant IBAT Actinopterygii Bunaka gyrinoides Green-backed Gudgeon Full migrant IBAT Actinopterygii Busis amboinensis Ambon Gudgeon Full migrant IBAT Actinopterygii Busis amboinensis Ambon Gudgeon Full migrant IBAT Actinopterygii Busis butis Crimson-tipped Gudgeon Full migrant IBAT Actinopterygii Busis butis Crimson-tipped Gudgeon Full migrant IBAT Actinopterygii Caecula pterygera Finny Snake-eel Full migrant IBAT Actinopterygii Caecula pterygera Finny Snake-eel Full migrant IBAT Actinopterygii Caragobius wrolepis Scaleless Worm Goby Full migrant IBAT Actinopterygii Channa gachua Dwaf Snakehead Full migrant IBAT Actinopterygii Caragobius urolepis Scaleless Worm Goby Full migrant IBAT Actinopterygii Channa gachua Dwaf Snakehead Full migrant IBAT Actinopterygii Chanodichthys erythropterus Redlin Culter Full migrant IBAT	Actinopterygii	Anguilla marmorata	Marbled Eel	Full migrant	IBAT
Actinopterygii Atherinomorus lacunosus Hardyhead Silverside Full migrant IBAT Actinopterygii Auxis rochei Bullet Tuna Full migrant IBAT Actinopterygii Anguilla japonica Japanese Eel Full migrant IBAT Actinopterygii Argyrosomus japonicus Dusky Meagre Full migrant IBAT Actinopterygii Auxis thazard Frigate Tuna Full migrant IBAT Actinopterygii Auxis thazard Frigate Tuna Full migrant IBAT Actinopterygii Awaous grammepomus Full migrant IBAT Actinopterygii Bathygobius fuscus Brown Frillfin Full migrant IBAT Actinopterygii Bathygobius fuscus Brown Frillfin Full migrant IBAT Actinopterygii Bolbometopon muricatum Green Humphead Parrottish Full migrant IBAT Actinopterygii Bolbometopon muricatum Green Humphead Parrottish Full migrant IBAT Actinopterygii Bulnaka gyrinoides Green-backed Gudgeon Full migrant IBAT Actinopterygii Bulis ambionensis Ambon Gudgeon Full migrant IBAT Actinopterygii Bulis autis Crimson-tipped Gudgeon Full migrant IBAT Actinopterygii Bulis bulis Crimson-tipped Gudgeon Full migrant IBAT Actinopterygii Calla nasus Japanese Grenadier Anchovy Full migrant IBAT Actinopterygii Calla nasus Japanese Grenadier Anchovy Full migrant IBAT Actinopterygii Callogobius hassellii Hassellt's Flap-headed Goby Full migrant IBAT Actinopterygii Callogobius hassellii Hassellt's Flap-headed Goby Full migrant IBAT Actinopterygii Callogobius hassellii Hassellt's Flap-headed Goby Full migrant IBAT Actinopterygii Callogobius hassellii Hassellt's Flap-headed Goby Full migrant IBAT Actinopterygii Chanad gachua Dwaf Snakehead Full migrant IBAT Actinopterygii Chanadichthys erythropterus Redfin Culter Full migrant IBAT Actinopterygii Chanadichthys erythropterus Redfin Culter Full migrant IBAT	Actinopterygii	Apogon semilineatus	Half-lined Cardinalfish	Full migrant	Trinity EIA, IBAT
Actinopterygii Auxis rochel Bullet Tuna Full migrant IBAT Actinopterygii Angyrosomus japonicus Dusky Meagre Full migrant IBAT Actinopterygii Angyrosomus japonicus Dusky Meagre Full migrant IBAT Actinopterygii Actinopterygii Colila mystus Osbeck's Grenadier Anchovy Full migrant IBAT Actinopterygii Bathyspobius fuscus Brown Friliffin Full migrant IBAT Actinopterygii Bathyspobius fuscus Brown Friliffin Full migrant IBAT Actinopterygii Bolbometopon muricatum Green Humphead Parrotlish Full migrant IBAT Actinopterygii Boshyrchus sinensis Four-eyed Sleeper Full migrant IBAT Actinopterygii Butis sunboinensis Ambon Gudgeon Full migrant IBAT Actinopterygii Butis butis Crimson-tipped Gudgeon Full migrant IBAT Actinopterygii Butis butis Crimson-tipped Gudgeon Full migrant IBAT Actinopterygii Butis butis Crimson-tipped Gudgeon Full migrant IBAT Actinopterygii Caecula pterygera Finny Snake-eel Full migrant IBAT Actinopterygii Caleoptius hassettii Hassetts Flap-headed Goby Full migrant IBAT Actinopterygii Caragobius hassettii Hassetts Flap-headed Goby Full migrant IBAT Actinopterygii Caragobius urolepis Scaleless Worm Goby Full migrant IBAT Actinopterygii Channa gachua Dwarf Snakehead Full migrant IBAT	Actinopterygii	Argyropelecus hemigymnus	Half-naked Hatchetfish	Full migrant	IBAT
Actinopterygii Anguilla japonica Japanese Eel Full migrant IBAT, Taiwan Red List Actinopterygii Argyrosomus japonicus Dusky Meagre Full migrant IBAT Actinopterygii Auxis thazard Frigate Tuna Full migrant IBAT Actinopterygii Coilia mystus Osbeck's Grenadier Anchovy Full migrant IBAT Actinopterygii Awaous grammepomus Full migrant IBAT Actinopterygii Bathygobius fuscus Brown Frillfin Full migrant IBAT Actinopterygii Benthosema pterotum Skinnycheek Lanternfish Full migrant IBAT Actinopterygii Bolibometopon muricatum Green Humphead Parrotfish Full migrant IBAT Actinopterygii Bostrychus sinensis Four-eyed Sleeper Full migrant IBAT Actinopterygii Bunaka gyrinoides Green-backed Gudgeon Full migrant IBAT Actinopterygii Butis amboinensis Ambon Gudgeon Full migrant IBAT Actinopterygii Butis butis Crimson-tipped Gudgeon Full migrant IBAT Actinopterygii Butis butis Crimson-tipped Gudgeon Full migrant IBAT Actinopterygii Coilia nasus Japanese Grenadier Anchovy Full migrant IBAT Actinopterygii Caleuda pterygera Finny Snake-eel Full migrant IBAT Actinopterygii Callogobius hasseltii Hasselt's Flap-headed Goby Full migrant IBAT Actinopterygii Canagobius urolepis Scaleless Worm Goby Full migrant IBAT Actinopterygii Channa gachua Dwarf Snakehead Full migrant IBAT	Actinopterygii	Atherinomorus lacunosus	Hardyhead Silverside	Full migrant	IBAT
Actinopterygii Argyrosomus japonicus Dusky Meagre Full migrant IBAT Actinopterygii Auxis thazard Frigate Tuna Full migrant IBAT Actinopterygii Awaous grammepomus Full migrant IBAT Actinopterygii Bathygobius fuscus Brown Frillfin Full migrant IBAT Actinopterygii Benthosema pterotum Skinnycheek Lanternfish Full migrant IBAT Actinopterygii Bostrychus sinensis Four-eyed Sieeper Full migrant IBAT Actinopterygii Butis amboinensis Ambon Gudgeon Full migrant IBAT Actinopterygii Butis amboinensis Ambon Gudgeon Full migrant IBAT Actinopterygii Colila nasus Japanese Grenadier Anchovy Full migrant IBAT Actinopterygii Caliogobius hasseltii Hasselt's Flap-headed Goby Full migrant IBAT Actinopterygii Caragobius nasus Scaleless Worm Goby Full migrant IBAT Actinopterygii Caragobius urolepis Scaleless Worm Goby Full migrant IBAT Actinopterygii Channa gachua Dwarf Snakehead Full migrant IBAT	Actinopterygii	Auxis rochei	Bullet Tuna	Full migrant	IBAT
Actinopterygii Butis amboinensis Amountersygii Butis abutis Crimson-tipped Gudgeon Full migrant IBAT Actinopterygii Butis abutis Crimson-tipped Gudgeon Full migrant IBAT Actinopterygii Butis abutis Crimson-tipped Gudgeon Full migrant IBAT Actinopterygii Colila mysus Princepterygii Butis arboinensis Fundader Actinopterygii Butis abutis Crimson-tipped Gudgeon Full migrant IBAT Actinopterygii Colila mysus Sinensis Fundader Actinopterygii Butis abutis Crimson-tipped Gudgeon Full migrant IBAT Actinopterygii Butis butis Crimson-tipped Gudgeon Full migrant IBAT Actinopterygii Colila nasus Japanese Grenadier Anchovy Full migrant IBAT Actinopterygii Callogobius hasseltii Hasselt's Flap-headed Goby Full migrant IBAT Actinopterygii Caragobius urolepis Scaleless Worm Goby Full migrant IBAT Actinopterygii Channa gachua Dwarf Snakehead Full migrant IBAT Actinopterygii Channa gachua Dwarf Snakehead Full migrant IBAT Actinopterygii Channa fachua Dwarf Snakehead Full migrant IBAT	Actinopterygii	Anguilla japonica	Japanese Eel	Full migrant	IBAT, Taiwan Red List
Actinopterygii Collia mystus Osbeck's Grenadier Anchovy Full migrant IBAT Actinopterygii Awaous grammepomus Full migrant IBAT Actinopterygii Bathygobius fuscus Brown Frillfin Full migrant IBAT Actinopterygii Benthosema pterotum Skinnycheek Lanternfish Full migrant Baseline surveys for Project Mercury / Yunlin, Trinity EIA, IBAT, Trinity DA Actinopterygii Bolbometopon muricatum Green Humphead Parrotfish Full migrant IBAT Actinopterygii Bostrychus sinensis Four-eyed Sleeper Full migrant IBAT Actinopterygii Bunaka gyrinoides Green-backed Gudgeon Full migrant IBAT Actinopterygii Butis amboinensis Ambon Gudgeon Full migrant IBAT Actinopterygii Butis butis Crimson-tipped Gudgeon Full migrant IBAT Actinopterygii Collia nasus Japanese Grenadier Anchovy Full migrant IBAT Actinopterygii Caecula pterygera Finny Snake-eel Full migrant IBAT Actinopterygii Caragobius urolepis Scaleless Worm Goby Full migrant IBAT Actinopterygii Channa gachua Dwarf Snakehead Full migrant IBAT Actinopterygii Channa gachua Beatin Dwarf Snakehead Full migrant IBAT Actinopterygii Channa gachua Beatin Dwarf Snakehead Full migrant IBAT Actinopterygii Channa gachua Beatin Dwarf Snakehead Full migrant IBAT Actinopterygii Channa gachua Beatin Dwarf Snakehead Full migrant IBAT Actinopterygii Channa gachua Beatin Dwarf Snakehead Full migrant IBAT Actinopterygii Stiphodon percnopterygionus Redfin Culter Full migrant IBAT	Actinopterygii	Argyrosomus japonicus	Dusky Meagre	Full migrant	IBAT
Actinopterygii Awaous grammepomus Full migrant IBAT Actinopterygii Bathygobius fuscus Brown Frillfin Full migrant IBAT Actinopterygii Benthosema pterotum Skinnycheek Lanternfish Full migrant Baseline surveys for Project Mercury / Yunlin, Trinity EIA, IBAT, Trinity DA Actinopterygii Bolbometopon muricatum Green Humphead Parrotfish Full migrant IBAT Actinopterygii Bostrychus sinensis Four-eyed Sleeper Full migrant IBAT Actinopterygii Bunaka gyrinoides Green-backed Gudgeon Full migrant IBAT Actinopterygii Butis amboinensis Ambon Gudgeon Full migrant IBAT Actinopterygii Butis butis Crimson-tipped Gudgeon Full migrant IBAT Actinopterygii Coilia nasus Japanese Grenadier Anchovy Full migrant IBAT Actinopterygii Caecula pterygera Finny Snake-eel Full migrant IBAT Actinopterygii Caragobius urolepis Scaleless Worm Goby Full migrant IBAT Actinopterygii Channa gachua Dwarf Snakehead Full migrant IBAT Actinopterygii Chanodichthys erythropterus Redfin Culter Full migrant IBAT Actinopterygii Stiphodon percnopterygionus	Actinopterygii	Auxis thazard	Frigate Tuna	Full migrant	IBAT
Actinopterygii Bathygobius fuscus Brown Frillfin Full migrant Baseline surveys for Project Mercury / Yunlin, Trinity EIA, IBAT, Trinity DA Actinopterygii Benthosema pterotum Skinnycheek Lanternfish Full migrant Baseline surveys for Project Mercury / Yunlin, Trinity EIA, IBAT, Trinity DA Actinopterygii Bolbometopon muricatum Green Humphead Parrotfish Full migrant IBAT Actinopterygii Bostrychus sinensis Four-eyed Sleeper Full migrant IBAT Actinopterygii Butis amboinensis Ambon Gudgeon Full migrant IBAT Actinopterygii Butis amboinensis Ambon Gudgeon Full migrant IBAT Actinopterygii Butis butis Crimson-tipped Gudgeon Full migrant IBAT Actinopterygii Collia nasus Japanese Grenadier Anchovy Full migrant IBAT Actinopterygii Caecula pterygera Finny Snake-eel Full migrant IBAT Actinopterygii Callogobius hasseltii Hasselt's Flap-headed Goby Full migrant IBAT Actinopterygii Caragobius urolepis Scaleless Worm Goby Full migrant IBAT Actinopterygii Channa gachua Dwarf Snakehead Full migrant IBAT Actinopterygii Chanodichthys erythropterus Redfin Culter Full migrant IBAT Actinopterygii Chanodichthys erythropterus Redfin Culter Full migrant IBAT Actinopterygii Stiphodon percnopterygionus	Actinopterygii	Coilia mystus	Osbeck's Grenadier Anchovy	Full migrant	IBAT
Actinopterygii Benthosema pterotum Skinnycheek Lanternfish Full migrant IBAT Actinopterygii Bolbometopon muricatum Green Humphead Parrotfish Full migrant IBAT Actinopterygii Bostrychus sinensis Four-eyed Sleeper Full migrant IBAT Actinopterygii Bunaka gyrinoides Green-backed Gudgeon Full migrant IBAT Actinopterygii Butis amboinensis Ambon Gudgeon Full migrant IBAT Actinopterygii Butis butis Crimson-tipped Gudgeon Full migrant IBAT Actinopterygii Coilia nasus Japanese Grenadier Anchovy Full migrant IBAT Actinopterygii Caecula pterygera Finny Snake-eel Full migrant IBAT Actinopterygii Callogobius hasseltii Hasselt's Flap-headed Goby Full migrant IBAT Actinopterygii Caragobius urolepis Scaleless Worm Goby Full migrant IBAT Actinopterygii Channa gachua Dwarf Snakehead Full migrant IBAT Actinopterygii Channa gachua Dwarf Snakehead Full migrant IBAT Actinopterygii Chanodichthys erythropterus Redfin Culter Full migrant IBAT Actinopterygii Stiphodon percnopterygionus Full migrant IBAT Actinopterygii Stiphodon percnopterygionus	Actinopterygii	Awaous grammepomus		Full migrant	IBAT
Actinopterygii Bostrychus sinensis Four-eyed Sleeper Full migrant IBAT Actinopterygii Bunaka gyrinoides Green-backed Gudgeon Full migrant IBAT Actinopterygii Butis amboinensis Ambon Gudgeon Full migrant IBAT Actinopterygii Butis butis Crimson-tipped Gudgeon Full migrant IBAT Actinopterygii Coilia nasus Japanese Grenadier Anchovy Full migrant IBAT Actinopterygii Caecula pterygera Finny Snake-eel Full migrant IBAT Actinopterygii Callogobius hasseltii Hasselt's Flap-headed Goby Full migrant IBAT Actinopterygii Caragobius urolepis Scaleless Worm Goby Full migrant IBAT Actinopterygii Channa gachua Dwarf Snakehead Full migrant IBAT Actinopterygii Chanodichthys erythropterus Redfin Culter Full migrant IBAT Actinopterygii Stiphodon percnopterygionus Full migrant IBAT Actinopterygii Stiphodon percnopterygionus Full migrant IBAT	Actinopterygii	Bathygobius fuscus	Brown Frillfin	Full migrant	IBAT
Actinopterygii Bostrychus sinensis Four-eyed Sleeper Full migrant IBAT Actinopterygii Bunaka gyrinoides Green-backed Gudgeon Full migrant IBAT Actinopterygii Butis amboinensis Ambon Gudgeon Full migrant IBAT Actinopterygii Butis butis Crimson-tipped Gudgeon Full migrant IBAT Actinopterygii Coilia nasus Japanese Grenadier Anchovy Full migrant IBAT Actinopterygii Caecula pterygera Finny Snake-eel Full migrant IBAT Actinopterygii Callogobius hasseltii Hasselt's Flap-headed Goby Full migrant IBAT Actinopterygii Caragobius urolepis Scaleless Worm Goby Full migrant IBAT Actinopterygii Channa gachua Dwarf Snakehead Full migrant IBAT Actinopterygii Chanodichthys erythropterus Redfin Culter Full migrant IBAT Actinopterygii Stiphodon percnopterygionus Full migrant IBAT	Actinopterygii	Benthosema pterotum	Skinnycheek Lanternfish	Full migrant	Baseline surveys for Project Mercury / Yunlin, Trinity EIA, IBAT, Trinity DA
Actinopterygii Butis amboinensis Ambon Gudgeon Full migrant IBAT Actinopterygii Butis butis Crimson-tipped Gudgeon Full migrant IBAT Actinopterygii Coilia nasus Japanese Grenadier Anchovy Full migrant IBAT Actinopterygii Caecula pterygera Finny Snake-eel Full migrant IBAT Actinopterygii Callogobius hasseltii Hasselt's Flap-headed Goby Full migrant IBAT Actinopterygii Caragobius urolepis Scaleless Worm Goby Full migrant IBAT Actinopterygii Channa gachua Dwarf Snakehead Full migrant IBAT Actinopterygii Chanodichthys erythropterus Redfin Culter Full migrant IBAT Actinopterygii Stiphodon percnopterygionus Full migrant IBAT	Actinopterygii	Bolbometopon muricatum	Green Humphead Parrotfish	Full migrant	IBAT
Actinopterygii Butis amboinensis Ambon Gudgeon Full migrant IBAT Actinopterygii Butis butis Crimson-tipped Gudgeon Full migrant IBAT Actinopterygii Coilia nasus Japanese Grenadier Anchovy Full migrant IBAT Actinopterygii Caecula pterygera Finny Snake-eel Full migrant IBAT Actinopterygii Callogobius hasseltii Hasselt's Flap-headed Goby Full migrant IBAT Actinopterygii Caragobius urolepis Scaleless Worm Goby Full migrant IBAT Actinopterygii Channa gachua Dwarf Snakehead Full migrant IBAT Actinopterygii Chanodichthys erythropterus Redfin Culter Full migrant IBAT Actinopterygii Stiphodon percnopterygionus Full migrant IBAT	Actinopterygii	Bostrychus sinensis	Four-eyed Sleeper	Full migrant	IBAT
Actinopterygii Butis butis Crimson-tipped Gudgeon Full migrant IBAT Actinopterygii Coilia nasus Japanese Grenadier Anchovy Full migrant IBAT Actinopterygii Caecula pterygera Finny Snake-eel Full migrant IBAT Actinopterygii Callogobius hasseltii Hasselt's Flap-headed Goby Full migrant IBAT Actinopterygii Caragobius urolepis Scaleless Worm Goby Full migrant IBAT Actinopterygii Channa gachua Dwarf Snakehead Full migrant IBAT Actinopterygii Chanodichthys erythropterus Redfin Culter Full migrant IBAT Actinopterygii Stiphodon percnopterygionus Full migrant IBAT	Actinopterygii	Bunaka gyrinoides	Green-backed Gudgeon	Full migrant	IBAT
Actinopterygii Coilia nasus Japanese Grenadier Anchovy Full migrant IBAT Actinopterygii Caecula pterygera Finny Snake-eel Full migrant IBAT Actinopterygii Callogobius hasseltii Hasselt's Flap-headed Goby Full migrant IBAT Actinopterygii Caragobius urolepis Scaleless Worm Goby Full migrant IBAT Actinopterygii Channa gachua Dwarf Snakehead Full migrant IBAT Actinopterygii Chanodichthys erythropterus Redfin Culter Full migrant IBAT Actinopterygii Stiphodon percnopterygionus Full migrant IBAT	Actinopterygii	Butis amboinensis	Ambon Gudgeon	Full migrant	IBAT
Actinopterygii Caecula pterygera Finny Snake-eel Full migrant IBAT Actinopterygii Callogobius hasseltii Hasselt's Flap-headed Goby Full migrant IBAT Actinopterygii Caragobius urolepis Scaleless Worm Goby Full migrant IBAT Actinopterygii Channa gachua Dwarf Snakehead Full migrant IBAT Actinopterygii Chanodichthys erythropterus Redfin Culter Full migrant IBAT Actinopterygii Stiphodon percnopterygionus Full migrant IBAT	Actinopterygii	Butis butis	Crimson-tipped Gudgeon	Full migrant	IBAT
Actinopterygii Callogobius hasseltii Hasselt's Flap-headed Goby Full migrant IBAT Actinopterygii Caragobius urolepis Scaleless Worm Goby Full migrant IBAT Actinopterygii Channa gachua Dwarf Snakehead Full migrant IBAT Actinopterygii Chanodichthys erythropterus Redfin Culter Full migrant IBAT Actinopterygii Stiphodon percnopterygionus Full migrant IBAT	Actinopterygii	Coilia nasus	Japanese Grenadier Anchovy	Full migrant	IBAT
Actinopterygii Caragobius urolepis Scaleless Worm Goby Full migrant IBAT Actinopterygii Channa gachua Dwarf Snakehead Full migrant IBAT Actinopterygii Chanodichthys erythropterus Redfin Culter Full migrant IBAT Actinopterygii Stiphodon percnopterygionus Full migrant IBAT	Actinopterygii	Caecula pterygera	Finny Snake-eel	Full migrant	IBAT
Actinopterygii Channa gachua Dwarf Snakehead Full migrant IBAT Actinopterygii Chanodichthys erythropterus Redfin Culter Full migrant IBAT Actinopterygii Stiphodon percnopterygionus Full migrant IBAT	Actinopterygii	Callogobius hasseltii	Hasselt's Flap-headed Goby	Full migrant	IBAT
Actinopterygii Chanodichthys erythropterus Redfin Culter Full migrant IBAT Actinopterygii Stiphodon percnopterygionus Full migrant IBAT	Actinopterygii	Caragobius urolepis	Scaleless Worm Goby	Full migrant	IBAT
Actinopterygii Stiphodon percnopterygionus Full migrant IBAT	Actinopterygii		Dwarf Snakehead	Full migrant	IBAT
	Actinopterygii	Chanodichthys erythropterus	Redfin Culter	Full migrant	IBAT
Actinopterygii Collichthys lucidus Big Head Croaker Full migrant IBAT	Actinopterygii	Stiphodon percnopterygionus		Full migrant	IBAT
	Actinopterygii	Collichthys lucidus	Big Head Croaker	Full migrant	IBAT

Class	Scientific name	Common name	Migratory pattern	Source
Actinopterygii	Conger myriaster	Whitespotted Conger	Full migrant	IBAT
Actinopterygii	Congresox talabon	Yellow Pike-conger	Full migrant	IBAT
Actinopterygii	Congresox talabonoides	Indian Putyekanipa	Full migrant	IBAT
Actinopterygii	Coryphaena equiselis	Pompano Dolphinfish	Full migrant	IBAT
Actinopterygii	Coryphaena hippurus	Common Dolphinfish	Full migrant	IBAT
Actinopterygii	Ctenopharyngodon idella	Grass Carp	Full migrant	IBAT
Actinopterygii	Culter alburnus		Full migrant	IBAT
Actinopterygii	Cynoglossus gracilis	Narrow Tongue-sole	Full migrant	IBAT
Actinopterygii	Decapterus russelli	Indian Scad	Full migrant	IBAT, Trinity DA
Actinopterygii	Dendrophysa russelii	Goatee Croaker	Full migrant	IBAT
Actinopterygii	Electrona risso	Electric Lantern Fish	Full migrant	IBAT
Actinopterygii	Eleotris acanthopomus	Spine-cheek Gudgeon	Full migrant	IBAT
Actinopterygii	Eleotris fusca	Brown Spinecheek Gudgeon	Full migrant	IBAT
Actinopterygii	Eleotris oxycephala	尖头塘鳢	Full migrant	IBAT
Actinopterygii	Engraulis japonicus	Japanese Anchovy	Full migrant	IBAT, Trinity DA
Actinopterygii	Euthynnus affinis	Kawakawa	Full migrant	IBAT, Trinity DA
Actinopterygii	Favonigobius reichei	Indo-pacific Tropical Sand Goby	Full migrant	IBAT
Actinopterygii	Giuris margaritaceus	Snakehead Gudgeon	Full migrant	IBAT
Actinopterygii	Glossogobius aureus	Golden Flathead Goby	Full migrant	IBAT
Actinopterygii	Larimichthys crocea	Large Yellow Croaker	Full migrant	IBAT
Actinopterygii	Gobiodon rivulatus	Rippled Coralgoby	Full migrant	IBAT
Actinopterygii	Grammatorcynus bilineatus	Double-lined Mackerel	Full migrant	IBAT
Actinopterygii	Gymnosarda unicolor	Dogtooth Tuna	Full migrant	IBAT
Actinopterygii	Hirundichthys speculiger	Mirrorwing Flyingfish	Full migrant	IBAT
Actinopterygii	Hypophthalmichthys nobilis	Bighead Carp	Full migrant	IBAT
Actinopterygii	Istiompax indica	Black Marlin	Full migrant	IBAT
Actinopterygii	Istiophorus platypterus	Sailfish	Full migrant	IBAT
Actinopterygii	Johnius belangerii	Belanger's Croaker	Full migrant	IBAT
Actinopterygii	Kajikia audax	Striped Marlin	Full migrant	IBAT
Actinopterygii	Katsuwonus pelamis	Skipjack Tuna	Full migrant	IBAT
Actinopterygii	Konosirus punctatus		Full migrant	IBAT
Actinopterygii	Kuhlia mugil		Full migrant	IBAT
Actinopterygii	Lobianchia gemellarii	Cocco's Lantern Fish	Full migrant	IBAT
Actinopterygii	Lutjanus argentimaculatus	Mangrove Red Snapper	Full migrant	IBAT
Actinopterygii	Lutjanus johnii	John's Snapper	Full migrant	IBAT
Actinopterygii	Makaira nigricans	Blue Marlin	Full migrant	IBAT
Actinopterygii	Megalops cyprinoides	Indo-Pacific Tarpon	Full migrant	IBAT
Actinopterygii	Mesopristes cancellatus	Tapiroid Grunter	Full migrant	IBAT
Actinopterygii	Microphis brachyurus	Opossum Pipefish	Full migrant	IBAT
Actinopterygii	Microphis leiaspis	Barhead Pipefish	Full migrant	IBAT
Actinopterygii	Miichthys miiuy	Mi-iuy Croaker	Full migrant	IBAT
Actinopterygii	Morone saxatilis	Striped Bass	Full migrant	IBAT
Actinopterygii	Muraenesox bagio	Common Pike Conger	Full migrant	IBAT

Class	Scientific name	Common name	Migratory pattern	Source
Actinopterygii	Muraenesox cinereus	Daggertooth Pike-conger	Full migrant	IBAT
Actinopterygii	Myctophum lychnobium	Nightlight Lanternfish	Full migrant	IBAT
Actinopterygii	Myctophum spinosum	Spinose Lanternfish	Full migrant	IBAT
Actinopterygii	Mylopharyngodon piceus	Black Carp	Full migrant	IBAT
Actinopterygii	Nematalosa nasus	Bloch's Gizzard Shad	Full migrant	IBAT
Actinopterygii	Nemichthys scolopaceus	Slender Snipe Eel	Full migrant	IBAT
Actinopterygii	Caranx sexfasciatus	Bigeye Trevally	Full migrant	Baseline surveys for Project Mercury / Yunlin, Trinity EIA, IBAT, Trinity DA
Actinopterygii	Nibea chui	Chu's Croaker	Full migrant	IBAT
Actinopterygii	Ophiocara porocephala	Spangled Gudgeon	Full migrant	IBAT
Actinopterygii	Oxyeleotris marmorata	Marbled Goby	Full migrant	IBAT
Actinopterygii	Pagrus major	Red Seabream	Full migrant	IBAT
Actinopterygii	Parablennius yatabei		Full migrant	IBAT
Actinopterygii	Pennahia argentata	Silver Sea Meagre	Full migrant	IBAT
Actinopterygii	Petroscirtes breviceps	Short-head Sabretooth Blenny	Full migrant	IBAT
Actinopterygii	Planiliza subviridis	Greenback Mullet	Full migrant	IBAT
Actinopterygii	Plecoglossus altivelis	Ayu sweetfish	Full migrant	IBAT
Actinopterygii	Pomadasys maculatus	Saddle Grunt	Full migrant	IBAT
Actinopterygii	Pseudapocryptes elongatus		Full migrant	IBAT
Actinopterygii	Rastrelliger faughni	Island Mackerel	Full migrant	IBAT
Actinopterygii	Rastrelliger kanagurta	Indian Mackerel	Full migrant	IBAT
Actinopterygii	Remora brachyptera	Spearfish Remora	Full migrant	IBAT
Actinopterygii	Rhabdosargus sarba	Goldlined Seabream	Full migrant	IBAT
Actinopterygii	Rhinogobius brunneus	Amur Goby	Full migrant	IBAT
Actinopterygii	Rhinogobius giurinus	Barcheek goby	Full migrant	IBAT
Actinopterygii	Roa modestus	Brown-banded Butterflyfish	Full migrant	IBAT
Actinopterygii	Sarda orientalis	Oriental Bonito	Full migrant	IBAT
Actinopterygii	Sardinella lemuru	Bali sardinella	Full migrant	IBAT
Actinopterygii	Sardinella zunasi		Full migrant	IBAT
Actinopterygii	Sardinops sagax		Full migrant	IBAT
Actinopterygii	Saurenchelys stylura	Pillar Wire Eel	Full migrant	IBAT
Actinopterygii	Scomber australasicus	Blue Mackerel	Full migrant	IBAT
Actinopterygii	Scomber japonicus	Pacific Chub Mackerel	Full migrant	IBAT
Actinopterygii	Scomberomorus commerson	Narrow-barred Spanish Mackerel	Full migrant	IBAT
Actinopterygii	Scomberomorus guttatus	Indo-Pacific King Mackerel	Full migrant	IBAT
Actinopterygii	Scomberomorus koreanus	Korean Seerfish	Full migrant	IBAT
Actinopterygii	Scomberomorus niphonius	Japanese Spanish Mackerel	Full migrant	IBAT
Actinopterygii	Sicyopus zosterophorus		Full migrant	IBAT
Actinopterygii	Spratelloides gracilis	Blue Sprat	Full migrant	IBAT
Actinopterygii	Stiphodon surrufus		Full migrant	IBAT
Actinopterygii	Strophidon sathete	Giant Estuarine Moray	Full migrant	IBAT
Actinopterygii	Sufflamen fraenatum	Masked Triggerfish	Full migrant	IBAT
Actinopterygii	Takifugu obscurus	Mefugu	Full migrant	IBAT
Actinopterygii	Takifugu ocellatus	Ocellated Puffer	Full migrant	IBAT
1 . 73 .				

Class	Scientific name	Common name	Migratory pattern	Source
Actinopterygii	Tenualosa reevesii	Reeves' shad	Full migrant	IBAT
Actinopterygii	Tetrapturus angustirostris	Shortbill Spearfish	Full migrant	IBAT
Actinopterygii	Tetraroge nigra	Freshwater waspfish	Full migrant	IBAT
Actinopterygii	Thunnus alalunga	Albacore Tuna	Full migrant	IBAT
Actinopterygii	Thunnus albacares	Yellowfin Tuna	Full migrant	IBAT
Actinopterygii	Thunnus obesus	Bigeye Tuna	Full migrant	IBAT
Actinopterygii	Thunnus orientalis	Pacific Bluefin Tuna	Full migrant	IBAT
Actinopterygii	Xiphias gladius	Swordfish	Full migrant	IBAT
Actinopterygii	Yarica hyalosoma	Mangrove Cardinalfish	Full migrant	IBAT
Actinopterygii	Zenarchopterus dunckeri		Full migrant	IBAT
Actinopterygii	Exocoetus volitans	Tropical Two-wing Flyingfish	Full migrant	IBAT
Actinopterygii	Ilisha elongata		Full migrant	IBAT
Actinopterygii	Stolephorus indicus	Indian Anchovy	Full migrant	IBAT
Aves	Accipiter virgatus	Besra	Full migrant	IBAT, Taiwan Red List
Aves	Aythya baeri	Baer's Pochard	Full migrant	IBAT
Aves	Ciconia boyciana	Oriental Stork	Full migrant	IBAT
Aves	Emberiza aureola	Yellow-breasted Bunting	Full migrant	IBAT
Aves	Thalasseus bernsteini	Chinese Crested Tern	Full migrant	IBAT
Aves	Mergus squamatus	Scaly-sided Merganser	Full migrant	IBAT
Aves	Numenius madagascariensis	Far Eastern Curlew	Full migrant	IBAT
Aves	Platalea minor	Black-faced Spoonbill	Full migrant	IBAT
Aves	Accipiter gularis	Japanese Sparrowhawk	Full migrant	IBAT
Aves	Accipiter soloensis	Chinese Sparrowhawk	Full migrant	Baseline surveys for Project Mercury / Yunlin, Trinity EIA, IBAT
Aves	Acrocephalus bistrigiceps	Black-browed Reed-warbler	Full migrant	IBAT
Aves	Actitis hypoleucos	Common Sandpiper	Full migrant	Baseline surveys for Project Mercury / Yunlin, IBAT
Aves	Agropsar philippensis	Chestnut-cheeked Starling	Full migrant	IBAT
Aves	Agropsar sturninus	Purple-backed Starling	Full migrant	IBAT
Aves	Aix galericulata	Mandarin Duck	Full migrant	IBAT, Taiwain Red List
Aves	Alauda gulgula	Oriental Skylark	Full migrant	Baseline surveys for Project Mercury / Yunlin, Trinity EIA, IBAT
Aves	Alcedo atthis	Common Kingfisher	Full migrant	Baseline surveys for Project Mercury / Yunlin, IBAT
Aves	Amaurornis phoenicurus	White-breasted Waterhen	Full migrant	IBAT
Aves	Anas acuta	Northern Pintail	Full migrant	IBAT
Aves	Carpodacus formosanus	Taiwan Rosefinch	Full migrant	IBAT
Aves	Anas crecca	Common Teal	Full migrant	Baseline surveys for Project Mercury / Yunlin, Trinity EIA, IBAT, Taiwan Red List
Aves	Anas platyrhynchos	Mallard	Full migrant	IBAT
Aves	Anas zonorhyncha	Chinese Spot-billed Duck	Full migrant	Baseline surveys for Project Mercury / Yunlin, IBAT
Aves	Anser anser	Greylag Goose	Full migrant	IBAT
Aves	Anser cygnoid	Swan Goose	Full migrant	IBAT
Aves	Anthus cervinus	Red-throated Pipit	Full migrant	IBAT
Aves	Anthus gustavi	Pechora Pipit	Full migrant	IBAT
Aves	Anthus hodgsoni	Olive-backed Pipit	Full migrant	IBAT
Aves	Anthus richardi	Richard's Pipit	Full migrant	Baseline surveys for Project Mercury / Yunlin, IBAT
Aves	Apus pacificus	Pacific Swift	Full migrant	IBAT

Class	Scientific name	Common name	Migratory pattern	Source
Aves	Aquila heliaca	Eastern Imperial Eagle	Full migrant	IBAT
Aves	Ardea cinerea	Grey Heron	Full migrant	Baseline surveys for Project Mercury / Yunlin, IBAT
Aves	Ardea intermedia	Intermediate Egret	Full migrant	Baseline surveys for Project Mercury / Yunlin, Trinity EIA, IBAT
Aves	Ardea purpurea	Purple Heron	Full migrant	IBAT
Aves	Ardenna pacifica	Wedge-tailed Shearwater	Full migrant	IBAT
Aves	Ardeola bacchus	Chinese Pond-heron	Full migrant	IBAT
Aves	Regulus goodfellowi	Flamecrest	Full migrant	IBAT
Aves	Arenaria interpres	Ruddy Turnstone	Full migrant	Baseline surveys for Project Mercury / Yunlin, IBAT
Aves	Asio flammeus	Short-eared Owl	Full migrant	IBAT
Aves	Yuhina brunneiceps	Taiwan Yuhina	Full migrant	IBAT
Aves	Asio otus	Northern Long-eared Owl	Full migrant	IBAT
Aves	Aythya ferina	Common Pochard	Full migrant	IBAT
Aves	Aythya fuligula	Tufted Duck	Full migrant	Baseline surveys for Project Mercury / Yunlin, Trinity EIA, IBAT
Aves	Aythya marila	Greater Scaup	Full migrant	IBAT
Aves	Bombycilla japonica	Japanese Waxwing	Full migrant	IBAT
Aves	Botaurus stellaris	Eurasian Bittern	Full migrant	Baseline surveys for Project Mercury / Yunlin, IBAT
Aves	Bubulcus ibis	Cattle Egret	Full migrant	Baseline surveys for Project Mercury / Yunlin, Trinity EIA, IBAT, Trinity DA
Aves	Bulweria bulwerii	Bulwer's Petrel	Full migrant	Baseline surveys for Project Mercury / Yunlin, Trinity EIA, IBAT, Trinity DA
Aves	Butastur indicus	Grey-faced Buzzard	Full migrant	Baseline surveys for Project Mercury / Yunlin, Trinity EIA, IBAT
Aves	Buteo japonicus	Japanese Buzzard	Full migrant	IBAT
Aves	Buteo lagopus	Rough-legged Buzzard	Full migrant	IBAT
Aves	Butorides striata	Green-backed Heron	Full migrant	IBAT
Aves	Calidris acuminata	Sharp-tailed Sandpiper	Full migrant	Baseline surveys for Project Mercury / Yunlin, IBAT
Aves	Calidris alba	Sanderling	Full migrant	IBAT
Aves	Horornis acanthizoides	Yellowish-bellied Bush-warbler	Full migrant	IBAT
Aves	Calidris alpina	Dunlin	Full migrant	Baseline surveys for Project Mercury / Yunlin, IBAT, Taiwan Red List
Aves	Calidris falcinellus	Broad-billed Sandpiper	Full migrant	IBAT
Aves	Horornis fortipes	Brownish-flanked Bush-warbler	Full migrant	IBAT
Aves	Calidris ferruginea	Curlew Sandpiper	Full migrant	IBAT
Aves	Calidris pugnax	Ruff	Full migrant	IBAT
Aves	Calidris ruficollis	Red-necked Stint	Full migrant	Baseline surveys for Project Mercury / Yunlin, IBAT, Taiwan Red List
Aves	Calidris subminuta	Long-toed Stint	Full migrant	IBAT
Aves	Calidris temminckii	Temminck's Stint	Full migrant	IBAT, Taiwan Red List
Aves	Calliope calliope	Siberian Rubythroat	Full migrant	IBAT
Aves	Calonectris leucomelas	Streaked Shearwater	Full migrant	Baseline surveys for Project Mercury / Yunlin, Trinity EIA, IBAT, Trinity DA
Aves	Cecropis daurica	Red-rumped Swallow	Full migrant	IBAT
Aves	Charadrius alexandrinus	Kentish Plover	Full migrant	IBAT, Trinity DA
Aves	Charadrius dubius	Little Ringed Plover	Full migrant	IBAT
Aves	Charadrius leschenaultii	Greater Sandplover	Full migrant	IBAT
Aves	Charadrius mongolus	Lesser Sandplover	Full migrant	IBAT
Aves	Chlidonias hybrida	Whiskered Tern	Full migrant	IBAT, Trinity DA
Aves	Chlidonias leucopterus	White-winged Tern	Full migrant	IBAT, Trinity DA
Aves	Chloris sinica	Oriental Greenfinch	Full migrant	IBAT

Class	Scientific name	Common name	Migratory pattern	Source
Aves	Ciconia nigra	Black Stork	Full migrant	IBAT
Aves	Circus cyaneus	Hen Harrier	Full migrant	IBAT
Aves	Circus melanoleucos	Pied Harrier	Full migrant	IBAT
Aves	Circus spilonotus	Eastern Marsh-harrier	Full migrant	IBAT, Trinity DA
Aves	Clanga clanga	Greater Spotted Eagle	Full migrant	IBAT
Aves	Cuculus optatus	Oriental Cuckoo	Full migrant	IBAT
Aves	Cuculus poliocephalus	Lesser Cuckoo	Full migrant	IBAT
Aves	Cyanoptila cyanomelana	Blue-and-white Flycatcher	Full migrant	IBAT
Aves	Delichon dasypus	Asian House Martin	Full migrant	IBAT
Aves	Dicrurus macrocercus	Black Drongo	Full migrant	IBAT
Aves	Egretta eulophotes	Chinese Egret	Full migrant	IBAT
Aves	Egretta garzetta	Little Egret	Full migrant	IBAT, Trinity DA
Aves	Egretta sacra	Pacific Reef-egret	Full migrant	IBAT
Aves	Emberiza pusilla	Little Bunting	Full migrant	IBAT
Aves	Emberiza spodocephala	Black-faced Bunting	Full migrant	IBAT
Aves	Emberiza sulphurata	Yellow Bunting	Full migrant	IBAT
Aves	Eophona migratoria	Chinese Grosbeak	Full migrant	IBAT
Aves	Falco peregrinus	Peregrine Falcon	Full migrant	IBAT
Aves	Falco tinnunculus	Common Kestrel	Full migrant	IBAT, Trinity DA
Aves	Ficedula albicilla	Red-throated Flycatcher	Full migrant	IBAT
Aves	Fringilla montifringilla	Brambling	Full migrant	IBAT
Aves	Fulica atra	Common Coot	Full migrant	IBAT
Aves	Gallicrex cinerea	Watercock	Full migrant	IBAT
Aves	Gallinago gallinago	Common Snipe	Full migrant	IBAT
Aves	Gallinago megala	Swinhoe's Snipe	Full migrant	IBAT
Aves	Gallinago stenura	Pintail Snipe	Full migrant	IBAT
Aves	Gallinula chloropus	Common Moorhen	Full migrant	IBAT
Aves	Gavia arctica	Arctic Loon	Full migrant	IBAT
Aves	Gavia stellata	Red-throated Loon	Full migrant	IBAT
Aves	Gelochelidon nilotica	Common Gull-billed Tern	Full migrant	IBAT
Aves	Treron formosae	Taiwan Green-pigeon	Full migrant	IBAT
Aves	Glareola maldivarum	Oriental Pratincole	Full migrant	IBAT, Trinity DA
Aves	Gorsachius goisagi	Japanese Night-heron	Full migrant	IBAT
Aves	Gorsachius melanolophus	Malay Night-heron	Full migrant	IBAT
Aves	Halcyon coromanda	Ruddy Kingfisher	Full migrant	IBAT
Aves	Helopsaltes ochotensis	Middendorff's Grasshopper-warbler	Full migrant	IBAT
Aves	Hierococcyx sparverioides	Large Hawk-cuckoo	Full migrant	IBAT
Aves	Himantopus himantopus	Black-winged Stilt	Full migrant	IBAT
Aves	Hirundapus cochinchinensis	Silver-backed Needletail	Full migrant	IBAT
Aves	Hirundo rustica	Barn Swallow	Full migrant	IBAT
Aves	Horornis canturians	Korean Bush-warbler	Full migrant	IBAT
Aves	Horornis diphone	Japanese Bush-warbler	Full migrant	IBAT
Aves	Hydrobates monorhis	Swinhoe's Storm-petrel	Full migrant	IBAT

Aves Hydrophasianus chirurgus Pheasant-tailed Jacana Full migrant IBAT Aves Hypothymis azurea Black-naped Monarch Full migrant IBAT Aves Hypsipetes leucocephalus Black Bulbul Full migrant IBAT Aves Ixobrychus cinnamomeus Cinnamon Bittern Full migrant IBAT Aves Ixobrychus eurhythmus Schrenck's Bittern Full migrant IBAT Aves Ixobrychus flavicollis Black Bittern Full migrant IBAT Aves Ixobrychus sinensis Yellow Bittern Full migrant IBAT Aves Ixobrychus sinensis Yellow Bittern Full migrant IBAT Aves Lalage melaschistos Black-winged Cuckooshrike Full migrant IBAT Aves Lanius cristatus Brown Shrike Full migrant IBAT Aves Lanius schach Long-tailed Shrike Full migrant IBAT, Trinity DA	
Aves Hypothymis azurea Black-naped Monarch Full migrant IBAT Aves Hypsipetes leucocephalus Black Bulbul Full migrant IBAT Aves Ixobrychus cinnamomeus Cinnamon Bittern Full migrant IBAT Aves Ixobrychus eurhythmus Schrenck's Bittern Full migrant IBAT Aves Ixobrychus flavicollis Black Bittern Full migrant IBAT Aves Ixobrychus sinensis Yellow Bittern Full migrant IBAT Aves Lalage melaschistos Black-winged Cuckooshrike Full migrant IBAT Aves Lanius cristatus Brown Shrike Full migrant IBAT	
Aves Ixobrychus cinnamomeus Cinnamon Bittern Full migrant IBAT Aves Ixobrychus eurhythmus Schrenck's Bittern Full migrant IBAT Aves Ixobrychus flavicollis Black Bittern Full migrant IBAT Aves Ixobrychus sinensis Yellow Bittern Full migrant IBAT Aves Lalage melaschistos Black-winged Cuckooshrike Full migrant IBAT Aves Lanius cristatus Brown Shrike Full migrant IBAT	
Aves Ixobrychus cinnamomeus Cinnamon Bittern Full migrant IBAT Aves Ixobrychus eurhythmus Schrenck's Bittern Full migrant IBAT Aves Ixobrychus flavicollis Black Bittern Full migrant IBAT Aves Ixobrychus sinensis Yellow Bittern Full migrant IBAT Aves Lalage melaschistos Black-winged Cuckooshrike Full migrant IBAT Aves Lanius cristatus Brown Shrike Full migrant IBAT	
Aves Ixobrychus eurhythmus Schrenck's Bittern Full migrant IBAT Aves Ixobrychus flavicollis Black Bittern Full migrant IBAT Aves Ixobrychus sinensis Yellow Bittern Full migrant IBAT Aves Lalage melaschistos Black-winged Cuckooshrike Full migrant IBAT Aves Lanius cristatus Brown Shrike Full migrant IBAT	
Aves Ixobrychus flavicollis Black Bittern Full migrant IBAT Aves Ixobrychus sinensis Yellow Bittern Full migrant IBAT Aves Lalage melaschistos Black-winged Cuckooshrike Full migrant IBAT Aves Lanius cristatus Brown Shrike Full migrant IBAT	
Aves Ixobrychus sinensis Yellow Bittern Full migrant IBAT Aves Lalage melaschistos Black-winged Cuckooshrike Full migrant IBAT Aves Lanius cristatus Brown Shrike Full migrant IBAT	
Aves Lalage melaschistos Black-winged Cuckooshrike Full migrant IBAT Aves Lanius cristatus Brown Shrike Full migrant IBAT	
Aves Lanius cristatus Brown Shrike Full migrant IBAT	
Ŷ	
Aves Lanius schach Long-tailed Shrike Full migrant IBAT, Trinity DA	
Aves Larus canus Mew Gull Full migrant IBAT	
Aves Larus crassirostris Black-tailed Gull Full migrant IBAT	
Aves Larus fuscus Lesser Black-backed Gull Full migrant IBAT	
Aves Larus ridibundus Black-headed Gull Full migrant IBAT	
Aves Larus smithsonianus Arctic Herring Gull Full migrant IBAT	
Aves Limnodromus scolopaceus Long-billed Dowitcher Full migrant IBAT	
Aves Limosa lapponica Bar-tailed Godwit Full migrant IBAT	
Aves Limosa limosa Black-tailed Godwit Full migrant IBAT	
Aves Luscinia svecica Bluethroat Full migrant IBAT	
Aves Mareca falcata Falcated Duck Full migrant IBAT	
Aves Mareca penelope Eurasian Wigeon Full migrant IBAT	
Aves Melanitta stejnegeri Siberian Scoter Full migrant IBAT	
Aves Mergus serrator Red-breasted Merganser Full migrant IBAT	
Aves Otus lettia Collared Scops-owl Full migrant IBAT	
Aves Otus spilocephalus Mountain Scops-owl Full migrant IBAT	
Aves Milvus migrans Black Kite Full migrant IBAT	
Aves Monticola solitarius Blue Rock-thrush Full migrant IBAT	
Aves Motacilla alba White Wagtail Full migrant IBAT	
Aves Motacilla cinerea Grey Wagtail Full migrant IBAT	
Aves Motacilla tschutschensis Eastern Yellow Wagtail Full migrant IBAT	
Aves Muscicapa dauurica Asian Brown Flycatcher Full migrant IBAT	
Aves Muscicapa ferruginea Ferruginous Flycatcher Full migrant IBAT	
Aves Parus monticolus Green-backed Tit Full migrant IBAT	
Aves Passer cinnamomeus Russet Sparrow Full migrant IBAT	
Aves Muscicapa griseisticta Grey-streaked Flycatcher Full migrant IBAT	
Aves Muscicapa sibirica Dark-sided Flycatcher Full migrant IBAT	
Aves Pericrocotus solaris Grey-chinned Minivet Full migrant IBAT	
Aves Ninox japonica Northern Boobook Full migrant IBAT	
Aves Nisaetus nipalensis Mountain Hawk-eagle Full migrant IBAT	
Aves Numenius arquata Eurasian Curlew Full migrant IBAT	
Aves Numenius phaeopus Whimbrel Full migrant IBAT	
Aves Nycticorax nycticorax Black-crowned Night-heron Full migrant IBAT	

	Onychoprion anaethetus			
		Bridled Tern	Full migrant	IBAT
Aves	Onychoprion fuscatus	Sooty Tern	Full migrant	IBAT
Aves	Oriolus chinensis	Black-naped Oriole	Full migrant	IBAT
Aves	Oriolus traillii	Maroon Oriole	Full migrant	IBAT
Aves	Otus sunia	Oriental Scops-owl	Full migrant	IBAT
Aves	Pandion haliaetus	Osprey	Full migrant	IBAT
Aves	Pericrocotus divaricatus	Ashy Minivet	Full migrant	IBAT
Aves	Pernis ptilorhynchus	Oriental Honey-buzzard	Full migrant	IBAT
Aves	Phaethon rubricauda	Red-tailed Tropicbird	Full migrant	IBAT
Aves	Phalacrocorax capillatus	Japanese Cormorant	Full migrant	IBAT
Aves	Phoebastria albatrus	Short-tailed Albatross	Full migrant	IBAT
Aves	Phoebastria immutabilis	Laysan Albatross	Full migrant	IBAT
Aves	Phoenicurus auroreus	Daurian Redstart	Full migrant	IBAT
Aves	Phylloscopus borealoides	Sakhalin Leaf-warbler	Full migrant	IBAT
Aves	Phylloscopus coronatus	Eastern Crowned Warbler	Full migrant	IBAT
Aves	Phylloscopus fuscatus	Dusky Warbler	Full migrant	IBAT
Aves	Phylloscopus ijimae	Ijima's Leaf-warbler	Full migrant	IBAT
Aves	Phylloscopus inornatus	Yellow-browed Warbler	Full migrant	IBAT
Aves	Phylloscopus xanthodryas	Japanese Leaf-warbler	Full migrant	IBAT
Aves	Prinia crinigera	Striated Prinia	Full migrant	IBAT
Aves	Prinia inornata	Plain Prinia	Full migrant	IBAT
Aves	Pitta nympha	Fairy Pitta	Full migrant	IBAT
Aves	Platalea leucorodia	Eurasian Spoonbill	Full migrant	IBAT
Aves	Pyrrhula erythaca	Grey-headed Bullfinch	Full migrant	IBAT
Aves	Pluvialis fulva	Pacific Golden Plover	Full migrant	IBAT
Aves	Pluvialis squatarola	Grey Plover	Full migrant	IBAT
Aves	Podiceps auritus	Horned Grebe	Full migrant	IBAT
Aves	Podiceps cristatus	Great Crested Grebe	Full migrant	IBAT
Aves	Podiceps grisegena	Red-necked Grebe	Full migrant	IBAT
Aves	Podiceps nigricollis	Black-necked Grebe	Full migrant	IBAT
Aves	Prunella collaris	Alpine Accentor	Full migrant	IBAT
Aves	Pycnonotus sinensis	Light-vented Bulbul	Full migrant	IBAT
Aves	Rallina eurizonoides	Slaty-legged Crake	Full migrant	IBAT
Aves	Rallus indicus	Eastern Water Rail	Full migrant	IBAT
Aves	Regulus regulus	Goldcrest	Full migrant	IBAT
Aves	Riparia chinensis	Asian Plain Martin	Full migrant	IBAT
Aves	Saundersilarus saundersi	Saunders's Gull	Full migrant	IBAT
Aves	Saxicola torquatus	Common Stonechat	Full migrant	IBAT
Aves	Scolopax rusticola	Eurasian Woodcock	Full migrant	IBAT
Aves	Sibirionetta formosa	Baikal Teal	Full migrant	IBAT
Aves	Spatula clypeata	Northern Shoveler	Full migrant	IBAT
Aves	Spatula querquedula	Garganey	Full migrant	IBAT
Aves	Spilopelia chinensis	Eastern Spotted Dove	Full migrant	IBAT

Class	Scientific name	Common name	Migratory pattern	Source
Aves	Spinus spinus	Eurasian Siskin	Full migrant	IBAT
Aves	Spodiopsar cineraceus	White-cheeked Starling	Full migrant	IBAT
Aves	Spodiopsar sericeus	Red-billed Starling	Full migrant	IBAT
Aves	Sterna dougallii	Roseate Tern	Full migrant	IBAT
Aves	Sterna sumatrana	Black-naped Tern	Full migrant	IBAT
Aves	Streptopelia orientalis	Oriental Turtle-dove	Full migrant	IBAT
Aves	Streptopelia tranquebarica	Red Turtle-dove	Full migrant	IBAT
Aves	Sturnia sinensis	White-shouldered Starling	Full migrant	IBAT
Aves	Tachybaptus ruficollis	Little Grebe	Full migrant	IBAT
Aves	Tarsiger cyanurus	Orange-flanked Bush-robin	Full migrant	IBAT
Aves	Terpsiphone atrocaudata	Japanese Paradise-flycatcher	Full migrant	IBAT
Aves	Thalasseus bergii	Greater Crested Tern	Full migrant	IBAT
Aves	Threskiornis aethiopicus	African Sacred Ibis	Full migrant	IBAT
Aves	Threskiornis melanocephalus	Black-headed Ibis	Full migrant	IBAT
Aves	Treron sieboldii	White-bellied Green-pigeon	Full migrant	IBAT
Aves	Tringa brevipes	Grey-tailed Tattler	Full migrant	IBAT
Aves	Tringa erythropus	Spotted Redshank	Full migrant	IBAT
Aves	Tringa glareola	Wood Sandpiper	Full migrant	IBAT
Aves	Tringa nebularia	Common Greenshank	Full migrant	IBAT
Aves	Tringa ochropus	Green Sandpiper	Full migrant	IBAT
Aves	Tringa stagnatilis	Marsh Sandpiper	Full migrant	IBAT
Aves	Tringa totanus	Common Redshank	Full migrant	IBAT
Aves	Troglodytes troglodytes	Northern Wren	Full migrant	IBAT
Aves	Turdus chrysolaus	Brown-headed Thrush	Full migrant	IBAT
Aves	Turdus eunomus	Dusky Thrush	Full migrant	IBAT
Aves	Turdus naumanni	Naumann's Thrush	Full migrant	IBAT
Aves	Turdus obscurus	Eyebrowed Thrush	Full migrant	IBAT
Aves	Turdus pallidus	Pale Thrush	Full migrant	IBAT
Aves	Urile pelagicus	Pelagic Cormorant	Full migrant	IBAT
Aves	Urosphena squameiceps	Asian Stubtail	Full migrant	IBAT
Aves	Vanellus cinereus	Grey-headed Lapwing	Full migrant	IBAT
Aves	Zapornia fusca	Ruddy-breasted Crake	Full migrant	IBAT
Aves	Zapornia pusilla	Baillon's Crake	Full migrant	IBAT
Aves	Zoothera aurea	White's Thrush	Full migrant	IBAT
Chondrichtyes	Rhincodon typus	Whale Shark	Full migrant	IBAT
Chondrichtyes	Carcharhinus falciformis	Silky Shark	Full migrant	IBAT
Insecta	Ischnura aurora	Gossamer Damselfly	Full migrant	IBAT
Insecta	Pantala flavescens	Wandering Glider	Full migrant	IBAT
Insecta	Tholymis tillarga	Old World Twister	Full migrant	IBAT
Insecta	Tramea transmarina	Red Glider Dragonfly	Full migrant	IBAT
Insecta	Vanessa cardui	Painted Lady	Full migrant	IBAT
Malacostraca	Atyopsis spinipes		Full migrant	IBAT
Malacostraca	Caridina brevicarpalis		Full migrant	IBAT

Class	Scientific name	Common name	Migratory pattern	Source
Malacostraca	Caridina gracilirostris		Full migrant	IBAT
Malacostraca	Caridina longirostris		Full migrant	IBAT
Malacostraca	Caridina serratirostris		Full migrant	IBAT
Malacostraca	Caridina typus		Full migrant	IBAT
Malacostraca	Caridina multidentata		Full migrant	IBAT
Malacostraca	Macrobrachium asperulum		Full migrant	IBAT
Malacostraca	Macrobrachium esculentum		Full migrant	IBAT
Malacostraca	Macrobrachium horstii		Full migrant	IBAT
Malacostraca	Macrobrachium japonicum		Full migrant	IBAT
Malacostraca	Macrobrachium lar		Full migrant	IBAT
Malacostraca	Macrobrachium latidactylus		Full migrant	IBAT
Malacostraca	Macrobrachium latimanus		Full migrant	IBAT
Malacostraca	Macrobrachium mammillodactylus		Full migrant	IBAT
Malacostraca	Macrobrachium placidulum		Full migrant	IBAT
Malacostraca	Macrobrachium lepidactyloides		Full migrant	IBAT
Mammalia	Balaenoptera edeni	Bryde's Whale	Full migrant	Trinity EIA, IBAT
Mammalia	Eschrichtius robustus	Gray Whale	Full migrant	IBAT
Mammalia	Megaptera novaeangliae	Humpback Whale	Full migrant	IBAT
Merostomata	Tachypleus tridentatus	Tri-spine Horseshoe Crab	Full migrant	IBAT
Reptilia	Eretmochelys imbricata	Hawksbill Turtle	Full migrant	IBAT
Reptilia	Caretta caretta	Loggerhead Turtle	Full migrant	IBAT
Reptilia	Dermochelys coriacea	Leatherback Turtle	Full migrant	IBAT
Reptilia	Lepidochelys olivacea	Olive Ridley Turtle	Full migrant	IBAT

Source: Mott MacDonald, 2023; IBAT,2023; IUCN, 2023

D. Methodology for defining marine ecologically appropriate area of analysis (EAAA)

The methodology of the marine EAAA generation was developed in direct consultation with IFC. The ecological patterns, processes, features, and functions that are necessary for maintaining these groups is however largely limited and are little known in the Project area, particularly in relation to species in the marine environment.

The marine EAAA took into account noise impacts from the piling and operation phase, which does not exceed 5km according to the Trinity EIA (Unitech, 2018a).

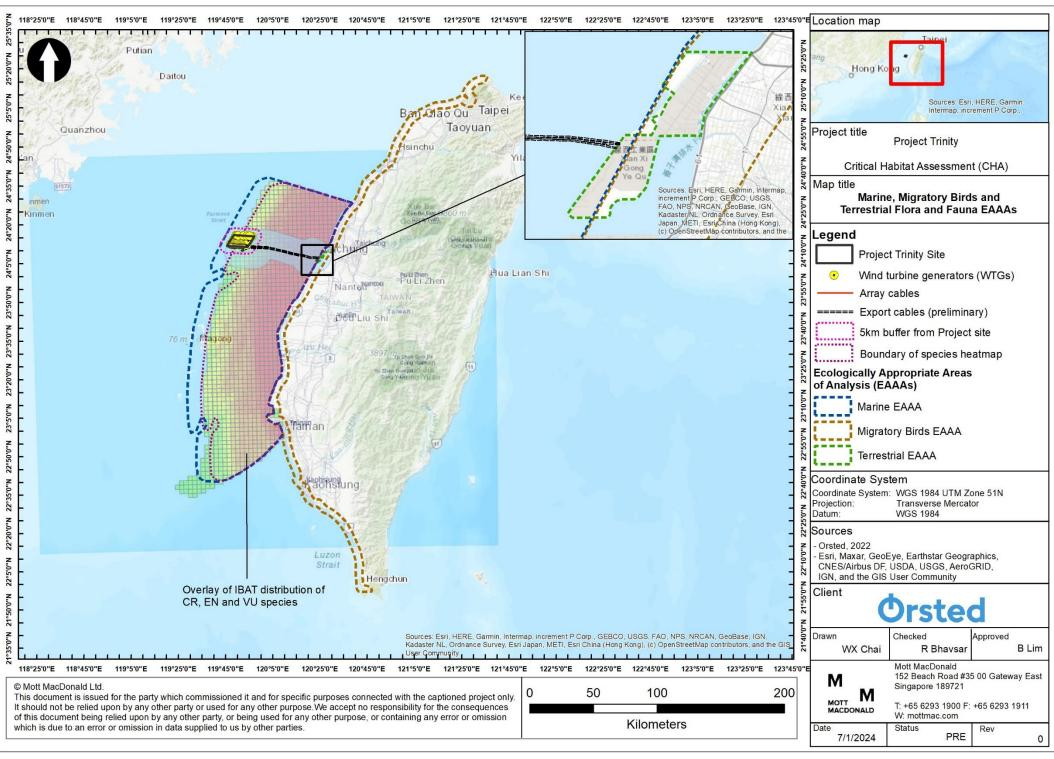
Using data from the Marine Ecoregions of the World (MEOW) obtained from ArcGIS Hub (The Nature Conservancy, 2019), the polygon was divided into two parts according to the two marine ecoregions – East China Sea and South China Sea. For the purpose of Project Trinity, the South China Sea ecoregion was further analysed. Hence the EAAA was extended northward and southward to encompass these ecoregions.

A heatmap from the aggregation of threatened species off the west coast of Taiwan, based on species distribution maps from the IUCN Red List of Species, was also generated and taken into account for the EAAA delineation. The methodology for creating the heatmap was as follows:

- A pixel range was applied to identify a range of pixel sizes which would best correspond
 to the identified uniform area of threatened species aggregation. A variety of parameters
 were used, however a pixel size of 70-120 yielded the best result. This range was
 identified using the Raster Calculator tool within GIS.
- This area was converted into vector polygon format using the Polygon to Raster tool
 which produced a rough boundary and clipped to the Taiwan coastline to ensure the
 scope remains marine.
- IBAT species distribution for CR, EN and VU species were intersected using a pairwise
 intersect function within ArcGIS Pro. This step identified the number of species within the
 uniform area of threatened species aggregation.
- A spatial join was used to subset species occurrence as a count within each grid and generate the EAAA outline. This formed the basis of designing a choropleth style heatmap to indicate species presence, noting that the red shading represents the highest concentration of threatened species, followed by orange, yellow, light green and dark green. In order to further streamline the EAAA, a threshold of minimum species occurrence was determined based on overall species of occurrence within each cell, and values below the threshold were excluded from the EAAA. As such, the dark green pixels in the southwest portion of the heatmap was excluded from the EAAA due to the species occurrence values falling below the defined threshold.
- An outline over the heatmap was drawn, and as a precautionary approach, a 10km westward buffer from the threatened species (into the Taiwan Strait) heatmap was included, which covers the extent of the expected noise impacts from the Project.

The aforementioned components of the EAAA are presented in Figure D.1 below.

Figure D.1: Ecologically Appropriate Areas of Analysis (EAAAs) of marine flora and fauna, migratory birds (including seabirds at sea) and terrestrial flora and fauna



Source: Mott MacDonald, 2024



mottmac.com